NATIONAL BRIDGE INVENTOR TENNESSEE INVENTORY AND APPRAIS	TIM
BRIDGE ID NUMBER: 49\$80450005	COUNTY: LAUDERDALE
BRIDGE OWNER: LAUDERDALE COUNTY	ROUTE: 00816
FIPS CODE: 00000	SPECIAL CASE: 0
ROAD NAME: LIGHTFOOT LUCKETT RD.	COUNTY SEQUENCE: 1
CROSSING: BRANCH	LOG MILE: 6.67
LOCATION: N.E. OF FORT PILLOW	SUFFICIENCY RATING: 88.5
	CLASSIFICATION
(16a,b) LATITUDE: N 35.75106 DEGREES	(112) MEETS NBIS BRIDGE LENGTH: YES
(17a,b) LONGITUDE: W 89.62325 DEGREES	(104) NATIONAL HIGHWAY SYSTEM: NOT A NHS ROUTE
(98a) BORDER BRIDGE STATE CODE: N/A	(26) FUNCTIONAL CLASS: RURAL MINOR COLLECTOR
(98b) PERCENT SHARE: N/A	(101) PARALLEL BRIDGE: NO PARALLEL BRIDGE
(99) BORDER BRIDGE NUMBER: NOT APPLICABLE	(102) TRAFFIC DIR: 2-WAY TRAFFIC
BRIDGE TYPE AND MATERIAL	(103) TEMPORARY BRIDGE: NOT APPLICABLE
(43a) MAIN SPAN MATERIAL: PRESTRESSED CONCRETE	(110) NATIONAL TRUCK ROUTE: NOT ON TRUCK NETWORK
(44a) APPR SPAN MATERIAL: NOT APPLICABLE	(37) HISTORICAL CLASS: HISTORICAL SIGNIFICANCE HAS NOT BEEN DETERMINED
(45) NUMBER OF MAIN SPANS: 1	CONDITION RATINGS
(46) NUMBER OF APPROACH SPANS: 0	(58) DECK: 7
(107) TYPE OF DECK: CONCRETE PRECAST PANELS	(59) SUPERSTRUCTURE: 7
(108) TYPE OF WEARING SURFACE AND DECK PROTECTION:	(60) SUBSTRUCTURE: 7
A) TYPE OF SURFACE: MONOLITHIC CONCRETE	(61) STREAM CHANNEL AND CHANNEL PROTECTION: 6
B) TYPE MEMBRANE: NONE	(62) CULVERT CONDITION (IF APPLICABLE): N
C) TYPE PROTECTION: EPOXY COATED REINFORCING	DESIGN LOAD AND WEIGHT POSTING
AGE AND SERVICE	(31) DESIGN LOADING: HS-20-44
(27) YEAR THE BRIDGE WAS BUILT: 1991	WEIGHT POSTING (2 AXLE VEHICLES): ALL LEGAL LOADS
(106) YEAR THE BRIDGE WAS REHABILITATED: N/A	WEIGHT POSTING (3 OR MORE AXLES): ALL LEGAL LOADS
(42a) SERVICE ON BRIDGE: HIGHWAY	(70) BRIDGE POSTING CODE: 5
(42b) UNDER BRIDGE: WATERWAY	(41) WT POSTING STATUS: OPEN
(28a) NUMBER OF LANES CARRIED BY BRIDGE: 2	APPRAISAL
(28b) NUMBER OF LANES UNDER THE BRIDGE: 0	(67) STRUCTURAL EVALUATION: 7
GEOMETRIC DATA	(68) DECK GEOMETRY: 5
(48) MAXIMUM SPAN LENGTH: 71.9 FT	(69) UNDERCLEARANCE RATING: N
(49) TOTAL BRIDGE LENGTH: 71.9 FT	(71) WATERWAY ADEQUACY: 7
(50a) LEFT SIDEWALK WIDTH: 0.0 FT	(72) APPROACH ROADWAY ALIGNMENT:8(36) TRAFFIC SAFETY FEATURES:1000
(50b) RIGHT SIDEWALK WIDTH: 0.0 FT	(36) TRAFFIC SAFETY FEATURES:1000(113) SCOUR CONDITION RATING:8
(51) BRIDGE CURB TO CURB WIDTH: 27.9 FT	
(52) BRIDGE OUT TO OUT WIDTH: 30.2 FT	(75) TYPE OF WORK: NOT APPLICABLE
(32) APPROACH ROADWAY (W/ SHLDS) WIDTH: 29.9 FT	(75) LENGTH OF BRIDGE IMPROVEMENT: N/A
(33) BRIDGE MEDIAN: NO MEDIAN	(94) BRIDGE IMPROVEMENT COST:
(34) BRIDGE SKEW: 15 DEGREES	(95) ROADWAY IMPROVEMENT COST:
(35) BRIDGE FLARE: NO FLARE	(96) TOTAL PROJECT COST:
(520) MIN VERTICAL CLEARANCE OVER RD: NO RESTRICTION (47) MIN HORIZONTAL CLEARANCE ON ROADWAY: 27.9 FT	(97) YEAR OF IMPROVEMENT COST ESTIMATE:
(47) MIN HORIZONTAL CLEARANCE ON ROADWAY: 27.9 FT (54a) VERT UNDERCLR: NOT A HIGHWAY OR RAILROAD	INSPECTION DATES
(54b) MIN VERTICAL UNDERCLEARANCE: NOT APPLICABLE	(90) DATE OF LAST REGULAR INSPECTION: 1/21/2020
(55a) HORZ UNDERCLR: NOT A HIGHWAY OR RAILROAD	(91) REGULAR INSPECTION FREQUENCY (MONTHS): 24
(55b) MIN HORZ UNDERCLR ON RIGHT: NOT APPLICABLE	(93b) DATE OF LAST UNDERWATER INSP (MO/YR): N/A
(56) MIN HORZ UNDERCLR ON LEFT: NOT APPLICABLE	(92b) UNDERWATER INSP FREQUENCY (MONTHS):
NAVIGATION DATA	(93c) DATE OF SPECIAL INSPECTION (MO/YR): N/A
(38) NAV CONTROL: NO NAVIGATION CONTROL	(92c) SPECIAL INSP FREQUENCY (MONTHS): N
(39) NAVIGATION VERTICAL CLEARANCE: N/A	PRODUCED PURSUANT TO
(116) LIFT BRIDGE VERT CLEARANCE: N/A	PUBLIC RECORDS REQUEST

N/A

PUBLICATION DATE 19-Mar-20

(40) NAVIGATION HORZ CLEARANCE:

PUBLIC RECORDS REQUEST This document is covered by 23 USC §409 and its production pursuant to a public document records request does not waive the provisions of §409

NATIONAL BRIDGE INVENTO TENNESSEE INVENTORY AND APPRAI	TN
BRIDGE ID NUMBER: 49580440009	COUNTY: LAUDERDALE
BRIDGE OWNER: LAUDERDALE COUNTY	ROUTE: 00819
FIPS CODE: 00000	SPECIAL CASE: 0
ROAD NAME: EDITH-NANKIPOO RD.	COUNTY SEQUENCE: 1
CROSSING: COLD CREEK	LOG MILE: 1.16
LOCATION: N. OF RIPLEY	SUFFICIENCY RATING: 97.6
(16a,b) LATITUDE: N 35.81876 DEGREES	(112) MEETS NBIS BRIDGE LENGTH: YES
(17a,b) LONGITUDE: W 89.53001 DEGREES	(104) NATIONAL HIGHWAY SYSTEM: NOT A NHS ROUTE
(98a) BORDER BRIDGE STATE CODE: N/A	(26) FUNCTIONAL CLASS: RURAL MINOR COLLECTOR
(98b) PERCENT SHARE: N/A	(101) PARALLEL BRIDGE: NO PARALLEL BRIDGE
(99) BORDER BRIDGE NUMBER: NOT APPLICABLE	(102) TRAFFIC DIR: 2-WAY TRAFFIC
	(103) TEMPORARY BRIDGE: NOT APPLICABLE
BRIDGE TYPE AND MATERIAL	(110) NATIONAL TRUCK ROUTE: NOT ON TRUCK NETWORK
(43a) MAIN SPAN MATERIAL: CONCRETE CONTINUOUS (44a) APPR SPAN MATERIAL: NOT APPLICABLE	(37) HISTORICAL CLASS: HISTORICAL SIGNIFICANCE HAS NOT BEEN DETERMINED
(45) NUMBER OF MAIN SPANS: 2	CONDITION RATINGS
(45) NUMBER OF MAIN SPANS: 2 (46) NUMBER OF APPROACH SPANS: 0	(58) DECK: N
(107) TYPE OF DECK: NOT APPLICABLE	(59) SUPERSTRUCTURE: N
(107) TYPE OF DECK. NOT APPEICABLE (108) TYPE OF WEARING SURFACE AND DECK PROTECTION:	(60) SUBSTRUCTURE: N
A) TYPE OF SURFACE: NOT APPLICABLE	(61) STREAM CHANNEL AND CHANNEL PROTECTION: 7
B) TYPE MEMBRANE: NOT APPLICABLE	(62) CULVERT CONDITION (IF APPLICABLE): 6
C) TYPE PROTECTION: NOT APPLICABLE	DESIGN LOAD AND WEIGHT POSTING
,	(31) DESIGN LOADING: HS-20-44
AGE AND SERVICE	WEIGHT POSTING (2 AXLE VEHICLES): ALL LEGAL LOADS
(27) YEAR THE BRIDGE WAS BUILT: 1970	WEIGHT POSTING (2 OR MORE AXLES): ALL LEGAL LOADS
(106) YEAR THE BRIDGE WAS REHABILITATED: N/A	(70) BRIDGE POSTING CODE: 5
(42a) SERVICE ON BRIDGE: HIGHWAY	(41) WT POSTING STATUS: OPEN
(42b) UNDER BRIDGE: WATERWAY	
(28a) NUMBER OF LANES CARRIED BY BRIDGE: 2	
(28b) NUMBER OF LANES UNDER THE BRIDGE: 0	(67) STRUCTURAL EVALUATION: 6
GEOMETRIC DATA	(68) DECK GEOMETRY: N
(48) MAXIMUM SPAN LENGTH: 14.1 FT	(69) UNDERCLEARANCE RATING: N
(49) TOTAL BRIDGE LENGTH: 29.9 FT	(71) WATERWAY ADEQUACY: 6
(50a) LEFT SIDEWALK WIDTH: 0.0 FT	(72) APPROACH ROADWAY ALIGNMENT: 8
(50b) RIGHT SIDEWALK WIDTH: 0.0 FT	(36) TRAFFIC SAFETY FEATURES: 0001
(51) BRIDGE CURB TO CURB WIDTH: UNDER FILL	(113) SCOUR CONDITION RATING: 8
(52) BRIDGE OUT TO OUT WIDTH: UNDER FILL	RECOMMENDED IMPROVEMENTS
(32) APPROACH ROADWAY (W/ SHLDS) WIDTH: 34.1 FT	(75) TYPE OF WORK: NOT APPLICABLE
(33) BRIDGE MEDIAN: NO MEDIAN	(76) LENGTH OF BRIDGE IMPROVEMENT: N/A
(34) BRIDGE SKEW: 30 DEGREES	(94) BRIDGE IMPROVEMENT COST:
(35) BRIDGE FLARE: NO FLARE	(95) ROADWAY IMPROVEMENT COST:
(520) MIN VERTICAL CLEARANCE OVER RD: NO RESTRICTION	(96) TOTAL PROJECT COST:
(47) MIN HORIZONTAL CLEARANCE ON ROADWAY: 33.8 FT	(97) YEAR OF IMPROVEMENT COST ESTIMATE:
(54a) VERT UNDERCLR: NOT A HIGHWAY OR RAILROAD	INSPECTION DATES
(54b) MIN VERTICAL UNDERCLEARANCE: NOT APPLICABLE	(90) DATE OF LAST REGULAR INSPECTION: 1/13/2020
(55a) HORZ UNDERCLR: NOT A HIGHWAY OR RAILROAD	(91) REGULAR INSPECTION FREQUENCY (MONTHS): 24
(55b) MIN HORZ UNDERCLR ON RIGHT: NOT APPLICABLE	(93b) DATE OF LAST UNDERWATER INSP (MO/YR): N/A
(56) MIN HORZ UNDERCLR ON LEFT: NOT APPLICABLE	(92b) UNDERWATER INSP FREQUENCY (MONTHS):
NAVIGATION DATA	(93c) DATE OF SPECIAL INSPECTION (MO/YR): N/A
(38) NAV CONTROL: NO NAVIGATION CONTROL	(92c) SPECIAL INSP FREQUENCY (MONTHS):
(39) NAVIGATION VERTICAL CLEARANCE: N/A	
(116) LIFT BRIDGE VERT CLEARANCE: N/A	PRODUCED PURSUANT TO PUPLIC RECORDS REQUEST
(40) NAVIGATION HORZ CLEARANCE: N/A	PUBLIC RECORDS REQUEST This document is covered by 23 USC §409
	and its production pursuant to a public
PUBLICATION DATE	restriction particulation of a p

and its production pursuant to a public document records request does not waive the provisions of §409

NATIONAL BRIDGE INVENTOR TENNESSEE INVENTORY AND APPRAIS	TN
BRIDGE ID NUMBER: 49S80440011	COUNTY: LAUDERDALE
BRIDGE OWNER: LAUDERDALE COUNTY	ROUTE: 00819
FIPS CODE: 00000	SPECIAL CASE: 0
ROAD NAME: EDITH-NANKIPOO RD.	COUNTY SEQUENCE: 1
CROSSING: COLD CREEK	LOG MILE: 1.45
LOCATION: N. OF RIPLEY	SUFFICIENCY RATING: 87.5
	CLASSIFICATION
(16a,b) LATITUDE: N 35.82286 DEGREES	(112) MEETS NBIS BRIDGE LENGTH: YES
(17a,b) LONGITUDE: W 89.52842 DEGREES	(104) NATIONAL HIGHWAY SYSTEM: NOT A NHS ROUTE
(98a) BORDER BRIDGE STATE CODE: N/A	(26) FUNCTIONAL CLASS: RURAL MINOR COLLECTOR
(98b) PERCENT SHARE: N/A	(101) PARALLEL BRIDGE: NO PARALLEL BRIDGE
(99) BORDER BRIDGE NUMBER: NOT APPLICABLE	(102) TRAFFIC DIR: 2-WAY TRAFFIC
	(103) TEMPORARY BRIDGE: NOT APPLICABLE
	(110) NATIONAL TRUCK ROUTE: NOT ON TRUCK NETWORK
(43a) MAIN SPAN MATERIAL: CONCRETE CONTINUOUS (44a) APPR SPAN MATERIAL: NOT APPLICABLE	(37) HISTORICAL CLASS: HISTORICAL SIGNIFICANCE HAS NOT BEEN DETERMINED
(45) NUMBER OF MAIN SPANS: 2	CONDITION RATINGS
(46) NUMBER OF APPROACH SPANS: 0	(58) DECK: N
(107) TYPE OF DECK: NOT APPLICABLE	(59) SUPERSTRUCTURE: N
(108) TYPE OF WEARING SURFACE AND DECK PROTECTION:	(60) SUBSTRUCTURE: N
A) TYPE OF SURFACE: NOT APPLICABLE	(61) STREAM CHANNEL AND CHANNEL PROTECTION: 6
B) TYPE MEMBRANE: NOT APPLICABLE	(62) CULVERT CONDITION (IF APPLICABLE): 5
C) TYPE PROTECTION: NOT APPLICABLE	DESIGN LOAD AND WEIGHT POSTING
AGE AND SERVICE	(31) DESIGN LOADING: HS-20-44
(27) YEAR THE BRIDGE WAS BUILT: 1980	WEIGHT POSTING (2 AXLE VEHICLES): ALL LEGAL LOADS
(106) YEAR THE BRIDGE WAS REHABILITATED: N/A	WEIGHT POSTING (3 OR MORE AXLES): ALL LEGAL LOADS
(42a) SERVICE ON BRIDGE: HIGHWAY	(70) BRIDGE POSTING CODE: 5
(42b) UNDER BRIDGE: WATERWAY	(41) WT POSTING STATUS: OPEN
(28a) NUMBER OF LANES CARRIED BY BRIDGE: 2	APPRAISAL
(28b) NUMBER OF LANES UNDER THE BRIDGE: 0	(67) STRUCTURAL EVALUATION: 5
GEOMETRIC DATA	(68) DECK GEOMETRY: N
(48) MAXIMUM SPAN LENGTH: 12.1 FT	(69) UNDERCLEARANCE RATING: N
(49) TOTAL BRIDGE LENGTH: 25.9 FT	(71) WATERWAY ADEQUACY: 6
(50a) LEFT SIDEWALK WIDTH: 0.0 FT	(72) APPROACH ROADWAY ALIGNMENT: 8
(50b) RIGHT SIDEWALK WIDTH: 0.0 FT	(36) TRAFFIC SAFETY FEATURES: 0011
(51) BRIDGE CURB TO CURB WIDTH: UNDER FILL	(113) SCOUR CONDITION RATING: 8
(52) BRIDGE OUT TO OUT WIDTH: UNDER FILL	RECOMMENDED IMPROVEMENTS
(32) APPROACH ROADWAY (W/ SHLDS) WIDTH: 34.1 FT	(75) TYPE OF WORK: NOT APPLICABLE
(33) BRIDGE MEDIAN: NO MEDIAN	(76) LENGTH OF BRIDGE IMPROVEMENT: N/A
(34) BRIDGE SKEW: 0 DEGREES	(94) BRIDGE IMPROVEMENT COST:
(35) BRIDGE FLARE: NO FLARE	(95) ROADWAY IMPROVEMENT COST:
(520) MIN VERTICAL CLEARANCE OVER RD: NO RESTRICTION	(96) TOTAL PROJECT COST:
(47) MIN HORIZONTAL CLEARANCE ON ROADWAY: 33.8 FT	(97) YEAR OF IMPROVEMENT COST ESTIMATE:
(54a) VERT UNDERCLR: NOT A HIGHWAY OR RAILROAD	INSPECTION DATES
(54b) MIN VERTICAL UNDERCLEARANCE: NOT APPLICABLE	(90) DATE OF LAST REGULAR INSPECTION: 1/13/2020
(55a) HORZ UNDERCLR: NOT A HIGHWAY OR RAILROAD	(91) REGULAR INSPECTION FREQUENCY (MONTHS): 24
(55b) MIN HORZ UNDERCLR ON RIGHT: NOT APPLICABLE	(93b) DATE OF LAST UNDERWATER INSP (MO/YR): N/A
(56) MIN HORZ UNDERCLR ON LEFT: NOT APPLICABLE	(92b) UNDERWATER INSP FREQUENCY (MONTHS): N
	(93c) DATE OF SPECIAL INSPECTION (MO/YR): N/A
(38) NAV CONTROL: NO NAVIGATION CONTROL	(92c) SPECIAL INSP_FREQUENCY (MONTHS): N
(39) NAVIGATION VERTICAL CLEARANCE: N/A	PRODUCED PURSUANT TO
(116) LIFT BRIDGE VERT CLEARANCE: N/A	PUBLIC RECORDS REQUEST
(40) NAVIGATION HORZ CLEARANCE: N/A	This document is covered by 23 USC §409
	and its production pursuant to a public

)9 and its production pursuant to a public document records request does not waive the provisions of §409

NATIONAL BRIDGE INVENTOR TENNESSEE INVENTORY AND APPRAIS	TN
BRIDGE ID NUMBER: 49S80440013	COUNTY: LAUDERDALE
BRIDGE OWNER: LAUDERDALE COUNTY	ROUTE: 00819
FIPS CODE: 00000	SPECIAL CASE: 0
ROAD NAME: EDITH-NANKIPOO RD.	COUNTY SEQUENCE: 1
CROSSING: KNOB CREEK	LOG MILE: 6.19
LOCATION: N. OF RIPLEY	SUFFICIENCY RATING: 68.7
(16a,b) LATITUDE: N 35.87969 DEGREES	(112) MEETS NBIS BRIDGE LENGTH: YES
(17a,b) LONGITUDE: W 89.53392 DEGREES	(104) NATIONAL HIGHWAY SYSTEM: NOT A NHS ROUTE
(98a) BORDER BRIDGE STATE CODE: N/A	(26) FUNCTIONAL CLASS: RURAL MINOR COLLECTOR
(98b) PERCENT SHARE: N/A	(101) PARALLEL BRIDGE: NO PARALLEL BRIDGE
(99) BORDER BRIDGE NUMBER: NOT APPLICABLE	(102) TRAFFIC DIR: 2-WAY TRAFFIC
BRIDGE TYPE AND MATERIAL	
(43a) MAIN SPAN MATERIAL: CONCRETE	(110) NATIONAL TRUCK ROUTE: NOT ON TRUCK NETWORK
(44a) APPR SPAN MATERIAL: NOT APPLICABLE	(37) HISTORICAL CLASS: HISTORICAL SIGNIFICANCE HAS NOT BEEN DETERMINED
(45) NUMBER OF MAIN SPANS: 3	CONDITION RATINGS
(46) NUMBER OF APPROACH SPANS: 0	(58) DECK: 5
(107) TYPE OF DECK: CONCRETE CAST-IN-PLACE	(59) SUPERSTRUCTURE: 7
(108) TYPE OF WEARING SURFACE AND DECK PROTECTION:	(60) SUBSTRUCTURE: 6
A) TYPE OF SURFACE: ASPHALT	(61) STREAM CHANNEL AND CHANNEL PROTECTION: 6
,	(62) CULVERT CONDITION (IF APPLICABLE):
B) TYPE MEMBRANE: NONE	— DESIGN LOAD AND WEIGHT POSTING —
C) TYPE PROTECTION: NONE	
AGE AND SERVICE	(31) DESIGN LOADING: H-15-44
(27) YEAR THE BRIDGE WAS BUILT: 1953	WEIGHT POSTING (2 AXLE VEHICLES): ALL LEGAL LOADS
(106) YEAR THE BRIDGE WAS REHABILITATED: N/A	WEIGHT POSTING (3 OR MORE AXLES): ALL LEGAL LOADS
(42a) SERVICE ON BRIDGE: HIGHWAY	(70) BRIDGE POSTING CODE: 5
(42b) UNDER BRIDGE: WATERWAY	(41) WT POSTING STATUS: WEIGHT POSTED
(28a) NUMBER OF LANES CARRIED BY BRIDGE: 2	APPRAISAL
(28b) NUMBER OF LANES UNDER THE BRIDGE: 0	(67) STRUCTURAL EVALUATION: 6
GEOMETRIC DATA	(68) DECK GEOMETRY: 4
(48) MAXIMUM SPAN LENGTH: 43.0 FT	(69) UNDERCLEARANCE RATING: N
(49) TOTAL BRIDGE LENGTH: 100.1 FT	(71) WATERWAY ADEQUACY: 6
(50a) LEFT SIDEWALK WIDTH: 0.0 FT	(72) APPROACH ROADWAY ALIGNMENT: 8
(50b) RIGHT SIDEWALK WIDTH: 0.0 FT	(36) TRAFFIC SAFETY FEATURES: 0000
(51) BRIDGE CURB TO CURB WIDTH: 22 FT	(113) SCOUR CONDITION RATING: 5
(52) BRIDGE OUT TO OUT WIDTH: 26.6 FT	RECOMMENDED IMPROVEMENTS
(32) APPROACH ROADWAY (W/ SHLDS) WIDTH: 27.9 FT	(75) TYPE OF WORK: BRIDGE WIDENING (NO DECK REPAIRS
	NEEDED) (76) LENGTH OF BRIDGE IMPROVEMENT: 100.1 FT
(33) BRIDGE MEDIAN: NO MEDIAN	(94) BRIDGE IMPROVEMENT COST: \$119,000.00
(34) BRIDGE SKEW: 30 DEGREES	
(35) BRIDGE FLARE: NO FLARE	
(520) MIN VERTICAL CLEARANCE OVER RD: NO RESTRICTION	
(47) MIN HORIZONTAL CLEARANCE ON ROADWAY: 22.0 FT	(97) YEAR OF IMPROVEMENT COST ESTIMATE: 2018
(54a) VERT UNDERCLR: NOT A HIGHWAY OR RAILROAD	INSPECTION DATES
(54b) MIN VERTICAL UNDERCLEARANCE: NOT APPLICABLE	(90) DATE OF LAST REGULAR INSPECTION: 1/13/2020
(55a) HORZ UNDERCLR: NOT A HIGHWAY OR RAILROAD	(91) REGULAR INSPECTION FREQUENCY (MONTHS): 24
(55b) MIN HORZ UNDERCLR ON RIGHT: NOT APPLICABLE	(93b) DATE OF LAST UNDERWATER INSP (MO/YR): N/A
(56) MIN HORZ UNDERCLR ON LEFT: NOT APPLICABLE	(92b) UNDERWATER INSP FREQUENCY (MONTHS): N
NAVIGATION DATA	(93c) DATE OF SPECIAL INSPECTION (MO/YR): N/A
(38) NAV CONTROL: NO NAVIGATION CONTROL	(92c) SPECIAL INSP_FREQUENCY (MONTHS): N
(39) NAVIGATION VERTICAL CLEARANCE: N/A	PRODUCED PURSUANT TO
(116) LIFT BRIDGE VERT CLEARANCE: N/A	PUBLIC RECORDS REQUEST
(40) NAVIGATION HORZ CLEARANCE: N/A	This document is covered by 23 USC \$409
	and its production pursuant to a public

and its production pursuant to a public document records request does not waive the provisions of §409

NATIONAL BRIDGE INVENTOR TENNESSEE INVENTORY AND APPRAIS	TN
BRIDGE ID NUMBER: 49S80440015	COUNTY: LAUDERDALE
BRIDGE OWNER: LAUDERDALE COUNTY	ROUTE: 00819
FIPS CODE: 00000	SPECIAL CASE: 0
ROAD NAME: EDITH-NANKIPOO RD.	COUNTY SEQUENCE: 1
CROSSING: BRANCH	LOG MILE: 8.92
LOCATION: 4 MI W OF SR3	SUFFICIENCY RATING: 96.7
IDENTIFICATION	
(16a,b) LATITUDE: N 35.87697 DEGREES	(112) MEETS NBIS BRIDGE LENGTH: YES
(17a,b) LONGITUDE: W 89.48883 DEGREES	(104) NATIONAL HIGHWAY SYSTEM: NOT A NHS ROUTE
(98a) BORDER BRIDGE STATE CODE: N/A	(26) FUNCTIONAL CLASS: RURAL MINOR COLLECTOR
(98b) PERCENT SHARE: N/A	(101) PARALLEL BRIDGE: NO PARALLEL BRIDGE
(99) BORDER BRIDGE NUMBER: NOT APPLICABLE	(102) TRAFFIC DIR: 2-WAY TRAFFIC
	(103) TEMPORARY BRIDGE: NOT APPLICABLE
BRIDGE TYPE AND MATERIAL	(110) NATIONAL TRUCK ROUTE: NOT ON TRUCK NETWORK
(43a) MAIN SPAN MATERIAL: CONCRETE CONTINUOUS (44a) APPR SPAN MATERIAL: NOT APPLICABLE	(37) HISTORICAL CLASS: HISTORICAL SIGNIFICANCE HAS NOT BEEN DETERMINED
(45) NUMBER OF MAIN SPANS: 2	CONDITION RATINGS
(46) NUMBER OF APPROACH SPANS: 0	(58) DECK: N
(107) TYPE OF DECK: NOT APPLICABLE	(59) SUPERSTRUCTURE: N
(108) TYPE OF WEARING SURFACE AND DECK PROTECTION:	(60) SUBSTRUCTURE: N
A) TYPE OF SURFACE: NOT APPLICABLE	(61) STREAM CHANNEL AND CHANNEL PROTECTION: 5
B) TYPE MEMBRANE: NOT APPLICABLE	(62) CULVERT CONDITION (IF APPLICABLE): 6
C) TYPE PROTECTION: NOT APPLICABLE	DESIGN LOAD AND WEIGHT POSTING
,	(31) DESIGN LOADING: HS-20-44
	WEIGHT POSTING (2 AXLE VEHICLES): ALL LEGAL LOADS
(27) YEAR THE BRIDGE WAS BUILT: 1970	WEIGHT POSTING (3 OR MORE AXLES): ALL LEGAL LOADS
(106) YEAR THE BRIDGE WAS REHABILITATED: N/A	(70) BRIDGE POSTING CODE: 5
(42a) SERVICE ON BRIDGE: HIGHWAY (42b) UNDER BRIDGE: WATERWAY	(41) WT POSTING STATUS: OPEN
	APPRAISAL
(28a) NUMBER OF LANES CARRIED BY BRIDGE: 2 (28b) NUMBER OF LANES UNDER THE BRIDGE: 0	(67) STRUCTURAL EVALUATION: 6
	(68) DECK GEOMETRY: N
(48) MAXIMUM SPAN LENGTH: 9.8 FT	(69) UNDERCLEARANCE RATING: N
	(71) WATERWAY ADEQUACY: 8
(49) TOTAL BRIDGE LENGTH: 23.0 FT (50a) LEFT SIDEWALK WIDTH: 0.0 FT	(72) APPROACH ROADWAY ALIGNMENT: 8
	(36) TRAFFIC SAFETY FEATURES: 0000
(50b) RIGHT SIDEWALK WIDTH: 0.0 FT (51) BRIDGE CURB TO CURB WIDTH: UNDER FILL	(113) SCOUR CONDITION RATING: 8
(52) BRIDGE OUT TO OUT WIDTH: UNDER FILL	RECOMMENDED IMPROVEMENTS
(32) APPROACH ROADWAY (W/ SHLDS) WIDTH: 34.1 FT	(75) TYPE OF WORK: NOT APPLICABLE
(33) BRIDGE MEDIAN: NO MEDIAN: NO MEDIAN	(76) LENGTH OF BRIDGE IMPROVEMENT: N/A
(34) BRIDGE SKEW: 15 DEGREES	(94) BRIDGE IMPROVEMENT COST:
(35) BRIDGE FLARE: NO FLARE	(95) ROADWAY IMPROVEMENT COST:
(520) MIN VERTICAL CLEARANCE OVER RD: NO RESTRICTION	(96) TOTAL PROJECT COST:
(47) MIN HORIZONTAL CLEARANCE ON ROADWAY: 34.4 FT	(97) YEAR OF IMPROVEMENT COST ESTIMATE:
(54a) VERT UNDERCLR: NOT A HIGHWAY OR RAILROAD	INSPECTION DATES
(54b) MIN VERTICAL UNDERCLEARANCE: NOT APPLICABLE	(90) DATE OF LAST REGULAR INSPECTION: 1/8/2020
(55a) HORZ UNDERCLR: NOT A HIGHWAY OR RAILROAD	(91) REGULAR INSPECTION FREQUENCY (MONTHS): 24
(55b) MIN HORZ UNDERCLR ON RIGHT: NOT APPLICABLE	(93b) DATE OF LAST UNDERWATER INSP (MO/YR): N/A
(56) MIN HORZ UNDERCLR ON LEFT: NOT APPLICABLE	(92b) UNDERWATER INSP FREQUENCY (MONTHS):
NAVIGATION DATA	(93c) DATE OF SPECIAL INSPECTION (MO/YR): N/A
(38) NAV CONTROL: NO NAVIGATION CONTROL	(92c) SPECIAL INSP FREQUENCY (MONTHS): N
(39) NAVIGATION VERTICAL CLEARANCE: N/A	
(116) LIFT BRIDGE VERT CLEARANCE: N/A	PRODUCED PURSUANT TO DUBLIC RECORDS DEQUEST
	PUBLIC RECORDS REQUEST

N/A

PRODUCED PURSUANT TO PUBLIC RECORDS REQUEST This document is covered by 23 USC §409 and its production pursuant to a public document records request does not waive the provisions of §409

PUBLICATION DATE 19-Mar-20

(40) NAVIGATION HORZ CLEARANCE:

NATIONAL BRIDGE INVENTOR TENNESSEE INVENTORY AND APPRAIS	SAL REPORT TN DEPARTMENT
BRIDGE ID NUMBER: 49SR0880001 BRIDGE OWNER: LAUDERDALE COUNTY FIPS CODE: 00000 ROAD NAME: JAMES C. MOORE RD. CROSSING: OVERFLOW LOCATION: .4 MI. W. OF SR88	OF TRANSPORTATION COUNTY: LAUDERDALE ROUTE: 00820 SPECIAL CASE: 0 COUNTY SEQUENCE: 1 LOG MILE: 0.36 SUFFICIENCY RATING: 81.9
IDENTIFICATION	CLASSIFICATION
N35.91511DEGREES(16a,b) LATITUDE:W89.63100DEGREES(17a,b) LONGITUDE:W89.63100DEGREES(98a) BORDER BRIDGE STATE CODE:N/A(98b) PERCENT SHARE:N/A(99) BORDER BRIDGE NUMBER:NOT APPLICABLEBRIDGE TYPE AND MATERIAL(43a) MAIN SPAN MATERIAL:CONCRETE CONTINUOUS(44a) APPR SPAN MATERIAL:NOT APPLICABLE	(112) MEETS NBIS BRIDGE LENGTH: YES (104) NATIONAL HIGHWAY SYSTEM: NOT A NHS ROUTE (26) FUNCTIONAL CLASS: RURAL MINOR COLLECTOR (101) PARALLEL BRIDGE: NO PARALLEL BRIDGE (102) TRAFFIC DIR: 2-WAY TRAFFIC (103) TEMPORARY BRIDGE: NOT A PPLICABLE (110) NATIONAL TRUCK ROUTE: NOT ON TRUCK NETWORK (37) HISTORICAL CLASS: HISTORICAL SIGNIFICANCE HAS NOT BEEN DETERMINED
(45) NUMBER OF MAIN SPANS: 4	
(46) NUMBER OF APPROACH SPANS: 0 (107) TYPE OF DECK: CONCRETE CAST-IN-PLACE (108) TYPE OF WEARING SURFACE AND DECK PROTECTION: A) TYPE OF SURFACE:	(58) DECK:N(59) SUPERSTRUCTURE:N(60) SUBSTRUCTURE:N(61) STREAM CHANNEL AND CHANNEL PROTECTION:7(62) CULVERT CONDITION (IF APPLICABLE):7
B) TYPE MEMBRANE: NONE	DESIGN LOAD AND WEIGHT POSTING
C) TYPE PROTECTION: NONE	(31) DESIGN LOADING: HS-20-44
AGE AND SERVICE	WEIGHT POSTING (2 AXLE VEHICLES): ALL LEGAL LOADS
(27) YEAR THE BRIDGE WAS BUILT: 1986	WEIGHT POSTING (3 OR MORE AXLES): ALL LEGAL LOADS
(106) YEAR THE BRIDGE WAS REHABILITATED: N/A	(70) BRIDGE POSTING CODE: 5
(42a) SERVICE ON BRIDGE:HIGHWAY(42b) UNDER BRIDGE:WATERWAY	(41) WT POSTING STATUS: OPEN
(28a) NUMBER OF LANES CARRIED BY BRIDGE: 2	APPRAISAL
(28b) NUMBER OF LANES UNDER THE BRIDGE: 0	(67) STRUCTURAL EVALUATION: 6
GEOMETRIC DATA	(68) DECK GEOMETRY: 7
(48) MAXIMUM SPAN LENGTH: 9.8 FT	(69) UNDERCLEARANCE RATING: N
(49) TOTAL BRIDGE LENGTH: 43.0 FT	(71) WATERWAY ADEQUACY: 6
(50a) LEFT SIDEWALK WIDTH: 0.0 FT	(72) APPROACH ROADWAY ALIGNMENT: 8
(50b) RIGHT SIDEWALK WIDTH: 0.0 FT	(36) TRAFFIC SAFETY FEATURES: 0000 (113) SCOUR CONDITION RATING: 5
(51) BRIDGE CURB TO CURB WIDTH: 30.8 FT	
(52) BRIDGE OUT TO OUT WIDTH: 34.4 FT	
(32) APPROACH ROADWAY (W/ SHLDS) WIDTH: 32.2 FT	(75) TYPE OF WORK: NOT APPLICABLE (76) LENGTH OF BRIDGE IMPROVEMENT: N/A
(33) BRIDGE MEDIAN: NO MEDIAN	(94) BRIDGE IMPROVEMENT COST:
(34) BRIDGE SKEW: 0 DEGREES	(95) ROADWAY IMPROVEMENT COST:
(35) BRIDGE FLARE: NO FLARE (520) MIN VERTICAL CLEARANCE OVER RD: NO RESTRICTION	(96) TOTAL PROJECT COST:
(47) MIN HORIZONTAL CLEARANCE ON ROADWAY: 30.8 FT	(97) YEAR OF IMPROVEMENT COST ESTIMATE:
(54a) VERT UNDERCLR: NOT A HIGHWAY OR RAILROAD	INSPECTION DATES
(54b) MIN VERTICAL UNDERCLEARANCE: NOT APPLICABLE	(90) DATE OF LAST REGULAR INSPECTION: 2/6/2020
(55a) HORZ UNDERCLR: NOT A HIGHWAY OR RAILROAD	(91) REGULAR INSPECTION FREQUENCY (MONTHS): 24
(55b) MIN HORZ UNDERCLR ON RIGHT: NOT APPLICABLE	(93b) DATE OF LAST UNDERWATER INSP (MO/YR): N/A
(56) MIN HORZ UNDERCLR ON LEFT: NOT APPLICABLE	(92b) UNDERWATER INSP FREQUENCY (MONTHS): N
NAVIGATION DATA	(93c) DATE OF SPECIAL INSPECTION (MO/YR): N/A
(38) NAV CONTROL: NO NAVIGATION CONTROL	(92c) SPECIAL INSP FREQUENCY (MONTHS): N
(39) NAVIGATION VERTICAL CLEARANCE: N/A	PRODUCED PURSUANT TO
(116) LIFT BRIDGE VERT CLEARANCE: N/A	PUBLIC RECORDS REQUEST
(40) NAVIGATION HORZ CLEARANCE: N/A	This document is covered by 23 USC §409
PUBLICATION DATE	and its production pursuant to a public

NATIONAL BRIDGE INVENTOR TENNESSEE INVENTORY AND APPRAIS	TN
BRIDGE ID NUMBER: 49F00110003 BRIDGE OWNER: LAUDERDALE COUNTY FIPS CODE: 00000 ROAD NAME: TWIN RIVERS RD. CROSSING: OVERFLOW LOCATION: TWIN RIVERS RD.	COUNTY: LAUDERDALE ROUTE: 00821 SPECIAL CASE: 0 COUNTY SEQUENCE: 1 LOG MILE: 2.07 SUFFICIENCY RATING: 93.4
IDENTIFICATION	CLASSIFICATION
N35.88062DEGREES(16a,b) LATITUDE:W89.35857DEGREES(17a,b) LONGITUDE:W89.35857DEGREES(98a) BORDER BRIDGE STATE CODE:N/A(98b) PERCENT SHARE:N/A(99) BORDER BRIDGE NUMBER:NOT APPLICABLEBRIDGE TYPE AND MATERIAL(43a) MAIN SPAN MATERIAL:CONCRETE CONTINUOUS(44a) APPR SPAN MATERIAL:NOT APPLICABLE	(112) MEETS NBIS BRIDGE LENGTH:YES(104) NATIONAL HIGHWAY SYSTEM:NOT A NHS ROUTE(26) FUNCTIONAL CLASS:RURAL MINOR COLLECTOR(101) PARALLEL BRIDGE:NO PARALLEL BRIDGE(102) TRAFFIC DIR:2-WAY TRAFFIC(103) TEMPORARY BRIDGE:NOT APPLICABLE(110) NATIONAL TRUCK ROUTE:NOT ON TRUCK NETWORK(37) HISTORICAL CLASS:HISTORICAL SIGNIFICANCE HAS NOT BEEN DETERMINED
(45) NUMBER OF MAIN SPANS: 3	CONDITION RATINGS
(46) NUMBER OF APPROACH SPANS: 0 (107) TYPE OF DECK: CONCRETE CAST-IN-PLACE (108) TYPE OF WEARING SURFACE AND DECK PROTECTION: A) TYPE OF SURFACE: MONOLITHIC CONCRETE B) TYPE MEMBRANE: NONE C) TYPE PROTECTION: NONE	(58) DECK:N(59) SUPERSTRUCTURE:N(60) SUBSTRUCTURE:N(61) STREAM CHANNEL AND CHANNEL PROTECTION:7(62) CULVERT CONDITION (IF APPLICABLE):7DESIGN LOAD AND WEIGHT POSTING
AGE AND SERVICE	(31) DESIGN LOADING: HL-93
(27) YEAR THE BRIDGE WAS BUILT:2013(106) YEAR THE BRIDGE WAS REHABILITATED:N/A(42a) SERVICE ON BRIDGE:HIGHWAY(42b) UNDER BRIDGE:WATERWAY(28a) NUMBER OF LANES CARRIED BY BRIDGE:2	WEIGHT POSTING (2 AXLE VEHICLES): ALL LEGAL LOADS WEIGHT POSTING (3 OR MORE AXLES): ALL LEGAL LOADS (70) BRIDGE POSTING CODE: 5 (41) WT POSTING STATUS: OPEN APPRAISAL
(28b) NUMBER OF LANES UNDER THE BRIDGE: 0	(67) STRUCTURAL EVALUATION: 7
GEOMETRIC DATA	(68) DECK GEOMETRY: 5
(48) MAXIMUM SPAN LENGTH: 14.7 FT (49) TOTAL BRIDGE LENGTH: 43.3 FT (50a) LEFT SIDEWALK WIDTH: 0.0 FT (50b) RIGHT SIDEWALK WIDTH: 0.0 FT (51) BRIDGE CURB TO CURB WIDTH: 25.3 FT	(69) UNDERCLEARANCE RATING:N(71) WATERWAY ADEQUACY:8(72) APPROACH ROADWAY ALIGNMENT:8(36) TRAFFIC SAFETY FEATURES:0000(113) SCOUR CONDITION RATING:8DECOMMENDED IMPROVEMENTS
(52) BRIDGE OUT TO OUT WIDTH: 31.5 FT	RECOMMENDED IMPROVEMENTS (75) TYPE OF WORK: NOT APPLICABLE
(32) APPROACH ROADWAY (W/ SHLDS) WIDTH:25.9 FT(33) BRIDGE MEDIAN:NO MEDIAN(34) BRIDGE SKEW:0 DEGREES(35) BRIDGE FLARE:NO FLARE(520) MIN VERTICAL CLEARANCE OVER RD:NO RESTRICTION(47) MIN HORIZONTAL CLEARANCE ON ROADWAY:25.3 FT(54a) VERT UNDERCLR:NOT A HIGHWAY OR RAILROAD	(75) ITPE OF WORK. NOT APPLICABLE (76) LENGTH OF BRIDGE IMPROVEMENT: N/A (94) BRIDGE IMPROVEMENT COST: (95) (95) ROADWAY IMPROVEMENT COST: (96) (96) TOTAL PROJECT COST: (97) (97) YEAR OF IMPROVEMENT COST ESTIMATE:
(54b) MIN VERTICAL UNDERCLEARANCE: NOT A HIGHWAY OR RAILROAD	(90) DATE OF LAST REGULAR INSPECTION: 1/14/2020
(55a) HORZ UNDERCLR: NOT A HIGHWAY OR RAILROAD (55b) MIN HORZ UNDERCLR ON RIGHT: NOT APPLICABLE (56) MIN HORZ UNDERCLR ON LEFT: NOT APPLICABLE (56) MIN HORZ UNDERCLR ON LEFT: NOT APPLICABLE (38) NAV CONTROL: NO NAVIGATION CONTROL	(91) REGULAR INSPECTION FREQUENCY (MONTHS):24(93b) DATE OF LAST UNDERWATER INSP (MO/YR):N/A(92b) UNDERWATER INSP FREQUENCY (MONTHS):N(93c) DATE OF SPECIAL INSPECTION (MO/YR):N/A(92c) SPECIAL INSP FREQUENCY (MONTHS):N
(39) NAVIGATION VERTICAL CLEARANCE:N/A(116) LIFT BRIDGE VERT CLEARANCE:N/A(40) NAVIGATION HORZ CLEARANCE:N/APUBLICATION DATE10 Marci 20	PRODUCED PURSUANT TO PUBLIC RECORDS REQUEST This document is covered by 23 USC §409 and its production pursuant to a public document records request does not

NATIONAL BRIDGE INVENTOR TENNESSEE INVENTORY AND APPRAIS	
BRIDGE ID NUMBER: 49F00110005	COUNTY: LAUDERDALE
BRIDGE OWNER: LAUDERDALE COUNTY	ROUTE: 00821
FIPS CODE: 00000	SPECIAL CASE: 0
ROAD NAME: TWIN RIVERS RD.	COUNTY SEQUENCE: 1
CROSSING: OVERFLOW	LOG MILE: 2.32
LOCATION: NEAR HALLS	SUFFICIENCY RATING: 31.2
IDENTIFICATION	CLASSIFICATION
(16a,b) LATITUDE: N 35.88082 DEGREES	(112) MEETS NBIS BRIDGE LENGTH: YES
(17a,b) LONGITUDE: W 89.35405 DEGREES	(104) NATIONAL HIGHWAY SYSTEM: NOT A NHS ROUTE
(98a) BORDER BRIDGE STATE CODE: N/A	(26) FUNCTIONAL CLASS: RURAL MINOR COLLECTOR
(98b) PERCENT SHARE: N/A	(101) PARALLEL BRIDGE: NO PARALLEL BRIDGE
(99) BORDER BRIDGE NUMBER: NOT APPLICABLE	(102) TRAFFIC DIR: 2-WAY TRAFFIC
BRIDGE TYPE AND MATERIAL	(103) TEMPORARY BRIDGE: TEMPORARY BRIDGE IN-PLACE
(43a) MAIN SPAN MATERIAL: STEEL	(110) NATIONAL TRUCK ROUTE: NOT ON TRUCK NETWORK
(44a) APPR SPAN MATERIAL: NOT APPLICABLE	(37) HISTORICAL CLASS: HISTORICAL SIGNIFICANCE HAS NOT BEEN DETERMINED
(45) NUMBER OF MAIN SPANS: 2	
(46) NUMBER OF APPROACH SPANS: 0	(58) DECK: 6 (59) SUPERSTRUCTURE: 6
(107) TYPE OF DECK: WOOD OR TIMBER	(59) SUPERSTRUCTURE: 6 (60) SUBSTRUCTURE: 4
(108) TYPE OF WEARING SURFACE AND DECK PROTECTION:	(61) STREAM CHANNEL AND CHANNEL PROTECTION: 7
A) TYPE OF SURFACE: ASPHALT	(62) CULVERT CONDITION (IF APPLICABLE):
B) TYPE MEMBRANE: NONE	DESIGN LOAD AND WEIGHT POSTING
C) TYPE PROTECTION: NONE	
AGE AND SERVICE	(31) DESIGN LOADING: OTHER OR UNKNOWN
(27) YEAR THE BRIDGE WAS BUILT: 1972	WEIGHT POSTING (2 AXLE VEHICLES): ALL LEGAL LOADS
(106) YEAR THE BRIDGE WAS REHABILITATED: N/A	WEIGHT POSTING (3 OR MORE AXLES): ALL LEGAL LOADS (70) BRIDGE POSTING CODE: 5
(42a) SERVICE ON BRIDGE: HIGHWAY	(70) BRIDGE POSTING CODE: 5 (41) WT POSTING STATUS: OPEN, TEMP STRUCTURE
(42b) UNDER BRIDGE: WATERWAY	
(28a) NUMBER OF LANES CARRIED BY BRIDGE: 2	
(28b) NUMBER OF LANES UNDER THE BRIDGE: 0	(67) STRUCTURAL EVALUATION: 3
GEOMETRIC DATA	(68) DECK GEOMETRY: 5
(48) MAXIMUM SPAN LENGTH: 30.8 FT	(69) UNDERCLEARANCE RATING: N
(49) TOTAL BRIDGE LENGTH: 61.0 FT	(71) WATERWAY ADEQUACY: 6 (72) APPROACH ROADWAY ALIGNMENT: 8
(50a) LEFT SIDEWALK WIDTH: 0.0 FT	(36) TRAFFIC SAFETY FEATURES: 0000
(50b) RIGHT SIDEWALK WIDTH: 0.0 FT	(113) SCOUR CONDITION RATING: 5
(51) BRIDGE CURB TO CURB WIDTH: 24.9 FT	
(52) BRIDGE OUT TO OUT WIDTH: 25.9 FT	
(32) APPROACH ROADWAY (W/ SHLDS) WIDTH: 29.9 FT	(75) TYPE OF WORK: BRIDGE REPLACEMENT
(33) BRIDGE MEDIAN: NO MEDIAN	(76) LENGTH OF BRIDGE IMPROVEMENT: 84.6 FT (94) BRIDGE IMPROVEMENT COST: \$504,000,00
(34) BRIDGE SKEW: 0 DEGREES	· · · · · · · · · · · · · · · · · · ·
(35) BRIDGE FLARE: NO FLARE	(95) ROADWAY IMPROVEMENT COST: \$51,000.00 (96) TOTAL PROJECT COST: \$757,000.00
(520) MIN VERTICAL CLEARANCE OVER RD: NO RESTRICTION	(97) YEAR OF IMPROVEMENT COST ESTIMATE: 2020
(47) MIN HORIZONTAL CLEARANCE ON ROADWAY: 24.9 FT	
(54a) VERT UNDERCLR: NOT A HIGHWAY OR RAILROAD	
(54b) MIN VERTICAL UNDERCLEARANCE: NOT APPLICABLE	(90) DATE OF LAST REGULAR INSPECTION: 1/14/2020
(55a) HORZ UNDERCLR: NOT A HIGHWAY OR RAILROAD	(91) REGULAR INSPECTION FREQUENCY (MONTHS):24(93b) DATE OF LAST UNDERWATER INSP (MO/YR):N/A
(55b) MIN HORZ UNDERCLR ON RIGHT:NOT APPLICABLE(56) MIN HORZ UNDERCLR ON LEFT:NOT APPLICABLE	(93b) DATE OF LAST UNDERWATER INSP (MO/YR): N/A (92b) UNDERWATER INSP FREQUENCY (MONTHS): N
	(92c) DATE OF SPECIAL INSPECTION (MO/YR): N/A
AVIGATION DATA NO NAVIGATION CONTROL	(92c) SPECIAL INSP FREQUENCY (MONTHS):
(39) NAVIGATION VERTICAL CLEARANCE: N/A	
(116) LIFT BRIDGE VERT CLEARANCE: N/A	PRODUCED PURSUANT TO
(40) NAVIGATION HORZ CLEARANCE: N/A	PUBLIC RECORDS REQUEST
	This document is covered by 23 USC §409 and its production pursuant to a public
PUBLICATION DATE	and its production pursuant to a public

This document is covered by 23 USC §40 and its production pursuant to a public document records request does not waive the provisions of §409

NATIONAL BRIDGE INVENTOR TENNESSEE INVENTORY AND APPRAIS	TN
BRIDGE ID NUMBER: 49F00110007	COUNTY: LAUDERDALE
BRIDGE OWNER: LAUDERDALE COUNTY	ROUTE: 00821
FIPS CODE: 00000	SPECIAL CASE: 0
ROAD NAME: TWIN RIVERS RD.	COUNTY SEQUENCE: 1
CROSSING: S FK. FORKED DEER RIVER	LOG MILE: 2.35
LOCATION: NEAR HALLS	SUFFICIENCY RATING: 95.3
	CLASSIFICATION
(16a,b) LATITUDE: N 35.88072 DEGREES	(112) MEETS NBIS BRIDGE LENGTH: YES
(17a,b) LONGITUDE: W 89.35367 DEGREES	(104) NATIONAL HIGHWAY SYSTEM: NOT A NHS ROUTE
(98a) BORDER BRIDGE STATE CODE: N/A	(26) FUNCTIONAL CLASS: RURAL MINOR COLLECTOR
(98b) PERCENT SHARE: N/A	(101) PARALLEL BRIDGE: NO PARALLEL BRIDGE
(99) BORDER BRIDGE NUMBER: NOT APPLICABLE	(102) TRAFFIC DIR: 2-WAY TRAFFIC
BRIDGE TYPE AND MATERIAL	(103) TEMPORARY BRIDGE: NOT APPLICABLE
(43a) MAIN SPAN MATERIAL: STEEL CONTINUOUS	(110) NATIONAL TRUCK ROUTE: NOT ON TRUCK NETWORK
(44a) APPR SPAN MATERIAL: STEEL	(37) HISTORICAL CLASS: BRIDGE IS NOT ELIGIBLE FOR THE
	NATIONAL REGISTER
(45) NUMBER OF MAIN SPANS: 3 (46) NUMBER OF APPROACH SPANS: 2	(58) DECK: 7
(107) TYPE OF DECK: CONCRETE CAST-IN-PLACE	(59) SUPERSTRUCTURE: 7
(108) TYPE OF WEARING SURFACE AND DECK PROTECTION:	(60) SUBSTRUCTURE: 6
A) TYPE OF SURFACE: MONOLITHIC CONCRETE	(61) STREAM CHANNEL AND CHANNEL PROTECTION: 6
B) TYPE MEMBRANE: NONE	(62) CULVERT CONDITION (IF APPLICABLE): N
C) TYPE PROTECTION: EPOXY COATED REINFORCING	DESIGN LOAD AND WEIGHT POSTING
AGE AND SERVICE	(31) DESIGN LOADING: HS-20-44
	WEIGHT POSTING (2 AXLE VEHICLES): ALL LEGAL LOADS
(27) YEAR THE BRIDGE WAS BUILT: 1991 (106) YEAR THE BRIDGE WAS REHABILITATED: N/A	WEIGHT POSTING (3 OR MORE AXLES): ALL LEGAL LOADS
(106) YEAR THE BRIDGE WAS REHABILITATED: N/A (42a) SERVICE ON BRIDGE: HIGHWAY	(70) BRIDGE POSTING CODE: 5
(42b) UNDER BRIDGE: WATERWAY	(41) WT POSTING STATUS: OPEN
(28a) NUMBER OF LANES CARRIED BY BRIDGE: 2	APPRAISAL
(28b) NUMBER OF LANES UNDER THE BRIDGE: 0	(67) STRUCTURAL EVALUATION: 6
GEOMETRIC DATA	(68) DECK GEOMETRY: 6
(48) MAXIMUM SPAN LENGTH: 49.9 FT	(69) UNDERCLEARANCE RATING: N
(49) TOTAL BRIDGE LENGTH: 209.0 FT	(71) WATERWAY ADEQUACY: 7
(50a) LEFT SIDEWALK WIDTH: 0.0 FT	(72) APPROACH ROADWAY ALIGNMENT: 8
(50b) RIGHT SIDEWALK WIDTH: 0.0 FT	(36) TRAFFIC SAFETY FEATURES: 0000
(51) BRIDGE CURB TO CURB WIDTH: 27.9 FT	(113) SCOUR CONDITION RATING: 8
(52) BRIDGE OUT TO OUT WIDTH: 30.8 FT	RECOMMENDED IMPROVEMENTS
(32) APPROACH ROADWAY (W/ SHLDS) WIDTH: 29.9 FT	(75) TYPE OF WORK: NOT APPLICABLE
(33) BRIDGE MEDIAN: NO MEDIAN	(76)LENGTH OF BRIDGE IMPROVEMENT:N/A(94)BRIDGE IMPROVEMENT COST:
(34) BRIDGE SKEW: 15 DEGREES	(94) BRIDGE IMPROVEMENT COST. (95) ROADWAY IMPROVEMENT COST:
(35) BRIDGE FLARE: NO FLARE	(96) TOTAL PROJECT COST:
(520) MIN VERTICAL CLEARANCE OVER RD: NO RESTRICTION	(97) YEAR OF IMPROVEMENT COST ESTIMATE:
(47) MIN HORIZONTAL CLEARANCE ON ROADWAY: 27.9 FT	
(54a) VERT UNDERCLR: NOT A HIGHWAY OR RAILROAD (54b) MIN VERTICAL UNDERCLEARANCE: NOT APPLICABLE	(90) DATE OF LAST REGULAR INSPECTION: 1/22/2020
(55a) HORZ UNDERCLR: NOT A HIGHWAY OR RAILROAD	(91) REGULAR INSPECTION FREQUENCY (MONTHS): 24
(55b) MIN HORZ UNDERCLR ON RIGHT: NOT A HIGHWAT OK KALEKOAD	(93b) DATE OF LAST UNDERWATER INSP (MO/YR): N/A
(56) MIN HORZ UNDERCLR ON LEFT: NOT APPLICABLE	(92b) UNDERWATER INSP FREQUENCY (MONTHS):
	(93c) DATE OF SPECIAL INSPECTION (MO/YR): N/A
(38) NAV CONTROL: NO NAVIGATION CONTROL	(92c) SPECIAL INSP_FREQUENCY (MONTHS):
(39) NAVIGATION VERTICAL CLEARANCE: N/A	
(116) LIFT BRIDGE VERT CLEARANCE: N/A	PRODUCED PURSUANT TO
(40) NAVIGATION HORZ CLEARANCE: N/A	PUBLIC RECORDS REQUEST This document is covered by 23 USC §409
PUBLICATION DATE	and its production pursuant to a public document records request does not

document records request does not waive the provisions of §409

NATIONAL BRIDGE INVENTOR TENNESSEE INVENTORY AND APPRAIS	TN
BRIDGE ID NUMBER: 49F00110009	COUNTY: LAUDERDALE
BRIDGE OWNER: LAUDERDALE COUNTY	ROUTE: 00821
FIPS CODE: 00000	SPECIAL CASE: 0
ROAD NAME: TWIN RIVERS RD.	COUNTY SEQUENCE: 1
CROSSING: OVERFLOW	LOG MILE: 2.53
LOCATION: NEAR HALLS	SUFFICIENCY RATING: 96.7
IDENTIFICATION	CLASSIFICATION
(16a,b) LATITUDE: N 35.88078 DEGREES	(112) MEETS NBIS BRIDGE LENGTH: YES
(17a,b) LONGITUDE: W 89.35028 DEGREES	(104) NATIONAL HIGHWAY SYSTEM: NOT A NHS ROUTE
(98a) BORDER BRIDGE STATE CODE: N/A	(26) FUNCTIONAL CLASS: RURAL MINOR COLLECTOR
(98b) PERCENT SHARE: N/A	(101) PARALLEL BRIDGE: NO PARALLEL BRIDGE
(99) BORDER BRIDGE NUMBER: NOT APPLICABLE	(102) TRAFFIC DIR: 2-WAY TRAFFIC
BRIDGE TYPE AND MATERIAL	(103) TEMPORARY BRIDGE: NOT APPLICABLE
(43a) MAIN SPAN MATERIAL: PRESTRESSED CONCRETE	(110) NATIONAL TRUCK ROUTE: NOT ON TRUCK NETWORK
CONTINUOUS	(37) HISTORICAL CLASS: BRIDGE IS NOT ELIGIBLE FOR THE NATIONAL REGISTER
(44a) APPR SPAN MATERIAL: NOT APPLICABLE	
(45) NUMBER OF MAIN SPANS: 4 (46) NUMBER OF APPROACH SPANS: 0	(58) DECK: 7
	(59) SUPERSTRUCTURE: 7
(107) TYPE OF DECK:CONCRETE PRECAST PANELS(108) TYPE OF WEARING SURFACE AND DECK PROTECTION:	(60) SUBSTRUCTURE: 7
A) TYPE OF SURFACE: MONOLITHIC CONCRETE	(61) STREAM CHANNEL AND CHANNEL PROTECTION: 6
B) TYPE MEMBRANE: NONE	(62) CULVERT CONDITION (IF APPLICABLE):
C) TYPE PROTECTION: EPOXY COATED REINFORCING	DESIGN LOAD AND WEIGHT POSTING
,	(31) DESIGN LOADING: HS-20-44
AGE AND SERVICE	WEIGHT POSTING (2 AXLE VEHICLES): ALL LEGAL LOADS
(27) YEAR THE BRIDGE WAS BUILT: 1997	WEIGHT POSTING (3 OR MORE AXLES): ALL LEGAL LOADS
(106) YEAR THE BRIDGE WAS REHABILITATED: N/A	(70) BRIDGE POSTING CODE: 5
(42a) SERVICE ON BRIDGE:HIGHWAY(42b) UNDER BRIDGE:WATERWAY	(41) WT POSTING STATUS: OPEN
(28a) NUMBER OF LANES CARRIED BY BRIDGE: 2	APPRAISAL
(28b) NUMBER OF LANES UNDER THE BRIDGE: 0	(67) STRUCTURAL EVALUATION: 7
GEOMETRIC DATA	(68) DECK GEOMETRY: 6
	(69) UNDERCLEARANCE RATING: N
(48) MAXIMUM SPAN LENGTH: 47.9 FT (49) TOTAL BRIDGE LENGTH: 190.0 FT	(71) WATERWAY ADEQUACY: 7
(50a) LEFT SIDEWALK WIDTH: 0.0 FT	(72) APPROACH ROADWAY ALIGNMENT: 8
(50b) RIGHT SIDEWALK WIDTH: 0.0 FT	(36) TRAFFIC SAFETY FEATURES: 0000
(51) BRIDGE CURB TO CURB WIDTH: 29.5 FT	(113) SCOUR CONDITION RATING: 8
(52) BRIDGE OUT TO OUT WIDTH: 31.8 FT	RECOMMENDED IMPROVEMENTS
(32) APPROACH ROADWAY (W/ SHLDS) WIDTH: 29.9 FT	(75) TYPE OF WORK: NOT APPLICABLE
(33) BRIDGE MEDIAN: NO MEDIAN	(76) LENGTH OF BRIDGE IMPROVEMENT: N/A
(34) BRIDGE SKEW: 0 DEGREES	(94) BRIDGE IMPROVEMENT COST:
(35) BRIDGE FLARE: NO FLARE	(95) ROADWAY IMPROVEMENT COST:
(520) MIN VERTICAL CLEARANCE OVER RD: NO RESTRICTION	(96) TOTAL PROJECT COST:
(47) MIN HORIZONTAL CLEARANCE ON ROADWAY: 29.2 FT	(97) YEAR OF IMPROVEMENT COST ESTIMATE:
(54a) VERT UNDERCLR: NOT A HIGHWAY OR RAILROAD	INSPECTION DATES
(54b) MIN VERTICAL UNDERCLEARANCE: NOT APPLICABLE	(90) DATE OF LAST REGULAR INSPECTION: 1/27/2020
(55a) HORZ UNDERCLR: NOT A HIGHWAY OR RAILROAD	(91) REGULAR INSPECTION FREQUENCY (MONTHS): 24
(55b) MIN HORZ UNDERCLR ON RIGHT: NOT APPLICABLE	(93b) DATE OF LAST UNDERWATER INSP (MO/YR): N/A
(56) MIN HORZ UNDERCLR ON LEFT: NOT APPLICABLE	(92b) UNDERWATER INSP FREQUENCY (MONTHS): N
	(93c) DATE OF SPECIAL INSPECTION (MO/YR): N/A
(38) NAV CONTROL: NO NAVIGATION CONTROL	(92c) SPECIAL INSP_FREQUENCY (MONTHS):
(39) NAVIGATION VERTICAL CLEARANCE:N/A(116) LIFT BRIDGE VERT CLEARANCE:N/A	PRODUCED PURSUANT TO
(116) LIFT BRIDGE VERT CLEARANCE: N/A (40) NAVIGATION HORZ CLEARANCE: N/A	PUBLIC RECORDS REQUEST
	This document is covered by 23 USC §409
PUBLICATION DATE	and its production pursuant to a public document records request does not

NATIONAL BRIDGE INVENTOR TENNESSEE INVENTORY AND APPRAIS	TN
BRIDGE ID NUMBER: 49F00110011	COUNTY: LAUDERDALE
BRIDGE OWNER: LAUDERDALE COUNTY	ROUTE: 00821
FIPS CODE: 00000	SPECIAL CASE: 0
ROAD NAME: TWIN RIVERS RD.	COUNTY SEQUENCE: 1
CROSSING: OVERFLOW	
LOCATION: NEAR HALLS	SUFFICIENCY RATING: 29.5
IDENTIFICATION	CLASSIFICATION
(16a,b) LATITUDE: N 35.88063 DEGREES	(112) MEETS NBIS BRIDGE LENGTH: YES
(17a,b) LONGITUDE: W 89.34783 DEGREES	(104) NATIONAL HIGHWAY SYSTEM: NOT A NHS ROUTE
(98a) BORDER BRIDGE STATE CODE:N/A(98b) PERCENT SHARE:N/A	(26) FUNCTIONAL CLASS: RURAL MINOR COLLECTOR (101) PARALLEL BRIDGE: NO PARALLEL BRIDGE
(98b) PERCENT SHARE: N/A (99) BORDER BRIDGE NUMBER: NOT APPLICABLE	(101) PARALLEL BRIDGE:NO PARALLEL BRIDGE(102) TRAFFIC DIR:2-WAY TRAFFIC
	(102) TRAFFIC 2-WAT TRAFFIC (103) TEMPORARY BRIDGE: TEMPORARY BRIDGE IN-PLACE
BRIDGE TYPE AND MATERIAL	(110) NATIONAL TRUCK ROUTE: NOT ON TRUCK NETWORK
(43a) MAIN SPAN MATERIAL: STEEL CONTINUOUS	(37) HISTORICAL CLASS: HISTORICAL SIGNIFICANCE HAS
(44a) APPR SPAN MATERIAL: NOT APPLICABLE	NOT BEEN DETERMINED
(45) NUMBER OF MAIN SPANS: 4	CONDITION RATINGS
(46) NUMBER OF APPROACH SPANS: 0	(58) DECK: 5
(107) TYPE OF DECK: WOOD OR TIMBER	(59) SUPERSTRUCTURE: 6
(108) TYPE OF WEARING SURFACE AND DECK PROTECTION:	(60) SUBSTRUCTURE: 2
A) TYPE OF SURFACE: ASPHALT	(61) STREAM CHANNEL AND CHANNEL PROTECTION: 7 (62) CULVERT CONDITION (IF APPLICABLE): N
B) TYPE MEMBRANE: NONE	(62) CULVERT CONDITION (IF APPLICABLE): N DESIGN LOAD AND WEIGHT POSTING
C) TYPE PROTECTION: NONE	
AGE AND SERVICE	(31) DESIGN LOADING:OTHER OR UNKNOWNWEIGHT POSTING (2 AXLE VEHICLES):ALL LEGAL LOADS
(27) YEAR THE BRIDGE WAS BUILT: 1960	WEIGHT POSTING (2 AXLE VERICLES): ALL LEGAL LOADS
(106) YEAR THE BRIDGE WAS REHABILITATED: N/A	(70) BRIDGE POSTING CODE: 5
(42a) SERVICE ON BRIDGE: HIGHWAY	(41) WT POSTING STATUS: OPEN, TEMP STRUCTURE
(42b) UNDER BRIDGE: WATERWAY	APPRAISAL
(28a) NUMBER OF LANES CARRIED BY BRIDGE:2(28b) NUMBER OF LANES UNDER THE BRIDGE:0	(67) STRUCTURAL EVALUATION: 2
	(68) DECK GEOMETRY: 5
	(69) UNDERCLEARANCE RATING: N
(48) MAXIMUM SPAN LENGTH: 30.8 FT (49) TOTAL BRIDGE LENGTH: 121.1 FT	(71) WATERWAY ADEQUACY: 6
(49) TOTAL BRIDGE LENGTH: 121.1 FT (50a) LEFT SIDEWALK WIDTH: 0.0 FT	(72) APPROACH ROADWAY ALIGNMENT: 8
(50b) RIGHT SIDEWALK WIDTH: 0.0 FT	(36) TRAFFIC SAFETY FEATURES: 0000
(51) BRIDGE CURB TO CURB WIDTH: 24.9 FT	(113) SCOUR CONDITION RATING: 3
(52) BRIDGE OUT TO OUT WIDTH: 25.9 FT	RECOMMENDED IMPROVEMENTS
(32) APPROACH ROADWAY (W/ SHLDS) WIDTH: 29.9 FT	(75) TYPE OF WORK: BRIDGE REPLACEMENT
(33) BRIDGE MEDIAN: NO MEDIAN	(76) LENGTH OF BRIDGE IMPROVEMENT: 151.2 FT
(34) BRIDGE SKEW: 0 DEGREES	(94) BRIDGE IMPROVEMENT COST: \$853,000.00
(35) BRIDGE FLARE: NO FLARE	(95) ROADWAY IMPROVEMENT COST: \$86,000.00
(520) MIN VERTICAL CLEARANCE OVER RD: NO RESTRICTION	(96) TOTAL PROJECT COST: \$1,280,000.00
(47) MIN HORIZONTAL CLEARANCE ON ROADWAY: 24.9 FT	(97) YEAR OF IMPROVEMENT COST ESTIMATE: 2020
(54a) VERT UNDERCLR: NOT A HIGHWAY OR RAILROAD	
	(90) DATE OF LAST REGULAR INSPECTION:1/14/2020(91) REGULAR INSPECTION FREQUENCY (MONTHS):24
(55a) HORZ UNDERCLR: NOT A HIGHWAY OR RAILROAD (55b) MIN HORZ UNDERCLR ON RIGHT: NOT APPLICABLE	(91) REGULAR INSPECTION FREQUENCY (MONTHS): 24 (93b) DATE OF LAST UNDERWATER INSP (MO/YR): N/A
(56) MIN HORZ UNDERCLR ON LEFT: NOT APPLICABLE	(95b) UNDERWATER INSP FREQUENCY (MONTHS): N
	(93c) DATE OF SPECIAL INSPECTION (MO/YR): N/A
(38) NAV CONTROL: NO NAVIGATION CONTROL	(92c) SPECIAL INSP FREQUENCY (MONTHS): N
(39) NAVIGATION VERTICAL CLEARANCE: N/A	
(116) LIFT BRIDGE VERT CLEARANCE: N/A	PRODUCED PURSUANT TO PUBLIC RECORDS REQUEST
(40) NAVIGATION HORZ CLEARANCE: N/A	This document is covered by 23 USC §409
PUBLICATION DATE	and its production pursuant to a public
	document records request does not

NATIONAL BRIDGE INVENTOR TENNESSEE INVENTORY AND APPRAIS	TN
BRIDGE ID NUMBER: 49F00110013	COUNTY: LAUDERDALE
BRIDGE OWNER: LAUDERDALE COUNTY	ROUTE: 00821
FIPS CODE: 00000	SPECIAL CASE: 0
ROAD NAME: TWIN RIVERS RD.	COUNTY SEQUENCE: 1
CROSSING: OVERFLOW	LOG MILE: 2.87
LOCATION: NEAR HALLS	SUFFICIENCY RATING: 96.7
IDENTIFICATION	
(16a,b) LATITUDE: N 35.88106 DEGREES	(112) MEETS NBIS BRIDGE LENGTH: YES
(17a,b) LONGITUDE: W 89.34439 DEGREES	(104) NATIONAL HIGHWAY SYSTEM: NOT A NHS ROUTE
(98a) BORDER BRIDGE STATE CODE: N/A	(26) FUNCTIONAL CLASS: RURAL MINOR COLLECTOR
(98b) PERCENT SHARE: N/A	(101) PARALLEL BRIDGE: NO PARALLEL BRIDGE
(99) BORDER BRIDGE NUMBER: NOT APPLICABLE	(102) TRAFFIC DIR: 2-WAY TRAFFIC
	(103) TEMPORARY BRIDGE: NOT APPLICABLE
BRIDGE TYPE AND MATERIAL	(110) NATIONAL TRUCK ROUTE: NOT ON TRUCK NETWORK
(43a) MAIN SPAN MATERIAL: PRESTRESSED CONCRETE CONTINUOUS	(37) HISTORICAL CLASS: BRIDGE IS NOT ELIGIBLE FOR THE NATIONAL REGISTER
(44a) APPR SPAN MATERIAL: NOT APPLICABLE (45) NUMBER OF MAIN SPANS: 2	CONDITION RATINGS
(46) NUMBER OF APPROACH SPANS: 0	(58) DECK: 7
(107) TYPE OF DECK: CONCRETE PRECAST PANELS	(59) SUPERSTRUCTURE: 7
(108) TYPE OF WEARING SURFACE AND DECK PROTECTION:	(60) SUBSTRUCTURE: 7
A) TYPE OF SURFACE: MONOLITHIC CONCRETE	(61) STREAM CHANNEL AND CHANNEL PROTECTION: 7
B) TYPE MEMBRANE: NONE	(62) CULVERT CONDITION (IF APPLICABLE):
C) TYPE PROTECTION: EPOXY COATED REINFORCING	DESIGN LOAD AND WEIGHT POSTING
,	(31) DESIGN LOADING: HS-20-44
	WEIGHT POSTING (2 AXLE VEHICLES): ALL LEGAL LOADS
(27) YEAR THE BRIDGE WAS BUILT: 1997	WEIGHT POSTING (3 OR MORE AXLES): ALL LEGAL LOADS
(106) YEAR THE BRIDGE WAS REHABILITATED: N/A	(70) BRIDGE POSTING CODE: 5
(42a) SERVICE ON BRIDGE:HIGHWAY(42b) UNDER BRIDGE:WATERWAY	(41) WT POSTING STATUS: OPEN
(28a) NUMBER OF LANES CARRIED BY BRIDGE: 2	APPRAISAL
(28b) NUMBER OF LANES UNDER THE BRIDGE: 0	(67) STRUCTURAL EVALUATION: 7
	(68) DECK GEOMETRY: 6
	(69) UNDERCLEARANCE RATING: N
(48) MAXIMUM SPAN LENGTH: 51.8 FT	(71) WATERWAY ADEQUACY: 7
(49) TOTAL BRIDGE LENGTH: 105.0 FT	(72) APPROACH ROADWAY ALIGNMENT: 8
(50a) LEFT SIDEWALK WIDTH: 0.0 FT	(36) TRAFFIC SAFETY FEATURES: 0000
(50b) RIGHT SIDEWALK WIDTH: 0.0 FT (51) BRIDGE CURB TO CURB WIDTH: 29.5 FT	(113) SCOUR CONDITION RATING: 8
	RECOMMENDED IMPROVEMENTS
(52) BRIDGE OUT TO OUT WIDTH: 31.8 FT (32) APPROACH ROADWAY (W/ SHLDS) WIDTH: 29.9 FT	(75) TYPE OF WORK: NOT APPLICABLE
(33) BRIDGE MEDIAN: NO MEDIAN	(76) LENGTH OF BRIDGE IMPROVEMENT: N/A
(34) BRIDGE SKEW: 0 DEGREES	(94) BRIDGE IMPROVEMENT COST:
(35) BRIDGE FLARE: NO FLARE	(95) ROADWAY IMPROVEMENT COST:
(520) MIN VERTICAL CLEARANCE OVER RD: NO RESTRICTION	(96) TOTAL PROJECT COST:
(47) MIN HORIZONTAL CLEARANCE ON ROADWAY: 29.2 FT	(97) YEAR OF IMPROVEMENT COST ESTIMATE:
(54a) VERT UNDERCLR: NOT A HIGHWAY OR RAILROAD	INSPECTION DATES
(54b) MIN VERTICAL UNDERCLEARANCE: NOT APPLICABLE	(90) DATE OF LAST REGULAR INSPECTION: 1/21/2020
(55a) HORZ UNDERCLR: NOT A HIGHWAY OR RAILROAD	(91) REGULAR INSPECTION FREQUENCY (MONTHS): 24
(55b) MIN HORZ UNDERCLR ON RIGHT: NOT APPLICABLE	(93b) DATE OF LAST UNDERWATER INSP (MO/YR): N/A
(56) MIN HORZ UNDERCLR ON LEFT: NOT APPLICABLE	(92b) UNDERWATER INSP FREQUENCY (MONTHS):
NAVIGATION DATA	(93c) DATE OF SPECIAL INSPECTION (MO/YR): N/A
(38) NAV CONTROL: NO NAVIGATION CONTROL	(92c) SPECIAL INSP FREQUENCY (MONTHS): N
(39) NAVIGATION VERTICAL CLEARANCE: N/A	DDODICED DUDCUANT TO
(116) LIFT BRIDGE VERT CLEARANCE: N/A	PRODUCED PURSUANT TO PUBLIC RECORDS REQUEST
(40) NAVIGATION HORZ CLEARANCE: N/A	This document is covered by 23 USC \$409
PUBLICATION DATE	and its production pursuant to a public document records request does not

NATIONAL BRIDGE INVENTOR TENNESSEE INVENTORY AND APPRAIS	TN
BRIDGE ID NUMBER: 49F00110015	COUNTY: LAUDERDALE
BRIDGE OWNER: LAUDERDALE COUNTY	ROUTE: 00821
FIPS CODE: 00000	SPECIAL CASE: 0
ROAD NAME: TWIN RIVERS RD.	COUNTY SEQUENCE: 1
CROSSING: FORKED DEER RIVER	LOG MILE: 2.93
LOCATION: .1 MI W OF CROCKETT CO LN	SUFFICIENCY RATING: 91.8
	CLASSIFICATION
(16a,b) LATITUDE: N 35.88136 DEGREES	(112) MEETS NBIS BRIDGE LENGTH: YES
(17a,b) LONGITUDE: W 89.34325 DEGREES	(104) NATIONAL HIGHWAY SYSTEM: NOT A NHS ROUTE
(98a) BORDER BRIDGE STATE CODE: N/A	(26) FUNCTIONAL CLASS: RURAL MINOR COLLECTOR
(98b) PERCENT SHARE: N/A	(101) PARALLEL BRIDGE: NO PARALLEL BRIDGE
(99) BORDER BRIDGE NUMBER: NOT APPLICABLE	(102) TRAFFIC DIR: 2-WAY TRAFFIC
	(103) TEMPORARY BRIDGE: NOT APPLICABLE
BRIDGE TYPE AND MATERIAL	(110) NATIONAL TRUCK ROUTE: NOT ON TRUCK NETWORK
(43a) MAIN SPAN MATERIAL: PRESTRESSED CONCRETE CONTINUOUS	(37) HISTORICAL CLASS: BRIDGE IS NOT ELIGIBLE FOR THE
(44a) APPR SPAN MATERIAL: NOT APPLICABLE	
(45) NUMBER OF MAIN SPANS: 3	CONDITION RATINGS
(46) NUMBER OF APPROACH SPANS: 0	(58) DECK: 7
(107) TYPE OF DECK: CONCRETE CAST-IN-PLACE	(59) SUPERSTRUCTURE: 7
(108) TYPE OF WEARING SURFACE AND DECK PROTECTION:	(60) SUBSTRUCTURE: 7
A) TYPE OF SURFACE: MONOLITHIC CONCRETE	(61) STREAM CHANNEL AND CHANNEL PROTECTION: 7
B) TYPE MEMBRANE: NONE	(62) CULVERT CONDITION (IF APPLICABLE):
C) TYPE PROTECTION: EPOXY COATED REINFORCING	DESIGN LOAD AND WEIGHT POSTING
AGE AND SERVICE	(31) DESIGN LOADING: HS-20-44
(27) YEAR THE BRIDGE WAS BUILT: 2005	WEIGHT POSTING (2 AXLE VEHICLES): ALL LEGAL LOADS
(106) YEAR THE BRIDGE WAS REHABILITATED: N/A	WEIGHT POSTING (3 OR MORE AXLES): ALL LEGAL LOADS
(42a) SERVICE ON BRIDGE: HIGHWAY	(70) BRIDGE POSTING CODE: 5
(42b) UNDER BRIDGE: WATERWAY	(41) WT POSTING STATUS: OPEN
(28a) NUMBER OF LANES CARRIED BY BRIDGE: 2	APPRAISAL
(28b) NUMBER OF LANES UNDER THE BRIDGE: 0	(67) STRUCTURAL EVALUATION: 6
GEOMETRIC DATA	(68) DECK GEOMETRY: 5
(48) MAXIMUM SPAN LENGTH: 49.9 FT	(69) UNDERCLEARANCE RATING: N
(49) TOTAL BRIDGE LENGTH: 100.1 FT	(71) WATERWAY ADEQUACY: 7
(50a) LEFT SIDEWALK WIDTH: 0.0 FT	(72) APPROACH ROADWAY ALIGNMENT:8(36) TRAFFIC SAFETY FEATURES:0110
(50b) RIGHT SIDEWALK WIDTH: 0.0 FT	(36) TRAFFIC SAFETY FEATURES: 0110 (113) SCOUR CONDITION RATING: 8
(51) BRIDGE CURB TO CURB WIDTH: 25.9 FT	
(52) BRIDGE OUT TO OUT WIDTH: 28.5 FT	
(32) APPROACH ROADWAY (W/ SHLDS) WIDTH: 25.9 FT	(75) TYPE OF WORK: NOT APPLICABLE
(33) BRIDGE MEDIAN: NO MEDIAN	(76) LENGTH OF BRIDGE IMPROVEMENT: N/A
(34) BRIDGE SKEW: 0 DEGREES	(94) BRIDGE IMPROVEMENT COST:
(35) BRIDGE FLARE: NO FLARE	(95) ROADWAY IMPROVEMENT COST:(96) TOTAL PROJECT COST:
(520) MIN VERTICAL CLEARANCE OVER RD: NO RESTRICTION	(97) YEAR OF IMPROVEMENT COST ESTIMATE:
(47) MIN HORIZONTAL CLEARANCE ON ROADWAY: 25.9 FT	
(54a) VERT UNDERCLR: NOT A HIGHWAY OR RAILROAD	
(54b) MIN VERTICAL UNDERCLEARANCE: NOT APPLICABLE	(90) DATE OF LAST REGULAR INSPECTION: 1/27/2020
(55a) HORZ UNDERCLR: NOT A HIGHWAY OR RAILROAD	(91) REGULAR INSPECTION FREQUENCY (MONTHS):24(93b) DATE OF LAST UNDERWATER INSP (MO/YR):N/A
(55b) MIN HORZ UNDERCLR ON RIGHT:NOT APPLICABLE(56) MIN HORZ UNDERCLR ON LEFT:NOT APPLICABLE	(93b) DATE OF LAST UNDERWATER INSP (MO/YR): N/A (92b) UNDERWATER INSP FREQUENCY (MONTHS): N
	(92c) DATE OF SPECIAL INSPECTION (MO/YR): N/A
(38) NAV CONTROL: NO NAVIGATION CONTROL	(92c) SPECIAL INSP FREQUENCY (MONTHS): N
(39) NAVIGATION VERTICAL CLEARANCE: N/A	
(116) LIFT BRIDGE VERT CLEARANCE: N/A	PRODUCED PURSUANT TO
(40) NAVIGATION HORZ CLEARANCE: N/A	PUBLIC RECORDS REQUEST
	This document is covered by 23 USC §409 and its production pursuant to a public
PUBLICATION DATE	and its production pursuant to a public

and its production pursuant to a publ document records request does not waive the provisions of \$409

(17a,b) LONGITUDE: W 89.37906 DEGREES (104) NATIONAL (98a) BORDER BRIDGE STATE CODE: N/A (99b) BORDER BRIDGE NUMBER: NOT APPLICABLE (43a) MAIN SPAN MATERIAL: CONCRETE (44a) APPR SPAN MATERIAL: CONCRETE (44) APPR SPAN MATERIAL: CONCRETE (44) APPR SPAN MATERIAL: CONCRETE (45) NUMBER OF MAIN SPANS: 3 (46) NUMBER OF APPROACH SPANS: 0 (107) TYPE OF DECK: CONCRETE PRECAST PANLES (108) TYPE OF SURFACE: ASPHALT (109) YPE OF WEARING SURFACE AND DECK PROTECTION: NONE (106) YEAR THE BRIDGE WAS BUILT: 1950 (127) YEAR THE BRIDGE: NAGE AND SERVICE (127) YEAR THE BRIDGE: 0 (128) NUMBER OF LANES CARRIED BY BRIDGE: 2 (129) UNDER BRIDGE: 0 (280) NUMBER OF LANES CARRIED BY BRIDGE: 0 (421) SERVICE ON BRIDGE: 0 (422) SERVICE ON BRIDGE: 0 (428) SULLER SIDEWALK WIDTH: 19.0 FT (504) NUMBER OF LANES CARRIED BY BRIDGE: 0 (429) TOTAL BRIDGE LENGTH: 57.1 FT (510) BRIDGE CURB TO CURB WIDTH	INSPECTION DATES AST REGULAR INSPECTION: 1/14/2 INSPECTION FREQUENCY (MONTHS): LAST UNDERWATER INSP (MO/YR): 'ATER INSP FREQUENCY (MONTHS): SPECIAL INSPECTION (MO/YR): INSP FREQUENCY (MONTHS): PRODUCED PURSUANT TO PUBLIC RECORDS REQUEST This document is covered by 23 USC §40'	24 N/A N N/A N
BRIDGE OWNER: LAUDERDALE COUNTY FIPS CODE: 0000 ROAD NAME: LAWRENCE RD. CROSSING: BRANCH LOCATION: W. OF CROCKETT IDENTIFICATION (16a,b) LATITUDE: N 35.86886 DEGREES (17a,b) LONGTUDE: N 93.97906 DEGREES (98) BORDER BRIDGE STATE CODE: NA (99) BORDER BRIDGE NUMBER: NOT APPLICABLE (43) MAIN SPAN MATERIAL: CONCRETE (44) MAIN SPAN MATERIAL: CONCRETE (44) MAIN SPAN MATERIAL: CONCRETE (44) MAIN SPAN MATERIAL: NOT APPLICABLE (45) NUMBER OF AAPROACH SPANS: 3 (46) NUMBER OF AAPROACH SPANS: 3 (46) NUMBER OF AAPROACH SPANS: 3 (46) NUMBER OF AAPROACH SPANS: 3 (10) TYPE OF SURFACE: ASPHALT B) TYPE MEMBRANE: NOT APPLICABLE (27) YEAR THE BRIDGE WAS BUILT: 1950 (106) YEAR THE BRIDGE WAS BUILT: 1950 (106) YEAR THE BRIDGE WAS BUILT: 1950 (106) YEAR THE BRIDGE WAS REHABILITATED: N/A (42a) SRUICE CON BRIDGE: 4 (44) MAXIMUM SPAN LENGTH: 1900 FT (30) NUMBER OF LANES CARRIED BY BRIDGE: 2 (2b) NUMBER OF LANES CARRIED BY BRIDGE: 2 (2b) NUMBER OF LANES CARRIED BY BRIDGE: 2 (30) NUMBER OF LANES CARRIED BY BRIDGE: 2 (31) BRIDGE CURB VIDTH: 25.5 FT (32) APPROACH ROADWAY (W/ SHLDS) WIDTH: 25.9 FT (33) BRIDGE GUIT O OUT WIDTH: 25.5 FT (33) BRIDGE GUIT O OUT WIDTH: 25.5 FT (34) VERIGHT SIDEWALK WIDTH: 0.0 FT (35) BRIDGE CURB NIDTH: 25.5 FT (36) BRIDGE CURB NIDTH: 25.5 FT (37) BRIDGE CURB NIDTH: 25.5 FT (38) BRIDGE GUIT O OUT WIDTH: 25.5 FT (39) BRIDGE GUIT O OUT WIDTH: 25.5 FT (30) BRIDGE CURB NIDTH: 25.5 FT (31) BRIDGE CURB NIDTH: 25.5 FT (32) APPROACH ROADWAY (W/ SHLDS) WIDTH: 25.9 FT (33) BRIDGE MEDIAN: NO MEDIAN (34) BRIDGE SKEW: 0 DEGREES (35) BRIDGE FLARE: NOT A HIGHWAY OR RAILROAD (54) VERTUAL CLEARANCE OVER RD: NO RESTRUCTION (47) MIN HORZUNDERCLR ON RIGHT: NOT APPLICABLE (56) MIN HORZUNDERCLR ON RIGHT: NO	AST REGULAR INSPECTION: 1/14/2 INSPECTION FREQUENCY (MONTHS): LAST UNDERWATER INSP (MO/YR): 'ATER INSP FREQUENCY (MONTHS): SPECIAL INSPECTION (MO/YR): INSP FREQUENCY (MONTHS): PRODUCED PURSUANT TO	24 N/A N N/A
BRIDGE OWNER: LAUDERDALE COUNTY FIPS CODE: 0000 ROAD NAME: LAWRENCE RD. CROSSING: BRANCH LOCATION: W. OF CROCKETT IDENTIFICATION (15a,b) LATITUDE: N 35.86886 DEGREES (17a,b) LONGITUDE: V 89.37906 DEGREES (17a,b) LONGITUDE: V 89.37906 DEGREES (17a,b) LONGITUDE: V 89.37906 DEGREES (104) NATIONAL (26) FUNCTION (26) PERCENT SHARE: NOT APPLICABLE (102) TRAFFICI (33) MAIN SPAN MATERIAL: CONCRETE (44a) APPR SPAN MATERIAL: NOT APPLICABLE (45) NUMBER OF MAIN SPANS: 3 (46) NUMBER OF APPROACH SPANS: 0 (17) TYPE OF DECK: CONCRETE PRECAST PANELS (108) TYPE OF DECK: CONCRETE PRECAST PANELS (109) TYPE OF DECK: CONCRETE PRECAST PANELS (104) NATIONAL (27) YEAR THE BRIDGE WAS BUILT: 1950 (106) YEAR THE BRIDGE: NONE (27) YEAR THE BRIDGE WAS BUILT: 1950 (106) YEAR THE BRIDGE WAS REHABILITATED: NOA (28a) NUMBER OF LANES CARRIED BY BRIDGE: 2 (24b) NUMBER OF LANES CARRIED BY BRIDGE: 2 (25) BRIDGE CURB TO CURB WIDTH: 25.3 FT (30) BRIDGE MEDIAN: NO MEDIAN (31) BRIDGE SKEW: 0 DEGREES (32) BRIDGE FUARE: NOT A HIGHWAY OR RAILROAD (34) BRIDGE SKEW: 0 DEGREES (35) BRIDGE FUARE: NOT A HIGHWAY OR RAILROAD (34) BRIDGE SKEW: 0 DEGREES (35) MIN VERTICAL CLEARANCE OVER RD: NOT APPLICABLE (35) MIN VERTICAL UNDERCLEARANCE ON ROADWAY: 24.0 FT (34) BRIDGE SKEW: 0 DEGREES (35) MIN HORZ UNDERCLR ON RIGHT: NOT APPLICABLE (35) MIN VERTICAL UNDERCLEARANCE ON ROADWAY: 24.0 FT (36) DATE OF I (37) YEAR OF INDERCLR ON RIGHT: NOT APPLICABLE (38) DATE OF I (39) DATE OF I (39) DATE OFL MIGHT: NOT APPLICABLE (39) DATE OFL (30) DATE OFL	AST REGULAR INSPECTION: 1/14/2 INSPECTION FREQUENCY (MONTHS): LAST UNDERWATER INSP (MO/YR): 'ATER INSP FREQUENCY (MONTHS): SPECIAL INSPECTION (MO/YR): INSP FREQUENCY (MONTHS):	24 N/A N N/A
BRIDGE OWNER: LAUDERDALE COUNTY FIPS CODE: 0000 ROAD NAME: LAWRENCE RD. CROSSING: BRANCH LOCATION: W. OF CROCKETT IDENTIFICATION (16a,b) LATITUDE: N 35.86886 DEGREES (17a,b) LONGITUDE: V 89.37906 DEGREES (17a,b) LONGITUDE: V 89.37906 DEGREES (104) NATIONAL (26) FUNCTION (26) PERCENT SHARE: NOT APPLICABLE (102) TRAFFICI (103) TEMPORA (33) MAIN SPAN MATERIAL: NOT APPLICABLE (44) APPR SPAN MATERIAL: NOT APPLICABLE (45) NUMBER OF MAIN SPANS: 3 (46) NUMBER OF APPROACH SPANS: 0 (17) TYPE OF DECK: CONCRETE PRECAST PANELS (108) TYPE OF DECK: CONCRETE PRECAST PANELS (109) TYPE OF SURFACE: ASPHALT B) TYPE MEMBRANE: NOT (27) YEAR THE BRIDGE WAS BUILT: 1950 (106) YEAR THE BRIDGE: WAS REHABILITATED: N/A (28a) NUMBER OF LANES CARRIED BY BRIDGE: 2 (28b) NUMBER OF LANES CARRIED BY BRIDGE: 2 (29b) NUMBER OF LANES CARRIED BY BRIDGE: 2 (210) NUMBER OF LANES CARRIED BY BRIDGE: 2 (210) STRUCTUR (30) BRIDGE CURB WIDTH: 25.3 FT (31) BRIDGE OUT TO OUT WIDTH: 25.3 FT (32) BRIDGE OUT TO OUT WIDTH: 25.3 FT (33) BRIDGE MEDIAN: NOT APHLICABLE (34) BRIDGE SKEW: 0 DEGREES (35) BRIDGE FLARE: NOT A HIGHWAY OR RAILROAD (34) BRIDGE SKEW: 0 DEGREES (35) BRIDGE FLARE: NOT A HIGHWAY OR RAILROAD (34) BRIDGE SKEW: 0 DEGREES (35) BRIDGE FLARE: NOT A HIGHWAY OR RAILROAD (34) BRIDGE SKEW: 0 DEGREES (35) BRIDGE FLARE: NOT A HIGHWAY OR RAILROAD (34) BRIDGE SKEW: 0 DEGREES (35) BRIDGE FLARE: NOT A HIGHWAY OR RAILROAD (35) DATE OF I' (36) DATE OF I' (37) TYPE OF UNERCLE? NOT A HIGHWAY OR RAILROAD (36) DATE OF I' (37) NIN VERTICAL CLEARANCE OVER RD: NOT APHLICABLE (36) DATE O	LAST REGULAR INSPECTION:1/14/2INSPECTION FREQUENCY (MONTHS):1/14/2LAST UNDERWATER INSP (MO/YR):1/14/2VATER INSP FREQUENCY (MONTHS):1/14/2SPECIAL INSPECTION (MO/YR):1/14/2	24 N/A N N/A
BRIDGE OWNER: LAUDERDALE COUNTY FIPS CODE: 0000 ROAD NAME: LAWRENCE RD. CROSSING: BRANCH LOCATION: W. OF CROCKETT IDENTIFICATION (16a,b) LATITUDE: N 35.86886 DEGRESS (112) MEETS NE (104) NATIONAL (26) FUNCTION (26) FUNCTION (26) FUNCTION (26) FUNCTION (26) FUNCTION (26) FUNCTION (26) FUNCTION (26) FUNCTION (27) MAIN SPAN MATERIAL: COCRETE (44a) APPR SPAN MATERIAL: COCRETE (44a) APPR SPAN MATERIAL: NOT APPLICABLE (45) NUMBER OF MAIN SPANS: 3 (46) NUMBER OF APPROACH SPANS: 0 (107) TYPE OF WEARING SURFACE AND DECK PROTECTION: A) TYPE OF SURFACE: CORCETE PRECAST PANELS (108) TYPE OF WEARING SURFACE AND DECK PROTECTION: A) TYPE OF SURFACE: ASPHALT (27) YEAR THE BRIDGE WAS BUILT: 1950 (106) YEAR THE BRIDGE WAS REHABILITATED: NA (42a) SERVICE ON BRIDGE: HIGHWAY (42b) NUMBER OF LANES CARRIED BY BRIDGE: 2 (27) YEAR THE BRIDGE WAS REHABILITATED: NA (42a) SERVICE ON BRIDGE: WAS REHABILITATED: NA (42b) NUMBER OF LANES CARRIED BY BRIDGE: 2 (28b) NUMBER OF LANES UNDER THE BRIDGE: 0 (30) DECK GEO (31) DESIGN C (31) DESIGN C (32) APPROACH ROADWAY (WISHLDS) WIDTH: 24.9 IT (33) BRIDGE CLEARSTH: NOT APPLICABLE (34) MAXIMUM SPAN LENGTH: 0.0 FT (35) BRIDGE CLARSTH: 0.0 FT (35) BRIDGE CLARSTH: 0.0 REDISCE (32) APPROACH ROADWAY (WISHLDS) WIDTH: 25.3 FT (35) BRIDGE CLARSTH: NOT APPLICABLE (35) BRIDGE GURT TO CURB WIDTH: 25.3 FT (35) BRIDGE CLEARANCE OVER RD: NO RESTRICTION (41) WIN HORIZONTAL CLEARANCE OVER RD: NO RESTRICTION (42) VERTURDERCLE ARANCE OVER RD: NO RESTRICTION (41) WIN HORIZONTAL CLEARANCE OVER RD: NOT APPLICABLE (550) MIN HORZ UNDERCLER ON RIGHT: NOT APPLICABLE (56) MIN HORZ UNDERCLER ON RIGHT: NOT APPLICABLE (57) MI	LAST REGULAR INSPECTION:1/14/2INSPECTION FREQUENCY (MONTHS):1/14/2LAST UNDERWATER INSP (MO/YR):1/14/2VATER INSP FREQUENCY (MONTHS):1/14/2SPECIAL INSPECTION (MO/YR):1/14/2	24 N/A N N/A
BRIDGE OWNER: LAUDERDALE COUNTY FIPS CODE: 0000 ROAD NAME: LAWRENCE RD. CROSSING: BRANCH LOCATION: W. OF CROCKETT IDENTIFICATION (16a.b) LATITUDE: N 35.86886 DEGREES (112) MEETS NE (112) MEETS NE (112) MEETS NE (112) MEETS NE (112) MEETS NE (112) MEETS NE (112) MEETS NE (113) NATIONAL (26) FUNCTION (26) FUNCTION (26) FUNCTION (27) YEAR THE BRIDGE STATE CONCRETE (143) MAIN SPAN MATERIAL: NOT APPLICABLE (143) MAIN SPAN MATERIAL: NOT APPLICABLE (143) MAIN SPAN MATERIAL: NOT APPLICABLE (144) APPR SPAN MATERIAL: NOT APPLICABLE (15) NUMBER OF AMIN SPANS: 3 (46) NUMBER OF AMIN SPANS: 3 (47) TYPE OF SURFACE: NORE (103) TYPE OF WEARING SURFACE AND DECK PROTECTION: A GE AND SERVICE (13) SUBSTRUC (27) YEAR THE BRIDGE WAS BUILT: 1950 (14) VTPE OF SURFACE: NORE (27) YEAR THE BRIDGE: WAS REIHABILITATED: N/A (42a) SERVICE ON BRIDGE: HIGHWAY (42b) UNDER BRIDGE: WAS REIHABILITATED: N/A (42a) SERVICE ON BRIDGE: 100 (41) WIT POSTIN (42a) NUMBER OF LANES CARRIED BY BRIDGE: 0 (41) WIT POSTIN (42b) NUMBER OF LANES CARRIED BY BRIDGE: 0 (41) WIT POSTIN (42b) NUMBER OF LANES CARRIED BY BRIDGE: 0 (41) WIT POSTIN (50) RIGHT SIDEWALK WIDTH: 0.0 FT (50) RIGHT SIDEWALK WIDTH: 25.3 FT (51) BRIDGE OUT TO OUT WIDTH: 25.3 FT (52) BRIDGE OUT TO OUT WIDTH: 25.3 FT (53) BRIDGE MEDIAN: NO MEEDIAN (54) VERTICAL CLEARANCE OVER RD: NOR RESTRICTION (47) MIN HORZUNDERCLE: NOT A HIGHWAY OR RALROADD (54) MIN VERTICAL CLEARANCE OVER RD: NOT APPLICABLE (55) MIN HORZ UNDERCLE: NOT A HIGHWAY OR RALROADD (54) MIN VERTICAL UNDERCLEARANCE: NOT APPLICABLE (55) MIN HORZ UNDERCLR: NOT A HIGHWAY OR RALROADD (56) MIN HORZ UNDERCLR: NOT A HIGHWAY OR RALROADD (LAST REGULAR INSPECTION:1/14/2INSPECTION FREQUENCY (MONTHS):1/14/2LAST UNDERWATER INSP (MO/YR):1/14/2VATER INSP FREQUENCY (MONTHS):1/14/2	24 N/A N
BRIDGE OWNER: LAUDERDALE COUNTY FIPS CODE: 0000 ROAD NAME: LAWRENCE RD. CROSSING: BRANCH LOCATION: W. OF CROCKETT IDENTIFICATION (16a,b) LATITUDE: N 35.86886 DEGREES (112) MEETS NE (112) MEETS NE (113) RATIONAL (26) FUNCTION (26) FUNCTION (26) FUNCTION (26) FUNCTION (27) YEAR THE BRIDGE TYPE AND MATERIAL (23) MAIN SPAN MATERIAL: NOT APPLICABLE (24) NUMBER OF APPROACH SPANS: (25) SUPERSTE (26) SUPERSTE (27) YEAR THE BRIDGE WAS RUILT: 106) YEAR THE BRIDGE WAS RUILT: (27) YEAR THE BRIDGE WAS RUILT: (28) NUMBER OF LANES UNDER THE BRIDGE: (27) YEAR THE BRIDGE WAS RUILT: (28) NUMBER OF LANES CARRIED BY BRIDGE: (27) YEAR THE BRIDGE WAS RUILT: (28) NUMBER OF LANES CARRIED BY BRIDGE: (27) YEAR THE BRIDGE WAS RUILT: (28) NUMBER OF LANES UNDER THE BRIDGE: (29) SUPERSTE (20) NUMER OF LANES UNDER THE BRIDGE: (20) CULVERT (20) DIDESIGNLC (21) DESIGNLC (22) BRIDGE OUT NO UT WIDTH: (23) PROACH ROADWAY (W SHLDS) WIDTH: (24) BRIDGE WAS RUIDTH: (24) BRIDGE CURB TO CURB WIDTH: (25) BRIDGE FLARE: NO FLARE (25) BRIDGE CURB TO CURB WIDTH: (24) PROACH ROADWAY (W SHLDS) WIDTH: (25) BRIDGE FLARE: NO FLARE (30) BRIDGE FLARE: NO FLARE (31) BRIDGE FLARE: NO FLARE (32) APPROACH ROADWAY (W SHLDS) WIDTH: (33) BRIDGE FLARE: (34) BRIDGE CURB TO CURB WIDTH: (35) BRIDGE FLARE: (35) BRIDGE FLARE: (36) DECK ECW (37) TYEP OF (37) TYEP OF (36) DATE OF LICAL CLEARANCE OVER RD: (37) TAPE OF (38) BRIDGE FLARE: (39) DATE OF LICAL (30) DATE OF LICAL CLEARANCE ON ROADWAY OR RAILROAD (30) DATE OF LICAL ON A HIGHWAY OR RAILROAD (30) DATE OF LICAL OF CLEARANCE ON ROADWAY OR RAILROAD (30) DATE OF LICAL ON A HIGHWAY OR RAILROAD (30) DATE OF LICAL ON A CONTACH IN OR APPLICABLE (30) DATE OF LICAL	AST REGULAR INSPECTION: 1/14/2 INSPECTION FREQUENCY (MONTHS): LAST UNDERWATER INSP (MO/YR):	24 N/A
BRIDGE OWNER: LAUDERDALE COUNTY FIPS CODE: 0000 ROAD NAME: LAWRENCE RD. CROSSING: BRANCH LOCATION: W. OF CROCKETT IDENTIFICATION (16a,b) LATITUDE: N 35.86886 DEGREES (112) MEETS NR (120) FUNCTION (98a) BORDER BRIDGE STATE CODE: N/A (99a) BORDER BRIDGE STATE CODE: N/A (99b) PERCENT SHARE: NOT APPLICABLE (101) PARALLE! (102) TRAFFICI BRIDGE TYPE AND MATERIAL (103) TEMPORA (101) PARALLE! (103) TEMPORA (103) TEMPORA (104) NATIONAL (103) TEMPORA (104) NATIONAL (103) TEMPORA (104) NATIONAL (104) NATIONAL (105) TAFFICI (107) TYPE OF DADAM TERIAL: NOT APPLICABLE (43a) MAIN SPAN MATERIAL: CONCRETE (44a) APPR SPAN MATERIAL: NOT APPLICABLE (45) NUMBER OF MAIN SPANS: 3 (106) TYPE OF DECK: CONCRETE PRECAST PANELS (107) TYPE OF DECK: CONCRETE PRECAST PANELS (108) TYPE OF SURFACE: AND DECK PROTECTION: A TYPE OF SURFACE: ASPHALT B TYPE MEMBRANE: NONE (27) YEAR THE BRIDGE WAS BUILT: 1950 (27) YEAR THE BRIDGE: WAS REHABILITATED: N/A (42a) SERVICE ON BRIDGE: WASTERWAY (28b) NUMBER OF LANES VANDER THE BRIDGE: 2 (29b) NUMBER OF LANES CARRIED BY BRIDGE: 2 (20b) RIGHT SIDEWALK WIDTH: 19.0 FT (503) LEFT SIDEWALK WIDTH: 19.0 FT (504) BRIDGE LENGTH: 71.1 FT (504) MAXIMUM SPAN LENGTH: 29.9 FT (505) BRIDGE CURB TO CURB WIDTH: 25.3 FT (505) BRIDGE CURB TO CURB WIDTH: 25.3 FT (51) BRIDGE OUT TO OUT WIDTH: 25.3 FT (52) BRIDGE OUT TO OUT WIDTH: 25.3 FT (53) BRIDGE MEDIAN: NO MEDIAN (34) BRIDGE SKEW: 0 DEGREES (35) BRIDGE FLARE: NOT APLICABLE (55) BINDGE CLERARANCE ON ROADWAY: 24.0 FT (54) MIN VERTICAL CLEARANCE ON ROADWAY: 24.0 FT (54) MIN VERTICAL UNDERCLEARANCE IN OT APHICABLE	AST REGULAR INSPECTION: 1/14/2 INSPECTION FREQUENCY (MONTHS):	24
BRIDGE OWNER: LAUDERDALE COUNTY FIPS CODE: 00000 ROAD NAME: LAWRENCE RD. CROSSING: BRANCH LOCATION: W. OF CROCKETT IDENTIFICATION (16a,b) LATITUDE: N 35.86886 DEGREES (17a,b) LONGITUDE: N 35.86886 DEGREES (17b,b) LONGITUDE: N 35.86886 DEGREES (104) NATIONAL (26) FUNCTION (98b) PERCENT SHARE: NOT APPLICABLE BRIDGE TYPE AND MATERIAL (99) BORDER BRIDGE STATE CODE: NOT APPLICABLE BRIDGE TYPE AND MATERIAL (33a) MAIN SPAN MATERIAL: CONCRETE (44a) APPR SPAN MATERIAL: CONCRETE (44a) APPR SPAN MATERIAL: NOT APPLICABLE (45) NUMBER OF MAIN SPANS: 3 (46) NUMBER OF APPROACH SPANS: 3 (46) NUMBER OF APPROACH SPANS: 3 (46) NUMBER OF APPROACH SPANS: 3 (46) NUMBER OF MAIN SPANS: 3 (46) NUMBER OF APROACH SPANS: 3 (47) TYPE OF SURFACE: ADD DECK PROTECTION: A) TYPE OF SURFACE: ASPHALT B) TYPE MEMBRANE: NOT (17) TYPE OF SURFACE: ASPHALT B) TYPE MEMBRANE: NONE (17) TYPE OF SURFACE: ASPHALT B) TYPE MEMBRANE: NONE (17) TYPE OF SURFACE: WATERWAY (22b) NUMBER OF LANES CARRIED BY BRIDGE: 2 (22b) NUMBER OF LANES CARRIED BY BRIDGE: 2 (22) APPROACH ROADWAY (W/ SHLDS) WIDTH: 25.3 FT (50) BIGGE GURT TO OUT WIDTH: 25.3 FT (51) BRIDGE CURB TO CURB WIDTH: 25.3 FT (52) BRIDGE CURB TO CURB WIDTH: 25.3 FT (53) BRIDGE MEDIAN: NO MEDIAN (54) VERTUAL CLEARANCE OVER RD: NO RESTRICTION (41) MI HORIZONTAL CLEARANCE OVER RD: NO RESTRICTION (54) VERT UNDERCLER: NOT APHLICABLE (54) MIN VERTICAL UNDERCLEARANCE WER D: NOT APPLICABLE (54) MIN VERTICAL UNDERCLEARANCE WER D: NOT APPLICABLE (54) MIN VERTICAL UNDERCLEARANCE WER D: NOT APPLICABLE (54) MIN VERTICAL UNDERCLEARANCE WER RD: NOT APPLICABLE (54) MIN VERTICAL UNDERCLEARANCE WER RD: NOT APPLICABLE (54) MIN VERTICAL UNDERCLE	AST REGULAR INSPECTION: 1/14/2	
BRIDGE OWNER: LAUDERDALE COUNTY FIPS CODE: 00000 ROAD NAME: LAWRENCE RD. CROSSING: BRANCH LOCATION: W. OF CROCKETT IDENTIFICATION (112) METS NE (114) NATIONAL (26) FUNCTION (27) SPAN MATERIAL: CONCRETE (13) MAIN SPAN MATERIAL: CONCRETE (14a) APPR SPAN MATERIAL: CONCRETE (14b) NUMBER OF MAIN SPANS: (17) TYPE OF OECK: (17) TYPE OF OECK: (17) TYPE OF DECK: (17) TYPE OF DECK: (17) TYPE OF SURFACE: (17) STRUCTURE (27) YEAR THE BRIDGE WAS BUILT: (27) YEAR THE BRIDGE: (28) NUMBER OF LANES CARRIED BY BRIDGE: (29) NUMER OF LANES CARRIED BY BRIDGE: (20) NUMER OF LANES CARRIED BY BRIDGE: (20) NUMER OF LANES CARRIED BY BRIDGE: (20) SUBSTRUC (30) BRIDGE CURB WIDTH: (20) BRIDGE LENGTH: (31) BRIDGE CURB WIDTH: (32) BRIDGE CURB WIDTH: (33) BRIDGE CURB WIDTH: (34) BRIDGE SKEW: (35) BRIDGE FLARE: (35) BRIDGE FLARE: (36) DECK ECO (37) TYPE OF W (37) TYPE OF W (36) TRAFFIC S (37) TYPE OF W (37) TYPE OF W (38) BRIDGE FLARE: (39) BRIDGE FLARE: (30) BRIDGE FLARE: (30) BRIDGE FLARE: (31) BRIDGE FLARE: (31) BRIDGE FLARE: (32) BRIDGE FLARE: (33) BRIDGE FLARE: (34) BRIDGE FLARE: (35) BRIDGE FLARE: (36) DECK ECO (37) TYPE OF W (37) TYPE OF W (38) BRIDGE FLARE: (38		
BRIDGE OWNER: LAUDERDALE COUNTY FIPS CODE: 00000 ROAD NAME: LAWRENCE RD. CROSSING: BRANCH LOCATION: W. OF CROCKETT (16a,b) LATITUDE: N 35.86886 DEGREES (17a,b) LONGITUDE: W 89.37906 DEGREES (104) NATIONAI (26) FUNCTOO (39b) PERCENT SHARE: NG (39b) PERCENT SHARE: NG (43a) MAIN SPAN MATERIAL: CONCRETE (43a) MAIN SPAN MATERIAL: CONCRETE (43a) MAIN SPAN MATERIAL: NOT APPLICABLE (43b) NUMBER OF APPROACH SPANS: 3 (46) NUMBER OF APPROACH SPANS: 3 (46) NUMBER OF APPROACH SPANS: 3 (46) NUMBER OF APPROACH SPANS: 3 (47) TYPE OF BEIDGE WAS BUILT: 1950 (107) TYPE OF WEARING SURFACE AND DECK PROTECTION: A) TYPE OF SURFACE: ASPHALT B) TYPE MEMBRANE: NONE (27) YEAR THE BRIDGE WAS BUILT: 1950 (106) YEAR THE BRIDGE WAS REHABILITATED: N/A (42a) SERVICE ON BRIDGE: HIGHWAY (42b) UNDER BRIDGE: WAS BUILT: 1950 (106) YEAR THE BRIDGE WAS REHABILITATED: N/A (42a) SERVICE ON BRIDGE: WATERWAY (22b) NUMBER OF LANES CARRIED BY BRIDGE: 0 (49) MAXIMUM SPAN LENGTH: 57.1 FFT (50a) LET SIDEWALK WIDTH: 57.1 FFT (50a) LET SIDEWALK WIDTH: 25.3 FFT (51) BRIDGE CURB TO CURB WIDTH: 25.3 FFT (52) BRIDGE FLARE: NO MEDIAN (34) BRIDGE SKEW: 0 DEGREES (35) BRIDGE FLARE: NO MEDIAN (35) BRIDGE FLARE: NO REDARE (35) BRIDGE FLARE: NO RADWAY: 24.0 FFT (37) YEAR OF UNCENTRICAL CLEARANCE OVER RD: NO RESTRUCTION (39) SRIDGE FLARE: NO REDARE (30) MIN VERTICAL CLEARANCE OVER RD: NO RESTRUCTION (47) MIN HORIZONTAL CLEARANCE OVER RD: NO RESTRUCTION (47) MIN HORIZONTAL CLEARANCE OVER RD: NO RESTRUCTION (47) MIN HORIZONTAL CLEARANCE OVER RD: NO REDARE (57) TYPE OF AND ALE CLEARANCE OVER RD: NO RESTRUCTION (57) YEAR OF UNCENTAL CLEARANCE OVER RD: NO REDARE (57) MIN VERTICAL CLEARANCE OVER RD: NO RESTRUCTION (57) YEAR OF UNCENTAL CLEARANCE OVER RD: NO REDARE (57) MIN VERTICAL CLEARANCE OVER RD: NO REDARE (57) YEAR OF UNCENTAL CLEARANCE OVER RD: NO REDARE (57) TYPE OF AND ALCEARANCE OVER RD: NO REDARE (57) TYPE OF AND ALCEAR		
BRIDGE OWNER: LAUDERDALE COUNTY FIPS CODE: 00000 ROAD NAME: LAWRENCE RD. CROSSING: BRANCH LOCATION: W. OF CROCKETT IDENTIFICATION (16a,b) LATITUDE: N 35.86886 DEGREES (17a,b) LONGITUDE: W 89.37906 DEGREES (17a,b) LONGITUDE: W 89.37906 DEGREES (17a,b) LONGITUDE: W 89.37906 DEGREES (104) NATIONAI (26) FUNCTION (29) BORDER BRIDGE STATE CODE: N/A (39) BORDER BRIDGE NUMBER: NOT APPLICABLE (43a) MAIN SPAN MATERIAL: CONCRETE (44a) APPR SPAN MATERIAL: CONCRETE (44a) APPR SPAN MATERIAL: CONCRETE (44a) APPR SPAN MATERIAL: NOT APPLICABLE (45) NUMBER OF MAIN SPANS: 3 (46) NUMBER OF LANES CARRIED BY BRIDGE: 2 (27) YEAR THE BRIDGE WAS BUILT: 1950 (106) YEAR THE BRIDGE WAS REHABILITATED: N/A (22) APPROACH ROADWAY (W/SHLDS) WIDTH: 90.0 FT (49) NOTAL BRIDGE LENGTH: 57.1 FT (50) LIEFT SIDEWALK WIDTH: 0.0 FT (49) NAXIMUM SPAN LENGTH: 19.0 FT (49) TOTAL BRIDGE LENGTH: 75.1 FT (50) RIGHT SIDEWALK WIDTH: 25.3 FT (50) RIGHT SIDEWALK WIDTH: 25.3 FT (51) BRIDGE CURB WIDTH: 25.3 FT (52) APPROACH ROADWAY (W/SHLDS) WIDTH: 25.3 FT (53) BRIDGE MELIAN: NO MEDIAN (54) BRIDGE KEW: 0 DEGREES (55) NIN VERTICAL CLEARANCE OVER RD: NO RESTRICTION (55) TYPE OF WIDTH: 25.3 FT (55) MIN VERTICAL CLEARANCE OVER RD: NO RESTRICTION (56) TOTAL PR (57) TYPE OF WIDTH: 75.1 FT (50) BRIDGE FLARE: NO FLARE (50) MIN VERTICAL CLEARANCE OVER RD: NO RESTRICTION (55) ROADWAY (W/SHLDS) WIDTH: 25.3 FT (55) RADEWAS NO MEDIAN: NO MEDIAN (56) ROADWAY (W/SHLDS) WIDTH: 25.		2020
BRIDGE OWNER: LAUDERDALE COUNTY FIPS CODE: 00000 ROAD NAME: LAWRENCE RD. CROSSING: BRANCH LOCATION: W. OF CROCKETT (16a,b) LATITUDE: N 35.86886 DEGREES (112) MEETS NG (16a,b) LATITUDE: N 35.86886 DEGREES (114) NATIONAI (26) FUNCTION (26) FUNCTION (26) FUNCTION (26) FUNCTION (26) FUNCTION (27) YEAR THE BRIDGE WAS REHABILITATED: NONE C) TYPE OF WEARING SURFACE AND DECK PROTECTION: ATTENDE WAS BUILT: 1950 (106) YEAR THE BRIDGE WAS REHABILITATED: NONE C) TYPE OF DECK: CONCRETE (27) YEAR THE BRIDGE WAS REHABILITATED: NONE C) TYPE OF SURFACE: ASPHALT (27) YEAR THE BRIDGE WAS REHABILITATED: NONE C) TYPE OF DECK: CONCRETE (27) YEAR THE BRIDGE WAS REHABILITATED: NONE C) TYPE OF DECK: WATERWAY (28) NUMBER OF LANES CARRIED BY BRIDGE: 2 (28b) NUMBER OF LANES CARRIED BY BRIDGE: 2 (27) STRUCTUR (50) RIGHT SIDEWALK WIDTH: 0.0 FT (51) BRIDGE CURB WIDTH: 25.3 FT (52) BRIDGE CURB WIDTH: 25.3 FT (53) BRIDGE MEDIAN: NO MEDIAN (34) BRIDGE SKEW: 0 D DEGREES (35) BRIDGE FLARE: NO FLARE (35) BRIDGE FLARE: NO FLARE	· · · · · · · · · · · · · · · · · · ·	
BRIDGE OWNER: LAUDERDALE COUNTY FIPS CODE: 00000 ROAD NAME: LAWRENCE RD. CROSSING: BRANCH LOCATION: W. OF CROCKETT IDENTIFICATION (16a,b) LATITUDE: N 35.86886 DEGREES (17a,b) LONGITUDE: W 89.37906 DEGREES (104) NATIONAL (98) BORDER BRIDGE STATE CODE: N/A (99) BORDER BRIDGE STATE CODE: N/A (43a) MAIN SPAN MATERIAL: CONCRETE (44a) APPR SPAN MATERIAL: CONCRETE (44a) APPR SPAN MATERIAL: NOT APPLICABLE (45) NUMBER OF MAIN SPANS: 3 (46) NUMBER OF MAIN SPANS: 3 (46) NUMBER OF APPROACH SPANS: 0 (107) TYPE OF DECK: CONCRETE PRECAST PANELS (108) TYPE OF SURFACE: ASPHALT: 05 (107) TYPE OF DECK: CONCRETE PRECAST PANELS (108) TYPE OF SURFACE: ASPHALT: 05 (107) TYPE OF DECK: CONCRETE PRECAST PANELS (108) TYPE OF SURFACE: ASPHALT: 05 (107) TYPE OF SURFACE: ASPHALT: 05 (107) TYPE OF SURFACE: ASPHALT: 05 (107) TYPE OF SURFACE: ASPHALT: 05 (108) TYPE OF SURFACE: ASPHALT: 05 (109) SUBERSTRIC (27) YEAR THE BRIDGE WAS BUILT: 1950 (109) YEAR THE BRIDGE WAS BUILT: 1950 (27) YEAR THE BRIDGE WAS BUILT: 1950 (28) NUMBER OF LANES CARRIED BY BRIDGE: 2 (28b) NUMBER OF LANES WIDTH: 25.3 FT (50) SUERTRIC DATA (50) STRUCTURE (50) SUERTRIC DATA (51) BRIDGE UNDTH: 25.3 FT (52) BRIDGE OUT TO OUT WIDTH: 25.3 FT (53) STRUCTURE (54) BRIDGE MEDIAN: NO MEDIAN (34) BRIDGE SKEW: 0 DEGRESS	• ,	
BRIDGE OWNER: LAUDERDALE COUNTY FIPS CODE: 00000 ROAD NAME: LAWRENCE RD. CROSSING: BRANCH LOCATION: W. OF CROCKETT (16a,b) LATITUDE: N 35.86886 DEGREES (17a,b) LONGITUDE: W 89.37906 DEGREES (104) NATIONAL (26) FUNCTION (98) BORDER BRIDGE STATE CODE: N/A (99) BORDER BRIDGE STATE CODE: N/A (99) BORDER BRIDGE NUMBER: NOT APPLICABLE (102) TRAFFIC I (103) TEMPORA (104) NATIONAL (104) NATIONAL (105) TEMPORA (107) TYPE OF MAIN SPANS: (107) TYPE OF MAIN SPANS: (107) TYPE OF MAIN SPANS: (107) TYPE OF WEARING SURFACE AND DECK PROTECTION: A) TYPE OF SURFACE: ASPHALT B) TYPE MEMBRANE: NOTAPPLICABLE (27) YEAR THE BRIDGE WAS BUILT: 1950 (106) YEAR THE BRIDGE WAS BUILT: 1950 (27) YEAR THE BRIDGE WAS REHABILITATED: N/A (22) SUPERSTRIC (23) NUMBER OF LANES UNDER THE BRIDGE: 0 (27) YEAR THE BRIDGE WAS REHABILITATED: N/A (242) SERVICE ON BRIDGE: 4 (27) YEAR THE BRIDGE WAS REHABILITATED: N/A (26) NUMBER OF LANES UNDER THE BRIDGE: 0 (27) YEAR THE BRIDGE WAS REHABILITATED: N/A (26) NUMBER OF LANES UNDER THE BRIDGE: 0 (31) DESIGN LC (48) MAXIMUM SPAN LENGTH: 57.1 FT (50) DICATE THE BRIDGE LENGTH: 57.1 FT (50) NIGHT SIDEWALK WIDTH: 0.0 FT (51) BRIDGE CURB NO CURB WIDTH: 24 FT (72) APPROACH ROADWAY (W/ SHLDS) WIDTH: 29.9 FT (75) TYPE OF WIGHT POSTIC (76) LERGTHON (76) LERGTHON (76) LERGTHON (76) LERGTHON (76) LERGTHON (76) LERGTHON (76) LENGTHON (76) LENGT	Y IMPROVEMENT COST: \$493,00	
BRIDGE OWNER: LAUDERDALE COUNTY FIPS CODE: 00000 ROAD NAME: LAWRENCE RD. CROSSING: BRANCH LOCATION: W. OF CROCKETT IDENTIFICATION (16a,b) LATITUDE: N 35.86886 DEGREES (17a,b) LONGITUDE: W 89.37906 DEGREES (17a,b) LONGITUDE: W 89.37906 DEGREES (104) NATIONAL (26) FUNCTION (98) BORDER BRIDGE STATE CODE: N/A (98) BORDER BRIDGE STATE CODE: N/A (98) BORDER BRIDGE NUMBER: NOT APPLICABLE (102) TRAFFICI (103) TEMPORA (43a) MAIN SPAN MATERIAL: CONCRETE (44a) APPR SPAN MATERIAL: CONCRETE (44a) APPR SPAN MATERIAL: NOT APPLICABLE (45) NUMBER OF MAIN SPANS: 3 (46) NUMBER OF APPROACH SPANS: 0 (17) TYPE OF WEARING SURFACE AND DECK PROTECTION: A) TYPE OF SURFACE: ASPHALT B) TYPE MEMBRANE: NOTAPPLICABLE (27) YEAR THE BRIDGE WAS BUILT: 1950 (106) YEAR THE BRIDGE WAS BUILT: 1950 (106) YEAR THE BRIDGE WAS REHABILITATED: N/A (42a) SERVICE ON BRIDGE: 2 (28b) NUMBER OF LANES CARRIED BY BRIDGE: 2 (28b) NUMBER OF LANES CARRIED BY BRIDGE: 2 (48) MAXIMUM SPAN LENGTH: 19.0 FT (49) TOTAL BRIDGE LENGTH: 57.1 FT (50) LEFT SIDEWALK WIDTH: 0.0 FT (51) BRIDGE CURB TO CURB WIDTH: 25.3 FT (52) APPROACH ROADWAY (W/ SHLDS) WIDTH: 29.9 FT (55) LEPT OF UNCOLT WIDTH: 29.9 FT (56) LEPT OF UNCOLT WIDTH: 29.9 FT (57) TYPE OF UNCOLT WIDTH: 29.9 FT (58) LEPT OF UNCOLT WIDTH: 29.9 FT (59) LEPT OF UNCOLT WIDTH: 29.9 FT (50) LEPT OF UNCOLT WIDTH: 29.9 FT (51) LEPT OF UNCOLT WIDTH: 29.9 FT	MPROVEMENT: 80.	
BRIDGE OWNER: LAUDERDALE COUNTY FIPS CODE: 00000 ROAD NAME: LAWRENCE RD. CROSSING: BRANCH LOCATION: W. OF CROCKETT IDENTIFICATION (16a,b) LATITUDE: N 35.86886 DEGREES (112) MEETS NE (112) TRAFFICI (112) TRAFFICI (113) TEMPORA (110) NATIONAL (110) NATIONAL (110) NATIONAL (111) NATIONAL (111) NATIONAL (112) TEMPORA (110) NATIONAL (110) NATIONAL (111) NATIONAL (111) NATIONAL (111) NATIONAL (111) NATIONAL (112) TRAFFICI (111) NATIONAL (111) NATIONAL (111) NATIONAL (112) TRAFFICI (112) TRAFFICI (113) SEMPORA (110) NATIONAL (110) NATIONAL (111) NATIONAL (111) NATIONAL (111) NATIONAL (111) NATIONAL (111) NATIONAL (112) TEMPORA (110) NATIONAL (111) NATIONAL (111) NATIONAL (111) NATIONAL (111) NATIONAL (111) NATIONAL (112) TEMPORA (110) NATIONAL (111) NATIONAL (111) NATIONAL (111) NATIONAL (111) NATIONAL (111) NATIONAL (111) NATIONAL (112) NOAC (111) SCOURC (111) SCO		1 FT
BRIDGE OWNER: LAUDERDALE COUNTY FIPS CODE: 00000 ROAD NAME: LAWRENCE RD. CROSSING: BRANCH LOCATION: W. OF CROCKETT IDENTIFICATION (16a,b) LATITUDE: N 35.86886 DEGREES (17a,b) LONGITUDE: W 89.37906 DEGREES (17a,b) LONGITUDE: W 89.37906 DEGREES (104) NATIONAL (26) FUNCTION (98b) PERCENT SHARE: NVA (99) BORDER BRIDGE STATE CODE: N/A (99) BORDER BRIDGE NUMBER: NOT APPLICABLE (43a) MAIN SPAN MATERIAL: CONCRETE (44a) APPR SPAN MATERIAL: NOT APPLICABLE (45) NUMBER OF MAIN SPANS: 3 (46) NUMBER OF APIROACH SPANS: 3 (107) TYPE OF SURFACE: CONCRETE PRECAST PANELS (108) TYPE OF SURFACE: NOTAPPLICABLE (107) TYPE OF SURFACE: AND DECK PROTECTION: (107) TYPE OF SURFACE: NOTAPPLICABLE (108) TYPE OF SURFACE: NOTAPPLICABLE (109) TYPE OF SURFACE: NOTAPPLICABLE (100) TYPE OF SURFACE: NOTAPPLICABLE (101) TYPE OF SURFACE: NOTAPPLICABLE (101) TYPE OF SURFACE: NOTAPPLICABLE (102) TYPE PROTECTION: NONE (106) YEAR THE BRIDGE WAS BUILT: 1950 (106) YEAR THE BRIDGE WAS BUILT: 1950 (106) YEAR THE BRIDGE WAS REHABILITATED: N/A (100) SERVICE (100) SERVICE (220) UNDER BRIDGE: VATERWAY (220) UNDER BRIDGE: WATERWAY (220) UNDER BRIDGE: (200) (41) WT POSTIN (420) UNDER BRIDGE: (200) (41) WT POSTIN (421) MAXIMUM SPAN LENGTH: 19.0 FT (43) MAXIMUM SPAN LENGTH: 19.0 FT (44) MAXIMUM SPAN LENGTH: 57.1 FT (500) RIGHT SIDEWALK WIDTH: 0.0 FT (500) RIGHT SIDEWALK WIDTH: 0.0 FT (500) RIGHT SIDEWALK WIDTH: 0.0 FT (501) BRIDGE CURB TO CURB WIDTH: 24 FT		
BRIDGE OWNER: LAUDERDALE COUNTY FIPS CODE: 00000 ROAD NAME: LAWRENCE RD. CROSSING: BRANCH LOCATION: W. OF CROCKETT IDENTIFICATION (16a,b) LATITUDE: N 35.86886 DEGREES (17a,b) LONGITUDE: N 89.37906 DEGREES (17a,b) LONGITUDE: N 89.37906 DEGREES (104) NATIONAL (98a) BORDER BRIDGE STATE CODE: N/A (98b) PERCENT SHARE: N/A (99) BORDER BRIDGE NUMBER: NOT APPLICABLE BRIDGE TYPE AND MATERIAL (43a) MAIN SPAN MATERIAL: CONCRETE (44a) APPR SPAN MATERIAL: CONCRETE (44a) APPR SPAN MATERIAL: NOT APPLICABLE (45) NUMBER OF MAIN SPANS: 3 (46) NUMBER OF APPROACH SPANS: 0 (107) TYPE OF DECK: CONCRETE PRECAST PANELS (108) TYPE OF WEARING SURFACE AND DECK PROTECTION: A) TYPE OF SURFACE: ASPHALT B) TYPE MEMBRANE: NONE (27) YEAR THE BRIDGE WAS BUILT: 1950 (27) YEAR THE BRIDGE WAS REHABILITATED: NAN (42a) SERVICE ON BRIDGE: WAS REHABILITATED: NAN (22b) NUMBER OF LANES CARRIED BY BRIDGE: 2 (28b) NUMBER OF LANES UNDER THE BRIDGE: 0 (48) MAXIMUM SPAN LENGTH: 19.0 FT (50a) LEFT SIDEWALK WIDTH: 0.0 FT (50b) RIGHT SIDEWALK WIDTH: 0.0 FT		-
BRIDGE OWNER: LAUDERDALE COUNTY FIPS CODE: 00000 ROAD NAME: LAWRENCE RD. CROSSING: BRANCH LOCATION: W. OF CROCKETT IDENTIFICATION (16a,b) LATITUDE: N 35.86886 DEGREES (17a,b) LONGITUDE: W 89.37906 DEGREES (104) NATIONAL (26) FUNCTION (104) NATIONAL (26) FUNCTION (104) NATIONAL (26) FUNCTION (104) NATIONAL (26) FUNCTION (104) NATIONAL (26) FUNCTION (104) NATIONAL (26) FUNCTION (101) PARALLEI (102) TRAFFIC I (102) TRAFFIC I (103) TEMPORA (100) ATEMPORA (100) ATEMPORA (101) NATIONAL (37) HISTORIC (44a) APPR SPAN MATERIAL: NOT APPLICABLE (45) NUMBER OF MAIN SPANS: (46) NUMBER OF APPROACH SPANS: (107) TYPE OF WEARING SURFACE AND DECK PROTECTION: A) TYPE OF SURFACE: SONCRETE PRECAST PANELS (108) TYPE OF WEARING SURFACE AND DECK PROTECTION: A) TYPE OF SURFACE: SONCRETE PRECAST PANELS (106) TYPE OF WEARING SURFACE AND DECK PROTECTION: A) TYPE OF SURFACE: SONCRETE PRECAST PANELS (106) YEAR THE BRIDGE WAS BUILT: 1950 (106) YEAR THE BRIDGE WAS BUILT: 1950 (106) YEAR THE BRIDGE WAS BUILT: 1950 (106) YEAR THE BRIDGE WAS REHABILITATED: NAA (42a) SERVICE ON BRIDGE: HIGHWAY (22b) NUMBER OF LANES UNDER THE BRIDGE: 0 (41) WT POSTIN (70) BRIDGE C (28b) NUMBER OF LANES UNDER THE BRIDGE: 0 (43) MAXIMUM SPAN LENGTH: 19.0 FT (44) MAXIMUM SPAN LENGTH: 19.0 FT (49) TOTAL BRIDGE LENGTH: 57.1 FT (50a) LEFT SIDEWALK WIDTH: 0.0 FT	CONDITION RATING:	5
BRIDGE OWNER: LAUDERDALE COUNTY FIPS CODE: 00000 ROAD NAME: LAWRENCE RD. CROSSING: BRANCH LOCATION: W. OF CROCKETT IDENTIFICATION (16a,b) LATITUDE: N 35.86886 DEGREES (17a,b) LONGITUDE: W 89.37906 DEGREES (198a) BORDER BRIDGE STATE CODE: N/A (98b) PERCENT SHARE: N/A (99) BORDER BRIDGE NUMBER: NOT APPLICABLE (43a) MAIN SPAN MATERIAL: CONCRETE (10) NATIONAL (44a) APPR SPAN MATERIAL: NOT APPLICABLE (10) NATIONAL (45) NUMBER OF MAIN SPANS: 3 (46) NUMBER OF APPROACH SPANS: 0 (10) TYPE OF DECK: CONCRETE PRECAST PANELS (10) TYPE OF SURFACE: ASPHALT B) TYPE MEMBRANE: NONE (27) YEAR THE BRIDGE WAS BUILT: 1950 (122) TYPE ROTECTION: NONE (123) SERVICE ON BRIDGE: MATERIAL (242) UNDER BRIDGE: WATERWAY (42a) SERVICE ON BRIDGE: MATERIAL (243) NUMBER OF LANES CARRIED BY BRIDGE: 0 (243) NUMBER OF LANES CARRIED BY BRIDGE: 0 (443) NUMBER OF LANES CARRIED BY BRIDGE: 0		0000
BRIDGE OWNER: LAUDERDALE COUNTY FIPS CODE: 00000 ROAD NAME: LAWRENCE RD. CROSSING: BRANCH LOCATION: W. OF CROCKETT IDENTIFICATION (16a,b) LATITUDE: N 35.86886 DEGREES (17a,b) LONGITUDE: W 89.37906 DEGREES (17a,b) LONGITUDE: W 89.37906 DEGREES (104) NATIONAL (98b) PERCENT SHARE: NVA (99b) PERCENT SHARE: NVA (99b) PERCENT SHARE: NVA (99b) PERCENT SHARE: NOT APPLICABLE (102) TRAFFIC I (101) PARALLEI (102) TRAFFIC I (103) TEMPORA (110) NATIONAL (37) HISTORIC (103) TEMPORA (110) NATIONAL (37) HISTORIC (104) NATIONAL (37) HISTORIC (105) SUPERSTR (106) TYPE OF WEARING SURFACE AND DECK PROTECTION: A) TYPE OF SURFACE: ASPHALT B) TYPE MEMBRANE: NORE (106) TYPE PROTECTION: NORE (27) YEAR THE BRIDGE WAS BUILT: 1950 (106) YEAR THE BRIDGE WAS REHABILITATED: NVA (42a) SERVICE ON BRIDGE: MIGHEWAY (25) NUMBER OF LANES CARRIED BY BRIDGE: 2 (26b) NUMBER OF LANES CARRIED BY BRIDGE: 2 (28b) NUMBER OF LANES CARRIED BY BRIDGE: 2 (28b) NUMBER OF LANES CARRIED BY BRIDGE: 2 (28b) NUMBER OF LANES CARRIED BY BRIDGE: 2 (48) MAXIMUM SPAN LENGTH: 19.0 FT	H ROADWAY ALIGNMENT:	8
BRIDGE OWNER: LAUDERDALE COUNTY FIPS CODE: 00000 ROAD NAME: LAWRENCE RD. CROSSING: BRANCH LOCATION: W. OF CROCKETT IDENTIFICATION (16a,b) LATITUDE: N 35.86886 DEGREES (17a,b) LONGITUDE: W 89.37906 DEGREES (104) NATIONAL (98b) PERCENT SHARE: N WA (99b) PERCENT SHARE: NVA (99b) PERCENT SHARE: NVA (99b) PERCENT SHARE: NVA (99b) PERCENT SHARE: NVA (99b) PERCENT SHARE: NVA (101) PARALLEI (102) TRAFFIC I (103) TRMPORA (104) NATIONAL (104) NATIONAL (102) TRAFFIC I (103) TRMPORA (104) NATIONAL (104) NATIONAL (104) NATIONAL (105) SUPERSTR (06) SUBSTRUCE (105) SUPERSTR (06) SUBSTRUCE (105) SUPERSTR (06) SUBSTRUCE (106) SUBSTRUCE (106) SUBSTRUCE (107) TYPE OF WEARING SURFACE AND DECK PROTECTION: A) TYPE OF SURFACE: ASPHALT B) TYPE MEMBRANE: NONE (27) YEAR THE BRIDGE WAS BUILT: 1950 (106) YEAR THE BRIDGE WAS REHABILITATED: N/A (422) SERVICE ON BRIDGE: HIGHWAY (425) UNDER BRIDGE: WAS REHABILITATED: N/A (426) NUMBER OF LANES CARRIED BY BRIDGE: 2 (28b) NUMBER OF LANES CARRIED BY BRIDGE: 2 (67) STRUCTUFE (68) DECK GEO (69) LINDERCIE (60) LINDERCIE		6
BRIDGE OWNER: LAUDERDALE COUNTY FIPS CODE: 00000 ROAD NAME: LAWRENCE RD. CROSSING: BRANCH LOCATION: W. OF CROCKETT (16a,b) LATITUDE: N 35.86886 DEGREES (17a,b) LONGITUDE: W 89.37906 DEGREES (104) NATIONAL (26) FUNCTION (98b) PERCENT SHARE: NVA (99b) BORDER BRIDGE STATE CODE: N/A (99b) PERCENT SHARE: NOT APPLICABLE (102) TRAFFIC I (101) PARALLEI (102) TRAFFIC I (103) TEMPORA (100) NATIONAL (37) HISTORIC (43a) MAIN SPAN MATERIAL: CONCRETE (44a) APPR SPAN MATERIAL: NOT APPLICABLE (45) NUMBER OF MAIN SPANS: 3 (46) NUMBER OF APPROACH SPANS: 3 (46) NUMBER OF APPROACH SPANS: 3 (107) TYPE OF SURFACE: AND DECK PROTECTION: (107) TYPE OF SURFACE: ASPHALT B) TYPE MEMBRANE: ONORE C) TYPE PROTECTION: NONE (27) YEAR THE BRIDGE WAS BUILT: 1950 (106) YEAR THE BRIDGE WAS REHABILITATED: N/A (42a) SERVICE ON BRIDGE: HIGHWAY (42b) UNDER BRIDGE: MAS REHABILITATED: N/A (42a) SERVICE ON BRIDGE: 4 (28a) NUMBER OF LANES CARRIED BY BRIDGE: 2 (28b) NUMBER OF LANES UNDER THE BRIDGE: 0 (67) STRUCTURE (67) STRUCTURE (70) STRUCTURE (70) STRUCTURE (71) STRUCTURE (EARANCE RATING:	4 N
BRIDGE OWNER: LAUDERDALE COUNTY FIPS CODE: 00000 ROAD NAME: LAWRENCE RD. CROSSING: BRANCH LOCATION: W. OF CROCKETT (16a,b) LATITUDE: N 35.86886 DEGREES (17a,b) LONGITUDE: W 89.37906 DEGREES (104) NATIONAL (98a) BORDER BRIDGE STATE CODE: N/A (98b) PERCENT SHARE: NVA (99b) PERCENT SHARE: NVA (99b) BORDER BRIDGE NUMBER: NOT APPLICABLE (102) TRAFFIC I (103) TEMPORA (101) PARALLEI (103) TEMPORA (101) NATIONAL (37) HISTORIC (44a) APPR SPAN MATERIAL: CONCRETE (44a) APPR SPAN MATERIAL: NOT APPLICABLE (45) NUMBER OF MAIN SPANS: 3 (46) NUMBER OF APPROACH SPANS: 0 (107) TYPE OF DECK: CONCRETE PRECAST PANELS (108) TYPE OF SURFACE: AND DECK PROTECTION: A) TYPE OF SURFACE: ASPHALT B) TYPE MEMBRANE: NONE (107) TYPE OF SURFACE: ASPHALT B) TYPE MEMBRANE: NONE (108) TYPE OF SURFACE: ASPHALT B) TYPE MEMBRANE: NONE (27) YEAR THE BRIDGE WAS BUILT: 1950 (106) YEAR THE BRIDGE WAS REHABILITATED: N/A (42a) SERVICE ON BRIDGE: WATERWAY (28a) NUMBER OF LANES CARRIED BY BRIDGE: 2 (70) BRIDGE FOR (70) BRIDGE FOR (71) STARMARA (72) STARMARARARARARARARARAR		6 4
BRIDGE OWNER: LAUDERDALE COUNTY FIPS CODE: 00000 ROAD NAME: LAWRENCE RD. CROSSING: BRANCH LOCATION: W. OF CROCKETT IDENTIFICATION (16a,b) LATITUDE: N 35.86886 DEGREES (17a,b) LONGITUDE: W 89.37906 DEGREES (104) NATIONAL (26) FUNCTION (101) PARALLEI (26) FUNCTION (101) PARALLEI (102) TRAFFIC I (102) TRAFFIC I (103) TEMPORA (100) NATIONAL (26) FUNCTION (101) PARALLEI (102) TRAFFIC I (102) TRAFFIC I (103) TEMPORA (110) NATIONAL (37) HISTORIC (43a) MAIN SPAN MATERIAL: NOT APPLICABLE (44a) APPR SPAN MATERIAL: NOT APPLICABLE (45) NUMBER OF MAIN SPANS: 3 (46) NUMBER OF MAIN SPANS: 3 (47) YFE OF SURFACE: AND DECK PROTECTION: NONE (41) DESIGN LC WEIGHT POSTI (70) BRIDGE WAS REHABILITATED: N/AA (42a) SERVICE ON BRIDGE: HIGHWAY (42b) UNDER BRIDGE: WAATERWAY		6
BRIDGE OWNER: LAUDERDALE COUNTY FIPS CODE: 00000 ROAD NAME: LAWRENCE RD. CROSSING: BRANCH LOCATION: W. OF CROCKETT IDENTIFICATION (16a,b) LATITUDE: N 35.86886 DEGREES (17a,b) LONGITUDE: W 89.37906 DEGREES (104) NATIONAL (98a) BORDER BRIDGE STATE CODE: N/A (98b) PERCENT SHARE: N/A (99b) BORDER BRIDGE NUMBER: NOT APPLICABLE (102) TRAFFIC I (101) PARALLEI (102) TRAFFIC I (103) TEMPORA (110) NATIONAL (43a) MAIN SPAN MATERIAL: CONCRETE (44a) APPR SPAN MATERIAL: NOT APPLICABLE (45) NUMBER OF MAIN SPANS: 3 (46) NUMBER OF MAIN SPANS (58) DECK: (59) SUPERSTRUE (60) SUBSTRUE (61) STREAM C (62) CULVERT ON (61) STREAM C (62) CULVERT ON (61) DESIGN LUC (61) DESIGN	APPRAISAL	
BRIDGE OWNER: LAUDERDALE COUNTY FIPS CODE: 00000 ROAD NAME: LAWRENCE RD. CROSSING: BRANCH LOCATION: W. OF CROCKETT IDENTIFICATION (16a,b) LATITUDE: N 35.86886 DEGREES (17a,b) LONGITUDE: W 89.37906 DEGREES (104) NATIONAL (98a) BORDER BRIDGE STATE CODE: N/A (98b) PERCENT SHARE: N/A (99) BORDER BRIDGE NUMBER: NOT APPLICABLE (102) TRAFFICI BRIDGE TYPE AND MATERIAL (43a) MAIN SPAN MATERIAL: CONCRETE (44a) APPR SPAN MATERIAL: NOT APPLICABLE (45) NUMBER OF MAIN SPANS: 3 (46) NUMBER OF MAIN SPANS: 3 (46) NUMBER OF APPROACH SPANS: 0 (107) TYPE OF DECK: CONCRETE PRECAST PANELS (108) TYPE OF WEARING SURFACE AND DECK PROTECTION: A) TYPE OF SURFACE: ASPHALT B) TYPE MEMBRANE: NONE (27) YEAR THE BRIDGE WAS BUILT: 1950 (106) YEAR THE BRIDGE WAS REHABILITATED: N/A	NG STATUS: WEIGHT POSTED	-
BRIDGE OWNER: LAUDERDALE COUNTY FIPS CODE: 00000 ROAD NAME: LAWRENCE RD. CROSSING: BRANCH LOCATION: W. OF CROCKETT IDENTIFICATION (16a,b) LATITUDE: N 35.866886 DEGREES (17a,b) LONGITUDE: W 89.37906 DEGREES (104) NATIONAL (98a) BORDER BRIDGE STATE CODE: N/A (98b) PERCENT SHARE: N/A (99) BORDER BRIDGE NUMBER: NOT APPLICABLE (102) TRAFFIC I (101) PARALLEI (102) TRAFFIC I (103) TEMPORA (101) NATIONAL (37) HISTORIC (43a) MAIN SPAN MATERIAL: CONCRETE (44a) APPR SPAN MATERIAL: NOT APPLICABLE (45) NUMBER OF MAIN SPANS: 3 (46) NUMBER OF APPROACH SPANS: 0 (107) TYPE OF DECK: CONCRETE PRECAST PANELS (108) TYPE OF WEARING SURFACE AND DECK PROTECTION: A) TYPE OF SURFACE: ASPHALT B) TYPE MEMBRANE: NONE (27) YEAR THE BRIDGE WAS BUILT: 1950	· ,	5
BRIDGE OWNER: LAUDERDALE COUNTY FIPS CODE: 00000 ROAD NAME: LAWRENCE RD. CROSSING: BRANCH LOCATION: W. OF CROCKETT (16a,b) LATITUDE: N 35.86886 DEGREES (17a,b) LONGITUDE: W 89.37906 DEGREES (17a,b) LONGITUDE: W 89.37906 DEGREES (142) MEETS NE (142) MEETS NE (142) MEETS NE (144) NATIONAL (26) FUNCTION (101) PARALLEI (102) TRAFFIC I (103) TEMPORA (101) PARALLEI (103) TEMPORA (103) TEMPORA (104) NATIONAL (26) FUNCTION (101) PARALLEI (102) TRAFFIC I (103) TEMPORA (110) NATIONAL (37) HISTORIC (31) DESIGN LO WEIGHT POSTI	ING (3 OR MORE AXLES): ALL LEGAL LO	
BRIDGE OWNER: LAUDERDALE COUNTY FIPS CODE: 00000 ROAD NAME: LAWRENCE RD. CROSSING: BRANCH LOCATION: W. OF CROCKETT IDENTIFICATION (16a,b) LATITUDE: N 35.86886 DEGREES (17a,b) LONGITUDE: W 89.37906 DEGREES (17a,b) LONGITUDE: W 89.37906 DEGREES (104) NATIONAL (98a) BORDER BRIDGE STATE CODE: N/A (98b) PERCENT SHARE: NVA (99) BORDER BRIDGE NUMBER: NOT APPLICABLE (102) TRAFFIC I (103) TEMPORA (104) NATIONAL (26) FUNCTION (101) PARALLEI (102) TRAFFIC I (103) TEMPORA (110) NATIONAL (37) HISTORIC (43a) MAIN SPAN MATERIAL: NOT APPLICABLE (45) NUMBER OF MAIN SPANS: 3 (46) NUMBER OF MAIN SPANS: 3 (46) NUMBER OF APPROACH SPANS: 0 (107) TYPE OF DECK: CONCRETE PRECAST PANELS (108) TYPE OF WEARING SURFACE AND DECK PROTECTION: A) TYPE OF SURFACE: ASPHALT B) TYPE MEMBRANE: NORE (21) DESIGNAL	ING (2 AXLE VEHICLES): ALL LEGAL LO	
BRIDGE OWNER: LAUDERDALE COUNTY FIPS CODE: 00000 ROAD NAME: LAWRENCE RD. CROSSING: BRANCH LOCATION: W. OF CROCKETT IDENTIFICATION (16a,b) LATITUDE: N 35.86886 DEGREES (17a,b) LONGITUDE: W 89.37906 DEGREES (17a,b) LONGITUDE: W 89.37906 DEGREES (104) NATIONAL (98a) BORDER BRIDGE STATE CODE: N/A (98b) PERCENT SHARE: N/A (99b) PERCENT SHARE: N/A (99b) BORDER BRIDGE NUMBER: NOT APPLICABLE (102) TRAFFIC I (103) TEMPORA (100) NATIONAL (43a) MAIN SPAN MATERIAL: CONCRETE (44a) APPR SPAN MATERIAL: NOT APPLICABLE (45) NUMBER OF MAIN SPANS: 3 (46) NUMBER OF MAIN SPANS: 3 (46) NUMBER OF APPROACH SPANS: 0 (107) TYPE OF DECK: CONCRETE PRECAST PANELS (108) TYPE OF WEARING SURFACE AND DECK PROTECTION: A) TYPE OF SURFACE: ASPHALT B) TYPE MEMBRANE: NOT		wN
BRIDGE OWNER: LAUDERDALE COUNTY FIPS CODE: 00000 ROAD NAME: LAWRENCE RD. CROSSING: BRANCH LOCATION: W. OF CROCKETT IDENTIFICATION (16a,b) LATITUDE: N 35.86886 DEGREES (17a,b) LONGITUDE: W 89.37906 DEGREES (17a,b) LONGITUDE: W 89.37906 DEGREES (104) NATIONAL (26) FUNCTION (98b) PERCENT SHARE: N/A (99) BORDER BRIDGE STATE CODE: N/A (99) BORDER BRIDGE NUMBER: NOT APPLICABLE (102) TRAFFIC I (103) TEMPORA (110) NATIONAL (43a) MAIN SPAN MATERIAL: CONCRETE (44a) APPR SPAN MATERIAL: NOT APPLICABLE (45) NUMBER OF MAIN SPANS: 3 (46) NUMBER OF APPROACH SPANS: 0 (107) TYPE OF DECK: CONCRETE PRECAST PANELS (108) TYPE OF WEARING SURFACE AND DECK PROTECTION: A) TYPE OF SURFACE: ASPHALT	GN LOAD AND WEIGHT POSTING	
BRIDGE OWNER: LAUDERDALE COUNTY FIPS CODE: 00000 ROAD NAME: LAWRENCE RD. CROSSING: BRANCH LOCATION: W. OF CROCKETT IDENTIFICATION (16a,b) LATITUDE: N 35.86886 DEGREES (17a,b) LONGITUDE: W 89.37906 DEGREES (17a,b) LONGITUDE: W 89.37906 DEGREES (104) NATIONAL (98a) BORDER BRIDGE STATE CODE: N/A (98b) PERCENT SHARE: N/A (99) BORDER BRIDGE NUMBER: NOT APPLICABLE BRIDGE TYPE AND MATERIAL (43a) MAIN SPAN MATERIAL: CONCRETE (44a) APPR SPAN MATERIAL: NOT APPLICABLE (45) NUMBER OF MAIN SPANS: 3 (46) NUMBER OF APPROACH SPANS: 0 (107) TYPE OF DECK: CONCRETE PRECAST PANELS (108) TYPE OF WEARING SURFACE AND DECK PROTECTION: (104) NATIONAL (59) SUPERSTR (60) SUBSTRUC	CONDITION (IF APPLICABLE):	N
BRIDGE OWNER: LAUDERDALE COUNTY FIPS CODE: 00000 ROAD NAME: LAWRENCE RD. CROSSING: BRANCH LOCATION: W. OF CROCKETT IDENTIFICATION (16a,b) LATITUDE: N 35.86886 DEGREES (17a,b) LONGITUDE: W 89.37906 DEGREES (104) NATIONAL (98a) BORDER BRIDGE STATE CODE: N/A (98b) PERCENT SHARE: N/A (99) BORDER BRIDGE NUMBER: NOT APPLICABLE BRIDGE TYPE AND MATERIAL (43a) MAIN SPAN MATERIAL: CONCRETE (44a) APPR SPAN MATERIAL: NOT APPLICABLE (45) NUMBER OF MAIN SPANS: 3 (46) NUMBER OF APPROACH SPANS: 0 (107) TYPE OF DECK: CONCRETE PRECAST PANELS (45) SUPERSTR	HANNEL AND CHANNEL PROTECTION:	6
BRIDGE OWNER: LAUDERDALE COUNTY FIPS CODE: 00000 ROAD NAME: LAWRENCE RD. CROSSING: BRANCH LOCATION: W. OF CROCKETT IDENTIFICATION (16a,b) LATITUDE: N 35.86886 DEGREES (112) MEETS NE (112) MEETS NE (104) NATIONAL (98a) BORDER BRIDGE STATE CODE: N/A (98b) PERCENT SHARE: NOT APPLICABLE (101) PARALLEL (102) TRAFFIC I (103) TEMPORA (103) TEMPORA (103) TEMPORA (110) NATIONAL (103) TEMPORA (110) NATIONAL (103) TEMPORA (110) NATIONAL (103) TEMPORA (110) NATIONAL (103) TEMPORA (110) NATIONAL (37) HISTORIC (45) NUMBER OF MAIN SPANS: 3 (46) NUMBER OF APPROACH SPANS: 0 (58) DECK: (70) OUNERDET		6
BRIDGE OWNER: LAUDERDALE COUNTY FIPS CODE: 00000 ROAD NAME: LAWRENCE RD. CROSSING: BRANCH LOCATION: W. OF CROCKETT IDENTIFICATION (16a,b) LATITUDE: N 35.86886 DEGREES (17a,b) LONGITUDE: W 89.37906 DEGREES (104) NATIONAL (98a) BORDER BRIDGE STATE CODE: N/A (98b) PERCENT SHARE: N/A (99b) PERCENT SHARE: NOT APPLICABLE (102) TRAFFIC I (103) TEMPORA (100) NATIONAL (43a) MAIN SPAN MATERIAL: CONCRETE (44a) APPR SPAN MATERIAL: NOT APPLICABLE (45) NUMBER OF MAIN SPANS: 3 (70) DECK	RUCTURE:	6
BRIDGE OWNER: LAUDERDALE COUNTY FIPS CODE: 00000 ROAD NAME: LAWRENCE RD. CROSSING: BRANCH LOCATION: W. OF CROCKETT IDENTIFICATION (16a,b) LATITUDE: N 35.86886 DEGREES (17a,b) LONGITUDE: W 89.37906 DEGREES (104) NATIONAL (98a) BORDER BRIDGE STATE CODE: N/A (98b) PERCENT SHARE: N/A (98b) PERCENT SHARE: NOT APPLICABLE (101) PARALLEL (102) TRAFFIC I (103) TEMPORA (110) NATIONAL (43a) MAIN SPAN MATERIAL: CONCRETE (44a) APPR SPAN MATERIAL: NOT APPLICABLE		7
BRIDGE OWNER: LAUDERDALE COUNTY FIPS CODE: 00000 ROAD NAME: LAWRENCE RD. CROSSING: BRANCH LOCATION: W. OF CROCKETT IDENTIFICATION (16a,b) LATITUDE: N 35.86886 DEGREES (17a,b) LONGITUDE: W 89.37906 DEGREES (104) NATIONAL (98a) BORDER BRIDGE STATE CODE: N/A (98b) PERCENT SHARE: N/A (99) BORDER BRIDGE NUMBER: NOT APPLICABLE (102) TRAFFIC I (103) TEMPORA (110) NATIONAL (43a) MAIN SPAN MATERIAL: CONCRETE (37) HISTORIC	- CONDITION RATINGS	
BRIDGE OWNER: LAUDERDALE COUNTY FIPS CODE: 00000 ROAD NAME: LAWRENCE RD. CROSSING: BRANCH LOCATION: W. OF CROCKETT (16a,b) LATITUDE: N 35.86886 DEGREES (17a,b) LONGITUDE: W 89.37906 DEGREES (104) NATIONAL (98a) BORDER BRIDGE STATE CODE: N/A (98b) PERCENT SHARE: N/A (98b) PERCENT SHARE: NOT APPLICABLE (102) TRAFFIC I (103) TEMPORA (110) NATIONAL (43a) MAIN SPAN MATERIAL: CONCRETE (37) HISTORIC	NOT BEEN DETERMINED	
BRIDGE OWNER: LAUDERDALE COUNTY FIPS CODE: 00000 ROAD NAME: LAWRENCE RD. CROSSING: BRANCH LOCATION: W. OF CROCKETT (16a,b) LATITUDE: N 35.86886 DEGREES (17a,b) LONGITUDE: W 89.37906 DEGREES (17a,b) LONGITUDE: W 89.37906 DEGREES (104) NATIONAL (98a) BORDER BRIDGE STATE CODE: N/A (98b) PERCENT SHARE: N/A (99) BORDER BRIDGE NUMBER: NOT APPLICABLE (102) TRAFFIC I (103) TEMPORA (110) NATIONAL	CAL CLASS: HISTORICAL SIGNIFICANCE HAS	
BRIDGE OWNER: LAUDERDALE COUNTY FIPS CODE: 00000 ROAD NAME: LAWRENCE RD. CROSSING: BRANCH LOCATION: W. OF CROCKETT IDENTIFICATION (16a,b) LATITUDE: N 35.86886 DEGREES (112) MEETS NE (17a,b) LONGITUDE: W 89.37906 DEGREES (104) NATIONAL (98a) BORDER BRIDGE STATE CODE: N/A (98b) PERCENT SHARE: N/A (101) PARALLEI (102) TRAFFIC I (102) TRAFFIC I (103) TEMPORA	L TRUCK ROUTE: NOT ON TRUCK NETWO	
BRIDGE OWNER: LAUDERDALE COUNTY FIPS CODE: 00000 ROAD NAME: LAWRENCE RD. CROSSING: BRANCH LOCATION: W. OF CROCKETT IDENTIFICATION (16a,b) LATITUDE: N 35.86886 DEGREES (17a,b) LONGITUDE: W 89.37906 DEGREES (104) NATIONAL (98a) BORDER BRIDGE STATE CODE: N/A (26) FUNCTION (98b) PERCENT SHARE: N/A	ARY BRIDGE: NOT APPLICA	-
BRIDGE OWNER: LAUDERDALE COUNTY FIPS CODE: 00000 ROAD NAME: LAWRENCE RD. CROSSING: BRANCH LOCATION: W. OF CROCKETT IDENTIFICATION (16a,b) LATITUDE: N 35.86886 DEGREES (17a,b) LONGITUDE: W 89.37906 DEGREES (104) NATIONAL (98a) BORDER BRIDGE STATE CODE: N/A (26) FUNCTION		
BRIDGE OWNER: LAUDERDALE COUNTY FIPS CODE: 00000 ROAD NAME: LAWRENCE RD. CROSSING: BRANCH LOCATION: W. OF CROCKETT IDENTIFICATION (16a,b) LATITUDE: N 35.86886 DEGREES (112) MEETS NE (17a,b) LONGITUDE: W 89.37906 DEGREES (104) NATIONAL		
BRIDGE OWNER: LAUDERDALE COUNTY FIPS CODE: 00000 ROAD NAME: LAWRENCE RD. CROSSING: BRANCH LOCATION: W. OF CROCKETT IDENTIFICATION (16a,b) LATITUDE: N 35.86886 DEGREES (112) MEETS NE		-
BRIDGE OWNER: LAUDERDALE COUNTY FIPS CODE: 00000 ROAD NAME: LAWRENCE RD. CROSSING: BRANCH LOCATION: W. OF CROCKETT IDENTIFICATION	L HIGHWAY SYSTEM: NOT A NHS RO	-
BRIDGE OWNER: LAUDERDALE COUNTY FIPS CODE: 00000 ROAD NAME: LAWRENCE RD. CROSSING: BRANCH LOCATION: W. OF CROCKETT		YES
BRIDGE OWNER: LAUDERDALE COUNTY FIPS CODE: 00000 ROAD NAME: LAWRENCE RD. CROSSING: BRANCH		
BRIDGE OWNER: LAUDERDALE COUNTY FIPS CODE: 00000 ROAD NAME: LAWRENCE RD.	SUFFICIENCY RATING: 69.7	
BRIDGE OWNER: LAUDERDALE COUNTY FIPS CODE: 00000	LOG MILE: 1.17	
BRIDGE OWNER: LAUDERDALE COUNTY	COUNTY SEQUENCE: 1	
	SPECIAL CASE: 0	
BRIDGE ID NUMBER: 49S82160001	ROUTE: 00822	
	COUNTY: LAUDERDALE	
	OF TRANSPORTATION	
TENNESSEE INVENTORY AND APPRAISAL REPOR	T DEPARTMENT	
NATIONAL BRIDGE INVENTORY	TDOT	

and its production pursuant to a public document records request does not waive the provisions of §409

NATIONAL BRIDGE INVENTOR TENNESSEE INVENTORY AND APPRAIS	TN
BRIDGE ID NUMBER: 49F00120003	COUNTY: LAUDERDALE
BRIDGE OWNER: LAUDERDALE COUNTY	ROUTE: 00822
FIPS CODE: 00000	SPECIAL CASE: 0
ROAD NAME: ESPY PARK RD.	COUNTY SEQUENCE: 1
CROSSING: HALLS CREEK	LOG MILE: 2.18
LOCATION: W. OF CROCKETT	SUFFICIENCY RATING: 60.4
IDENTIFICATION	
(16a,b) LATITUDE: N 35.86322 DEGREES	(112) MEETS NBIS BRIDGE LENGTH: YES
(17a,b) LONGITUDE: W 89.36419 DEGREES	(104) NATIONAL HIGHWAY SYSTEM: NOT A NHS ROUTE
(98a) BORDER BRIDGE STATE CODE: N/A	(26) FUNCTIONAL CLASS: RURAL MINOR COLLECTOR
(98b) PERCENT SHARE: N/A	(101) PARALLEL BRIDGE: NO PARALLEL BRIDGE
(99) BORDER BRIDGE NUMBER: NOT APPLICABLE	(102) TRAFFIC DIR: 2-WAY TRAFFIC
BRIDGE TYPE AND MATERIAL	(103) TEMPORARY BRIDGE: NOT APPLICABLE
-	(110) NATIONAL TRUCK ROUTE: NOT ON TRUCK NETWORK
(43a) MAIN SPAN MATERIAL: CONCRETE (44a) APPR SPAN MATERIAL: NOT APPLICABLE	(37) HISTORICAL CLASS: HISTORICAL SIGNIFICANCE HAS
(Ha) ATTROFARMATERIAL. NOT ATTEICABLE	NOT BEEN DETERMINED
(45) NUMBER OF MAIN SPANS: 6	(58) DECK: 6
(46) NUMBER OF APPROACH SPANS: 0	(59) SUPERSTRUCTURE: 6
(107) TYPE OF DECK: CONCRETE CAST-IN-PLACE	(60) SUBSTRUCTURE: 5
(108) TYPE OF WEARING SURFACE AND DECK PROTECTION:	(61) STREAM CHANNEL AND CHANNEL PROTECTION: 6
A) TYPE OF SURFACE: ASPHALT	(62) CULVERT CONDITION (IF APPLICABLE):
B) TYPE MEMBRANE: NONE C) TYPE PROTECTION: NONE	DESIGN LOAD AND WEIGHT POSTING
•	(31) DESIGN LOADING: H-15-44
AGE AND SERVICE	WEIGHT POSTING (2 AXLE VEHICLES): ALL LEGAL LOADS
(27) YEAR THE BRIDGE WAS BUILT: 1958	WEIGHT POSTING (3 OR MORE AXLES): ALL LEGAL LOADS
(106) YEAR THE BRIDGE WAS REHABILITATED: N/A	(70) BRIDGE POSTING CODE: 5
(42a) SERVICE ON BRIDGE: HIGHWAY	(41) WT POSTING STATUS: WEIGHT POSTED
(42b) UNDER BRIDGE: WATERWAY	APPRAISAL
(28a) NUMBER OF LANES CARRIED BY BRIDGE: 2	(67) STRUCTURAL EVALUATION: 5
(28b) NUMBER OF LANES UNDER THE BRIDGE: 0	(68) DECK GEOMETRY: 4
	(69) UNDERCLEARANCE RATING: N
(48) MAXIMUM SPAN LENGTH: 43.0 FT	(71) WATERWAY ADEQUACY: 6
(49) TOTAL BRIDGE LENGTH: 214.9 FT	(72) APPROACH ROADWAY ALIGNMENT: 8
(50a) LEFT SIDEWALK WIDTH: 0.0 FT (50b) RIGHT SIDEWALK WIDTH: 0.0 FT	(36) TRAFFIC SAFETY FEATURES: 0000
(51) BRIDGE CURB TO CURB WIDTH: 24 FT	(113) SCOUR CONDITION RATING: 5
(52) BRIDGE OUT TO OUT WIDTH: 28.5 FT	RECOMMENDED IMPROVEMENTS
(32) APPROACH ROADWAY (W/ SHLDS) WIDTH: 29.9 FT	(75) TYPE OF WORK: BRIDGE WIDENING (NO DECK REPAIRS NEEDED)
(33) BRIDGE MEDIAN: NO MEDIAN	(76)LENGTH OF BRIDGE IMPROVEMENT:214.9 FT
(34) BRIDGE SKEW: 0 DEGREES	(94) BRIDGE IMPROVEMENT COST: \$221,000.00
(35) BRIDGE FLARE: NO FLARE	(95) ROADWAY IMPROVEMENT COST: \$23,000.00
(520) MIN VERTICAL CLEARANCE OVER RD: NO RESTRICTION	(96) TOTAL PROJECT COST: \$332,000.00
(47) MIN HORIZONTAL CLEARANCE ON ROADWAY: 24.0 FT	(97) YEAR OF IMPROVEMENT COST ESTIMATE: 2020
(54a) VERT UNDERCLR: NOT A HIGHWAY OR RAILROAD	INSPECTION DATES
(54b) MIN VERTICAL UNDERCLEARANCE: NOT APPLICABLE	(90) DATE OF LAST REGULAR INSPECTION: 1/27/2020
(55a) HORZ UNDERCLR: NOT A HIGHWAY OR RAILROAD	(91) REGULAR INSPECTION FREQUENCY (MONTHS): 24
(55b) MIN HORZ UNDERCLR ON RIGHT: NOT APPLICABLE	(93b) DATE OF LAST UNDERWATER INSP (MO/YR): N/A
(56) MIN HORZ UNDERCLR ON LEFT: NOT APPLICABLE	(92b) UNDERWATER INSP FREQUENCY (MONTHS): N
(38) NAV CONTROL: NO NAVIGATION CONTROL	(93c) DATE OF SPECIAL INSPECTION (MO/YR):N/A(92c) SPECIAL INSP FREQUENCY (MONTHS):N
(39) NAVIGATION VERTICAL CLEARANCE: N/A	
(116) LIFT BRIDGE VERT CLEARANCE: N/A	PRODUCED PURSUANT TO
(40) NAVIGATION HORZ CLEARANCE: N/A	PUBLIC RECORDS REQUEST
	This document is covered by 23 USC §409
PUBLICATION DATE	and its production pursuant to a public document records request does not

NATIONAL BRIDGE INVENTOR TENNESSEE INVENTORY AND APPRAIS	AL REPORT TN DEPARTMENT
	OF TRANSPORTATION
BRIDGE ID NUMBER: 49F00120005	COUNTY: LAUDERDALE
	ROUTE: 00822
FIPS CODE: 00000	SPECIAL CASE: 0
ROAD NAME: ESPY PARK RD. Crossing: S FK Forked Deer River	COUNTY SEQUENCE: 1 LOG MILE: 2.97
LOCATION: W. OF CROCKETT CO.	SUFFICIENCY RATING: 78.6
(16a,b) LATITUDE: N 35.86183 DEGREES	(112) MEETS NBIS BRIDGE LENGTH: YES
(17a,b) LONGITUDE: W 89.35014 DEGREES	(104) NATIONAL HIGHWAY SYSTEM: NOT A NHS ROUTE
(98a) BORDER BRIDGE STATE CODE: N/A	(26) FUNCTIONAL CLASS: RURAL MINOR COLLECTOR
(98b) PERCENT SHARE: N/A	(101) PARALLEL BRIDGE: NO PARALLEL BRIDGE
(99) BORDER BRIDGE NUMBER: NOT APPLICABLE	(102) TRAFFIC DIR: 2-WAY TRAFFIC
BRIDGE TYPE AND MATERIAL	(103) TEMPORARY BRIDGE: NOT APPLICABLE
(43a) MAIN SPAN MATERIAL: PRESTRESSED CONCRETE CONTINUOUS	 (110) NATIONAL TRUCK ROUTE: NOT ON TRUCK NETWORK (37) HISTORICAL CLASS: BRIDGE IS NOT ELIGIBLE FOR THE NATIONAL REGISTER
(44a) APPR SPAN MATERIAL: NOT APPLICABLE	
(45) NUMBER OF MAIN SPANS: 10	(58) DECK: 6
(46) NUMBER OF APPROACH SPANS: 0	(59) SUPERSTRUCTURE: 6
(107) TYPE OF DECK: CONCRETE PRECAST PANELS	(60) SUBSTRUCTURE: 6
(108) TYPE OF WEARING SURFACE AND DECK PROTECTION:	(61) STREAM CHANNEL AND CHANNEL PROTECTION: 6
A) TYPE OF SURFACE: MONOLITHIC CONCRETE	
B) TYPE MEMBRANE: NONE	
C) TYPE PROTECTION: EPOXY COATED REINFORCING	DESIGN LOAD AND WEIGHT POSTING
AGE AND SERVICE	(31) DESIGN LOADING: HS-20-44
(27) YEAR THE BRIDGE WAS BUILT: 1992	WEIGHT POSTING (2 AXLE VEHICLES): ALL LEGAL LOADS
(106) YEAR THE BRIDGE WAS REHABILITATED: N/A	WEIGHT POSTING (3 OR MORE AXLES): ALL LEGAL LOADS
(42a) SERVICE ON BRIDGE: HIGHWAY	(70) BRIDGE POSTING CODE: 5
(42b) UNDER BRIDGE: WATERWAY	(41) WT POSTING STATUS: OPEN
(28a) NUMBER OF LANES CARRIED BY BRIDGE: 2	APPRAISAL
(28b) NUMBER OF LANES UNDER THE BRIDGE: 0	(67) STRUCTURAL EVALUATION: 5
GEOMETRIC DATA	(68) DECK GEOMETRY: 6
(48) MAXIMUM SPAN LENGTH: 120.1 FT	(69) UNDERCLEARANCE RATING: N
(49) TOTAL BRIDGE LENGTH: 1140.1 FT	(71) WATERWAY ADEQUACY: 7
(50a) LEFT SIDEWALK WIDTH: 0.0 FT	(72) APPROACH ROADWAY ALIGNMENT: 8
(50b) RIGHT SIDEWALK WIDTH: 0.0 FT	(36) TRAFFIC SAFETY FEATURES: 1000 (113) SCOUR CONDITION RATING: 8
(51) BRIDGE CURB TO CURB WIDTH: 34.1 FT	
(52) BRIDGE OUT TO OUT WIDTH: 36.1 FT	RECOMMENDED IMPROVEMENTS
(32) APPROACH ROADWAY (W/ SHLDS) WIDTH: 32.2 FT	(75) TYPE OF WORK: BRIDGE REHABILITATION
(33) BRIDGE MEDIAN: NO MEDIAN	(76) LENGTH OF BRIDGE IMPROVEMENT: 1140.1 FT
(34) BRIDGE SKEW: 0 DEGREES	(94) BRIDGE IMPROVEMENT COST: \$6,192,000.00
(35) BRIDGE FLARE: NO FLARE	(95) ROADWAY IMPROVEMENT COST: \$620,000.00
(520) MIN VERTICAL CLEARANCE OVER RD: NO RESTRICTION	(96) TOTAL PROJECT COST: \$9,289,000.00
(47) MIN HORIZONTAL CLEARANCE ON ROADWAY: 33.8 FT	(97) YEAR OF IMPROVEMENT COST ESTIMATE: 2020
(54a) VERT UNDERCLR: NOT A HIGHWAY OR RAILROAD	INSPECTION DATES
(54b) MIN VERTICAL UNDERCLEARANCE: NOT APPLICABLE	(90) DATE OF LAST REGULAR INSPECTION: 1/21/2020
(55a) HORZ UNDERCLR: NOT A HIGHWAY OR RAILROAD	(91) REGULAR INSPECTION FREQUENCY (MONTHS): 24
(55b) MIN HORZ UNDERCLR ON RIGHT: NOT APPLICABLE	(93b) DATE OF LAST UNDERWATER INSP (MO/YR): N/A
(56) MIN HORZ UNDERCLR ON LEFT: NOT APPLICABLE	(92b) UNDERWATER INSP FREQUENCY (MONTHS): N
NAVIGATION DATA	(93c) DATE OF SPECIAL INSPECTION (MO/YR): N/A
(38) NAV CONTROL: NO NAVIGATION CONTROL	(92c) SPECIAL INSP FREQUENCY (MONTHS): N
(39) NAVIGATION VERTICAL CLEARANCE: N/A	
(116) LIFT BRIDGE VERT CLEARANCE: N/A	PRODUCED PURSUANT TO
(40) NAVIGATION HORZ CLEARANCE: N/A	PUBLIC RECORDS REQUEST This document is covered by 23 USC §409
	and its production pursuant to a public
PUBLICATION DATE	document records request does not

document records request does not waive the provisions of §409

NATIONAL BRIDGE INVENTOR TENNESSEE INVENTORY AND APPRAIS	TN
BRIDGE ID NUMBER: 49F00120007	COUNTY: LAUDERDALE
BRIDGE OWNER: LAUDERDALE COUNTY	ROUTE: 00822
FIPS CODE: 00000	SPECIAL CASE: 0
ROAD NAME: ESPY PARK RD.	COUNTY SEQUENCE: 1
CROSSING: OLD BED S.FRK.FRD.DEER R	LOG MILE: 3.53
LOCATION: AT CROCKETT CO LINE	SUFFICIENCY RATING: 97.6
(16a,b) LATITUDE: N 35.86197 DEGREES	(112) MEETS NBIS BRIDGE LENGTH: YES
(17a,b) LONGITUDE: W 89.34100 DEGREES	(104) NATIONAL HIGHWAY SYSTEM: NOT A NHS ROUTE
(98a) BORDER BRIDGE STATE CODE: N/A	(26) FUNCTIONAL CLASS: RURAL MINOR COLLECTOR
(98b) PERCENT SHARE: N/A	(101) PARALLEL BRIDGE: NO PARALLEL BRIDGE
(99) BORDER BRIDGE NUMBER: NOT APPLICABLE	(102) TRAFFIC DIR: 2-WAY TRAFFIC
	(103) TEMPORARY BRIDGE: NOT APPLICABLE
BRIDGE TYPE AND MATERIAL	(110) NATIONAL TRUCK ROUTE: NOT ON TRUCK NETWORK
(43a) MAIN SPAN MATERIAL: PRESTRESSED CONCRETE CONTINUOUS	(37) HISTORICAL CLASS: HISTORICAL SIGNIFICANCE HAS
(44a) APPR SPAN MATERIAL: NOT APPLICABLE	NOT BEEN DETERMINED
(45) NUMBER OF MAIN SPANS: 8	CONDITION RATINGS
(46) NUMBER OF APPROACH SPANS: 0	(58) DECK: 7
(107) TYPE OF DECK: CONCRETE PRECAST PANELS	(59) SUPERSTRUCTURE: 7
(108) TYPE OF WEARING SURFACE AND DECK PROTECTION:	(60) SUBSTRUCTURE: 7
A) TYPE OF SURFACE: MONOLITHIC CONCRETE	(61) STREAM CHANNEL AND CHANNEL PROTECTION: 7
B) TYPE MEMBRANE: NONE	(62) CULVERT CONDITION (IF APPLICABLE): N
C) TYPE PROTECTION: EPOXY COATED REINFORCING	DESIGN LOAD AND WEIGHT POSTING
AGE AND SERVICE	(31) DESIGN LOADING: HS-20-44
(27) YEAR THE BRIDGE WAS BUILT: 1996	WEIGHT POSTING (2 AXLE VEHICLES): ALL LEGAL LOADS
(106) YEAR THE BRIDGE WAS REHABILITATED: N/A	WEIGHT POSTING (3 OR MORE AXLES): ALL LEGAL LOADS
(42a) SERVICE ON BRIDGE: HIGHWAY	(70) BRIDGE POSTING CODE: 5
(42b) UNDER BRIDGE: WATERWAY	(41) WT POSTING STATUS: OPEN
(28a) NUMBER OF LANES CARRIED BY BRIDGE: 2	APPRAISAL
(28b) NUMBER OF LANES UNDER THE BRIDGE: 0	(67) STRUCTURAL EVALUATION: 7
GEOMETRIC DATA	(68) DECK GEOMETRY: 6
(48) MAXIMUM SPAN LENGTH: 60.0 FT	(69) UNDERCLEARANCE RATING: N
(49) TOTAL BRIDGE LENGTH: 452.1 FT	(71) WATERWAY ADEQUACY: 7
(50a) LEFT SIDEWALK WIDTH: 0.0 FT	(72) APPROACH ROADWAY ALIGNMENT: 8
(50b) RIGHT SIDEWALK WIDTH: 0.0 FT	(36) TRAFFIC SAFETY FEATURES: 1000
(51) BRIDGE CURB TO CURB WIDTH: 34.1 FT	(113) SCOUR CONDITION RATING: 8
(52) BRIDGE OUT TO OUT WIDTH: 36.1 FT	RECOMMENDED IMPROVEMENTS
(32) APPROACH ROADWAY (W/ SHLDS) WIDTH: 34.1 FT	(75) TYPE OF WORK: NOT APPLICABLE
(33) BRIDGE MEDIAN: NO MEDIAN	(76) LENGTH OF BRIDGE IMPROVEMENT: N/A
(34) BRIDGE SKEW: 0 DEGREES	(94) BRIDGE IMPROVEMENT COST:
(35) BRIDGE FLARE: NO FLARE	(95) ROADWAY IMPROVEMENT COST:
(520) MIN VERTICAL CLEARANCE OVER RD: NO RESTRICTION	(96) TOTAL PROJECT COST:
(47) MIN HORIZONTAL CLEARANCE ON ROADWAY: 33.8 FT	(97) YEAR OF IMPROVEMENT COST ESTIMATE:
(54a) VERT UNDERCLR: NOT A HIGHWAY OR RAILROAD	INSPECTION DATES
(54b) MIN VERTICAL UNDERCLEARANCE: NOT APPLICABLE	(90) DATE OF LAST REGULAR INSPECTION: 1/21/2020
(55a) HORZ UNDERCLR: NOT A HIGHWAY OR RAILROAD	(91) REGULAR INSPECTION FREQUENCY (MONTHS): 24
(55b) MIN HORZ UNDERCLR ON RIGHT: NOT APPLICABLE	(93b) DATE OF LAST UNDERWATER INSP (MO/YR): 08/2019
(56) MIN HORZ UNDERCLR ON LEFT: NOT APPLICABLE	(92b) UNDERWATER INSP FREQUENCY (MONTHS): Y60
NAVIGATION DATA	(93c) DATE OF SPECIAL INSPECTION (MO/YR): N/A
(38) NAV CONTROL: NO NAVIGATION CONTROL	(92c) SPECIAL INSP_FREQUENCY (MONTHS): N
(39) NAVIGATION VERTICAL CLEARANCE: N/A	PRODUCED PURSUANT TO
(116) LIFT BRIDGE VERT CLEARANCE: N/A	PUBLIC RECORDS REQUEST
(40) NAVIGATION HORZ CLEARANCE: N/A	This document is covered by 23 USC §409
PUBLICATION DATE	and its production pursuant to a public

This document is covered by 23 USC §40 and its production pursuant to a public document records request does not waive the provisions of §409

NATIONAL BRIDGE INVENTOR TENNESSEE INVENTORY AND APPRAIS	
BRIDGE ID NUMBER: 49\$82160005	COUNTY: LAUDERDALE
BRIDGE OWNER: LAUDERDALE COUNTY	ROUTE: 00823
FIPS CODE: 00000	SPECIAL CASE: 0
ROAD NAME: LAWRENCE RD.	COUNTY SEQUENCE: 1
CROSSING: DRAINAGE DITCH	LOG MILE: 2.09
LOCATION: W. OF CROCKETT CO.	SUFFICIENCY RATING: 96.1
	CLASSIFICATION
(16a,b) LATITUDE: N 35.86083 DEGREES	(112) MEETS NBIS BRIDGE LENGTH: YES
(17a,b) LONGITUDE: W 89.37633 DEGREES	(104) NATIONAL HIGHWAY SYSTEM: NOT A NHS ROUTE
(174,5) LONGTODE: W 89.57655 DEGREES (98a) BORDER BRIDGE STATE CODE: N/A	
(98b) PERCENT SHARE: N/A	(26) FUNCTIONAL CLASS: RURAL MINOR COLLECTOR (101) PARALLEL BRIDGE: NO PARALLEL BRIDGE
(99) BORDER BRIDGE NUMBER: NOT APPLICABLE	(102) TRAFFIC DIR: 2-WAY TRAFFIC
BRIDGE TYPE AND MATERIAL	(103) TEMPORARY BRIDGE: NOT APPLICABLE
(43a) MAIN SPAN MATERIAL: PRESTRESSED CONCRETE CONTINUOUS	(110) NATIONAL TRUCK ROUTE: NOT ON TRUCK NETWORK (37) HISTORICAL CLASS: HISTORICAL SIGNIFICANCE HAS NOT BEEN DETERMINED
(44a) APPR SPAN MATERIAL: NOT APPLICABLE	
(45) NUMBER OF MAIN SPANS: 3	(58) DECK: 7
(46) NUMBER OF APPROACH SPANS: 0	(59) SUPERSTRUCTURE: 8
(107) TYPE OF DECK: CONCRETE PRECAST PANELS	(60) SUBSTRUCTURE: 7
(108) TYPE OF WEARING SURFACE AND DECK PROTECTION:	(61) STREAM CHANNEL AND CHANNEL PROTECTION: 6
A) TYPE OF SURFACE: ASPHALT	
B) TYPE MEMBRANE: NONE	(62) CULVERT CONDITION (IF APPLICABLE): N
C) TYPE PROTECTION: EPOXY COATED REINFORCING	DESIGN LOAD AND WEIGHT POSTING
AGE AND SERVICE	(31) DESIGN LOADING: HS-20-44
(27) YEAR THE BRIDGE WAS BUILT: 1987	WEIGHT POSTING (2 AXLE VEHICLES): ALL LEGAL LOADS
(106) YEAR THE BRIDGE WAS REHABILITATED: N/A	WEIGHT POSTING (3 OR MORE AXLES): ALL LEGAL LOADS
(42a) SERVICE ON BRIDGE: HIGHWAY	(70) BRIDGE POSTING CODE: 5
(42b) UNDER BRIDGE: WATERWAY	(41) WT POSTING STATUS: OPEN
(28a) NUMBER OF LANES CARRIED BY BRIDGE: 2	APPRAISAL
(28b) NUMBER OF LANES UNDER THE BRIDGE: 0	(67) STRUCTURAL EVALUATION: 7
GEOMETRIC DATA	(68) DECK GEOMETRY: 5
(48) MAXIMUM SPAN LENGTH: 33.1 FT	(69) UNDERCLEARANCE RATING: N
(49) TOTAL BRIDGE LENGTH: 99.1 FT	(71) WATERWAY ADEQUACY: 7
(50a) LEFT SIDEWALK WIDTH: 0.0 FT	(72) APPROACH ROADWAY ALIGNMENT: 8
(50b) RIGHT SIDEWALK WIDTH: 0.0 FT	(36) TRAFFIC SAFETY FEATURES: 1000
(51) BRIDGE CURB TO CURB WIDTH: 27.9 FT	(113) SCOUR CONDITION RATING: 8
(52) BRIDGE OUT TO OUT WIDTH: 29.9 FT	RECOMMENDED IMPROVEMENTS
(32) APPROACH ROADWAY (W/ SHLDS) WIDTH: 29.9 FT	(75) TYPE OF WORK: NOT APPLICABLE
(33) BRIDGE MEDIAN: NO MEDIAN	(76) LENGTH OF BRIDGE IMPROVEMENT: N/A
(34) BRIDGE SKEW: 35 DEGREES	(94) BRIDGE IMPROVEMENT COST:
(35) BRIDGE FLARE: NO FLARE	(95) ROADWAY IMPROVEMENT COST:
(520) MIN VERTICAL CLEARANCE OVER RD: NO RESTRICTION	(96) TOTAL PROJECT COST:
(47) MIN HORIZONTAL CLEARANCE ON ROADWAY: 27.9 FT	(97) YEAR OF IMPROVEMENT COST ESTIMATE:
(54a) VERT UNDERCLR: NOT A HIGHWAY OR RAILROAD	INSPECTION DATES
(54b) MIN VERTICAL UNDERCLEARANCE: NOT APPLICABLE	(90) DATE OF LAST REGULAR INSPECTION: 1/21/2020
(55a) HORZ UNDERCLR: NOT A HIGHWAY OR RAILROAD	(91) REGULAR INSPECTION FREQUENCY (MONTHS): 24
(55b) MIN HORZ UNDERCLR ON RIGHT: NOT APPLICABLE	(93b) DATE OF LAST UNDERWATER INSP (MO/YR): N/A
(56) MIN HORZ UNDERCLR ON LEFT: NOT APPLICABLE	(92b) UNDERWATER INSP FREQUENCY (MONTHS):
	(93c) DATE OF SPECIAL INSPECTION (MO/YR): N/A
(38) NAV CONTROL: NO NAVIGATION CONTROL	(92c) SPECIAL INSP_FREQUENCY (MONTHS): N
(39) NAVIGATION VERTICAL CLEARANCE: N/A	
(116) LIFT BRIDGE VERT CLEARANCE: N/A	PRODUCED PURSUANT TO
(40) NAVIGATION HORZ CLEARANCE: N/A	PUBLIC RECORDS REQUEST
	This document is covered by 23 USC §409
PUBLICATION DATE	and its production pursuant to a public document records request does not

NATIONAL BRIDGE INVENTOR TENNESSEE INVENTORY AND APPRAIS	TNI
BRIDGE ID NUMBER: 49\$82160003	COUNTY: LAUDERDALE
BRIDGE OWNER: LAUDERDALE COUNTY	ROUTE: 00823
FIPS CODE: 00000	SPECIAL CASE: 0
ROAD NAME: LAWRENCE RD.	COUNTY SEQUENCE: 1
CROSSING: SUMROW CREEK	LOG MILE: 2.30
LOCATION: W. OF CROCKETT CO.	SUFFICIENCY RATING: 56.6
IDENTIFICATION	
(16a,b) LATITUDE: N 35.86456 DEGREES	(112) MEETS NBIS BRIDGE LENGTH: YES
(17a,b) LONGITUDE: W 89.37600 DEGREES	(104) NATIONAL HIGHWAY SYSTEM: NOT A NHS ROUTE
(98a) BORDER BRIDGE STATE CODE: N/A	(26) FUNCTIONAL CLASS: RURAL MINOR COLLECTOR
(98b) PERCENT SHARE: N/A	(101) PARALLEL BRIDGE: NO PARALLEL BRIDGE
(99) BORDER BRIDGE NUMBER: NOT APPLICABLE	(102) TRAFFIC DIR: 2-WAY TRAFFIC
BRIDGE TYPE AND MATERIAL	(103) TEMPORARY BRIDGE: NOT APPLICABLE
(43a) MAIN SPAN MATERIAL: PRESTRESSED CONCRETE CONTINUOUS	(110) NATIONAL TRUCK ROUTE:NOT ON TRUCK NETWORK(37) HISTORICAL CLASS:HISTORICAL SIGNIFICANCE HAS
(44a) APPR SPAN MATERIAL: NOT APPLICABLE	
(45) NUMBER OF MAIN SPANS: 3	
(46) NUMBER OF APPROACH SPANS: 0	(58) DECK: 7 (59) SUPERSTRUCTURE: 4
(107) TYPE OF DECK: CONCRETE PRECAST PANELS	(60) SUBSTRUCTURE: 7
(108) TYPE OF WEARING SURFACE AND DECK PROTECTION:	(60) SUBSTRUCTORE. 7 (61) STREAM CHANNEL AND CHANNEL PROTECTION: 6
A) TYPE OF SURFACE: MONOLITHIC CONCRETE	
B) TYPE MEMBRANE: NONE	
C) TYPE PROTECTION: EPOXY COATED REINFORCING	DESIGN LOAD AND WEIGHT POSTING
AGE AND SERVICE	(31) DESIGN LOADING: HS-20-44
(27) YEAR THE BRIDGE WAS BUILT: 1991	WEIGHT POSTING (2 AXLE VEHICLES): ALL LEGAL LOADS
(106) YEAR THE BRIDGE WAS REHABILITATED: N/A	WEIGHT POSTING (3 OR MORE AXLES):ALL LEGAL LOADS(70) BRIDGE POSTING CODE:5
(42a) SERVICE ON BRIDGE: HIGHWAY	(41) WT POSTING STATUS: WEIGHT POSTED
(42b) UNDER BRIDGE: WATERWAY	APPRAISAL
(28a) NUMBER OF LANES CARRIED BY BRIDGE: 2	
(28b) NUMBER OF LANES UNDER THE BRIDGE: 0	(67) STRUCTURAL EVALUATION:4(68) DECK GEOMETRY:5
GEOMETRIC DATA	(69) UNDERCLEARANCE RATING: N
(48) MAXIMUM SPAN LENGTH: 34.1 FT	(71) WATERWAY ADEQUACY: 7
(49) TOTAL BRIDGE LENGTH: 103.0 FT	(72) APPROACH ROADWAY ALIGNMENT: 6
(50a) LEFT SIDEWALK WIDTH: 0.0 FT	(36) TRAFFIC SAFETY FEATURES: 0000
(50b) RIGHT SIDEWALK WIDTH: 0.0 FT	(113) SCOUR CONDITION RATING: 8
(51) BRIDGE CURB TO CURB WIDTH: 27.9 FT	RECOMMENDED IMPROVEMENTS
(52) BRIDGE OUT TO OUT WIDTH: 30.2 FT	(75) TYPE OF WORK: BRIDGE REPLACEMENT
(32) APPROACH ROADWAY (W/ SHLDS) WIDTH: 33.1 FT	(76) LENGTH OF BRIDGE IMPROVEMENT: 131.2 FT
(33) BRIDGE MEDIAN: NO MEDIAN	(94) BRIDGE IMPROVEMENT COST: \$799,000.00
(34) BRIDGE SKEW: 0 DEGREES	(95) ROADWAY IMPROVEMENT COST: \$80,000.00
(35) BRIDGE FLARE: NO FLARE	(96) TOTAL PROJECT COST: \$1,199,000.00
(520) MIN VERTICAL CLEARANCE OVER RD: NO RESTRICTION (47) MIN HORIZONTAL CLEARANCE ON ROADWAY: 27.9 FT	(97) YEAR OF IMPROVEMENT COST ESTIMATE: 2020
(54a) VERT UNDERCLR: NOT A HIGHWAY OR RAILROAD	INSPECTION DATES
(54b) MIN VERTICAL UNDERCLEARANCE: NOT APPLICABLE	(90) DATE OF LAST REGULAR INSPECTION: 1/21/2020
(55a) HORZ UNDERCLR: NOT A HIGHWAY OR RAILROAD	(91) REGULAR INSPECTION FREQUENCY (MONTHS): 24
(55b) MIN HORZ UNDERCLR ON RIGHT: NOT APPLICABLE	(93b) DATE OF LAST UNDERWATER INSP (MO/YR): N/A
(56) MIN HORZ UNDERCLR ON LEFT: NOT APPLICABLE	(92b) UNDERWATER INSP FREQUENCY (MONTHS):
	(93c) DATE OF SPECIAL INSPECTION (MO/YR): N/A
(38) NAV CONTROL: NO NAVIGATION CONTROL	(92c) SPECIAL INSP_FREQUENCY (MONTHS): N
(39) NAVIGATION VERTICAL CLEARANCE: N/A	
(116) LIFT BRIDGE VERT CLEARANCE: N/A	PRODUCED PURSUANT TO
(40) NAVIGATION HORZ CLEARANCE: N/A	PUBLIC RECORDS REQUEST This document is covered by 23 USC §409
	and its production pursuant to a public
PUBLICATION DATE	document records request does not

NATIONAL BRIDGE INVENTORY TDOT **TENNESSEE INVENTORY AND APPRAISAL REPORT** DEPARTMENT OF TRANSPORTATION BRIDGE ID NUMBER: 49SR0190033 COUNTY: LAUDERDALE BRIDGE OWNER: CITY OF RIPLEY ROUTE: 01258 FIPS CODE: 63340 SPECIAL CASE: 0 ROAD NAME: HIGHLAND ST. COUNTY SEQUENCE: 1 CROSSING: CNIC RAILROAD LOG MILE: 1.61 LOCATION: IN RIPLEY SUFFICIENCY RATING: 84.5 IDENTIFICATION - CLASSIFICATION -(16a,b) LATITUDE: (112) MEETS NBIS BRIDGE LENGTH: YES Ν 35.74264 DEGREES (17a,b) LONGITUDE: (104) NATIONAL HIGHWAY SYSTEM: w 89.52942 DEGREES NOT A NHS ROUTE (98a) BORDER BRIDGE STATE CODE: N/A (26) FUNCTIONAL CLASS: **URBAN MINOR ARTERIAL** (98b) PERCENT SHARE: N/A (101) PARALLEL BRIDGE: **NO PARALLEL BRIDGE** (99) BORDER BRIDGE NUMBER: NOT APPLICABLE (102) TRAFFIC DIR: 2-WAY TRAFFIC (103) TEMPORARY BRIDGE: NOT APPLICABLE BRIDGE TYPE AND MATERIAL (110) NATIONAL TRUCK ROUTE: NOT ON TRUCK NETWORK (43a) MAIN SPAN MATERIAL: PRESTRESSED CONCRETE HISTORICAL SIGNIFICANCE HAS (37) HISTORICAL CLASS: CONTINUOUS NOT BEEN DETERMINED (44a) APPR SPAN MATERIAL: NOT APPLICABLE CONDITION RATINGS • (45) NUMBER OF MAIN SPANS: 3 (58) DECK: 7 (46) NUMBER OF APPROACH SPANS: 0 (59) SUPERSTRUCTURE: 5 (107) TYPE OF DECK: CONCRETE PRECAST PANELS (60) SUBSTRUCTURE: 7 (108) TYPE OF WEARING SURFACE AND DECK PROTECTION: (61) STREAM CHANNEL AND CHANNEL PROTECTION: Ν **MONOLITHIC CONCRETE** A) TYPE OF SURFACE: (62) CULVERT CONDITION (IF APPLICABLE): Ν **B) TYPE MEMBRANE:** NONE DESIGN LOAD AND WEIGHT POSTING EPOXY COATED REINFORCING C) TYPE PROTECTION: (31) DESIGN LOADING: HS-20-44 — AGE AND SERVICE -ALL LEGAL LOADS WEIGHT POSTING (2 AXLE VEHICLES): (27) YEAR THE BRIDGE WAS BUILT: 1987 WEIGHT POSTING (3 OR MORE AXLES): ALL LEGAL LOADS (106) YEAR THE BRIDGE WAS REHABILITATED: N/A (70) BRIDGE POSTING CODE: 5 (42a) SERVICE ON BRIDGE: **HIGHWAY-PEDESTRIAN** (41) WT POSTING STATUS: OPEN (42b) UNDER BRIDGE: RAILROAD APPRAISAL (28a) NUMBER OF LANES CARRIED BY BRIDGE: 2 (67) STRUCTURAL EVALUATION: 5 (28b) NUMBER OF LANES UNDER THE BRIDGE: 0 (68) DECK GEOMETRY: 5 GEOMETRIC DATA -(69) UNDERCLEARANCE RATING: 6 (48) MAXIMUM SPAN LENGTH: 84.0 FT (71) WATERWAY ADEQUACY: Ν (49) TOTAL BRIDGE LENGTH: 250.0 FT (72) APPROACH ROADWAY ALIGNMENT: 8 (50a) LEFT SIDEWALK WIDTH: 4.9 FT (36) TRAFFIC SAFETY FEATURES: 1000 (50b) RIGHT SIDEWALK WIDTH: 4.9 FT (113) SCOUR CONDITION RATING: Ν (51) BRIDGE CURB TO CURB WIDTH: 34.1 FT RECOMMENDED IMPROVEMENTS (52) BRIDGE OUT TO OUT WIDTH: 45.9 FT (75) TYPE OF WORK: NOT APPLICABLE (32) APPROACH ROADWAY (W/ SHLDS) WIDTH: 34.1 FT (76) LENGTH OF BRIDGE IMPROVEMENT: N/A **NO MEDIAN** (33) BRIDGE MEDIAN: (94) BRIDGE IMPROVEMENT COST: (34) BRIDGE SKEW: 0 DEGREES (95) ROADWAY IMPROVEMENT COST: (35) BRIDGE FLARE: NO FLARE (96) TOTAL PROJECT COST: (520) MIN VERTICAL CLEARANCE OVER RD: NO RESTRICTION (97) YEAR OF IMPROVEMENT COST ESTIMATE: (47) MIN HORIZONTAL CLEARANCE ON ROADWAY: 33.8 FT INSPECTION DATES (54a) VERT UNDERCLR: **RAILROAD BENEATH BRIDGE** 1/16/2020 (54b) MIN VERTICAL UNDERCLEARANCE: 25 FT (90) DATE OF LAST REGULAR INSPECTION: (55a) HORZ UNDERCLR: **RAILROAD BENEATH BRIDGE** (91) REGULAR INSPECTION FREQUENCY (MONTHS): 24 (55b) MIN HORZ UNDERCLR ON RIGHT: 14.11 FT (93b) DATE OF LAST UNDERWATER INSP (MO/YR): N/A (56) MIN HORZ UNDERCLR ON LEFT: NOT APPLICABLE (92b) UNDERWATER INSP FREQUENCY (MONTHS): Ν (93c) DATE OF SPECIAL INSPECTION (MO/YR): N/A - NAVIGATION DATA (38) NAV CONTROL: NOT APPLICABLE (92c) SPECIAL INSP FREQUENCY (MONTHS): Ν (39) NAVIGATION VERTICAL CLEARANCE: N/A **PRODUCED PURSUANT TO** (116) LIFT BRIDGE VERT CLEARANCE: N/A PUBLIC RECORDS REQUEST (40) NAVIGATION HORZ CLEARANCE: N/A This document is covered by 23 USC §409

NATIONAL BRIDGE INVENTOR TENNESSEE INVENTORY AND APPRAIS	TN
BRIDGE ID NUMBER: 49S81270001	COUNTY: LAUDERDALE
BRIDGE OWNER: LAUDERDALE COUNTY	ROUTE: 01440
FIPS CODE: 00000	SPECIAL CASE: 0
ROAD NAME: FORD STORE RD.	COUNTY SEQUENCE: 1
CROSSING: BRANCH	LOG MILE: 2.00
LOCATION: W OF HAYWOOD COUNTY	SUFFICIENCY RATING: 90.5
IDENTIFICATION	CLASSIFICATION
(16a,b) LATITUDE: N 35.79997 DEGREES	(112) MEETS NBIS BRIDGE LENGTH: YES
(17a,b) LONGITUDE: W 89.45369 DEGREES	(104) NATIONAL HIGHWAY SYSTEM: NOT A NHS ROUTE
(98a) BORDER BRIDGE STATE CODE: N/A	(26) FUNCTIONAL CLASS: RURAL MINOR COLLECTOR
(98b) PERCENT SHARE: N/A	(101) PARALLEL BRIDGE: NO PARALLEL BRIDGE
(99) BORDER BRIDGE NUMBER: NOT APPLICABLE	(102) TRAFFIC DIR: 2-WAY TRAFFIC
BRIDGE TYPE AND MATERIAL	(103) TEMPORARY BRIDGE: NOT APPLICABLE
	(110) NATIONAL TRUCK ROUTE: NOT ON TRUCK NETWORK
(43a) MAIN SPAN MATERIAL: CONCRETE CONTINUOUS (44a) APPR SPAN MATERIAL: NOT APPLICABLE	(37) HISTORICAL CLASS: BRIDGE IS NOT ELIGIBLE FOR THE NATIONAL REGISTER
(45) NUMBER OF MAIN SPANS: 2	CONDITION RATINGS
(46) NUMBER OF APPROACH SPANS: 0	(58) DECK: N
(107) TYPE OF DECK: CONCRETE CAST-IN-PLACE	(59) SUPERSTRUCTURE: N
(108) TYPE OF WEARING SURFACE AND DECK PROTECTION:	(60) SUBSTRUCTURE: N
A) TYPE OF SURFACE: MONOLITHIC CONCRETE	(61) STREAM CHANNEL AND CHANNEL PROTECTION: 6
B) TYPE MEMBRANE: NONE	(62) CULVERT CONDITION (IF APPLICABLE): 7
C) TYPE PROTECTION: EPOXY COATED REINFORCING	DESIGN LOAD AND WEIGHT POSTING
AGE AND SERVICE	(31) DESIGN LOADING: HS-20-44
(27) YEAR THE BRIDGE WAS BUILT: 1997	WEIGHT POSTING (2 AXLE VEHICLES): ALL LEGAL LOADS
(106) YEAR THE BRIDGE WAS BOILT. (106) YEAR THE BRIDGE WAS REHABILITATED: N/A	WEIGHT POSTING (3 OR MORE AXLES): ALL LEGAL LOADS
(42a) SERVICE ON BRIDGE: HIGHWAY	(70) BRIDGE POSTING CODE: 5
(42b) UNDER BRIDGE: WATERWAY	(41) WT POSTING STATUS: OPEN
(28a) NUMBER OF LANES CARRIED BY BRIDGE: 2	APPRAISAL
(28b) NUMBER OF LANES UNDER THE BRIDGE: 0	(67) STRUCTURAL EVALUATION: 7
GEOMETRIC DATA	(68) DECK GEOMETRY: 5
(48) MAXIMUM SPAN LENGTH: 20.0 FT	(69) UNDERCLEARANCE RATING: N
(49) TOTAL BRIDGE LENGTH: 40.0 FT	(71) WATERWAY ADEQUACY: 7
(50a) LEFT SIDEWALK WIDTH: 0.0 FT	(72) APPROACH ROADWAY ALIGNMENT: 6
(50b) RIGHT SIDEWALK WIDTH: 0.0 FT	(36) TRAFFIC SAFETY FEATURES: 0000
(51) BRIDGE CURB TO CURB WIDTH: 25.9 FT	(113) SCOUR CONDITION RATING: 8
(52) BRIDGE OUT TO OUT WIDTH: 30.8 FT	RECOMMENDED IMPROVEMENTS
(32) APPROACH ROADWAY (W/ SHLDS) WIDTH: 24.0 FT	(75) TYPE OF WORK: NOT APPLICABLE
(33) BRIDGE MEDIAN: NO MEDIAN	(76) LENGTH OF BRIDGE IMPROVEMENT: N/A
(34) BRIDGE SKEW: 15 DEGREES	(94) BRIDGE IMPROVEMENT COST:
(35) BRIDGE FLARE: NO FLARE	(95) ROADWAY IMPROVEMENT COST:
(520) MIN VERTICAL CLEARANCE OVER RD: NO RESTRICTION	(96) TOTAL PROJECT COST:
(47) MIN HORIZONTAL CLEARANCE ON ROADWAY: 30.8 FT	(97) YEAR OF IMPROVEMENT COST ESTIMATE:
(54a) VERT UNDERCLR: NOT A HIGHWAY OR RAILROAD	INSPECTION DATES
(54b) MIN VERTICAL UNDERCLEARANCE: NOT APPLICABLE	(90) DATE OF LAST REGULAR INSPECTION: 1/9/2020
(55a) HORZ UNDERCLR: NOT A HIGHWAY OR RAILROAD	(91) REGULAR INSPECTION FREQUENCY (MONTHS): 24
(55b) MIN HORZ UNDERCLR ON RIGHT: NOT APPLICABLE	(93b) DATE OF LAST UNDERWATER INSP (MO/YR): N/A
(56) MIN HORZ UNDERCLR ON LEFT: NOT APPLICABLE	(92b) UNDERWATER INSP FREQUENCY (MONTHS):
NAVIGATION DATA	(93c) DATE OF SPECIAL INSPECTION (MO/YR): N/A
(38) NAV CONTROL: NO NAVIGATION CONTROL	(92c) SPECIAL INSP FREQUENCY (MONTHS):
(39) NAVIGATION VERTICAL CLEARANCE: N/A	PRODUCED PURSUANT TO
(116) LIFT BRIDGE VERT CLEARANCE: N/A	PUBLIC RECORDS REQUEST
(40) NAVIGATION HORZ CLEARANCE: N/A	This document is covered by 23 USC §409
	and its production pursuant to a public

109 and its production pursuant to a public document records request does not waive the provisions of §409

NATIONAL BRIDGE INVENTOR TENNESSEE INVENTORY AND APPRAIS	TN
BRIDGE ID NUMBER: 49014820003 BRIDGE OWNER: CITY OF HENNING FIPS CODE: 33360 ROAD NAME: GRAVES AVE. CROSSING: DRAINAGE DITCH	COUNTY: LAUDERDALE ROUTE: 01482 SPECIAL CASE: 0 COUNTY SEQUENCE: 1 LOG MILE: 0.06
LOCATION: IN HENNING	SUFFICIENCY RATING: 93.6
IDENTIFICATION	CLASSIFICATION
N35.67542DEGREES(17a,b) LONGITUDE:W89.57067DEGREES(98a) BORDER BRIDGE STATE CODE:N/A(98b) PERCENT SHARE:N/A(99) BORDER BRIDGE NUMBER:NOT APPLICABLEBRIDGE TYPE AND MATERIAL(43a) MAIN SPAN MATERIAL:CONCRETE CONTINUOUS(44a) APPR SPAN MATERIAL:NOT APPLICABLE	(112) MEETS NBIS BRIDGE LENGTH:YES(104) NATIONAL HIGHWAY SYSTEM:NOT A NHS ROUTE(26) FUNCTIONAL CLASS:RURAL MINOR COLLECTOR(101) PARALLEL BRIDGE:NO PARALLEL BRIDGE(102) TRAFFIC DIR:2-WAY TRAFFIC(103) TEMPORARY BRIDGE:NOT APPLICABLE(110) NATIONAL TRUCK ROUTE:NOT ON TRUCK NETWORK(37) HISTORICAL CLASS:BRIDGE IS NOT ELIGIBLE FOR THE
(44a) ALLINGI AN MATERIAL. NOT ALLEGABLE	NATIONAL REGISTER
(45) NUMBER OF MAIN SPANS:3(46) NUMBER OF APPROACH SPANS:0(107) TYPE OF DECK:CONCRETE CAST-IN-PLACE(108) TYPE OF WEARING SURFACE AND DECK PROTECTION:A) TYPE OF SURFACE:MONOLITHIC CONCRETEB) TYPE MEMBRANE:NONEC) TYPE PROTECTION:EPOXY COATED REINFORCINGAGE AND SERVICE(27) YEAR THE BRIDGE WAS BUILT:2007(106) YEAR THE BRIDGE WAS BUILT:2007(106) YEAR THE BRIDGE WAS REHABILITATED:N/A(42a) SERVICE ON BRIDGE:HIGHWAY(42b) UNDER BRIDGE:WATERWAY(28a) NUMBER OF LANES CARRIED BY BRIDGE:2(28b) NUMBER OF LANES UNDER THE BRIDGE:0GEOMETRIC DATA(48) MAXIMUM SPAN LENGTH:14.1 FT(49) TOTAL BRIDGE LENGTH:44.9 FT(50a) LEFT SIDEWALK WIDTH:0.0 FT(50b) RIGHT SIDEWALK WIDTH:0.0 FT(51) BRIDGE CURB TO CURB WIDTH:25.9 FT(52) BRIDGE OUT TO OUT WIDTH:31.8 FT(33) BRIDGE MEDIAN:NO MEDIAN(34) BRIDGE SKEW:0 DEGREES	(58) DECK: N (59) SUPERSTRUCTURE: N (60) SUBSTRUCTURE: N (61) STREAM CHANNEL AND CHANNEL PROTECTION: 6 (62) CULVERT CONDITION (IF APPLICABLE): 7 DESIGN LOAD AND WEIGHT POSTING (31) DESIGN LOADING: (31) DESIGN LOADING: HS-20-44 WEIGHT POSTING (2 AXLE VEHICLES): ALL LEGAL LOADS (70) BRIDGE POSTING (3 OR MORE AXLES): ALL LEGAL LOADS (70) BRIDGE POSTING CODE: 5 (41) WT POSTING STATUS: OPEN (67) STRUCTURAL EVALUATION: 7 (68) DECK GEOMETRY: 5 (69) UNDERCLEARANCE RATING: N (71) WATERWAY ADEQUACY: 7 (72) APPROACH ROADWAY ALIGNMENT: 8 (36) TRAFFIC SAFETY FEATURES: 1011 (113) SCOUR CONDITION RATING: 8 (75) TYPE OF WORK: NOT APPLICABLE (75) TYPE OF WORK: NOT APPLICABLE (76) LENGTH OF BRIDGE IMPROVEMENT: N/A (94) BRIDGE IMPROVEMENT COST: (94) BRIDGE IMPROVEMENT COST:
(35) BRIDGE FLARE:NO FLARE(520) MIN VERTICAL CLEARANCE OVER RD:NO RESTRICTION(47) MIN HORIZONTAL CLEARANCE ON ROADWAY:25.9 FT(54a) VERT UNDERCLR:NOT A HIGHWAY OR RAILROAD(54b) MIN VERTICAL UNDERCLEARANCE:NOT APPLICABLE	(95) ROADWAY IMPROVEMENT COST: (96) TOTAL PROJECT COST: (97) YEAR OF IMPROVEMENT COST ESTIMATE: INSPECTION DATES (90) DATE OF LAST REGULAR INSPECTION: 1/21/2020 (91) DEDUITAD INSPECTION ENDICATION: 1/21/2020
(55a) HORZ UNDERCLR: NOT A HIGHWAY OR RAILROAD (55b) MIN HORZ UNDERCLR ON RIGHT: NOT APPLICABLE (56) MIN HORZ UNDERCLR ON LEFT: NOT APPLICABLE (56) MIN HORZ UNDERCLR ON LEFT: NOT APPLICABLE (57) MIN HORZ UNDERCLR ON LEFT: NOT APPLICABLE (38) NAV CONTROL: NO NAVIGATION CONTROL	(91) REGULAR INSPECTION FREQUENCY (MONTHS):24(93b) DATE OF LAST UNDERWATER INSP (MO/YR):N/A(92b) UNDERWATER INSP FREQUENCY (MONTHS):N(93c) DATE OF SPECIAL INSPECTION (MO/YR):N/A(92c) SPECIAL INSP FREQUENCY (MONTHS):N
(39) NAVIGATION VERTICAL CLEARANCE:N/A(116) LIFT BRIDGE VERT CLEARANCE:N/A(40) NAVIGATION HORZ CLEARANCE:N/APUBLICATION DATE10 More 20	PRODUCED PURSUANT TO PUBLIC RECORDS REQUEST This document is covered by 23 USC §409 and its production pursuant to a public document records request does not

BRIDGE ID NUMBER: 49014820005 BRIDGE OWNER: LAUDERDALE COUNTY FIPS CODE: 00000 ROAD NAME: HENNING-BETHLEHEM RD. CROSSING: BRANCH LOCATION: 0.4 MI. E. OF SR3 IDENTIFICATION (16a,b) LATITUDE: Ν 35.67356 DEGREES (17a,b) LONGITUDE: w 89.56461 DEGREES (98a) BORDER BRIDGE STATE CODE: N/A (98b) PERCENT SHARE: N/A (99) BORDER BRIDGE NUMBER: NOT APPLICABLE BRIDGE TYPE AND MATERIAL (43a) MAIN SPAN MATERIAL: STEEL CONTINUOUS (44a) APPR SPAN MATERIAL: NOT APPLICABLE (45) NUMBER OF MAIN SPANS: 2 (46) NUMBER OF APPROACH SPANS: 0 (107) TYPE OF DECK: WOOD OR TIMBER (108) TYPE OF WEARING SURFACE AND DECK PROTECTION: GRAVEL A) TYPE OF SURFACE: **B) TYPE MEMBRANE:** NONE NONE C) TYPE PROTECTION: — AGE AND SERVICE (27) YEAR THE BRIDGE WAS BUILT: 1975 (106) YEAR THE BRIDGE WAS REHABILITATED: N/A (42a) SERVICE ON BRIDGE: HIGHWAY WATERWAY (42b) UNDER BRIDGE: (28a) NUMBER OF LANES CARRIED BY BRIDGE: 2 (28b) NUMBER OF LANES UNDER THE BRIDGE: 0 GEOMETRIC DATA -(48) MAXIMUM SPAN LENGTH: 28.9 FT (49) TOTAL BRIDGE LENGTH: 47.9 FT (50a) LEFT SIDEWALK WIDTH: 0.0 FT (50b) RIGHT SIDEWALK WIDTH: 00 FT (51) BRIDGE CURB TO CURB WIDTH: 24.3 FT (52) BRIDGE OUT TO OUT WIDTH: 25.3 FT (32) APPROACH ROADWAY (W/ SHLDS) WIDTH: 27.9 FT (33) BRIDGE MEDIAN: **NO MEDIAN** (34) BRIDGE SKEW: 0 DEGREES (35) BRIDGE FLARE: **NO FLARE** (520) MIN VERTICAL CLEARANCE OVER RD: NO RESTRICTION (47) MIN HORIZONTAL CLEARANCE ON ROADWAY: 24.3 FT (54a) VERT UNDERCLR: NOT A HIGHWAY OR RAILROAD (54b) MIN VERTICAL UNDERCLEARANCE: NOT APPLICABLE (55a) HORZ UNDERCLR: NOT A HIGHWAY OR RAILROAD (55b) MIN HORZ UNDERCLR ON RIGHT: NOT APPLICABLE (56) MIN HORZ UNDERCLR ON LEFT: NOT APPLICABLE NAVIGATION DATA -(38) NAV CONTROL: **NO NAVIGATION CONTROL** (39) NAVIGATION VERTICAL CLEARANCE: N/A (116) LIFT BRIDGE VERT CLEARANCE: N/A (40) NAVIGATION HORZ CLEARANCE: N/A

PUBLICATION DATE

19-Mar-20



COUNTY: LAUDERDALE ROUTE: 01482

SPECIAL CASE: 0

COUNTY SEQUENCE: 1

LOG MILE: 0.42

SUFFICIENCY RATING: 66.6

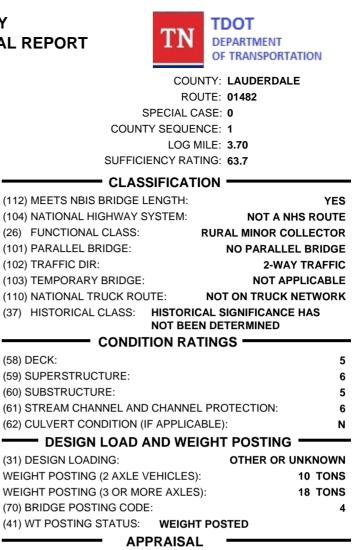
CLASSIFICATION .

NOT BEE	CAL SIGNIFICANCE HAS EN DETERMINED
(58) DECK:	7
	6
(60) SUBSTRUCTURE:	
(61) STREAM CHANNEL AND CHANNE	
(62) CULVERT CONDITION (IF APPLIC)	
DESIGN LOAD AND WE	
(31) DESIGN LOADING:	OTHER OR UNKNOWN
WEIGHT POSTING (2 AXLE VEHICLES	
WEIGHT POSTING (3 OR MORE AXLES	,
(70) BRIDGE POSTING CODE:(41) WT POSTING STATUS: WEIGH	5 T DOSTED
APPRAISA	-
(67) STRUCTURAL EVALUATION:	5
	4
(69) UNDERCLEARANCE RATING:	N
(71) WATERWAY ADEQUACY:(72) APPROACH ROADWAY ALIGNMEI	олт. 6
(36) TRAFFIC SAFETY FEATURES:	NT: 8 0000
(113) SCOUR CONDITION RATING:	5
(75) TYPE OF WORK: BRIDGE WID NEEDED)	ENING (NO DECK REPAIRS
(76) LENGTH OF BRIDGE IMPROVEM	ENT: 47.9 FT
(94) BRIDGE IMPROVEMENT COST:	\$99,000.00
(95) ROADWAY IMPROVEMENT COS	. ,
(96) TOTAL PROJECT COST:	\$149,000.00
(97) YEAR OF IMPROVEMENT COST	
INSPECTION DATES	
(90) DATE OF LAST REGULAR INSPEC	
(91) REGULAR INSPECTION FREQUEN	, ,
(93b) DATE OF LAST UNDERWATER IN	. ,
(92b) UNDERWATER INSP FREQUENC	· · ·
(93c) DATE OF SPECIAL INSPECTION	
(92c) SPECIAL INSP FREQUENCY (MC	ONTHS): N

NATIONAL BRIDGE INVENTOR TENNESSEE INVENTORY AND APPRAIS	TN
BRIDGE ID NUMBER: 49014820007	COUNTY: LAUDERDALE
BRIDGE OWNER: LAUDERDALE COUNTY	ROUTE: 01482
FIPS CODE: 00000	SPECIAL CASE: 0
ROAD NAME: TOM MARTIN RD.	COUNTY SEQUENCE: 1
CROSSING: BRANCH OF HATCHIE RIVER	LOG MILE: 3.22
LOCATION: 5 MI. W. OF HAYWOOD CO.	SUFFICIENCY RATING: 100.0
	CLASSIFICATION
(16a,b) LATITUDE: N 35.65156 DEGREES	(112) MEETS NBIS BRIDGE LENGTH: YES
(17a,b) LONGITUDE: W 89.51392 DEGREES	(104) NATIONAL HIGHWAY SYSTEM: NOT A NHS ROUTE
(98a) BORDER BRIDGE STATE CODE: N/A	(26) FUNCTIONAL CLASS: RURAL MINOR COLLECTOR
(98b) PERCENT SHARE: N/A	(101) PARALLEL BRIDGE: NO PARALLEL BRIDGE
(99) BORDER BRIDGE NUMBER: NOT APPLICABLE	(102) TRAFFIC DIR: 2-WAY TRAFFIC
BRIDGE TYPE AND MATERIAL	(103) TEMPORARY BRIDGE: NOT APPLICABLE
(43a) MAIN SPAN MATERIAL: CONCRETE CONTINUOUS	(110) NATIONAL TRUCK ROUTE: NOT ON TRUCK NETWORK
(44a) APPR SPAN MATERIAL: CONCRETE CONTINUOUS (44a) APPR SPAN MATERIAL: NOT APPLICABLE	(37) HISTORICAL CLASS: HISTORICAL SIGNIFICANCE HAS
(45) NUMBER OF MAIN SPANS: 2	(58) DECK: N
(46) NUMBER OF APPROACH SPANS: 0	(59) SUPERSTRUCTURE: N
(107) TYPE OF DECK: CONCRETE CAST-IN-PLACE	(60) SUBSTRUCTURE:
(108) TYPE OF WEARING SURFACE AND DECK PROTECTION:	(61) STREAM CHANNEL AND CHANNEL PROTECTION: 7
A) TYPE OF SURFACE: MONOLITHIC CONCRETE	(62) CULVERT CONDITION (IF APPLICABLE):
B) TYPE MEMBRANE: NONE	DESIGN LOAD AND WEIGHT POSTING
C) TYPE PROTECTION: NONE	
AGE AND SERVICE	(31) DESIGN LOADING: HL-93
(27) YEAR THE BRIDGE WAS BUILT: 2016	WEIGHT POSTING (2 AXLE VEHICLES): ALL LEGAL LOADS
(106) YEAR THE BRIDGE WAS REHABILITATED: N/A	WEIGHT POSTING (3 OR MORE AXLES): ALL LEGAL LOADS
(42a) SERVICE ON BRIDGE: HIGHWAY	(70) BRIDGE POSTING CODE: 5 (41) WT POSTING STATUS: OPEN
(42b) UNDER BRIDGE: WATERWAY	
(28a) NUMBER OF LANES CARRIED BY BRIDGE: 2	
(28b) NUMBER OF LANES UNDER THE BRIDGE: 0	(67) STRUCTURAL EVALUATION: 8 (68) DECK GEOMETRY: N
GEOMETRIC DATA	
(48) MAXIMUM SPAN LENGTH: 12.1 FT	
(49) TOTAL BRIDGE LENGTH: 24.9 FT	(71) WATERWAY ADEQUACY: 6 (72) APPROACH ROADWAY ALIGNMENT: 8
(50a) LEFT SIDEWALK WIDTH: 0.0 FT	(36) TRAFFIC SAFETY FEATURES: 1011
(50b) RIGHT SIDEWALK WIDTH: 0.0 FT	(113) SCOUR CONDITION RATING: 5
(51) BRIDGE CURB TO CURB WIDTH: UNDER FILL	
(52) BRIDGE OUT TO OUT WIDTH: UNDER FILL	
(32) APPROACH ROADWAY (W/ SHLDS) WIDTH: 25.9 FT	(75) TYPE OF WORK: NOT APPLICABLE (76) LENGTH OF BRIDGE IMPROVEMENT: N/A
(33) BRIDGE MEDIAN: NO MEDIAN	(76)LENGTH OF BRIDGE IMPROVEMENT:N/A(94)BRIDGE IMPROVEMENT COST:
(34) BRIDGE SKEW: 0 DEGREES	(94) BRIDGE IMI ROVEMENT COST. (95) ROADWAY IMPROVEMENT COST:
(35) BRIDGE FLARE: NO FLARE	(96) TOTAL PROJECT COST:
(520) MIN VERTICAL CLEARANCE OVER RD: NO RESTRICTION	(97) YEAR OF IMPROVEMENT COST ESTIMATE:
(47) MIN HORIZONTAL CLEARANCE ON ROADWAY: 25.9 FT	
(54a) VERT UNDERCLR: NOT A HIGHWAY OR RAILROAD	
(54b) MIN VERTICAL UNDERCLEARANCE: NOT APPLICABLE	(90) DATE OF LAST REGULAR INSPECTION: 1/15/2020
(55a) HORZ UNDERCLR: NOT A HIGHWAY OR RAILROAD (55b) MIN HORZ UNDERCLR ON RIGHT: NOT APPLICABLE	(91) REGULAR INSPECTION FREQUENCY (MONTHS):24(93b) DATE OF LAST UNDERWATER INSP (MO/YR):N/A
(56) MIN HORZ UNDERCLR ON RIGHT. NOT APPLICABLE	(93b) DATE OF LAST UNDERWATER INSP (MO/YR): N/A (92b) UNDERWATER INSP FREQUENCY (MONTHS): N
	(92c) DATE OF SPECIAL INSPECTION (MO/YR): N/A
(38) NAV CONTROL: NO NAVIGATION CONTROL	(92c) SPECIAL INSP FREQUENCY (MONTHS):
(39) NAVIGATION VERTICAL CLEARANCE: N/A	
(116) LIFT BRIDGE VERT CLEARANCE: N/A	PRODUCED PURSUANT TO
(40) NAVIGATION HORZ CLEARANCE: N/A	PUBLIC RECORDS REQUEST
	This document is covered by 23 USC §409 and its production pursuant to a public
PUBLICATION DATE	and its production pursuant to a public

This document is covered by 23 USC \$40 and its production pursuant to a public document records request does not waive the provisions of \$409





5
6
Ν
6
8
0000
5
50.9 FT
\$209,000.00
\$21,000.00
\$314,000.00
2020
1/22/2020
24
N/A
N

(92c) SPECIAL INSP FREQUENCY (MONTHS): **PRODUCED PURSUANT TO** PUBLIC RECORDS REQUEST This document is covered by 23 USC §409 and its production pursuant to a public document records request does not waive the provisions of §409

N/A

Ν

19-Mar-20

NATIONAL BRIDGE INVENTOR TENNESSEE INVENTORY AND APPRAIS	TN
BRIDGE ID NUMBER: 49014820011 BRIDGE OWNER: LAUDERDALE COUNTY	COUNTY: LAUDERDALE ROUTE: 01482
FIPS CODE: 00000 Road Name: Tom Martin RD. Crossing: Branch Location: 3 MI. W. of Haywood Co.	SPECIAL CASE: 0 COUNTY SEQUENCE: 1 LOG MILE: 4.47 SUFFICIENCY RATING: 97.0
	CLASSIFICATION
N35.66733DEGREES(17a,b) LONGITUDE:W89.49842DEGREES(98a) BORDER BRIDGE STATE CODE:N/A(98b) PERCENT SHARE:N/A(99) BORDER BRIDGE NUMBER:NOT APPLICABLEBRIDGE TYPE AND MATERIAL(43a) MAIN SPAN MATERIAL:CONCRETE CONTINUOUS(44a) APPR SPAN MATERIAL:NOT APPLICABLE	(112) MEETS NBIS BRIDGE LENGTH:YES(104) NATIONAL HIGHWAY SYSTEM:NOT A NHS ROUTE(26) FUNCTIONAL CLASS:RURAL MINOR COLLECTOR(101) PARALLEL BRIDGE:NO PARALLEL BRIDGE(102) TRAFFIC DIR:2-WAY TRAFFIC(103) TEMPORARY BRIDGE:NOT APPLICABLE(110) NATIONAL TRUCK ROUTE:NOT ON TRUCK NETWORK(37) HISTORICAL CLASS:HISTORICAL SIGNIFICANCE HAS NOT BELEN DETERMINED
(45) NUMBER OF MAIN SPANS:2(46) NUMBER OF APPROACH SPANS:0(107) TYPE OF DECK:CONCRETE PRECAST PANELS(108) TYPE OF WEARING SURFACE AND DECK PROTECTION:A) TYPE OF SURFACE:A) TYPE OF SURFACE:ASPHALTB) TYPE MEMBRANE:NONEC) TYPE PROTECTION:NONE	CONDITION RATINGS (58) DECK: N (59) SUPERSTRUCTURE: N (60) SUBSTRUCTURE: N (61) STREAM CHANNEL AND CHANNEL PROTECTION: 6 (62) CULVERT CONDITION (IF APPLICABLE): 6 DESIGN LOAD AND WEIGHT POSTING —
AGE AND SERVICE (27) YEAR THE BRIDGE WAS BUILT: 1984 (106) YEAR THE BRIDGE WAS REHABILITATED: N/A (42a) SERVICE ON BRIDGE: HIGHWAY	(31) DESIGN LOADING:HS-20-44WEIGHT POSTING (2 AXLE VEHICLES):ALL LEGAL LOADSWEIGHT POSTING (3 OR MORE AXLES):ALL LEGAL LOADS(70) BRIDGE POSTING CODE:5(41) WT POSTING STATUS:OPEN

(42b) UNDER BRIDGE: (28a) NUMBER OF LANES CARRIED BY BRIDGE: 2 (28b) NUMBER OF LANES UNDER THE BRIDGE: 0 GEOMETRIC DATA -(48) MAXIMUM SPAN LENGTH: 15.1 FT (49) TOTAL BRIDGE LENGTH: 32.2 FT (50a) LEFT SIDEWALK WIDTH: 0.0 FT 0.0 FT (50b) RIGHT SIDEWALK WIDTH: (51) BRIDGE CURB TO CURB WIDTH: 26.2 FT (52) BRIDGE OUT TO OUT WIDTH: 30.5 FT (32) APPROACH ROADWAY (W/ SHLDS) WIDTH: 24.0 FT (33) BRIDGE MEDIAN: NO MEDIAN (34) BRIDGE SKEW: 0 DEGREES (35) BRIDGE FLARE: **NO FLARE** (520) MIN VERTICAL CLEARANCE OVER RD: NO RESTRICTION (47) MIN HORIZONTAL CLEARANCE ON ROADWAY: 26.2 FT (54a) VERT UNDERCLR: NOT A HIGHWAY OR RAILROAD (54b) MIN VERTICAL UNDERCLEARANCE: NOT APPLICABLE (55a) HORZ UNDERCLR: NOT A HIGHWAY OR RAILROAD (55b) MIN HORZ UNDERCLR ON RIGHT: NOT APPLICABLE (56) MIN HORZ UNDERCLR ON LEFT: NOT APPLICABLE - NAVIGATION DATA (38) NAV CONTROL: NO NAVIGATION CONTROL (39) NAVIGATION VERTICAL CLEARANCE: N/A (116) LIFT BRIDGE VERT CLEARANCE: N/A

(41) WT POSTING STATUS: OPEN WATERWAY APPRAISAL (67) STRUCTURAL EVALUATION: (68) DECK GEOMETRY: (69) UNDERCLEARANCE RATING: (71) WATERWAY ADEQUACY: (72) APPROACH ROADWAY ALIGNMENT: (36) TRAFFIC SAFETY FEATURES:

6 Ν 6 8 0000 (113) SCOUR CONDITION RATING: 8 RECOMMENDED IMPROVEMENTS (75) TYPE OF WORK: NOT APPLICABLE (76) LENGTH OF BRIDGE IMPROVEMENT: N/A (94) BRIDGE IMPROVEMENT COST: (95) ROADWAY IMPROVEMENT COST: (96) TOTAL PROJECT COST: (97) YEAR OF IMPROVEMENT COST ESTIMATE: INSPECTION DATES (90) DATE OF LAST REGULAR INSPECTION: 1/15/2020 (91) REGULAR INSPECTION FREQUENCY (MONTHS): 24 (93b) DATE OF LAST UNDERWATER INSP (MO/YR): N/A (92b) UNDERWATER INSP FREQUENCY (MONTHS): Ν (93c) DATE OF SPECIAL INSPECTION (MO/YR): N/A

(92c) SPECIAL INSP FREQUENCY (MONTHS):

N/A

6

Ν

PRODUCED PURSUANT TO PUBLIC RECORDS REQUEST This document is covered by 23 USC §409 and its production pursuant to a public document records request does not waive the provisions of §409

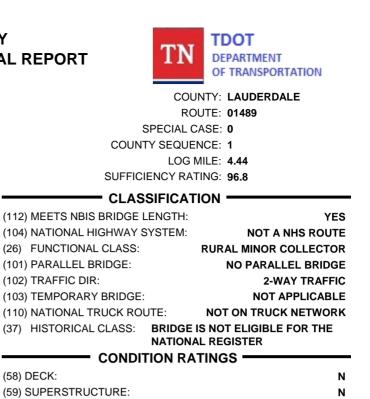
PUBLICATION DATE 19-Mar-20

(40) NAVIGATION HORZ CLEARANCE:

NATIONAL BRIDGE INVENTOR TENNESSEE INVENTORY AND APPRAIS	TN	
BRIDGE ID NUMBER: 49014820013	COUNTY: LAUDERDALE	
BRIDGE OWNER: LAUDERDALE COUNTY	ROUTE: 01482	
FIPS CODE: 00000	SPECIAL CASE: 0	
ROAD NAME: TOM MARTIN RD.	COUNTY SEQUENCE: 1	
CROSSING: CAMP CREEK	LOG MILE: 5.58	
LOCATION: 1 MI. W. OF HAYWOOD CO.	SUFFICIENCY RATING: 100.0	
IDENTIFICATION	CLASSIFICATION	
(16a,b) LATITUDE: N 35.66839 DEGREES	(112) MEETS NBIS BRIDGE LENGTH: YES	
(17a,b) LONGITUDE: W 89.47894 DEGREES	(104) NATIONAL HIGHWAY SYSTEM: NOT A NHS ROUTE	
(98a) BORDER BRIDGE STATE CODE: N/A	(26) FUNCTIONAL CLASS: RURAL MINOR COLLECTOR	
(98b) PERCENT SHARE: N/A	(101) PARALLEL BRIDGE: NO PARALLEL BRIDGE	
(99) BORDER BRIDGE NUMBER: NOT APPLICABLE	(102) TRAFFIC DIR: 2-WAY TRAFFIC	
BRIDGE TYPE AND MATERIAL	(103) TEMPORARY BRIDGE: NOT APPLICABLE	
(43a) MAIN SPAN MATERIAL: CONCRETE CONTINUOUS (44a) APPR SPAN MATERIAL: NOT APPLICABLE	(110) NATIONAL TRUCK ROUTE: NOT ON TRUCK NETWORK (37) HISTORICAL CLASS: HISTORICAL SIGNIFICANCE HAS NOT BEEN DETERMINED	
(45) NUMBER OF MAIN SPANS: 3 (46) NUMBER OF APPROACH SPANS: 0	(58) DECK: N	
(107) TYPE OF DECK: CONCRETE CAST-IN-PLACE	(59) SUPERSTRUCTURE: N	
(108) TYPE OF WEARING SURFACE AND DECK PROTECTION:	(60) SUBSTRUCTURE: N	
A) TYPE OF SURFACE: MONOLITHIC CONCRETE	(61) STREAM CHANNEL AND CHANNEL PROTECTION: 6	
B) TYPE MEMBRANE: NONE	(62) CULVERT CONDITION (IF APPLICABLE): 6	
C) TYPE PROTECTION: NONE	DESIGN LOAD AND WEIGHT POSTING	
AGE AND SERVICE	(31) DESIGN LOADING: HL-93	
(27) YEAR THE BRIDGE WAS BUILT: 2017	WEIGHT POSTING (2 AXLE VEHICLES): ALL LEGAL LOADS	
(106) YEAR THE BRIDGE WAS REHABILITATED: N/A	WEIGHT POSTING (3 OR MORE AXLES): ALL LEGAL LOADS	
(42a) SERVICE ON BRIDGE: HIGHWAY	(70) BRIDGE POSTING CODE: 5	
(42b) UNDER BRIDGE: WATERWAY	(41) WT POSTING STATUS: OPEN	
(28a) NUMBER OF LANES CARRIED BY BRIDGE: 2	APPRAISAL	
(28b) NUMBER OF LANES UNDER THE BRIDGE: 0	(67) STRUCTURAL EVALUATION: 6	
GEOMETRIC DATA	(68) DECK GEOMETRY: N (69) UNDERCLEARANCE RATING: N	
(48) MAXIMUM SPAN LENGTH: 13.1 FT	(71) WATERWAY ADEQUACY: 8	
(49) TOTAL BRIDGE LENGTH: 38.1 FT	(72) APPROACH ROADWAY ALIGNMENT: 8	
(50a) LEFT SIDEWALK WIDTH: 0.0 FT	(36) TRAFFIC SAFETY FEATURES: 1111	
(50b) RIGHT SIDEWALK WIDTH: 0.0 FT	(113) SCOUR CONDITION RATING: 8	
(51) BRIDGE CURB TO CURB WIDTH: UNDER FILL	RECOMMENDED IMPROVEMENTS	
(52) BRIDGE OUT TO OUT WIDTH: UNDER FILL	(75) TYPE OF WORK: NOT APPLICABLE	
(32) APPROACH ROADWAY (W/ SHLDS) WIDTH:25.9 FT(33) BRIDGE MEDIAN:NO MEDIAN	(76) LENGTH OF BRIDGE IMPROVEMENT: N/A	
(34) BRIDGE SKEW: 0 DEGREES	(94) BRIDGE IMPROVEMENT COST:	
(35) BRIDGE FLARE: NO FLARE	(95) ROADWAY IMPROVEMENT COST:	
(520) MIN VERTICAL CLEARANCE OVER RD: NO RESTRICTION	(96) TOTAL PROJECT COST:	
(47) MIN HORIZONTAL CLEARANCE ON ROADWAY: 25.9 FT	(97) YEAR OF IMPROVEMENT COST ESTIMATE:	
(54a) VERT UNDERCLR: NOT A HIGHWAY OR RAILROAD	INSPECTION DATES	
(54b) MIN VERTICAL UNDERCLEARANCE: NOT APPLICABLE	(90) DATE OF LAST REGULAR INSPECTION: 1/15/2020	
(55a) HORZ UNDERCLR: NOT A HIGHWAY OR RAILROAD	(91) REGULAR INSPECTION FREQUENCY (MONTHS): 24	
(55b) MIN HORZ UNDERCLR ON RIGHT: NOT APPLICABLE	(93b) DATE OF LAST UNDERWATER INSP (MO/YR): N/A	
(56) MIN HORZ UNDERCLR ON LEFT: NOT APPLICABLE	(92b) UNDERWATER INSP FREQUENCY (MONTHS):	
NAVIGATION DATA	(93c) DATE OF SPECIAL INSPECTION (MO/YR): N/A	
(38) NAV CONTROL: NO NAVIGATION CONTROL	(92c) SPECIAL INSP FREQUENCY (MONTHS): N	
(39) NAVIGATION VERTICAL CLEARANCE: N/A	PRODUCED PURSUANT TO	
(116) LIFT BRIDGE VERT CLEARANCE: N/A	PUBLIC RECORDS REQUEST	
(40) NAVIGATION HORZ CLEARANCE: N/A	This document is covered by 23 USC §409	
PUBLICATION DATE	and its production pursuant to a public document records request does not	

NATIONAL BRIDGE INVENTOR TENNESSEE INVENTORY AND APPRAIS	TN
BRIDGE ID NUMBER: 49014870001 BRIDGE OWNER: LAUDERDALE COUNTY FIPS CODE: 00000 ROAD NAME: SUNK LAKE RD. CROSSING: COLD CREEK LOCATION: SUNK LAKE RD	COUNTY: LAUDERDALE ROUTE: 01487 SPECIAL CASE: 0 COUNTY SEQUENCE: 1 LOG MILE: 1.04 SUFFICIENCY RATING: 98.2
IDENTIFICATION (16a,b) LATITUDE: N 35.69819 DEGREES (17a,b) LONGITUDE: W 89.71633 DEGREES (98a) BORDER BRIDGE STATE CODE: N/A (98b) PERCENT SHARE: N/A (99) BORDER BRIDGE NUMBER: NOT APPLICABLE BRIDGE TYPE AND MATERIAL (43a) MAIN SPAN MATERIAL: PRESTRESSED CONCRETE CONTINUOUS (44a) APPR SPAN MATERIAL: NOT APPLICABLE	CLASSIFICATION (112) MEETS NBIS BRIDGE LENGTH: YES (104) NATIONAL HIGHWAY SYSTEM: NOT A NHS ROUTE (26) FUNCTIONAL CLASS: RURAL MINOR COLLECTOR (101) PARALLEL BRIDGE: NO PARALLEL BRIDGE (102) TRAFFIC DIR: 2-WAY TRAFFIC (103) TEMPORARY BRIDGE: NOT A PPLICABLE (110) NATIONAL TRUCK ROUTE: NOT ON TRUCK NETWORK (37) HISTORICAL CLASS: HISTORICAL SIGNIFICANCE HAS NOT BEEN DETERMINED
(44) AFFR SFAN MATERIAL. NOT AFFLICABLE (45) NUMBER OF MAIN SPANS: 2	CONDITION RATINGS
(46) NUMBER OF APPROACH SPANS:0(107) TYPE OF DECK:CONCRETE CAST-IN-PLACE(108) TYPE OF WEARING SURFACE AND DECK PROTECTION:A) TYPE OF SURFACE:NONEB) TYPE MEMBRANE:NONE	(58) DECK: 7 (59) SUPERSTRUCTURE: 8 (60) SUBSTRUCTURE: 7 (61) STREAM CHANNEL AND CHANNEL PROTECTION: 7 (62) CULVERT CONDITION (IF APPLICABLE): N
C) TYPE PROTECTION: EPOXY COATED REINFORCING	(31) DESIGN LOADING: HL-93
AGE AND SERVICE (27) YEAR THE BRIDGE WAS BUILT: 2012 (106) YEAR THE BRIDGE WAS REHABILITATED: N/A (42a) SERVICE ON BRIDGE: HIGHWAY (42b) UNDER BRIDGE: WATERWAY	(31) DESIGN LOADING: HL-93 WEIGHT POSTING (2 AXLE VEHICLES): ALL LEGAL LOADS WEIGHT POSTING (3 OR MORE AXLES): ALL LEGAL LOADS (70) BRIDGE POSTING CODE: 5 (41) WT POSTING STATUS: OPEN APPRAISAL
(28a) NUMBER OF LANES CARRIED BY BRIDGE:2(28b) NUMBER OF LANES UNDER THE BRIDGE:0	(67) STRUCTURAL EVALUATION: 7
	(68) DECK GEOMETRY: 5
(48) MAXIMUM SPAN LENGTH: 115.0 FT (49) TOTAL BRIDGE LENGTH: 230.0 FT (50a) LEFT SIDEWALK WIDTH: 0.0 FT (50b) RIGHT SIDEWALK WIDTH: 0.0 FT (51) BRIDGE CURB TO CURB WIDTH: 25.9 FT	(69) UNDERCLEARANCE RATING:N(71) WATERWAY ADEQUACY:6(72) APPROACH ROADWAY ALIGNMENT:8(36) TRAFFIC SAFETY FEATURES:0111(113) SCOUR CONDITION RATING:8RECOMMENDED IMPROVEMENTS
(52) BRIDGE OUT TO OUT WIDTH:28.2 FT(32) APPROACH ROADWAY (W/ SHLDS) WIDTH:25.9 FT(33) BRIDGE MEDIAN:NO MEDIAN(34) BRIDGE SKEW:25 DEGREES(35) BRIDGE FLARE:NO FLARE(520) MIN VERTICAL CLEARANCE OVER RD:NO RESTRICTION(47) MIN HORIZONTAL CLEARANCE ON ROADWAY:25.9 FT(542) VERTINDERCLE:NOT A HICHWAY OR BAIL BOAD	 (75) TYPE OF WORK: NOT APPLICABLE (76) LENGTH OF BRIDGE IMPROVEMENT: N/A (94) BRIDGE IMPROVEMENT COST: (95) ROADWAY IMPROVEMENT COST: (96) TOTAL PROJECT COST: (97) YEAR OF IMPROVEMENT COST ESTIMATE: INSPECTION DATES
(54a) VERT UNDERCLR: NOT A HIGHWAY OR RAILROAD (54b) MIN VERTICAL UNDERCLEARANCE: NOT APPLICABLE (55a) HORZ UNDERCLR: NOT A HIGHWAY OR RAILROAD (55b) MIN HORZ UNDERCLR ON RIGHT: NOT APPLICABLE (56) MIN HORZ UNDERCLR ON LEFT: NOT APPLICABLE NAVIGATION DATA NON APPLICABLE	(90) DATE OF LAST REGULAR INSPECTION:2/6/2020(91) REGULAR INSPECTION FREQUENCY (MONTHS):24(93b) DATE OF LAST UNDERWATER INSP (MO/YR):N/A(92b) UNDERWATER INSP FREQUENCY (MONTHS):N(93c) DATE OF SPECIAL INSPECTION (MO/YR):N/A
NAV CONTROL: NO NAVIGATION CONTROL (39) NAVIGATION VERTICAL CLEARANCE: N/A (116) LIFT BRIDGE VERT CLEARANCE: N/A (40) NAVIGATION HORZ CLEARANCE: N/A PUBLICATION DATE 10 Marcia 20	(92c) SPECIAL INSP FREQUENCY (MONTHS): N PRODUCED PURSUANT TO PUBLIC RECORDS REQUEST This document is covered by 23 USC \$409 and its production pursuant to a public document records request does not





DESIGN LOAD AND WEIGHT POSTING

OPEN

APPRAISAL

RECOMMENDED IMPROVEMENTS

INSPECTION DATES

NOT APPLICABLE

Ν

7

7

5

7

Ν

Ν

7

8

8

N/A

1/14/2020

24

N/A

N/A

Ν

Ν

0000

HS-20-44

ALL LEGAL LOADS

ALL LEGAL LOADS

PRODUCED PURSUANT TO PUBLIC RECORDS REQUEST This document is covered by 23 USC §409 and its production pursuant to a public document records request does not waive the provisions of §409

PUBLICATION DATE 19-Mar-20

NATIONAL BRIDGE INVENTOR TENNESSEE INVENTORY AND APPRAIS	TN	
BRIDGE ID NUMBER: 49014930001	COUNTY: LAUDERDALE	
BRIDGE OWNER: LAUDERDALE COUNTY	ROUTE: 01493	
FIPS CODE: 00000	SPECIAL CASE: 0	
ROAD NAME: COOK RD.	COUNTY SEQUENCE: 1	
CROSSING: MILL CREEK	LOG MILE: 4.80	
LOCATION: 5 MI. W. OF HALLS	SUFFICIENCY RATING: 79.2	
IDENTIFICATION		
(16a,b) LATITUDE: N 35.90186 DEGREES	(112) MEETS NBIS BRIDGE LENGTH: YES	
(17a,b) LONGITUDE: W 89.48197 DEGREES	(104) NATIONAL HIGHWAY SYSTEM: NOT A NHS ROUTE	
(98a) BORDER BRIDGE STATE CODE: N/A	(26) FUNCTIONAL CLASS: RURAL MINOR COLLECTOR	
(98b) PERCENT SHARE: N/A	(101) PARALLEL BRIDGE: NO PARALLEL BRIDGE	
(99) BORDER BRIDGE NUMBER: NOT APPLICABLE	(102) TRAFFIC DIR: 2-WAY TRAFFIC	
BRIDGE TYPE AND MATERIAL	(103) TEMPORARY BRIDGE: NOT APPLICABLE	
(43a) MAIN SPAN MATERIAL: CONCRETE	(110) NATIONAL TRUCK ROUTE: NOT ON TRUCK NETWORK	
(44a) APPR SPAN MATERIAL: NOT APPLICABLE	(37) HISTORICAL CLASS: HISTORICAL SIGNIFICANCE HAS NOT BEEN DETERMINED	
	CONDITION RATINGS	
(45) NUMBER OF MAIN SPANS: 3	(58) DECK: 6	
(46) NUMBER OF APPROACH SPANS: 0 (107) TYPE OF DECK: CONCRETE CAST-IN-PLACE	(59) SUPERSTRUCTURE: 6	
(107) TYPE OF DECK: CONCRETE CAST-IN-PLACE (108) TYPE OF WEARING SURFACE AND DECK PROTECTION:	(60) SUBSTRUCTURE: 6	
A) TYPE OF SURFACE: AND DECK PROTECTION.	(61) STREAM CHANNEL AND CHANNEL PROTECTION: 6	
B) TYPE MEMBRANE: NONE	(62) CULVERT CONDITION (IF APPLICABLE):	
C) TYPE PROTECTION: NONE	DESIGN LOAD AND WEIGHT POSTING	
,	(31) DESIGN LOADING: H-15-44	
AGE AND SERVICE	WEIGHT POSTING (2 AXLE VEHICLES): ALL LEGAL LOADS	
(27) YEAR THE BRIDGE WAS BUILT: 1960	WEIGHT POSTING (3 OR MORE AXLES): ALL LEGAL LOADS	
(106) YEAR THE BRIDGE WAS REHABILITATED: N/A	(70) BRIDGE POSTING CODE: 5	
(42a) SERVICE ON BRIDGE: HIGHWAY	(41) WT POSTING STATUS: WEIGHT POSTED	
(42b) UNDER BRIDGE: WATERWAY (28a) NUMBER OF LANES CARRIED BY BRIDGE: 2		
(28a) NUMBER OF LANES CARRIED BY BRIDGE: 2 (28b) NUMBER OF LANES UNDER THE BRIDGE: 0	(67) STRUCTURAL EVALUATION: 6	
	(68) DECK GEOMETRY: 4	
	(69) UNDERCLEARANCE RATING: N	
(48) MAXIMUM SPAN LENGTH: 28.9 FT (49) TOTAL BRIDGE LENGTH: 86.0 FT	(71) WATERWAY ADEQUACY: 6	
(50a) LEFT SIDEWALK WIDTH: 0.0 FT	(72) APPROACH ROADWAY ALIGNMENT: 8	
(50b) RIGHT SIDEWALK WIDTH: 0.0 FT	(36) TRAFFIC SAFETY FEATURES: 0000	
(51) BRIDGE CURB TO CURB WIDTH: 24 FT	(113) SCOUR CONDITION RATING: 3	
(52) BRIDGE OUT TO OUT WIDTH: 28.5 FT	RECOMMENDED IMPROVEMENTS	
(32) APPROACH ROADWAY (W/ SHLDS) WIDTH: 29.9 FT	(75) TYPE OF WORK: BRIDGE WIDENING WITH DECK REPAIR OR REPLACEMENT	
(33) BRIDGE MEDIAN: NO MEDIAN	(76) LENGTH OF BRIDGE IMPROVEMENT: 86 FT	
(34) BRIDGE SKEW: 0 DEGREES	(94) BRIDGE IMPROVEMENT COST: \$126,000.00	
(35) BRIDGE FLARE: NO FLARE	(95) ROADWAY IMPROVEMENT COST: \$13,000.00	
(520) MIN VERTICAL CLEARANCE OVER RD: NO RESTRICTION	(96) TOTAL PROJECT COST: \$190,000.00	
(47) MIN HORIZONTAL CLEARANCE ON ROADWAY: 24.0 FT	(97) YEAR OF IMPROVEMENT COST ESTIMATE: 2018	
(54a) VERT UNDERCLR: NOT A HIGHWAY OR RAILROAD	INSPECTION DATES	
(54b) MIN VERTICAL UNDERCLEARANCE: NOT APPLICABLE	(90) DATE OF LAST REGULAR INSPECTION: 1/8/2020	
(55a) HORZ UNDERCLR: NOT A HIGHWAY OR RAILROAD	(91) REGULAR INSPECTION FREQUENCY (MONTHS): 24	
(55b) MIN HORZ UNDERCLR ON RIGHT: NOT APPLICABLE	(93b) DATE OF LAST UNDERWATER INSP (MO/YR): N/A	
(56) MIN HORZ UNDERCLR ON LEFT: NOT APPLICABLE	(92b) UNDERWATER INSP FREQUENCY (MONTHS): N	
	(93c) DATE OF SPECIAL INSPECTION (MO/YR): N/A	
(38) NAV CONTROL: NO NAVIGATION CONTROL (39) NAVIGATION VERTICAL CLEARANCE: N/A	(92c) SPECIAL INSP_FREQUENCY (MONTHS):	
(39) NAVIGATION VERTICAL CLEARANCE: N/A (116) LIFT BRIDGE VERT CLEARANCE: N/A	PRODUCED PURSUANT TO	
(40) NAVIGATION HORZ CLEARANCE: N/A	PUBLIC RECORDS REQUEST	
	This document is covered by 23 USC §409 and its preduction pursuant to a public	
PUBLICATION DATE	and its production pursuant to a public document records request does not	

BRIDGE ID NUMBER: 49S80260001 BRIDGE OWNER: LAUDERDALE COUNTY FIPS CODE: 00000 ROAD NAME: DOUBLE BRIDGES-UNIONVILLE RD. CROSSING: MILL CREEK LOCATION: 6 MI. W. OF HALLS IDENTIFICATION (16a,b) LATITUDE: Ν 35.90481 DEGREES w

(17a,b) LONGITUDE: 89.45339 DEGREES (98a) BORDER BRIDGE STATE CODE: N/A (98b) PERCENT SHARE: N/A (99) BORDER BRIDGE NUMBER: NOT APPLICABLE BRIDGE TYPE AND MATERIAL (43a) MAIN SPAN MATERIAL: PRESTRESSED CONCRETE CONTINUOUS (44a) APPR SPAN MATERIAL: NOT APPLICABLE (45) NUMBER OF MAIN SPANS: 3 (46) NUMBER OF APPROACH SPANS: 0 (107) TYPE OF DECK: CONCRETE PRECAST PANELS (108) TYPE OF WEARING SURFACE AND DECK PROTECTION: MONOLITHIC CONCRETE A) TYPE OF SURFACE: **B) TYPE MEMBRANE:** NONE **EPOXY COATED REINFORCING C) TYPE PROTECTION:** — AGE AND SERVICE -(27) YEAR THE BRIDGE WAS BUILT: 1985 (106) YEAR THE BRIDGE WAS REHABILITATED: N/A (42a) SERVICE ON BRIDGE: HIGHWAY WATERWAY (42b) UNDER BRIDGE: (28a) NUMBER OF LANES CARRIED BY BRIDGE: 2 (28b) NUMBER OF LANES UNDER THE BRIDGE: 0 GEOMETRIC DATA -(48) MAXIMUM SPAN LENGTH: 33.1 FT (49) TOTAL BRIDGE LENGTH: 87.9 FT (50a) LEFT SIDEWALK WIDTH: 0.0 FT (50b) RIGHT SIDEWALK WIDTH: 00 FT (51) BRIDGE CURB TO CURB WIDTH: 27.9 FT (52) BRIDGE OUT TO OUT WIDTH: 30.2 FT (32) APPROACH ROADWAY (W/ SHLDS) WIDTH: 32.2 FT (33) BRIDGE MEDIAN: NO MEDIAN (34) BRIDGE SKEW: **15 DEGREES** (35) BRIDGE FLARE: NO FLARE (520) MIN VERTICAL CLEARANCE OVER RD: NO RESTRICTION (47) MIN HORIZONTAL CLEARANCE ON ROADWAY: 27.9 FT (54a) VERT UNDERCLR: NOT A HIGHWAY OR RAILROAD (54b) MIN VERTICAL UNDERCLEARANCE: NOT APPLICABLE (55a) HORZ UNDERCLR: NOT A HIGHWAY OR RAILROAD (55b) MIN HORZ UNDERCLR ON RIGHT: NOT APPLICABLE (56) MIN HORZ UNDERCLR ON LEFT: NOT APPLICABLE NAVIGATION DATA (38) NAV CONTROL: **NO NAVIGATION CONTROL** (39) NAVIGATION VERTICAL CLEARANCE: N/A (116) LIFT BRIDGE VERT CLEARANCE: N/A (40) NAVIGATION HORZ CLEARANCE: N/A



COUNTY: LAUDERDALE ROUTE: 01495

- SPECIAL CASE: 0
- COUNTY SEQUENCE: 1
 - LOG MILE: 0.04
- SUFFICIENCY RATING: 92.1

CLASSIFICATION .

(112) MEETS NBIS BRIDGE LENGTH:YES(104) NATIONAL HIGHWAY SYSTEM:NOT A NHS ROUTE(26) FUNCTIONAL CLASS:RURAL MINOR COLLECTOR(101) PARALLEL BRIDGE:NO PARALLEL BRIDGE(102) TRAFFIC DIR:2-WAY TRAFFIC(103) TEMPORARY BRIDGE:NOT A PPLICABLE(110) NATIONAL TRUCK ROUTE:NOT ON TRUCK NETWORK(37) HISTORICAL CLASS:HISTORICAL SIGNIFICANCE HAS NOT BEEN DETERMINED	
(58) DECK: (59) SUPERSTRUCTURE:	7
(60) SUBSTRUCTURE:	8
(61) STREAM CHANNEL AND CHANNE	
(62) CULVERT CONDITION (IF APPLICA	
DESIGN LOAD AND WE	
(31) DESIGN LOADING:	HS-20-44
WEIGHT POSTING (2 AXLE VEHICLES)	
WEIGHT POSTING (3 OR MORE AXLES	
(70) BRIDGE POSTING CODE:	5
(41) WT POSTING STATUS: OPEN	
APPRAISA	L
(67) STRUCTURAL EVALUATION:	7
(68) DECK GEOMETRY:	6
(69) UNDERCLEARANCE RATING:	Ν
(71) WATERWAY ADEQUACY:	6
(72) APPROACH ROADWAY ALIGNMEN	NT: 8
(36) TRAFFIC SAFETY FEATURES:	1000
(113) SCOUR CONDITION RATING:	8
RECOMMENDED IMP	ROVEMENTS
(75) TYPE OF WORK: NOT APPLIC	
(76) LENGTH OF BRIDGE IMPROVEM	ENT: N/A
(94) BRIDGE IMPROVEMENT COST:	
(95) ROADWAY IMPROVEMENT COST	T:
(96) TOTAL PROJECT COST:	
(97) YEAR OF IMPROVEMENT COST I	
INSPECTION D	
(90) DATE OF LAST REGULAR INSPEC	
(91) REGULAR INSPECTION FREQUEN	. ,
(93b) DATE OF LAST UNDERWATER IN	· · · ·
(92b) UNDERWATER INSP FREQUENC (93c) DATE OF SPECIAL INSPECTION (, ,
(93c) DATE OF SPECIAL INSPECTION ((92c) SPECIAL INSP FREQUENCY (MC	
	N N

PRODUCED PURSUANT TO PUBLIC RECORDS REQUEST This document is covered by 23 USC §409 and its production pursuant to a public document records request does not waive the provisions of §409

PUBLICATION DATE 19-Mar-20

19-Mar-20

BRIDGE ID NUMBER: 49S80260003 BRIDGE OWNER: LAUDERDALE COUNTY FIPS CODE: 00000 ROAD NAME: DOUBLE BRIDGES-UNION CROSSING: BRANCH LOCATION: 6 MI. W. OF HALLS IDENTIFICATION	IVILLE RD.	
	90556 DEGREES	(112) MEETS NBIS
(17a,b) LONGITUDE: W 89.4 (98a) BORDER BRIDGE STATE CODE:	45319 DEGREES N/A	(104) NATIONAL H (26) FUNCTIONA
(98b) PERCENT SHARE:	N/A	(101) PARALLEL E
(99) BORDER BRIDGE NUMBER:	IOT APPLICABLE	(102) TRAFFIC DIF
BRIDGE TYPE AND MATERIA	\L	(103) TEMPORAR
(43a) MAIN SPAN MATERIAL: CONCRETE CONTI (44a) APPR SPAN MATERIAL: NOT APPLICABLE	NUOUS	(110) NATIONAL T (37) HISTORICAL
(45) NUMBER OF MAIN SPANS:	2	
(46) NUMBER OF APPROACH SPANS:	0	(58) DECK: (59) SUPERSTRU
(107) TYPE OF DECK: CONCRETE (108) TYPE OF WEARING SURFACE AND DECK PI	E CAST-IN-PLACE	(60) SUBSTRUCT
		(61) STREAM CHA
B) TYPE MEMBRANE:	NONE	(62) CULVERT CO
C) TYPE PROTECTION: EPOXY COATE	D REINFORCING	DESIGN
AGE AND SERVICE		(31) DESIGN LOAI
(27) YEAR THE BRIDGE WAS BUILT:	2001	WEIGHT POSTING
(106) YEAR THE BRIDGE WAS REHABILITATED:	N/A	WEIGHT POSTING (70) BRIDGE POS
(42a) SERVICE ON BRIDGE:	HIGHWAY	(41) WT POSTING
(42b) UNDER BRIDGE:	WATERWAY	(,
(28a) NUMBER OF LANES CARRIED BY BRIDGE: (28b) NUMBER OF LANES UNDER THE BRIDGE:	2	(67) STRUCTURA
	0	(68) DECK GEOM
(48) MAXIMUM SPAN LENGTH:	15.1 FT	(69) UNDERCLEA
(49) TOTAL BRIDGE LENGTH:	30.8 FT	(71) WATERWAY
(50a) LEFT SIDEWALK WIDTH:	0.0 FT	(72) APPROACH F
(50b) RIGHT SIDEWALK WIDTH:	0.0 FT	(36) TRAFFIC SAF (113) SCOUR CON
(51) BRIDGE CURB TO CURB WIDTH:	24 FT	
(52) BRIDGE OUT TO OUT WIDTH:	28.9 FT	(75) TYPE OF WC
(32) APPROACH ROADWAY (W/ SHLDS) WIDTH:	28.9 FT NO MEDIAN	(76) LENGTH OF
(33) BRIDGE MEDIAN: (34) BRIDGE SKEW:	0 DEGREES	(94) BRIDGE IMP
(35) BRIDGE FLARE:	NO FLARE	(95) ROADWAY I
	NO RESTRICTION	(96) TOTAL PRO
(47) MIN HORIZONTAL CLEARANCE ON ROADWA	Y: 24.0 FT	(97) YEAR OF IM
	AY OR RAILROAD	
		(90) DATE OF LAS
	AY OR RAILROAD	(91) REGULAR INS (93b) DATE OF LA
		(92b) UNDERWAT
NAVIGATION DATA -		(93c) DATE OF SP
	ATION CONTROL	(92c) SPECIAL INS
(39) NAVIGATION VERTICAL CLEARANCE:	N/A	
(116) LIFT BRIDGE VERT CLEARANCE:	N/A	
(40) NAVIGATION HORZ CLEARANCE:	N/A	
PUBLICATION DATE		

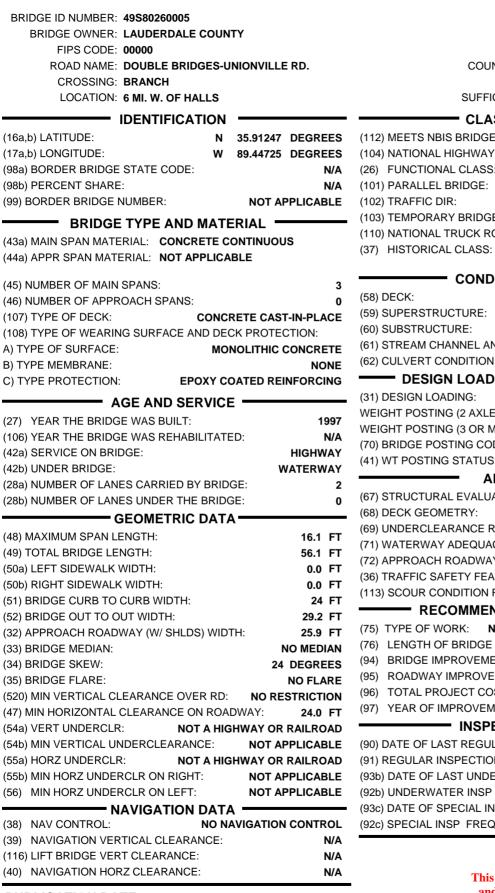


COUNTY: LAUDERDALE ROUTE: 01495

- SPECIAL CASE: 0
- COUNTY SEQUENCE: 1
 - LOG MILE: 0.12
- SUFFICIENCY RATING: 89.1

- CLASSIFICATION -

(112) MEETS NBIS BRIDGE LENGTH:YES(104) NATIONAL HIGHWAY SYSTEM:NOT A NHS ROUTE(26) FUNCTIONAL CLASS:RURAL MINOR COLLECTOR(101) PARALLEL BRIDGE:NO PARALLEL BRIDGE(102) TRAFFIC DIR:2-WAY TRAFFIC	
(37) HISTORICAL CLASS: BRIDGE IS NOT EL NATIONAL REGIST	ER
CONDITION RATINGS -	
(58) DECK:	N
(59) SUPERSTRUCTURE:	N
(60) SUBSTRUCTURE:	N
(61) STREAM CHANNEL AND CHANNEL PROTEC	
(62) CULVERT CONDITION (IF APPLICABLE):	7
DESIGN LOAD AND WEIGHT PO	
(31) DESIGN LOADING:	HS-20-44
	ALL LEGAL LOADS
	ALL LEGAL LOADS
(70) BRIDGE POSTING CODE:	5
(41) WT POSTING STATUS: OPEN	
APPRAISAL —	
(67) STRUCTURAL EVALUATION:	7
	5
	N
(71) WATERWAY ADEQUACY: (72) APPROACH ROADWAY ALIGNMENT:	8
(36) TRAFFIC SAFETY FEATURES:	6 1011
(113) SCOUR CONDITION RATING:	8
(75) TYPE OF WORK: NOT APPLICABLE	N 1/A
(76) LENGTH OF BRIDGE IMPROVEMENT:	N/A
(94) BRIDGE IMPROVEMENT COST: (95) ROADWAY IMPROVEMENT COST:	
(96) TOTAL PROJECT COST:	
(97) YEAR OF IMPROVEMENT COST ESTIMATE	
INSPECTION DATES	
	4/0/0000
(90) DATE OF LAST REGULAR INSPECTION: (91) REGULAR INSPECTION FREQUENCY (MONT	
(93b) DATE OF LAST UNDERWATER INSP (MON)	,
(93b) DATE OF LAST UNDERWATER INSP (100/11) (92b) UNDERWATER INSP FREQUENCY (MONTH	•
(93c) DATE OF SPECIAL INSPECTION (MO/YR):	N/A
(92c) SPECIAL INSP FREQUENCY (MONTHS):	N/A N
	in in





SPECIAL CASE: 0

- COUNTY SEQUENCE: 1
 - LOG MILE: 0.69
- SUFFICIENCY RATING: 86.1

- CLASSIFICATION

(112) MEETS NBIS BRIDGE LENGTH:	YES	
(104) NATIONAL HIGHWAY SYSTEM:	NOT A NHS ROUTE	
(26) FUNCTIONAL CLASS: F	RURAL MINOR COLLECTOR	
(101) PARALLEL BRIDGE:	NO PARALLEL BRIDGE	
(102) TRAFFIC DIR:	2-WAY TRAFFIC	
(103) TEMPORARY BRIDGE:	NOT APPLICABLE	
(110) NATIONAL TRUCK ROUTE:	NOT ON TRUCK NETWORK	
(-)	NOT ELIGIBLE FOR THE	
	REGISTER	
CONDITION RAT	INGS	
(58) DECK:	N	
(59) SUPERSTRUCTURE:	N	
(60) SUBSTRUCTURE:	N	
(61) STREAM CHANNEL AND CHANNEL		
(62) CULVERT CONDITION (IF APPLICAE		
DESIGN LOAD AND WEIG		
(31) DESIGN LOADING:	HS-20-44	
WEIGHT POSTING (2 AXLE VEHICLES):		
WEIGHT POSTING (3 OR MORE AXLES):		
(70) BRIDGE POSTING CODE:	5	
(41) WT POSTING STATUS: OPEN		
APPRAISAL		
(67) STRUCTURAL EVALUATION:	6	
(68) DECK GEOMETRY:	5	
(69) UNDERCLEARANCE RATING:	N	
(71) WATERWAY ADEQUACY:	8	
(72) APPROACH ROADWAY ALIGNMENT		
(36) TRAFFIC SAFETY FEATURES:	0000	
(113) SCOUR CONDITION RATING:	8	
RECOMMENDED IMPR		
(75) TYPE OF WORK: NOT APPLICAE		
(76) LENGTH OF BRIDGE IMPROVEMEI	NT: N/A	
(94) BRIDGE IMPROVEMENT COST:		
(95) ROADWAY IMPROVEMENT COST:		
(96) TOTAL PROJECT COST:		
(97) YEAR OF IMPROVEMENT COST ES		
INSPECTION DATES		
(90) DATE OF LAST REGULAR INSPECT		
(91) REGULAR INSPECTION FREQUENC		
(93b) DATE OF LAST UNDERWATER INS		
(92b) UNDERWATER INSP FREQUENCY		
(93c) DATE OF SPECIAL INSPECTION (M		
(92c) SPECIAL INSP FREQUENCY (MON	ITHS): N	

PRODUCED PURSUANT TO PUBLIC RECORDS REQUEST This document is covered by 23 USC §409 and its production pursuant to a public document records request does not waive the provisions of §409

PUBLICATION DATE 19-Mar-20

BRIDGE ID NUMBER: 49S80260007 BRIDGE OWNER: LAUDERDALE COUNTY		
FIPS CODE: 00000 ROAD NAME: DOUBLE BRIDGES-UNIC		COU
CROSSING: CHAMBERS BRANCH Location: 2 mi. s. of dyer co.		SUFFI
IDENTIFICATION -		CLA
()	5.93311 DEGREES 9.44219 DEGREES N/A N/A NOT APPLICABLE	 (112) MEETS NBIS BRIDGE (104) NATIONAL HIGHWAY (26) FUNCTIONAL CLASS (101) PARALLEL BRIDGE: (102) TRAFFIC DIR:
BRIDGE TYPE AND MATER		(103) TEMPORARY BRIDG (110) NATIONAL TRUCK R
(43a) MAIN SPAN MATERIAL: PRESTRESSED ((44a) APPR SPAN MATERIAL: NOT APPLICABL		(37) HISTORICAL CLASS:
(45) NUMBER OF MAIN SPANS:	1	COND
(46) NUMBER OF APPROACH SPANS:	0	
	TE CAST-IN-PLACE	(59) SUPERSTRUCTURE: (60) SUBSTRUCTURE:
(108) TYPE OF WEARING SURFACE AND DECK		(61) STREAM CHANNEL AI
A) TYPE OF SURFACE: MONO B) TYPE MEMBRANE:	LITHIC CONCRETE NONE	(62) CULVERT CONDITION
C) TYPE PROTECTION:	NONE	DESIGN LOAD
AGE AND SERVICE		(31) DESIGN LOADING:
(27) YEAR THE BRIDGE WAS BUILT:	2015	WEIGHT POSTING (2 AXLE
(106) YEAR THE BRIDGE WAS BOILT.		WEIGHT POSTING (3 OR M
(42a) SERVICE ON BRIDGE:	HIGHWAY	(70) BRIDGE POSTING CO
(42b) UNDER BRIDGE:	WATERWAY	(41) WT POSTING STATUS
(28a) NUMBER OF LANES CARRIED BY BRIDGE	: 2	
(28b) NUMBER OF LANES UNDER THE BRIDGE:	0	(67) STRUCTURAL EVALU (68) DECK GEOMETRY:
GEOMETRIC DATA -		(69) UNDERCLEARANCE F
(48) MAXIMUM SPAN LENGTH:	70.2 FT	(71) WATERWAY ADEQUA
(49) TOTAL BRIDGE LENGTH: (50a) LEFT SIDEWALK WIDTH:	70.2 FT 0.0 FT	(72) APPROACH ROADWA
(50b) RIGHT SIDEWALK WIDTH:	0.0 FT	(36) TRAFFIC SAFETY FEA
(51) BRIDGE CURB TO CURB WIDTH:	25.9 FT	(113) SCOUR CONDITION
(52) BRIDGE OUT TO OUT WIDTH:	28.2 FT	
(32) APPROACH ROADWAY (W/ SHLDS) WIDTH:	26.9 FT	(75) TYPE OF WORK:
(33) BRIDGE MEDIAN:	NO MEDIAN	(76) LENGTH OF BRIDGE(94) BRIDGE IMPROVEMI
(34) BRIDGE SKEW:	15 DEGREES	(95) ROADWAY IMPROVE
(35) BRIDGE FLARE: (520) MIN VERTICAL CLEARANCE OVER RD:		(96) TOTAL PROJECT CC
(47) MIN HORIZONTAL CLEARANCE ON ROADW		(97) YEAR OF IMPROVEM
	VAY OR RAILROAD	
(54b) MIN VERTICAL UNDERCLEARANCE:	NOT APPLICABLE	(90) DATE OF LAST REGU
(55a) HORZ UNDERCLR: NOT A HIGHV	VAY OR RAILROAD	(91) REGULAR INSPECTIO
(55b) MIN HORZ UNDERCLR ON RIGHT:	NOT APPLICABLE	(93b) DATE OF LAST UNDE
(56) MIN HORZ UNDERCLR ON LEFT:		(92b) UNDERWATER INSP
(38) NAV CONTROL: NO NAV	GATION CONTROL	(93c) DATE OF SPECIAL IN (92c) SPECIAL INSP_FREC
(39) NAVIGATION VERTICAL CLEARANCE:	N/A	
(116) LIFT BRIDGE VERT CLEARANCE:	N/A	
(40) NAVIGATION HORZ CLEARANCE:	N/A	This
		an
PUBLICATION DATE		(

19-Mar-20



COUNTY: LAUDERDALE ROUTE: 01495

SPECIAL CASE: 0

COUNTY SEQUENCE: 1

LOG MILE: 2.28

UFFICIENCY RATING: 93.6

- CLASSIFICATION -

CLASSII ICAI	
(112) MEETS NBIS BRIDGE LENGTH:	YES
(104) NATIONAL HIGHWAY SYSTEM:	NOT A NHS ROUTE
(26) FUNCTIONAL CLASS:	RURAL MINOR COLLECTOR
(101) PARALLEL BRIDGE:	NO PARALLEL BRIDGE
(102) TRAFFIC DIR:	2-WAY TRAFFIC
(103) TEMPORARY BRIDGE:	NOT APPLICABLE
(110) NATIONAL TRUCK ROUTE:	NOT ON TRUCK NETWORK
(37) HISTORICAL CLASS: HISTORI	CAL SIGNIFICANCE HAS
NOT BEI	EN DETERMINED
CONDITION RA	
(58) DECK:	7
(59) SUPERSTRUCTURE:	8
(60) SUBSTRUCTURE:	7
(61) STREAM CHANNEL AND CHANNE	EL PROTECTION: 7
(62) CULVERT CONDITION (IF APPLIC	ABLE): N
DESIGN LOAD AND WE	
(31) DESIGN LOADING:	HL-93
WEIGHT POSTING (2 AXLE VEHICLES	i): ALL LEGAL LOADS
WEIGHT POSTING (3 OR MORE AXLE	S): ALL LEGAL LOADS
(70) BRIDGE POSTING CODE:	5
(41) WT POSTING STATUS: OPEN	
APPRAISA	L
(67) STRUCTURAL EVALUATION:	7
(68) DECK GEOMETRY:	5
(69) UNDERCLEARANCE RATING:	N
(71) WATERWAY ADEQUACY:	8
(72) APPROACH ROADWAY ALIGNME	NT: 8
(36) TRAFFIC SAFETY FEATURES:	1110
(113) SCOUR CONDITION RATING:	5
	PROVEMENTS
(75) TYPE OF WORK: NOT APPLIC	
(76) LENGTH OF BRIDGE IMPROVEM	
(94) BRIDGE IMPROVEMENT COST:	
(95) ROADWAY IMPROVEMENT COS	T:
(96) TOTAL PROJECT COST:	
(97) YEAR OF IMPROVEMENT COST	ESTIMATE:
(90) DATE OF LAST REGULAR INSPEC	
(91) REGULAR INSPECTION FREQUEI	
(93b) DATE OF LAST UNDERWATER II	, ,
(92b) UNDERWATER INSP FREQUENC	
(93c) DATE OF SPECIAL INSPECTION	
(92c) SPECIAL INSP FREQUENCY (M	
	v ,

BRIDGE ID NUMBER: 49S80260009 BRIDGE OWNER: LAUDERDALE COUNTY FIPS CODE: 00000 ROAD NAME: DOUBLE BRIDGES-UNIONVILLE RD. CROSSING: BRANCH		
LOCATION: 1 MI. S. OF DYER CO.		
IDENTIFICATION -		
(16a,b) LATITUDE: N 3	5.93903 DEGREES (1	
(17a,b) LONGITUDE: W 8 (98a) BORDER BRIDGE STATE CODE:	9.43736 DEGREES (1 N/A (2	
(98b) PERCENT SHARE:	N/A (1	
(99) BORDER BRIDGE NUMBER:	NOT APPLICABLE (1	
BRIDGE TYPE AND MATER		
(43a) MAIN SPAN MATERIAL: PRESTRESSED		
(44a) APPR SPAN MATERIAL: NOT APPLICABL	_E (3	
(45) NUMBER OF MAIN SPANS:	1	
(46) NUMBER OF APPROACH SPANS:	0 ⁽⁵ TE CAST-IN-PLACE ⁽⁵	
(108) TYPE OF WEARING SURFACE AND DECK A) TYPE OF SURFACE: MONC	DLITHIC CONCRETE (6	
B) TYPE MEMBRANE:	NONE (6	
C) TYPE PROTECTION:	NONE	
AGE AND SERVICE	(3	
	0017 ^W	
(27) YEAR THE BRIDGE WAS BUILT:(106) YEAR THE BRIDGE WAS REHABILITATED	2017 : N/A	
(42a) SERVICE ON BRIDGE:	HIGHWAY	
(42b) UNDER BRIDGE:	WATERWAY ⁽⁴	
(28a) NUMBER OF LANES CARRIED BY BRIDGE		
(28b) NUMBER OF LANES UNDER THE BRIDGE		
GEOMETRIC DATA		
(48) MAXIMUM SPAN LENGTH:	70.2 FT (6	
(49) TOTAL BRIDGE LENGTH:	70.2 FT (7	
(50a) LEFT SIDEWALK WIDTH:	0.0 FT (3	
(50b) RIGHT SIDEWALK WIDTH:	0.0 FI	
(51) BRIDGE CURB TO CURB WIDTH:	25.9 FI	
(52) BRIDGE OUT TO OUT WIDTH: (32) APPROACH ROADWAY (W/ SHLDS) WIDTH	28.2 FT : 25.9 FT ⁽⁷	
(32) AFFROACH ROADWAT (W/ SHEDS) WIDTH (33) BRIDGE MEDIAN:	NO MEDIAN ⁽⁷	
(34) BRIDGE SKEW:	0 DEGREES ^{(S}	
(35) BRIDGE FLARE:	NO FLARE ⁽⁹	
(520) MIN VERTICAL CLEARANCE OVER RD:	NO RESTRICTION (9	
(47) MIN HORIZONTAL CLEARANCE ON ROADV	VAY: 25.9 FT ^{(g}	
(54a) VERT UNDERCLR: NOT A HIGH	WAY OR RAILROAD	
(54b) MIN VERTICAL UNDERCLEARANCE:	NOT APPLICABLE (9	
	WAY OR RAILROAD (9	
(55b) MIN HORZ UNDERCLR ON RIGHT:	NOT APPLICABLE (9	
	NOT APPLICABLE (9	
(38) NAV CONTROL: NO NAV	IGATION CONTROL (9	
(39) NAVIGATION VERTICAL CLEARANCE:	N/A	
(116) LIFT BRIDGE VERT CLEARANCE:	N/A	
(40) NAVIGATION HORZ CLEARANCE:	N/A	
PUBLICATION DATE		

19-Mar-20



ROUTE: 01495

SPECIAL CASE: ${\bf 0}$

COUNTY SEQUENCE: 1

LOG MILE: 2.80

SUFFICIENCY RATING: 93.6

- CLASSIFICATION -

(112) MEETS NBIS BRIDGE LENGTH:YES(104) NATIONAL HIGHWAY SYSTEM:NOT A NHS ROUTE(26) FUNCTIONAL CLASS:RURAL MINOR COLLECTOR(101) PARALLEL BRIDGE:NO PARALLEL BRIDGE(102) TRAFFIC DIR:2-WAY TRAFFIC(103) TEMPORARY BRIDGE:NOT APPLICABLE(110) NATIONAL TRUCK ROUTE:NOT ON TRUCK NETWORK(37) HISTORICAL CLASS:HISTORICAL SIGNIFICANCE HAS NOT BEEN DETERMINED		
CONDITION RATINGS		
	7	
(59) SUPERSTRUCTURE:	8	
(60) SUBSTRUCTURE: (61) STREAM CHANNEL AND CHANNEL PROTECTION	7 : 6	
(62) CULVERT CONDITION (IF APPLICABLE):	. 0 N	
DESIGN LOAD AND WEIGHT POSTI		
(31) DESIGN LOADING: WEIGHT POSTING (2 AXLE VEHICLES): ALL L	HL-93 EGAL LOADS.	
	EGAL LOADS	
(70) BRIDGE POSTING CODE:	5	
(41) WT POSTING STATUS: OPEN	Ū.	
APPRAISAL		
(67) STRUCTURAL EVALUATION:	7	
(68) DECK GEOMETRY:	5	
(69) UNDERCLEARANCE RATING:	N	
(71) WATERWAY ADEQUACY:	6	
(72) APPROACH ROADWAY ALIGNMENT:	8	
(36) TRAFFIC SAFETY FEATURES:	1111	
(113) SCOUR CONDITION RATING:	5	
RECOMMENDED IMPROVEMENTS	s ——	
(75) TYPE OF WORK: NOT APPLICABLE		
(76) LENGTH OF BRIDGE IMPROVEMENT:	N/A	
(94) BRIDGE IMPROVEMENT COST:		
(95) ROADWAY IMPROVEMENT COST:		
(96) TOTAL PROJECT COST:		
(97) YEAR OF IMPROVEMENT COST ESTIMATE:		
INSPECTION DATES		
(90) DATE OF LAST REGULAR INSPECTION:	1/9/2020	
(91) REGULAR INSPECTION FREQUENCY (MONTHS):	24	
(93b) DATE OF LAST UNDERWATER INSP (MO/YR):	N/A	
(92b) UNDERWATER INSP FREQUENCY (MONTHS):	N	
(93c) DATE OF SPECIAL INSPECTION (MO/YR):	N/A	
(92c) SPECIAL INSP FREQUENCY (MONTHS):	N	

BRIDGE ID NUMBER: 490A2900001 BRIDGE OWNER: CITY OF RIPLEY FIPS CODE: 63340 ROAD NAME: GEORGE BROWN RD. CROSSING: FAIN SPRING CREEK LOCATION: IN RIPLEY		
(16a,b) LATITUDE: N 3	5.75358 DEGREES 9.50836 DEGREES N/A	(112) MEETS NBIS (104) NATIONAL H (26) FUNCTIONA
(98b) PERCENT SHARE: (99) BORDER BRIDGE NUMBER:	N/A NOT APPLICABLE	(101) PARALLEL B (102) TRAFFIC DIF
(43a) MAIN SPAN MATERIAL: CONCRETE CON (44a) APPR SPAN MATERIAL: NOT APPLICABL	ITINUOUS	(103) TEMPORAR` (110) NATIONAL T (37) HISTORICAL
 (45) NUMBER OF MAIN SPANS: (46) NUMBER OF APPROACH SPANS: (107) TYPE OF DECK: CONCRETE (108) TYPE OF WEARING SURFACE AND DECK A) TYPE OF SURFACE: B) TYPE MEMBRANE: C) TYPE PROTECTION: 	2 0 PRECAST PANELS PROTECTION: ASPHALT NONE NONE	(58) DECK: (59) SUPERSTRUCT (60) SUBSTRUCT (61) STREAM CHA (62) CULVERT CO DESIGN
AGE AND SERVICE		(31) DESIGN LOAD
(27) YEAR THE BRIDGE WAS BUILT:	1982	WEIGHT POSTING
(106) YEAR THE BRIDGE WAS REHABILITATED:	N/A	(70) BRIDGE POS
(42a) SERVICE ON BRIDGE:	HIGHWAY	(41) WT POSTING
(42b) UNDER BRIDGE:	WATERWAY	· · ·
(28a) NUMBER OF LANES CARRIED BY BRIDGE (28b) NUMBER OF LANES UNDER THE BRIDGE:		(67) STRUCTURAL
GEOMETRIC DATA	. 0	(68) DECK GEOME
(48) MAXIMUM SPAN LENGTH:	11.2 FT	(69) UNDERCLEAR
(49) TOTAL BRIDGE LENGTH:	24.9 FT	(71) WATERWAY A
(50a) LEFT SIDEWALK WIDTH:	0.0 FT	(72) APPROACH R
(50b) RIGHT SIDEWALK WIDTH:	0.0 FT	(36) TRAFFIC SAF
(51) BRIDGE CURB TO CURB WIDTH:	26.9 FT	(113) SCOUR CON
(52) BRIDGE OUT TO OUT WIDTH:	30.2 FT	
(32) APPROACH ROADWAY (W/ SHLDS) WIDTH:	27.9 FT	(75) TYPE OF WC
(33) BRIDGE MEDIAN:	NO MEDIAN	(76) LENGTH OF
(34) BRIDGE SKEW:	30 DEGREES	(94) BRIDGE IMP
(35) BRIDGE FLARE:	NO FLARE	(95) ROADWAY II
(520) MIN VERTICAL CLEARANCE OVER RD:		(96) TOTAL PRO. (97) YEAR OF IM
(47) MIN HORIZONTAL CLEARANCE ON ROADW		(97) TEAR OF IM
	NAY OR RAILROAD	
(54b) MIN VERTICAL UNDERCLEARANCE:		(90) DATE OF LAS
		(91) REGULAR INS
(55b) MIN HORZ UNDERCLR ON RIGHT:(56) MIN HORZ UNDERCLR ON LEFT:	NOT APPLICABLE	(93b) DATE OF LA (92b) UNDERWAT
		(93c) DATE OF SP
	IGATION CONTROL	(92c) SPECIAL INS
(39) NAVIGATION VERTICAL CLEARANCE:	N/A	
(116) LIFT BRIDGE VERT CLEARANCE:	N/A	
(40) NAVIGATION HORZ CLEARANCE:	N/A	
PUBLICATION DATE		

19-Mar-20



COUNTY: LAUDERDALE

- ROUTE: 04109
- SPECIAL CASE: 0
- COUNTY SEQUENCE: 1
 - LOG MILE: 1.01
- SUFFICIENCY RATING: 92.7

- CLASSIFICATION -

(112) MEETS NBIS BRIDGE LENGTH: YES (104) NATIONAL HIGHWAY SYSTEM: NOT A NHS ROUTE (26) FUNCTIONAL CLASS: LOCAL CITY STREET (101) PARALLEL BRIDGE: NO PARALLEL BRIDGE (102) TRAFFIC DIR: 2-WAY TRAFFIC (103) TEMPORARY BRIDGE: NOT A PPLICABLE (110) NATIONAL TRUCK ROUTE: NOT ON TRUCK NETWORK (37) HISTORICAL CLASS: HISTORICAL SIGNIFICANCE HAS NOT BEEN DETERMINED		
	N	
(59) SUPERSTRUCTURE:	N	
(60) SUBSTRUCTURE: (61) STREAM CHANNEL AND CHANNEL PROTECTION:	N 6	
(62) CULVERT CONDITION (IF APPLICABLE):	6 7	
DESIGN LOAD AND WEIGHT POSTING	-	
(31) DESIGN LOADING:	HS-20-44 AL LOADS	
	AL LOADS	
WEIGHT POSTING (3 OR MORE AXLES): ALL LEG (70) BRIDGE POSTING CODE:	JAL LUADS	
(41) WT POSTING STATUS: OPEN	5	
APPRAISAL		
(67) STRUCTURAL EVALUATION:	7	
(68) DECK GEOMETRY:	5	
(69) UNDERCLEARANCE RATING:	J N	
(71) WATERWAY ADEQUACY:	6	
(72) APPROACH ROADWAY ALIGNMENT:	6	
(36) TRAFFIC SAFETY FEATURES:	0000	
(113) SCOUR CONDITION RATING:	8	
(75) TYPE OF WORK: NOT APPLICABLE		
(76) LENGTH OF BRIDGE IMPROVEMENT:	N/A	
(94) BRIDGE IMPROVEMENT COST:	IVA	
(95) ROADWAY IMPROVEMENT COST:		
(96) TOTAL PROJECT COST:		
(97) YEAR OF IMPROVEMENT COST ESTIMATE:		
INSPECTION DATES		
(90) DATE OF LAST REGULAR INSPECTION:	1/14/2020	
(91) REGULAR INSPECTION FREQUENCY (MONTHS):	24	
(93b) DATE OF LAST UNDERWATER INSP (MO/YR):	N/A	
(92b) UNDERWATER INSP FREQUENCY (MONTHS):	N	
(93c) DATE OF SPECIAL INSPECTION (MO/YR):	N/A	
(92c) SPECIAL INSP FREQUENCY (MONTHS):	Ν	

BRIDGE ID NUMBER: 490A2900003	,		
BRIDGE OWNER: CITY OF RIPLEY FIPS CODE: 63340	ſ		
ROAD NAME: GEORGE BROW			
CROSSING: CANE CREEK			
LOCATION: AT RIPLEY CITY		s	
		-	
(16a,b) LATITUDE:		25 75604	DEGREES
(17a,b) LONGITUDE:			DEGREES
(98a) BORDER BRIDGE STATE CODE:	vv	09.30047	N/A
(98b) PERCENT SHARE:			N/A
(99) BORDER BRIDGE NUMBER:		NOT AF	PPLICABLE
	ΙΑΤΕΙ		
(43a) MAIN SPAN MATERIAL: PRESTR			TE
CONTINU	JOUS		
(44a) APPR SPAN MATERIAL: NOT APP	PLICAB	LE	
(45) NUMBER OF MAIN SPANS:			3
(46) NUMBER OF APPROACH SPANS:			0
			ST PANELS
(108) TYPE OF WEARING SURFACE ANI			
A) TYPE OF SURFACE:	MON	OLITHIC	CONCRETE
B) TYPE MEMBRANE:	XX 00		NONE
C) TYPE PROTECTION: EPO			NFORCING
AGE AND SER	VICE		
(27) YEAR THE BRIDGE WAS BUILT:			1990
(106) YEAR THE BRIDGE WAS REHABIL	ITATE	D:	N/A
(42a) SERVICE ON BRIDGE:			HIGHWAY
(42b) UNDER BRIDGE:		-	ATERWAY
(28a) NUMBER OF LANES CARRIED BY			2
(28b) NUMBER OF LANES UNDER THE E			0
(48) MAXIMUM SPAN LENGTH:			58.1 FT
(49) TOTAL BRIDGE LENGTH:			171.9 FT
(50a) LEFT SIDEWALK WIDTH:			0.0 FT
(50b) RIGHT SIDEWALK WIDTH:			0.0 FT
(51) BRIDGE CURB TO CURB WIDTH:			27.9 FT
(52) BRIDGE OUT TO OUT WIDTH:			29.9 FT
(32) APPROACH ROADWAY (W/ SHLDS)	WIDTH	4:	38.1 FT
(33) BRIDGE MEDIAN:			NO MEDIAN
(34) BRIDGE SKEW:		30	DEGREES
(35) BRIDGE FLARE:			NO FLARE
(520) MIN VERTICAL CLEARANCE OVER	R RD:	NO RE	STRICTION
(47) MIN HORIZONTAL CLEARANCE ON	ROAD	WAY:	27.9 FT
(54a) VERT UNDERCLR: NOT	A HIGH	IWAY OR	RAILROAD
(54b) MIN VERTICAL UNDERCLEARANC	E:	NOT AF	PPLICABLE
(55a) HORZ UNDERCLR: NOT	A HIGH	IWAY OR	RAILROAD
(55b) MIN HORZ UNDERCLR ON RIGHT:			PPLICABLE
(56) MIN HORZ UNDERCLR ON LEFT:			PPLICABLE
(38) NAV CONTROL: NO NAVIGATION CONTROL			
(39) NAVIGATION VERTICAL CLEARAN			N/A
(116) LIFT BRIDGE VERT CLEARANCE:	UL.		N/A N/A
(40) NAVIGATION HORZ CLEARANCE:			N/A
PUBLICATION DATE			

19-Mar-20



COUNTY: LAUDERDALE

- ROUTE: 04109
- SPECIAL CASE: 0
- COUNTY SEQUENCE: 1
 - LOG MILE: 1.27
- SUFFICIENCY RATING: 72.3

CLASSIFICATION -

(26)FUNCTIONAL CLASS:LOCAL(101)PARALLEL BRIDGE:NO PARA(102)TRAFFIC DIR:2-(103)TEMPORARY BRIDGE:NOT(110)NATIONAL TRUCK ROUTE:NOT ON TRUE(37)HISTORICAL CLASS:BRIDGE IS NOT ELIGIBL NATIONAL REGISTER	YES A NHS ROUTE CITY STREET LLEL BRIDGE WAY TRAFFIC APPLICABLE CK NETWORK E FOR THE
CONDITION RATINGS	
(58) DECK:	7
(59) SUPERSTRUCTURE:	5
(60) SUBSTRUCTURE: (61) STREAM CHANNEL AND CHANNEL PROTECTION	7 I: 7
(62) CULVERT CONDITION (IF APPLICABLE):	. 7 N
DESIGN LOAD AND WEIGHT POSTI	
(31) DESIGN LOADING:	HS-20-44
	EGAL LOADS
	EGAL LOADS
(70) BRIDGE POSTING CODE:	5
(41) WT POSTING STATUS: OPEN	
APPRAISAL	
(67) STRUCTURAL EVALUATION:	5
(68) DECK GEOMETRY:	5
(69) UNDERCLEARANCE RATING:	Ν
(71) WATERWAY ADEQUACY:	7
(72) APPROACH ROADWAY ALIGNMENT:	8
(36) TRAFFIC SAFETY FEATURES:	1000
(113) SCOUR CONDITION RATING:	8
RECOMMENDED IMPROVEMENT	s ——
(75) TYPE OF WORK: BRIDGE REHABILITATION	
(76) LENGTH OF BRIDGE IMPROVEMENT:	171.9 FT
(94) BRIDGE IMPROVEMENT COST:	\$813,000.00
(95) ROADWAY IMPROVEMENT COST:	\$82,000.00
(96) TOTAL PROJECT COST:	\$1,220,000.00
(97) YEAR OF IMPROVEMENT COST ESTIMATE:	2020
INSPECTION DATES	
(90) DATE OF LAST REGULAR INSPECTION:	1/14/2020
(91) REGULAR INSPECTION FREQUENCY (MONTHS):	
(93b) DATE OF LAST UNDERWATER INSP (MO/YR):	N/A
(92b) UNDERWATER INSP FREQUENCY (MONTHS):	N N/A
(93c) DATE OF SPECIAL INSPECTION (MO/YR): (92c) SPECIAL INSP FREQUENCY (MONTHS):	N/A N
	IN

PRODUCED PURSUANT TO PUBLIC RECORDS REQUEST This document is covered by 23 USC §409 and its production pursuant to a public document records request does not waive the provisions of §409

NATIONAL BRIDGE INVENTOR TENNESSEE INVENTORY AND APPRAIS	TN
BRIDGE ID NUMBER: 490A0680003	COUNTY: LAUDERDALE
BRIDGE OWNER: CITY OF RIPLEY	ROUTE: 06136
FIPS CODE: 63340	SPECIAL CASE: 0
ROAD NAME: KELLAR AVE.	COUNTY SEQUENCE: 1
CROSSING: HYDE CREEK	LOG MILE: 0.32
LOCATION: 0.33 MI. E OF SR-3 JCT.	SUFFICIENCY RATING: 96.8
IDENTIFICATION	CLASSIFICATION
(16a,b) LATITUDE: N 35.73631 DEGREES	(112) MEETS NBIS BRIDGE LENGTH: YES
(17a,b) LONGITUDE: W 89.55389 DEGREES	(104) NATIONAL HIGHWAY SYSTEM: NOT A NHS ROUTE
(98a) BORDER BRIDGE STATE CODE: N/A	(26) FUNCTIONAL CLASS: URBAN COLLECTOR
(98b) PERCENT SHARE: N/A	(101) PARALLEL BRIDGE: NO PARALLEL BRIDGE
(99) BORDER BRIDGE NUMBER: NOT APPLICABLE	(102) TRAFFIC DIR: 2-WAY TRAFFIC
BRIDGE TYPE AND MATERIAL	(103) TEMPORARY BRIDGE: NOT APPLICABLE
(43a) MAIN SPAN MATERIAL: CONCRETE CONTINUOUS	(110) NATIONAL TRUCK ROUTE: NOT ON TRUCK NETWORK
(44a) APPR SPAN MATERIAL: NOT APPLICABLE	(37) HISTORICAL CLASS: HISTORICAL SIGNIFICANCE HAS NOT BEEN DETERMINED
(45) NUMBER OF MAIN SPANS: 3	CONDITION RATINGS
(46) NUMBER OF APPROACH SPANS: 0	(58) DECK: N
(107) TYPE OF DECK: CONCRETE CAST-IN-PLACE	(59) SUPERSTRUCTURE: N
(108) TYPE OF WEARING SURFACE AND DECK PROTECTION:	(60) SUBSTRUCTURE: N
A) TYPE OF SURFACE: ASPHALT	(61) STREAM CHANNEL AND CHANNEL PROTECTION: 6
B) TYPE MEMBRANE: NONE	(62) CULVERT CONDITION (IF APPLICABLE): 6
C) TYPE PROTECTION: EPOXY COATED REINFORCING	DESIGN LOAD AND WEIGHT POSTING
AGE AND SERVICE	(31) DESIGN LOADING: HL-93
(27) YEAR THE BRIDGE WAS BUILT: 2016	WEIGHT POSTING (2 AXLE VEHICLES): ALL LEGAL LOADS
(106) YEAR THE BRIDGE WAS REHABILITATED: N/A	WEIGHT POSTING (3 OR MORE AXLES): ALL LEGAL LOADS
(42a) SERVICE ON BRIDGE: HIGHWAY	(70) BRIDGE POSTING CODE: 5
(42b) UNDER BRIDGE: WATERWAY	(41) WT POSTING STATUS: OPEN
(28a) NUMBER OF LANES CARRIED BY BRIDGE: 2	
(28b) NUMBER OF LANES UNDER THE BRIDGE: 0	(67) STRUCTURAL EVALUATION:6(68) DECK GEOMETRY:8
GEOMETRIC DATA	(69) UNDERCLEARANCE RATING: N
(48) MAXIMUM SPAN LENGTH: 20.7 FT	(71) WATERWAY ADEQUACY: 8
(49) TOTAL BRIDGE LENGTH: 64.0 FT	(72) APPROACH ROADWAY ALIGNMENT: 8
(50a) LEFT SIDEWALK WIDTH: 0.0 FT	(36) TRAFFIC SAFETY FEATURES: 0000
(50b) RIGHT SIDEWALK WIDTH: 0.0 FT	(113) SCOUR CONDITION RATING: 8
(51) BRIDGE CURB TO CURB WIDTH: 40 FT	RECOMMENDED IMPROVEMENTS
(52) BRIDGE OUT TO OUT WIDTH: 65.9 FT	(75) TYPE OF WORK: NOT APPLICABLE
(32) APPROACH ROADWAY (W/ SHLDS) WIDTH: 40.0 FT (33) BRIDGE MEDIAN: NO MEDIAN	(76) LENGTH OF BRIDGE IMPROVEMENT: N/A
(34) BRIDGE SKEW: 30 DEGREES	(94) BRIDGE IMPROVEMENT COST:
(35) BRIDGE FLARE: NO FLARE	(95) ROADWAY IMPROVEMENT COST:
(520) MIN VERTICAL CLEARANCE OVER RD: NO RESTRICTION	(96) TOTAL PROJECT COST:
(47) MIN HORIZONTAL CLEARANCE ON ROADWAY: 25.3 FT	(97) YEAR OF IMPROVEMENT COST ESTIMATE:
(54a) VERT UNDERCLR: NOT A HIGHWAY OR RAILROAD	INSPECTION DATES
(54b) MIN VERTICAL UNDERCLEARANCE: NOT APPLICABLE	(90) DATE OF LAST REGULAR INSPECTION: 1/16/2020
(55a) HORZ UNDERCLR: NOT A HIGHWAY OR RAILROAD	(91) REGULAR INSPECTION FREQUENCY (MONTHS): 24
(55b) MIN HORZ UNDERCLR ON RIGHT: NOT APPLICABLE	(93b) DATE OF LAST UNDERWATER INSP (MO/YR): N/A
(56) MIN HORZ UNDERCLR ON LEFT: NOT APPLICABLE	(92b) UNDERWATER INSP FREQUENCY (MONTHS): N
NAVIGATION DATA	(93c) DATE OF SPECIAL INSPECTION (MO/YR): N/A
(38) NAV CONTROL: NO NAVIGATION CONTROL	(92c) SPECIAL INSP FREQUENCY (MONTHS): N
(39) NAVIGATION VERTICAL CLEARANCE: N/A	PRODUCED PURSUANT TO
(116) LIFT BRIDGE VERT CLEARANCE: N/A	PUBLIC RECORDS REQUEST
(40) NAVIGATION HORZ CLEARANCE: N/A	This document is covered by 23 USC §409

PUBLICATION DATE 19-Mar-20

This document is covered by 23 USC §409 and its production pursuant to a public document records request does not waive the provisions of §409

BRIDGE ID NUMBER: 490A0010001 BRIDGE OWNER: LAUDERDALE COUNTY FIPS CODE: 00000 ROAD NAME: COOPER CREEK RD. CROSSING: BRANCH OF HATCHIE RIVER LOCATION: S. OF HENNING IDENTIFICATION (16a,b) LATITUDE: Ν 35.66302 DEGREES (17a,b) LONGITUDE: w 89.59993 DEGREES (98a) BORDER BRIDGE STATE CODE: N/A (98b) PERCENT SHARE: N/A (99) BORDER BRIDGE NUMBER: NOT APPLICABLE BRIDGE TYPE AND MATERIAL (43a) MAIN SPAN MATERIAL: PRESTRESSED CONCRETE (44a) APPR SPAN MATERIAL: NOT APPLICABLE (45) NUMBER OF MAIN SPANS: 1 (46) NUMBER OF APPROACH SPANS: 0 (107) TYPE OF DECK: CONCRETE CAST-IN-PLACE (108) TYPE OF WEARING SURFACE AND DECK PROTECTION: **MONOLITHIC CONCRETE** A) TYPE OF SURFACE: **B) TYPE MEMBRANE:** NONE EPOXY COATED REINFORCING **C) TYPE PROTECTION:** AGE AND SERVICE -(27) YEAR THE BRIDGE WAS BUILT: 2006 (106) YEAR THE BRIDGE WAS REHABILITATED: N/A (42a) SERVICE ON BRIDGE: HIGHWAY WATERWAY (42b) UNDER BRIDGE: (28a) NUMBER OF LANES CARRIED BY BRIDGE: 2 (28b) NUMBER OF LANES UNDER THE BRIDGE: 0 GEOMETRIC DATA (48) MAXIMUM SPAN LENGTH: 69.9 FT (49) TOTAL BRIDGE LENGTH: 69.9 FT 0.0 FT (50a) LEFT SIDEWALK WIDTH: (50b) RIGHT SIDEWALK WIDTH: 0.0 FT (51) BRIDGE CURB TO CURB WIDTH: 25.9 FT (52) BRIDGE OUT TO OUT WIDTH: 28.2 FT (32) APPROACH ROADWAY (W/ SHLDS) WIDTH: 25.9 FT NO MEDIAN (33) BRIDGE MEDIAN: (34) BRIDGE SKEW: 15 DEGREES (35) BRIDGE FLARE: **NO FLARE** (520) MIN VERTICAL CLEARANCE OVER RD: NO RESTRICTION (47) MIN HORIZONTAL CLEARANCE ON ROADWAY: 25.9 FT (54a) VERT UNDERCLR: NOT A HIGHWAY OR RAILROAD (54b) MIN VERTICAL UNDERCLEARANCE: NOT APPLICABLE (55a) HORZ UNDERCLR: NOT A HIGHWAY OR RAILROAD (55b) MIN HORZ UNDERCLR ON RIGHT: NOT APPLICABLE (56) MIN HORZ UNDERCLR ON LEFT: NOT APPLICABLE NAVIGATION DATA (38) NAV CONTROL: NO NAVIGATION CONTROL (92c) SPECIAL INSP FREQUENCY (MONTHS): (39) NAVIGATION VERTICAL CLEARANCE: N/A (116) LIFT BRIDGE VERT CLEARANCE: N/A (40) NAVIGATION HORZ CLEARANCE: N/A **PUBLICATION DATE**

19-Mar-20



SPECIAL CASE: 0

COUNTY SEQUENCE: 1 LOG MILE: 0.69 SUFFICIENCY RATING: 93.5 - CLASSIFICATION -(112) MEETS NBIS BRIDGE LENGTH: YES (104) NATIONAL HIGHWAY SYSTEM: NOT A NHS ROUTE (26) FUNCTIONAL CLASS: LOCAL RURAL ROAD (101) PARALLEL BRIDGE: **NO PARALLEL BRIDGE** (102) TRAFFIC DIR: 2-WAY TRAFFIC (103) TEMPORARY BRIDGE: NOT APPLICABLE (110) NATIONAL TRUCK ROUTE: NOT ON TRUCK NETWORK **BRIDGE IS NOT ELIGIBLE FOR THE** (37) HISTORICAL CLASS: NATIONAL REGISTER CONDITION RATINGS -(58) DECK: 7 (59) SUPERSTRUCTURE: 7 (60) SUBSTRUCTURE: 7 (61) STREAM CHANNEL AND CHANNEL PROTECTION: 6 (62) CULVERT CONDITION (IF APPLICABLE): Ν DESIGN LOAD AND WEIGHT POSTING (31) DESIGN LOADING: HS-20-44 ALL LEGAL LOADS WEIGHT POSTING (2 AXLE VEHICLES): WEIGHT POSTING (3 OR MORE AXLES): ALL LEGAL LOADS (70) BRIDGE POSTING CODE: 5 (41) WT POSTING STATUS: OPEN APPRAISAL (67) STRUCTURAL EVALUATION: 7 (68) DECK GEOMETRY: 5 (69) UNDERCLEARANCE RATING: Ν (71) WATERWAY ADEQUACY: 7 (72) APPROACH ROADWAY ALIGNMENT: 8 (36) TRAFFIC SAFETY FEATURES: 1111 (113) SCOUR CONDITION RATING: 8 RECOMMENDED IMPROVEMENTS (75) TYPE OF WORK: NOT APPLICABLE (76) LENGTH OF BRIDGE IMPROVEMENT: N/A (94) BRIDGE IMPROVEMENT COST: (95) ROADWAY IMPROVEMENT COST: (96) TOTAL PROJECT COST: (97) YEAR OF IMPROVEMENT COST ESTIMATE: INSPECTION DATES (90) DATE OF LAST REGULAR INSPECTION: 1/16/2020 (91) REGULAR INSPECTION FREQUENCY (MONTHS): 24 (93b) DATE OF LAST UNDERWATER INSP (MO/YR): N/A (92b) UNDERWATER INSP FREQUENCY (MONTHS): Ν (93c) DATE OF SPECIAL INSPECTION (MO/YR): N/A

> PRODUCED PURSUANT TO PUBLIC RECORDS REQUEST This document is covered by 23 USC §409 and its production pursuant to a public document records request does not waive the provisions of §409

Ν

NATIONAL BRIDGE INVENTOR TENNESSEE INVENTORY AND APPRAIS	TN
BRIDGE ID NUMBER: 490A0010003	COUNTY: LAUDERDALE
BRIDGE OWNER: LAUDERDALE COUNTY	ROUTE: 0A001
FIPS CODE: 00000	SPECIAL CASE: 0
ROAD NAME: COOPER CREEK RD.	COUNTY SEQUENCE: 1
CROSSING: BRANCH	LOG MILE: 0.98
LOCATION: COOPER CREEK RD	SUFFICIENCY RATING: 92.5
IDENTIFICATION	CLASSIFICATION
(16a,b) LATITUDE: N 35.66369 DEGREES	(112) MEETS NBIS BRIDGE LENGTH: YES
(17a,b) LONGITUDE: W 89.60544 DEGREES	(104) NATIONAL HIGHWAY SYSTEM: NOT A NHS ROUTE
(98a) BORDER BRIDGE STATE CODE: N/A	(26) FUNCTIONAL CLASS: LOCAL RURAL ROAD
(98b) PERCENT SHARE: N/A	(101) PARALLEL BRIDGE: NO PARALLEL BRIDGE
(99) BORDER BRIDGE NUMBER: NOT APPLICABLE	(102) TRAFFIC DIR: 2-WAY TRAFFIC
	(103) TEMPORARY BRIDGE: NOT APPLICABLE
BRIDGE TYPE AND MATERIAL	(110) NATIONAL TRUCK ROUTE: NOT ON TRUCK NETWORK
(43a) MAIN SPAN MATERIAL: CONCRETE CONTINUOUS	(37) HISTORICAL CLASS: HISTORICAL SIGNIFICANCE HAS
(44a) APPR SPAN MATERIAL: NOT APPLICABLE	NOT BEEN DETERMINED
(45) NUMBER OF MAIN SPANS: 3	CONDITION RATINGS
(46) NUMBER OF APPROACH SPANS: 0	(58) DECK: N
(107) TYPE OF DECK: CONCRETE CAST-IN-PLACE	(59) SUPERSTRUCTURE: N
(108) TYPE OF WEARING SURFACE AND DECK PROTECTION:	(60) SUBSTRUCTURE: N
A) TYPE OF SURFACE: ASPHALT	(61) STREAM CHANNEL AND CHANNEL PROTECTION: 6
B) TYPE MEMBRANE: NONE	(62) CULVERT CONDITION (IF APPLICABLE): 7
C) TYPE PROTECTION: NONE	DESIGN LOAD AND WEIGHT POSTING
,	(31) DESIGN LOADING: HL-93
AGE AND SERVICE	WEIGHT POSTING (2 AXLE VEHICLES): ALL LEGAL LOADS
(27) YEAR THE BRIDGE WAS BUILT: 2012	WEIGHT POSTING (3 OR MORE AXLES): ALL LEGAL LOADS
(106) YEAR THE BRIDGE WAS REHABILITATED: N/A	(70) BRIDGE POSTING CODE: 5
(42a) SERVICE ON BRIDGE: HIGHWAY	(41) WT POSTING STATUS: OPEN
(42b) UNDER BRIDGE: WATERWAY	APPRAISAL
(28a) NUMBER OF LANES CARRIED BY BRIDGE: 2	(67) STRUCTURAL EVALUATION: 7
(28b) NUMBER OF LANES UNDER THE BRIDGE: 0	(68) DECK GEOMETRY: 5
GEOMETRIC DATA	(69) UNDERCLEARANCE RATING: N
(48) MAXIMUM SPAN LENGTH: 16.7 FT	(71) WATERWAY ADEQUACY: 7
(49) TOTAL BRIDGE LENGTH: 49.3 FT	(72) APPROACH ROADWAY ALIGNMENT: 8
(50a) LEFT SIDEWALK WIDTH: 0.0 FT	(36) TRAFFIC SAFETY FEATURES: 1010
(50b) RIGHT SIDEWALK WIDTH: 0.0 FT	(113) SCOUR CONDITION RATING: 5
(51) BRIDGE CURB TO CURB WIDTH: 25.9 FT	
(52) BRIDGE OUT TO OUT WIDTH: 32.2 FT	
(32) APPROACH ROADWAY (W/ SHLDS) WIDTH: 25.9 FT	
(33) BRIDGE MEDIAN: NO MEDIAN	(76) LENGTH OF BRIDGE IMPROVEMENT: N/A
(34) BRIDGE SKEW: 0 DEGREES	(94) BRIDGE IMPROVEMENT COST:
(35) BRIDGE FLARE: NO FLARE	
(520) MIN VERTICAL CLEARANCE OVER RD: NO RESTRICTION	(96) TOTAL PROJECT COST:
(47) MIN HORIZONTAL CLEARANCE ON ROADWAY: 25.9 FT	(97) YEAR OF IMPROVEMENT COST ESTIMATE:
(54a) VERT UNDERCLR: NOT A HIGHWAY OR RAILROAD	INSPECTION DATES
(54b) MIN VERTICAL UNDERCLEARANCE: NOT APPLICABLE	(90) DATE OF LAST REGULAR INSPECTION: 1/16/2020
(55a) HORZ UNDERCLR: NOT A HIGHWAY OR RAILROAD	(91) REGULAR INSPECTION FREQUENCY (MONTHS): 24
(55b) MIN HORZ UNDERCLR ON RIGHT: NOT APPLICABLE	(93b) DATE OF LAST UNDERWATER INSP (MO/YR): N/A
(56) MIN HORZ UNDERCLR ON LEFT: NOT APPLICABLE	(92b) UNDERWATER INSP FREQUENCY (MONTHS): N
(38) NAV CONTROL: NO NAVIGATION CONTROL	(92c) SPECIAL INSP FREQUENCY (MONTHS):
(39) NAVIGATION VERTICAL CLEARANCE: N/A	PRODUCED PURSUANT TO
(116) LIFT BRIDGE VERT CLEARANCE: N/A	PUBLIC RECORDS REQUEST
(40) NAVIGATION HORZ CLEARANCE: N/A	This document is covered by 23 USC §409
	and its production pursuant to a public

PUBLICATION DATE 19-Mar-20

09 and its production pursuant to a public document records request does not waive the provisions of §409

NATIONAL BRIDGE INVENTORY **TENNESSEE INVENTORY AND APPRAISAL REPORT** BRIDGE ID NUMBER: 490A0010007 BRIDGE OWNER: LAUDERDALE COUNTY FIPS CODE: 00000 SPECIAL CASE: 0 ROAD NAME: COOPER CREEK RD.

CROSSING: BRANCH

LOCATION: S. OF HENNING

COUNTY SEQUENCE: 1

LOG MILE: 1.50

TDOT

COUNTY: LAUDERDALE

ROUTE: 0A001

DEPARTMENT OF TRANSPORTATION

SUFFICIENCY RATING: 88.8

- CLASSIFICATION -

(16a,b) LATITUDE: N 35.66478 DEGREES	(112) MEETS NBIS BRIDGE LENGTH: YES
(17a,b) LONGITUDE: W 89.61411 DEGREES	(104) NATIONAL HIGHWAY SYSTEM: NOT A NHS ROUTE
(98a) BORDER BRIDGE STATE CODE: N/A	(26) FUNCTIONAL CLASS: LOCAL RURAL ROAD
(98b) PERCENT SHARE: N/A	(101) PARALLEL BRIDGE: NO PARALLEL BRIDGE
(99) BORDER BRIDGE NUMBER: NOT APPLICABLE	(102) TRAFFIC DIR: 2-WAY TRAFFIC
	(103) TEMPORARY BRIDGE: NOT APPLICABLE
BRIDGE TYPE AND MATERIAL	(110) NATIONAL TRUCK ROUTE: NOT ON TRUCK NETWORK
(43a) MAIN SPAN MATERIAL: CONCRETE CONTINUOUS	(37) HISTORICAL CLASS: HISTORICAL SIGNIFICANCE HAS
(44a) APPR SPAN MATERIAL: NOT APPLICABLE	NOT BEEN DETERMINED
(45) NUMBER OF MAIN SPANS: 2	CONDITION RATINGS
(46) NUMBER OF APPROACH SPANS: 0	(58) DECK: N
(107) TYPE OF DECK: CONCRETE CAST-IN-PLACE	(59) SUPERSTRUCTURE: N
(108) TYPE OF WEARING SURFACE AND DECK PROTECTION:	(60) SUBSTRUCTURE: N
A) TYPE OF SURFACE: MONOLITHIC CONCRETE	(61) STREAM CHANNEL AND CHANNEL PROTECTION: 7
B) TYPE MEMBRANE: NONE	(62) CULVERT CONDITION (IF APPLICABLE): 7
C) TYPE PROTECTION: EPOXY COATED REINFORCING	DESIGN LOAD AND WEIGHT POSTING
AGE AND SERVICE	(31) DESIGN LOADING: HS-20-44
(27) YEAR THE BRIDGE WAS BUILT: 1991	WEIGHT POSTING (2 AXLE VEHICLES): ALL LEGAL LOADS
(106) YEAR THE BRIDGE WAS BOILT.	WEIGHT POSTING (3 OR MORE AXLES): ALL LEGAL LOADS
(42a) SERVICE ON BRIDGE: HIGHWAY	(70) BRIDGE POSTING CODE: 5
(42b) UNDER BRIDGE: WATERWAY	(41) WT POSTING STATUS: OPEN
(28a) NUMBER OF LANES CARRIED BY BRIDGE: 2	APPRAISAL
(28b) NUMBER OF LANES UNDER THE BRIDGE: 0	(67) STRUCTURAL EVALUATION: 7
	(68) DECK GEOMETRY: 4
	(69) UNDERCLEARANCE RATING: N
(48) MAXIMUM SPAN LENGTH: 15.1 FT	(71) WATERWAY ADEQUACY: 7
(49) TOTAL BRIDGE LENGTH: 33.1 FT	(72) APPROACH ROADWAY ALIGNMENT: 8
(50a) LEFT SIDEWALK WIDTH: 0.0 FT	(36) TRAFFIC SAFETY FEATURES: 0000
(50b) RIGHT SIDEWALK WIDTH: 0.0 FT	(113) SCOUR CONDITION RATING: 8
(51) BRIDGE CURB TO CURB WIDTH: 25.6 FT (52) BRIDGE OUT TO OUT WIDTH: 30.2 FT	RECOMMENDED IMPROVEMENTS
(32) APPROACH ROADWAY (W/ SHLDS) WIDTH: 27.9 FT	(75) TYPE OF WORK: NOT APPLICABLE
(33) BRIDGE MEDIAN: NO MEDIAN	(76) LENGTH OF BRIDGE IMPROVEMENT: N/A
(34) BRIDGE SKEW: 15 DEGREES	(94) BRIDGE IMPROVEMENT COST:
(35) BRIDGE FLARE: NO FLARE	(95) ROADWAY IMPROVEMENT COST:
(520) MIN VERTICAL CLEARANCE OVER RD: NO RESTRICTION	(96) TOTAL PROJECT COST:
(47) MIN HORIZONTAL CLEARANCE ON ROADWAY: 25.6 FT	(97) YEAR OF IMPROVEMENT COST ESTIMATE:
(54a) VERT UNDERCLR: NOT A HIGHWAY OR RAILROAD	INSPECTION DATES
(54b) MIN VERTICAL UNDERCLEARANCE: NOT APPLICABLE	(90) DATE OF LAST REGULAR INSPECTION: 1/16/2020
(55a) HORZ UNDERCLR: NOT A HIGHWAY OR RAILROAD	(91) REGULAR INSPECTION FREQUENCY (MONTHS): 24
(55b) MIN HORZ UNDERCLR ON RIGHT: NOT APPLICABLE	(93b) DATE OF LAST UNDERWATER INSP (MO/YR): N/A
(56) MIN HORZ UNDERCLR ON LEFT: NOT APPLICABLE	(92b) UNDERWATER INSP FREQUENCY (MONTHS):
	(93c) DATE OF SPECIAL INSPECTION (MO/YR): N/A
(38) NAV CONTROL: NO NAVIGATION CONTROL	(92c) SPECIAL INSP_FREQUENCY (MONTHS):
(39) NAVIGATION VERTICAL CLEARANCE: N/A	
(116) LIFT BRIDGE VERT CLEARANCE: N/A	PRODUCED PURSUANT TO
(40) NAVIGATION HORZ CLEARANCE: N/A	PUBLIC RECORDS REQUEST
	This document is covered by 23 USC §409

PUBLICATION DATE 19-Mar-20

EST SC §409 and its production pursuant to a public document records request does not waive the provisions of §409

NATIONAL BRIDGE INVENTORY **TENNESSEE INVENTORY AND APPRAISAL REPORT** BRIDGE ID NUMBER: 490A0010005 BRIDGE OWNER: LAUDERDALE COUNTY FIPS CODE: 00000 SPECIAL CASE: 0

ROAD NAME: COOPER CREEK RD. CROSSING: COOPER SPRINGS CREEK LOCATION: S. W. OF HENNING

- IDENTIFICATION -

N35.67000DEGREES(17a,b) LONGITUDE:W89.63311DEGREES(98a) BORDER BRIDGE STATE CODE:N/A(98b) PERCENT SHARE:N/A(99) BORDER BRIDGE NUMBER:NOT APPLICABLEBRIDGE TYPE AND MATERIAL(43a) MAIN SPAN MATERIAL:PRESTRESSED CONCRETE(44a) APPR SPAN MATERIAL:NOT APPLICABLE
(45) NUMBER OF MAIN SPANS:1(46) NUMBER OF APPROACH SPANS:0(107) TYPE OF DECK:CONCRETE PRECAST PANELS(108) TYPE OF WEARING SURFACE AND DECK PROTECTION:A) TYPE OF SURFACE:MONOLITHIC CONCRETEB) TYPE MEMBRANE:NONEC) TYPE PROTECTION:EPOXY COATED REINFORCING
(27) YEAR THE BRIDGE WAS BUILT: 2002
(106) YEAR THE BRIDGE WAS REHABILITATED:N/A(42a) SERVICE ON BRIDGE:HIGHWAY
(42b) UNDER BRIDGE: WATERWAY
(28a) NUMBER OF LANES CARRIED BY BRIDGE: 2
(28b) NUMBER OF LANES UNDER THE BRIDGE: 0
GEOMETRIC DATA
(48) MAXIMUM SPAN LENGTH: 75.1 FT
(48) MAXIMUM SPAN LENGTH: 75.1 FT (49) TOTAL BRIDGE LENGTH: 75.1 FT
(49) TOTAL BRIDGE LENGTH: 75.1 FT
(49) TOTAL BRIDGE LENGTH: 75.1 FT (50a) LEFT SIDEWALK WIDTH: 0.0 FT
(49) TOTAL BRIDGE LENGTH: 75.1 FT (50a) LEFT SIDEWALK WIDTH: 0.0 FT (50b) RIGHT SIDEWALK WIDTH: 0.0 FT
(49) TOTAL BRIDGE LENGTH: 75.1 FT (50a) LEFT SIDEWALK WIDTH: 0.0 FT (50b) RIGHT SIDEWALK WIDTH: 0.0 FT (51) BRIDGE CURB TO CURB WIDTH: 25.9 FT
(49) TOTAL BRIDGE LENGTH: 75.1 FT (50a) LEFT SIDEWALK WIDTH: 0.0 FT (50b) RIGHT SIDEWALK WIDTH: 0.0 FT (51) BRIDGE CURB TO CURB WIDTH: 25.9 FT (52) BRIDGE OUT TO OUT WIDTH: 28.2 FT (32) APPROACH ROADWAY (W/ SHLDS) WIDTH: 24.0 FT (33) BRIDGE MEDIAN: NO MEDIAN
(49) TOTAL BRIDGE LENGTH: 75.1 FT (50a) LEFT SIDEWALK WIDTH: 0.0 FT (50b) RIGHT SIDEWALK WIDTH: 0.0 FT (51) BRIDGE CURB TO CURB WIDTH: 25.9 FT (52) BRIDGE OUT TO OUT WIDTH: 28.2 FT (32) APPROACH ROADWAY (W/ SHLDS) WIDTH: 24.0 FT (33) BRIDGE MEDIAN: NO MEDIAN (34) BRIDGE SKEW: 0 DEGREES
(49) TOTAL BRIDGE LENGTH:75.1 FT(50a) LEFT SIDEWALK WIDTH:0.0 FT(50b) RIGHT SIDEWALK WIDTH:0.0 FT(51) BRIDGE CURB TO CURB WIDTH:25.9 FT(52) BRIDGE OUT TO OUT WIDTH:28.2 FT(32) APPROACH ROADWAY (W/ SHLDS) WIDTH:24.0 FT(33) BRIDGE MEDIAN:NO MEDIAN(34) BRIDGE SKEW:0 DEGREES(35) BRIDGE FLARE:NO FLARE
(49) TOTAL BRIDGE LENGTH:75.1 FT(50a) LEFT SIDEWALK WIDTH:0.0 FT(50b) RIGHT SIDEWALK WIDTH:0.0 FT(51) BRIDGE CURB TO CURB WIDTH:25.9 FT(52) BRIDGE OUT TO OUT WIDTH:28.2 FT(32) APPROACH ROADWAY (W/ SHLDS) WIDTH:24.0 FT(33) BRIDGE MEDIAN:0 DEGREES(34) BRIDGE SKEW:0 DEGREES(35) BRIDGE FLARE:NO FLARE(520) MIN VERTICAL CLEARANCE OVER RD:NO RESTRICTION
(49) TOTAL BRIDGE LENGTH:75.1 FT(50a) LEFT SIDEWALK WIDTH:0.0 FT(50b) RIGHT SIDEWALK WIDTH:0.0 FT(51) BRIDGE CURB TO CURB WIDTH:25.9 FT(52) BRIDGE OUT TO OUT WIDTH:28.2 FT(32) APPROACH ROADWAY (W/ SHLDS) WIDTH:24.0 FT(33) BRIDGE MEDIAN:NO MEDIAN(34) BRIDGE SKEW:0 DEGREES(35) BRIDGE FLARE:NO FLARE(520) MIN VERTICAL CLEARANCE OVER RD:NO RESTRICTION(47) MIN HORIZONTAL CLEARANCE ON ROADWAY:25.9 FT
(49) TOTAL BRIDGE LENGTH:75.1 FT(50a) LEFT SIDEWALK WIDTH:0.0 FT(50b) RIGHT SIDEWALK WIDTH:0.0 FT(51) BRIDGE CURB TO CURB WIDTH:25.9 FT(52) BRIDGE OUT TO OUT WIDTH:28.2 FT(32) APPROACH ROADWAY (W/ SHLDS) WIDTH:24.0 FT(33) BRIDGE MEDIAN:0 DEGREES(35) BRIDGE FLARE:NO FLARE(520) MIN VERTICAL CLEARANCE OVER RD:NO RESTRICTION(47) MIN HORIZONTAL CLEARANCE ON ROADWAY:25.9 FT(54a) VERT UNDERCLR:NOT A HIGHWAY OR RAILROAD
(49) TOTAL BRIDGE LENGTH:75.1 FT(50a) LEFT SIDEWALK WIDTH:0.0 FT(50b) RIGHT SIDEWALK WIDTH:0.0 FT(51) BRIDGE CURB TO CURB WIDTH:25.9 FT(52) BRIDGE OUT TO OUT WIDTH:28.2 FT(32) APPROACH ROADWAY (W/ SHLDS) WIDTH:24.0 FT(33) BRIDGE MEDIAN:0 DEGREES(35) BRIDGE FLARE:NO FLARE(520) MIN VERTICAL CLEARANCE OVER RD:NO RESTRICTION(47) MIN HORIZONTAL CLEARANCE ON ROADWAY:25.9 FT(54a) VERT UNDERCLR:NOT A HIGHWAY OR RAILROAD(54b) MIN VERTICAL UNDERCLEARANCE:NOT APPLICABLE
(49) TOTAL BRIDGE LENGTH:75.1 FT(50a) LEFT SIDEWALK WIDTH:0.0 FT(50b) RIGHT SIDEWALK WIDTH:0.0 FT(51) BRIDGE CURB TO CURB WIDTH:25.9 FT(52) BRIDGE OUT TO OUT WIDTH:28.2 FT(32) APPROACH ROADWAY (W/ SHLDS) WIDTH:24.0 FT(33) BRIDGE MEDIAN:NO MEDIAN(34) BRIDGE SKEW:0 DEGREES(35) BRIDGE FLARE:NO FLARE(520) MIN VERTICAL CLEARANCE OVER RD:NO RESTRICTION(47) MIN HORIZONTAL CLEARANCE ON ROADWAY:25.9 FT(54a) VERT UNDERCLR:NOT A HIGHWAY OR RAILROAD(54b) MIN VERTICAL UNDERCLEARANCE:NOT APPLICABLE(55a) HORZ UNDERCLR:NOT A HIGHWAY OR RAILROAD
(49) TOTAL BRIDGE LENGTH:75.1 FT(50a) LEFT SIDEWALK WIDTH:0.0 FT(50b) RIGHT SIDEWALK WIDTH:0.0 FT(51) BRIDGE CURB TO CURB WIDTH:25.9 FT(52) BRIDGE OUT TO OUT WIDTH:28.2 FT(32) APPROACH ROADWAY (W/ SHLDS) WIDTH:24.0 FT(33) BRIDGE MEDIAN:0 DEGREES(34) BRIDGE SKEW:0 DEGREES(35) BRIDGE FLARE:NO FLARE(520) MIN VERTICAL CLEARANCE OVER RD:NO RESTRICTION(47) MIN HORIZONTAL CLEARANCE ON ROADWAY:25.9 FT(54a) VERT UNDERCLR:NOT A HIGHWAY OR RAILROAD(54b) MIN VERTICAL UNDERCLEARANCE:NOT APPLICABLE(55b) MIN HORZ UNDERCLR ON RIGHT:NOT APPLICABLE
(49) TOTAL BRIDGE LENGTH:75.1 FT(50a) LEFT SIDEWALK WIDTH:0.0 FT(50b) RIGHT SIDEWALK WIDTH:0.0 FT(51) BRIDGE CURB TO CURB WIDTH:25.9 FT(52) BRIDGE OUT TO OUT WIDTH:28.2 FT(32) APPROACH ROADWAY (W/ SHLDS) WIDTH:24.0 FT(33) BRIDGE MEDIAN:0 DEGREES(34) BRIDGE SKEW:0 DEGREES(35) BRIDGE FLARE:NO FLARE(520) MIN VERTICAL CLEARANCE OVER RD:NO RESTRICTION(47) MIN HORIZONTAL CLEARANCE ON ROADWAY:25.9 FT(54a) VERT UNDERCLR:NOT A HIGHWAY OR RAILROAD(54b) MIN VERTICAL UNDERCLEARANCE:NOT APPLICABLE(55a) HORZ UNDERCLR ON RIGHT:NOT APPLICABLE(56) MIN HORZ UNDERCLR ON LEFT:NOT APPLICABLE
(49) TOTAL BRIDGE LENGTH:75.1 FT(50a) LEFT SIDEWALK WIDTH:0.0 FT(50b) RIGHT SIDEWALK WIDTH:0.0 FT(51) BRIDGE CURB TO CURB WIDTH:25.9 FT(52) BRIDGE OUT TO OUT WIDTH:28.2 FT(32) APPROACH ROADWAY (W/ SHLDS) WIDTH:24.0 FT(33) BRIDGE MEDIAN:0 DEGREES(34) BRIDGE SKEW:0 DEGREES(35) BRIDGE FLARE:NO FLARE(520) MIN VERTICAL CLEARANCE OVER RD:NO RESTRICTION(47) MIN HORIZONTAL CLEARANCE ON ROADWAY:25.9 FT(54a) VERT UNDERCLR:NOT A HIGHWAY OR RAILROAD(54b) MIN VERTICAL UNDERCLEARANCE:NOT APPLICABLE(55a) HORZ UNDERCLR ON RIGHT:NOT APPLICABLE(56) MIN HORZ UNDERCLR ON LEFT:NOT APPLICABLE
(49) TOTAL BRIDGE LENGTH:75.1 FT(50a) LEFT SIDEWALK WIDTH:0.0 FT(50b) RIGHT SIDEWALK WIDTH:0.0 FT(51) BRIDGE CURB TO CURB WIDTH:25.9 FT(52) BRIDGE OUT TO OUT WIDTH:28.2 FT(32) APPROACH ROADWAY (W/ SHLDS) WIDTH:24.0 FT(33) BRIDGE MEDIAN:0 DEGREES(34) BRIDGE SKEW:0 DEGREES(35) BRIDGE FLARE:NO FLARE(520) MIN VERTICAL CLEARANCE OVER RD:NO RESTRICTION(47) MIN HORIZONTAL CLEARANCE ON ROADWAY:25.9 FT(54a) VERT UNDERCLR:NOT A HIGHWAY OR RAILROAD(54b) MIN VERTICAL UNDERCLEARANCE:NOT APPLICABLE(55a) HORZ UNDERCLR ON RIGHT:NOT APPLICABLE(56) MIN HORZ UNDERCLR ON LEFT:NOT APPLICABLE
(49) TOTAL BRIDGE LENGTH:75.1 FT(50a) LEFT SIDEWALK WIDTH:0.0 FT(50b) RIGHT SIDEWALK WIDTH:0.0 FT(51) BRIDGE CURB TO CURB WIDTH:25.9 FT(52) BRIDGE OUT TO OUT WIDTH:28.2 FT(32) APPROACH ROADWAY (W/ SHLDS) WIDTH:24.0 FT(33) BRIDGE MEDIAN:NO MEDIAN(34) BRIDGE SKEW:0 DEGREES(35) BRIDGE FLARE:NO FLARE(520) MIN VERTICAL CLEARANCE OVER RD:NO RESTRICTION(47) MIN HORIZONTAL CLEARANCE ON ROADWAY:25.9 FT(54a) VERT UNDERCLR:NOT A HIGHWAY OR RAILROAD(54b) MIN VERTICAL UNDERCLEARANCE:NOT APPLICABLE(55a) HORZ UNDERCLR ON RIGHT:NOT APPLICABLE(56) MIN HORZ UNDERCLR ON LEFT:NOT APPLICABLE(57a) NAVIGATION DATAMAVIGATION CONTROL
(49) TOTAL BRIDGE LENGTH:75.1 FT(50a) LEFT SIDEWALK WIDTH:0.0 FT(50b) RIGHT SIDEWALK WIDTH:0.0 FT(51) BRIDGE CURB TO CURB WIDTH:25.9 FT(52) BRIDGE OUT TO OUT WIDTH:28.2 FT(32) APPROACH ROADWAY (W/ SHLDS) WIDTH:24.0 FT(33) BRIDGE MEDIAN:NO MEDIAN(34) BRIDGE SKEW:0 DEGREES(35) BRIDGE FLARE:NO FLARE(520) MIN VERTICAL CLEARANCE OVER RD:NO RESTRICTION(47) MIN HORIZONTAL CLEARANCE ON ROADWAY:25.9 FT(54a) VERT UNDERCLR:NOT A HIGHWAY OR RAILROAD(54b) MIN VERTICAL UNDERCLEARANCE:NOT APPLICABLE(55a) HORZ UNDERCLR ON RIGHT:NOT APPLICABLE(56) MIN HORZ UNDERCLR ON LEFT:NOT APPLICABLE(38) NAV CONTROL:NO NAVIGATION CONTROL(39) NAVIGATION VERTICAL CLEARANCE:NO XA

TDOT Τ'N DEPARTMENT OF TRANSPORTATION

COUNTY: LAUDERDALE

ROUTE: 0A001

COUNTY SEQUENCE: 1

LOG MILE: 2.73

SUFFICIENCY RATING: 93.5

CLASSIFICATION -

(26)FUNCTIONAL CLASS:LOCAL RU(101)PARALLEL BRIDGE:NO PARALL(102)TRAFFIC DIR:2-WA(103)TEMPORARY BRIDGE:NOT AF(110)NATIONAL TRUCK ROUTE:NOT ON TRUCK(37)HISTORICAL CLASS:BRIDGE IS NOT ELIGIBLE I NATIONAL REGISTER	Y TRAFFIC PPLICABLE NETWORK
	_
	7
(59) SUPERSTRUCTURE:	8
(60) SUBSTRUCTURE:	7
(61) STREAM CHANNEL AND CHANNEL PROTECTION: (62) CULVERT CONDITION (IF APPLICABLE):	6 N
DESIGN LOAD AND WEIGHT POSTING	
	-
(31) DESIGN LOADING:	HS-20-44
	GAL LOADS
(70) BRIDGE POSTING CODE:	5 SAL LUADS
(41) WT POSTING STATUS: OPEN	5
	-
(67) STRUCTURAL EVALUATION: (68) DECK GEOMETRY:	7 5
(69) UNDERCLEARANCE RATING:	5 N
(71) WATERWAY ADEQUACY:	7
(72) APPROACH ROADWAY ALIGNMENT:	, 8
(36) TRAFFIC SAFETY FEATURES:	1111
(113) SCOUR CONDITION RATING:	8
(75) TYPE OF WORK: NOT APPLICABLE	
(76) LENGTH OF BRIDGE IMPROVEMENT:	N/A
(94) BRIDGE IMPROVEMENT COST:	N/A
(95) ROADWAY IMPROVEMENT COST:	
(96) TOTAL PROJECT COST:	
(97) YEAR OF IMPROVEMENT COST ESTIMATE:	
INSPECTION DATES	
(90) DATE OF LAST REGULAR INSPECTION:	1/16/2020
(91) REGULAR INSPECTION FREQUENCY (MONTHS):	24
(93b) DATE OF LAST UNDERWATER INSP (MO/YR):	N/A
(92b) UNDERWATER INSP FREQUENCY (MONTHS):	N
(93c) DATE OF SPECIAL INSPECTION (MO/YR):	N/A
(92c) SPECIAL INSP FREQUENCY (MONTHS):	Ν

PRODUCED PURSUANT TO PUBLIC RECORDS REQUEST This document is covered by 23 USC §409 and its production pursuant to a public document records request does not waive the provisions of §409

19-Mar-20

BRIDGE ID NUMBER: 490A0050003			
BRIDGE OWNER: LAUDERDALE COUNTY			
FIPS CODE: 00000			
ROAD NAME: CHISHOLM MC			
CROSSING: BRANCH OF CA		REEK	
LOCATION: E. OF FORT PIL	LOW		
	ION		
(16a,b) LATITUDE:	Ν	35.67339	DEGREES
(17a,b) LONGITUDE:	W	89.68558	DEGREES
(98a) BORDER BRIDGE STATE CODE:			N/A
(98b) PERCENT SHARE:			N/A
	A ^ TF	-	PPLICABLE
(43a) MAIN SPAN MATERIAL: CONCRE			15
(44a) APPR SPAN MATERIAL: NOT APP	LICA	BLE	
(45) NUMBER OF MAIN SPANS:			2
(46) NUMBER OF APPROACH SPANS:			0
(107) TYPE OF DECK:	ONCI	RETE CAS	F-IN-PLACE
(108) TYPE OF WEARING SURFACE AN	D DE(CTION:
A) TYPE OF SURFACE:	MO	NOLITHIC	CONCRETE
B) TYPE MEMBRANE:			NONE
C) TYPE PROTECTION: EPO	XY CO	DATED REI	NFORCING
AGE AND SER	VICE		
(27) YEAR THE BRIDGE WAS BUILT:		-	2000
(106) YEAR THE BRIDGE WAS REHABIL	ITATE	=D:	N/A
(42a) SERVICE ON BRIDGE:			HIGHWAY
(42b) UNDER BRIDGE:		v	VATERWAY
(28a) NUMBER OF LANES CARRIED BY	BRID		2
(28b) NUMBER OF LANES UNDER THE I			0
GEOMETRIC I			
(48) MAXIMUM SPAN LENGTH:			18.0 FT
(49) TOTAL BRIDGE LENGTH:			38.1 FT
(50a) LEFT SIDEWALK WIDTH:			0.0 FT
(50b) RIGHT SIDEWALK WIDTH:			0.0 FT
(51) BRIDGE CURB TO CURB WIDTH:			24 FT
(52) BRIDGE OUT TO OUT WIDTH:			29.5 FT
(32) APPROACH ROADWAY (W/ SHLDS)) WID	TH:	25.9 FT
(33) BRIDGE MEDIAN:		1	NO MEDIAN
(34) BRIDGE SKEW:		0	DEGREES
(35) BRIDGE FLARE:			NO FLARE
(520) MIN VERTICAL CLEARANCE OVER	R RD:	NO RE	STRICTION
(47) MIN HORIZONTAL CLEARANCE ON	ROA	DWAY:	24.0 FT
		HWAY OR	RAILROAD
(54b) MIN VERTICAL UNDERCLEARANC	E:		PPLICABLE
			RAILROAD
(55a) HORZ UNDERCLR: NOT			
(55b) MIN HORZ UNDERCLR ON RIGHT:		NOT A	PPLICABLE
(55b) MIN HORZ UNDERCLR ON RIGHT:(56) MIN HORZ UNDERCLR ON LEFT:		NOT AI NOT AI	PPLICABLE
(55b) MIN HORZ UNDERCLR ON RIGHT: (56) MIN HORZ UNDERCLR ON LEFT: NAVIGATION I		NOT AI NOT AI	PPLICABLE
(55b) MIN HORZ UNDERCLR ON RIGHT: (56) MIN HORZ UNDERCLR ON LEFT: NAVIGATION I (38) NAV CONTROL:		NOT AI NOT AI	PPLICABLE
 (55b) MIN HORZ UNDERCLR ON RIGHT: (56) MIN HORZ UNDERCLR ON LEFT: NAVIGATION II (38) NAV CONTROL: (39) NAVIGATION VERTICAL CLEARANCE 		NOT AI NOT AI	PPLICABLE I CONTROL N/A
 (55b) MIN HORZ UNDERCLR ON RIGHT: (56) MIN HORZ UNDERCLR ON LEFT: NAVIGATION II (38) NAV CONTROL: (39) NAVIGATION VERTICAL CLEARANC (116) LIFT BRIDGE VERT CLEARANCE: 	DATA NO NA	NOT AI NOT AI	PPLICABLE I CONTROL N/A N/A
 (55b) MIN HORZ UNDERCLR ON RIGHT: (56) MIN HORZ UNDERCLR ON LEFT: NAVIGATION II (38) NAV CONTROL: (39) NAVIGATION VERTICAL CLEARANCE 	DATA NO NA	NOT AI NOT AI	PPLICABLE I CONTROL N/A

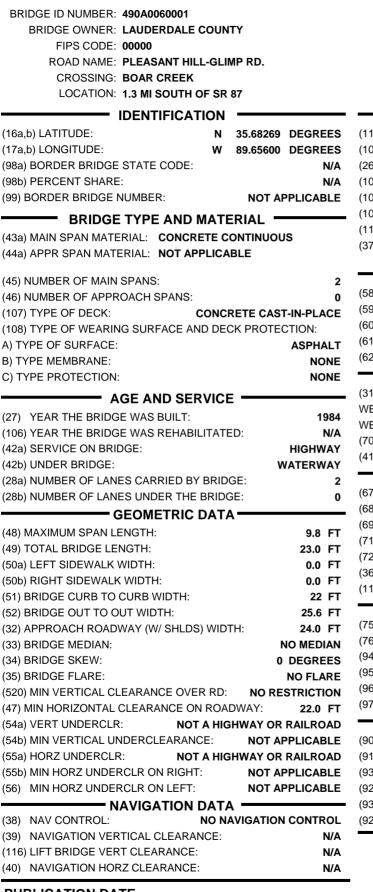
19-Mar-20



- CLASSIFICATION -

(112) MEETS NBIS BRIDGE LENGTH: (104) NATIONAL HIGHWAY SYSTEM: NOT A NHS (26) FUNCTIONAL CLASS: LOCAL RURA (101) PARALLEL BRIDGE: NO PARALLEL (102) TRAFFIC DIR: 2-WAY T (103) TEMPORARY BRIDGE: NOT A PPL (110) NATIONAL TRUCK ROUTE: NOT ON TRUCK NE (37) HISTORICAL CLASS: BRIDGE IS NOT ELIGIBLE FOR NATIONAL REGISTER CONDITION RATINGS	L ROAD BRIDGE IRAFFIC LICABLE
	N
(58) DECK: (59) SUPERSTRUCTURE:	N N
(60) SUBSTRUCTURE:	N
(61) STREAM CHANNEL AND CHANNEL PROTECTION:	6
(62) CULVERT CONDITION (IF APPLICABLE):	7
DESIGN LOAD AND WEIGHT POSTING -	
(31) DESIGN LOADING: OTHER OR UN	KNOWN
WEIGHT POSTING (2 AXLE VEHICLES): ALL LEGAL	
WEIGHT POSTING (3 OR MORE AXLES): ALL LEGAL	LOADS
(70) BRIDGE POSTING CODE:	5
(41) WT POSTING STATUS: OPEN	
APPRAISAL	
(67) STRUCTURAL EVALUATION:	7
(68) DECK GEOMETRY:	6
(69) UNDERCLEARANCE RATING:	Ν
(71) WATERWAY ADEQUACY:	6
(72) APPROACH ROADWAY ALIGNMENT:	8
(36) TRAFFIC SAFETY FEATURES:	1011
(113) SCOUR CONDITION RATING:	8
RECOMMENDED IMPROVEMENTS	
(75) TYPE OF WORK: NOT APPLICABLE	
(76) LENGTH OF BRIDGE IMPROVEMENT:	N/A
(94) BRIDGE IMPROVEMENT COST:	
(95) ROADWAY IMPROVEMENT COST:	
(96) TOTAL PROJECT COST:(97) YEAR OF IMPROVEMENT COST ESTIMATE:	
	4 5 10000
(90) DATE OF LAST REGULAR INSPECTION: 1 (91) REGULAR INSPECTION FREQUENCY (MONTHS):	/15/2020
(93b) DATE OF LAST UNDERWATER INSP (MO/YR):	24
	N/A
	N/A N
(92b) UNDERWATER INSP FREQUENCY (MONTHS): (93c) DATE OF SPECIAL INSPECTION (MO/YR):	N/A N N/A

PRODUCED PURSUANT TO PUBLIC RECORDS REQUEST This document is covered by 23 USC §409 and its production pursuant to a public document records request does not waive the provisions of §409



(92c) SPECIAL INSP FREQUENCY (MONTHS): **PRODUCED PURSUANT TO**



COUNTY: LAUDERDALE ROUTE: 0A006

SPECIAL CASE: 0

COUNTY SEQUENCE: 1

LOG MILE: 1.35 SUFFICIENCY RATING: 96.0

CLASSIFICATION .

26)FUNCTIONAL CLASS:LOC101)PARALLEL BRIDGE:NO PA102)TRAFFIC DIR:103)103)TEMPORARY BRIDGE:N	YES DT A NHS ROUTE AL RURAL ROAD RALLEL BRIDGE 2-WAY TRAFFIC IOT APPLICABLE RUCK NETWORK
37) HISTORICAL CLASS: HISTORICAL SIGNIFI NOT BEEN DETERMI	
CONDITION RATINGS	
58) DECK:	N
59) SUPERSTRUCTURE:	N
60) SUBSTRUCTURE:	N
61) STREAM CHANNEL AND CHANNEL PROTECT	
62) CULVERT CONDITION (IF APPLICABLE):	7
DESIGN LOAD AND WEIGHT POS	
31) DESIGN LOADING:	HS-20-44
	L LEGAL LOADS
	L LEGAL LOADS
(70) BRIDGE POSTING CODE: (41) WT POSTING STATUS: OPEN	5
	-
67) STRUCTURAL EVALUATION: 68) DECK GEOMETRY:	7
69) UNDERCLEARANCE RATING:	5 N
71) WATERWAY ADEQUACY:	6
72) APPROACH ROADWAY ALIGNMENT:	8
36) TRAFFIC SAFETY FEATURES:	0000
113) SCOUR CONDITION RATING:	8
75) TYPE OF WORK: NOT APPLICABLE	
76) LENGTH OF BRIDGE IMPROVEMENT:	N/A
94) BRIDGE IMPROVEMENT COST:	
95) ROADWAY IMPROVEMENT COST:	
96) TOTAL PROJECT COST:	
97) YEAR OF IMPROVEMENT COST ESTIMATE:	
INSPECTION DATES	
90) DATE OF LAST REGULAR INSPECTION:	1/15/2020
91) REGULAR INSPECTION FREQUENCY (MONTH	IS): 24
93b) DATE OF LAST UNDERWATER INSP (MO/YR)	. N/A
92b) UNDERWATER INSP FREQUENCY (MONTHS): N
93c) DATE OF SPECIAL INSPECTION (MO/YR):	N/A
92c) SPECIAL INSP FREQUENCY (MONTHS):	Ν

PUBLIC RECORDS REQUEST This document is covered by 23 USC §409 and its production pursuant to a public document records request does not waive the provisions of §409

PUBLICATION DATE 19-Mar-20

NATIONAL BRIDGE INVENTOR TENNESSEE INVENTORY AND APPRAIS	TN
BRIDGE ID NUMBER: 490A0140001	COUNTY: LAUDERDALE
BRIDGE OWNER: LAUDERDALE COUNTY	ROUTE: 0A014
FIPS CODE: 00000	SPECIAL CASE: 0
ROAD NAME: SAM TAYLOR RD.	COUNTY SEQUENCE: 1
CROSSING: COLD CREEK	LOG MILE: 4.42
LOCATION: W. OF FORT PILLOW	SUFFICIENCY RATING: 78.8
IDENTIFICATION	CLASSIFICATION
(16a,b) LATITUDE: N 35.69308 DEGREES	(112) MEETS NBIS BRIDGE LENGTH: YES
(17a,b) LONGITUDE: W 89.80417 DEGREES	(104) NATIONAL HIGHWAY SYSTEM: NOT A NHS ROUTE
(98a) BORDER BRIDGE STATE CODE: N/A	(26) FUNCTIONAL CLASS: LOCAL RURAL ROAD
(98b) PERCENT SHARE: N/A	(101) PARALLEL BRIDGE: NO PARALLEL BRIDGE
(99) BORDER BRIDGE NUMBER: NOT APPLICABLE	(102) TRAFFIC DIR: 2-WAY TRAFFIC
BRIDGE TYPE AND MATERIAL	(103) TEMPORARY BRIDGE: NOT APPLICABLE
-	(110) NATIONAL TRUCK ROUTE: NOT ON TRUCK NETWORK
(43a) MAIN SPAN MATERIAL: PRESTRESSED CONCRETE CONTINUOUS (44a) APPR SPAN MATERIAL: NOT APPLICABLE	(37) HISTORICAL CLASS: BRIDGE IS NOT ELIGIBLE FOR THE NATIONAL REGISTER
(45) NUMBER OF MAIN SPANS: 4	CONDITION RATINGS
(46) NUMBER OF APPROACH SPANS: 0	(58) DECK: 4
(107) TYPE OF DECK: CONCRETE CAST-IN-PLACE	(59) SUPERSTRUCTURE: 7
(108) TYPE OF WEARING SURFACE AND DECK PROTECTION:	(60) SUBSTRUCTURE: 5
A) TYPE OF SURFACE: MONOLITHIC CONCRETE	(61) STREAM CHANNEL AND CHANNEL PROTECTION: 6
B) TYPE MEMBRANE: NONE	(62) CULVERT CONDITION (IF APPLICABLE): N
C) TYPE PROTECTION: EPOXY COATED REINFORCING	DESIGN LOAD AND WEIGHT POSTING
AGE AND SERVICE	(31) DESIGN LOADING: HS-20-44
	WEIGHT POSTING (2 AXLE VEHICLES): ALL LEGAL LOADS
(27) YEAR THE BRIDGE WAS BUILT: 1998	WEIGHT POSTING (3 OR MORE AXLES): ALL LEGAL LOADS
(106) YEAR THE BRIDGE WAS REHABILITATED: N/A	(70) BRIDGE POSTING CODE: 5
(42a) SERVICE ON BRIDGE: HIGHWAY	(41) WT POSTING STATUS: OPEN
(42b) UNDER BRIDGE: WATERWAY	APPRAISAL
(28a) NUMBER OF LANES CARRIED BY BRIDGE:2(28b) NUMBER OF LANES UNDER THE BRIDGE:0	(67) STRUCTURAL EVALUATION: 5
GEOMETRIC DATA	(68) DECK GEOMETRY: 5
	(69) UNDERCLEARANCE RATING: N
(48) MAXIMUM SPAN LENGTH: 81.4 FT	(71) WATERWAY ADEQUACY: 6
(49) TOTAL BRIDGE LENGTH: 345.8 FT	(72) APPROACH ROADWAY ALIGNMENT: 6
(50a) LEFT SIDEWALK WIDTH: 0.0 FT (50b) RIGHT SIDEWALK WIDTH: 0.0 FT	(36) TRAFFIC SAFETY FEATURES: 0000
	(113) SCOUR CONDITION RATING: 5
	RECOMMENDED IMPROVEMENTS
	(75) TYPE OF WORK: BRIDGE REHABILITATION
(32) APPROACH ROADWAY (W/ SHLDS) WIDTH:24.0 FT(33) BRIDGE MEDIAN:NO MEDIAN	(76) LENGTH OF BRIDGE IMPROVEMENT: 345.8 FT
(34) BRIDGE SKEW: 43 DEGREES	(94) BRIDGE IMPROVEMENT COST: \$1,376,000.00
(35) BRIDGE FLARE: NO FLARE	(95) ROADWAY IMPROVEMENT COST: \$138,000.00
(520) MIN VERTICAL CLEARANCE OVER RD: NO RESTRICTION	(96) TOTAL PROJECT COST: \$2,065,000.00
(47) MIN HORIZONTAL CLEARANCE ON ROADWAY: 23.6 FT	(97) YEAR OF IMPROVEMENT COST ESTIMATE: 2020
(54a) VERT UNDERCLR: NOT A HIGHWAY OR RAILROAD	INSPECTION DATES
(54b) MIN VERTICAL UNDERCLEARANCE: NOT APPLICABLE	(90) DATE OF LAST REGULAR INSPECTION: 2/11/2020
(55a) HORZ UNDERCLR: NOT A HIGHWAY OR RAILROAD	(91) REGULAR INSPECTION FREQUENCY (MONTHS): 24
(55b) MIN HORZ UNDERCLR ON RIGHT: NOT APPLICABLE	(93b) DATE OF LAST UNDERWATER INSP (MO/YR): 09/2015
(56) MIN HORZ UNDERCLR ON LEFT: NOT APPLICABLE	(92b) UNDERWATER INSP FREQUENCY (MONTHS): Y60
	(93c) DATE OF SPECIAL INSPECTION (MO/YR): N/A
(38) NAV CONTROL: NO NAVIGATION CONTROL	(92c) SPECIAL INSP FREQUENCY (MONTHS):
(39) NAVIGATION VERTICAL CLEARANCE: N/A	
(116) LIFT BRIDGE VERT CLEARANCE: N/A	PRODUCED PURSUANT TO PUPLIC RECORDS REQUEST
(40) NAVIGATION HORZ CLEARANCE: N/A	PUBLIC RECORDS REQUEST This document is covered by 23 USC §409
	and its production pursuant to a public
PUBLICATION DATE	document records request does not

NATIONAL BRIDGE INVENTOR TENNESSEE INVENTORY AND APPRAIS	
BRIDGE ID NUMBER: 490A0150001	COUNTY: LAUDERDALE
BRIDGE OWNER: LAUDERDALE COUNTY	ROUTE: 0A015
FIPS CODE: 00000	SPECIAL CASE: 0
ROAD NAME: CRUTCHER LAKE RD.	COUNTY SEQUENCE: 1
CROSSING: COLD CREEK	LOG MILE: 1.68
LOCATION: E. OF YANKEE BAR	SUFFICIENCY RATING: 87.0
IDENTIFICATION	CLASSIFICATION
(16a,b) LATITUDE: N 35.64753 DEGREES	(112) MEETS NBIS BRIDGE LENGTH: YES
(17a,b) LONGITUDE: W 89.83417 DEGREES	(104) NATIONAL HIGHWAY SYSTEM: NOT A NHS ROUTE
(98a) BORDER BRIDGE STATE CODE: N/A	(26) FUNCTIONAL CLASS: LOCAL RURAL ROAD
(98b) PERCENT SHARE: N/A	(101) PARALLEL BRIDGE: NO PARALLEL BRIDGE
(99) BORDER BRIDGE NUMBER: NOT APPLICABLE	(102) TRAFFIC DIR: 2-WAY TRAFFIC
BRIDGE TYPE AND MATERIAL	(103) TEMPORARY BRIDGE: NOT APPLICABLE
(43a) MAIN SPAN MATERIAL: PRESTRESSED CONCRETE	(110) NATIONAL TRUCK ROUTE: NOT ON TRUCK NETWORK
CONTINUOUS	(37) HISTORICAL CLASS: HISTORICAL SIGNIFICANCE HAS NOT BEEN DETERMINED
(44a) APPR SPAN MATERIAL: NOT APPLICABLE	
(45) NUMBER OF MAIN SPANS: 4	(58) DECK: 6
(46) NUMBER OF APPROACH SPANS: 0	(59) SUPERSTRUCTURE: 7
(107) TYPE OF DECK: CONCRETE PRECAST PANELS	(60) SUBSTRUCTURE: 6
	(61) STREAM CHANNEL AND CHANNEL PROTECTION: 7
A) TYPE OF SURFACE: MONOLITHIC CONCRETE	(62) CULVERT CONDITION (IF APPLICABLE):
B) TYPE MEMBRANE: NONE	— DESIGN LOAD AND WEIGHT POSTING —
C) TYPE PROTECTION: EPOXY COATED REINFORCING	(31) DESIGN LOADING: HS-20-44
AGE AND SERVICE	WEIGHT POSTING (2 AXLE VEHICLES): ALL LEGAL LOADS
(27) YEAR THE BRIDGE WAS BUILT: 1989	WEIGHT POSTING (2 AXLE VEHICLES): ALL LEGAL LOADS WEIGHT POSTING (3 OR MORE AXLES): ALL LEGAL LOADS
(106) YEAR THE BRIDGE WAS REHABILITATED: N/A	(70) BRIDGE POSTING CODE: 5
(42a) SERVICE ON BRIDGE: HIGHWAY	(41) WT POSTING STATUS: OPEN
(42b) UNDER BRIDGE: WATERWAY	
(28a) NUMBER OF LANES CARRIED BY BRIDGE: 2	
(28b) NUMBER OF LANES UNDER THE BRIDGE: 0	(67) STRUCTURAL EVALUATION: 6
GEOMETRIC DATA	(68) DECK GEOMETRY: 5 (69) UNDERCLEARANCE RATING: N
(48) MAXIMUM SPAN LENGTH: 69.9 FT	
(49) TOTAL BRIDGE LENGTH: 237.9 FT	(71) WATERWAY ADEQUACY: 5 (72) APPROACH ROADWAY ALIGNMENT: 8
(50a) LEFT SIDEWALK WIDTH: 0.0 FT	(36) TRAFFIC SAFETY FEATURES: 1000
(50b) RIGHT SIDEWALK WIDTH: 0.0 FT	(113) SCOUR CONDITION RATING: 8
(51) BRIDGE CURB TO CURB WIDTH: 24.6 FT	
(52) BRIDGE OUT TO OUT WIDTH: 26.6 FT	
(32) APPROACH ROADWAY (W/ SHLDS) WIDTH: 27.9 FT	
(33) BRIDGE MEDIAN: NO MEDIAN	(76) LENGTH OF BRIDGE IMPROVEMENT: N/A
(34) BRIDGE SKEW: 0 DEGREES	(94) BRIDGE IMPROVEMENT COST:
(35) BRIDGE FLARE: NO FLARE	(95) ROADWAY IMPROVEMENT COST:
(520) MIN VERTICAL CLEARANCE OVER RD: NO RESTRICTION	(96) TOTAL PROJECT COST:
(47) MIN HORIZONTAL CLEARANCE ON ROADWAY: 24.3 FT	(97) YEAR OF IMPROVEMENT COST ESTIMATE:
(54a) VERT UNDERCLR: NOT A HIGHWAY OR RAILROAD	INSPECTION DATES
(54b) MIN VERTICAL UNDERCLEARANCE: NOT APPLICABLE	(90) DATE OF LAST REGULAR INSPECTION: 2/11/2020
(55a) HORZ UNDERCLR: NOT A HIGHWAY OR RAILROAD	(91) REGULAR INSPECTION FREQUENCY (MONTHS): 24
(55b) MIN HORZ UNDERCLR ON RIGHT: NOT APPLICABLE	(93b) DATE OF LAST UNDERWATER INSP (MO/YR): 06/2016
(56) MIN HORZ UNDERCLR ON LEFT: NOT APPLICABLE	(92b) UNDERWATER INSP FREQUENCY (MONTHS): Y60
	(93c) DATE OF SPECIAL INSPECTION (MO/YR): N/A
(38) NAV CONTROL: NO NAVIGATION CONTROL	(92c) SPECIAL INSP_FREQUENCY (MONTHS): N
(39) NAVIGATION VERTICAL CLEARANCE: N/A	PRODUCED PURSUANT TO
(116) LIFT BRIDGE VERT CLEARANCE: N/A	PUBLIC RECORDS REQUEST
(40) NAVIGATION HORZ CLEARANCE: N/A	This document is covered by 23 USC §409
PUBLICATION DATE	and its production pursuant to a public

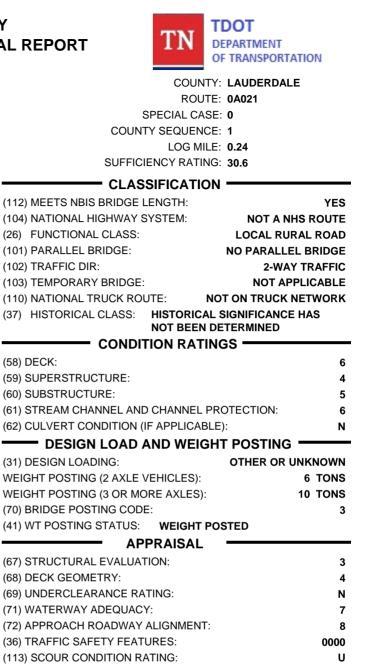
PUBLICATION DATE 19-Mar-20

and its production pursuant to a public document records request does not waive the provisions of §409

NATIONAL BRIDGE INVENTORY	
TENNESSEE INVENTORY AND APPRAISAL REPORT	

BRIDGE ID NUMBER: 490A0210001 BRIDGE OWNER: LAUDERDALE COUNTY FIPS CODE: 00000 ROAD NAME: OLD FULTON RD. CROSSING: BRANCH LOCATION: NEAR FULTON IDENTIFICATION (16a,b) LATITUDE: Ν 35.61047 DEGREES (17a,b) LONGITUDE: w 89.87711 DEGREES (98a) BORDER BRIDGE STATE CODE: N/A (98b) PERCENT SHARE: N/A (99) BORDER BRIDGE NUMBER: NOT APPLICABLE BRIDGE TYPE AND MATERIAL (43a) MAIN SPAN MATERIAL: STEEL (44a) APPR SPAN MATERIAL: NOT APPLICABLE (45) NUMBER OF MAIN SPANS: 1 (46) NUMBER OF APPROACH SPANS: 0 (107) TYPE OF DECK: WOOD OR TIMBER (108) TYPE OF WEARING SURFACE AND DECK PROTECTION: A) TYPE OF SURFACE: **ASPHALT B) TYPE MEMBRANE:** NONE NONE C) TYPE PROTECTION: — AGE AND SERVICE (27) YEAR THE BRIDGE WAS BUILT: 1995 (106) YEAR THE BRIDGE WAS REHABILITATED: N/A (42a) SERVICE ON BRIDGE: HIGHWAY WATERWAY (42b) UNDER BRIDGE: (28a) NUMBER OF LANES CARRIED BY BRIDGE: 2 (28b) NUMBER OF LANES UNDER THE BRIDGE: 0 GEOMETRIC DATA -(48) MAXIMUM SPAN LENGTH: 30.5 FT (49) TOTAL BRIDGE LENGTH: 30.5 FT (50a) LEFT SIDEWALK WIDTH: 0.0 FT (50b) RIGHT SIDEWALK WIDTH: 0.0 FT (51) BRIDGE CURB TO CURB WIDTH: 22.6 FT 24 FT (52) BRIDGE OUT TO OUT WIDTH: (32) APPROACH ROADWAY (W/ SHLDS) WIDTH: 24.0 FT **NO MEDIAN** (33) BRIDGE MEDIAN: (34) BRIDGE SKEW: 25 DEGREES (35) BRIDGE FLARE: **NO FLARE** (520) MIN VERTICAL CLEARANCE OVER RD: NO RESTRICTION (47) MIN HORIZONTAL CLEARANCE ON ROADWAY: 22.6 FT (54a) VERT UNDERCLR: NOT A HIGHWAY OR RAILROAD (54b) MIN VERTICAL UNDERCLEARANCE: NOT APPLICABLE (55a) HORZ UNDERCLR: NOT A HIGHWAY OR RAILROAD (55b) MIN HORZ UNDERCLR ON RIGHT: NOT APPLICABLE (56) MIN HORZ UNDERCLR ON LEFT: NOT APPLICABLE - NAVIGATION DATA (38) NAV CONTROL: NO NAVIGATION CONTROL (39) NAVIGATION VERTICAL CLEARANCE: N/A (116) LIFT BRIDGE VERT CLEARANCE: N/A (40) NAVIGATION HORZ CLEARANCE: N/A **PUBLICATION DATE**

19-Mar-20



(58) DECK:

RECOMMENDED IMPROVEMENTS (75) TYPE OF WORK: BRIDGE REPLACEMENT 52.5 FT (76) LENGTH OF BRIDGE IMPROVEMENT: (94) BRIDGE IMPROVEMENT COST: \$330,000.00 (95) ROADWAY IMPROVEMENT COST: \$34,000.00 (96) TOTAL PROJECT COST: \$496,000.00 (97) YEAR OF IMPROVEMENT COST ESTIMATE: 2020 INSPECTION DATES (90) DATE OF LAST REGULAR INSPECTION: 2/6/2020 (91) REGULAR INSPECTION FREQUENCY (MONTHS): 24 (93b) DATE OF LAST UNDERWATER INSP (MO/YR): N/A (92b) UNDERWATER INSP FREQUENCY (MONTHS): Ν

(93c) DATE OF SPECIAL INSPECTION (MO/YR): N/A (92c) SPECIAL INSP FREQUENCY (MONTHS): Ν **PRODUCED PURSUANT TO** PUBLIC RECORDS REQUEST

This document is covered by 23 USC §409 and its production pursuant to a public document records request does not waive the provisions of §409

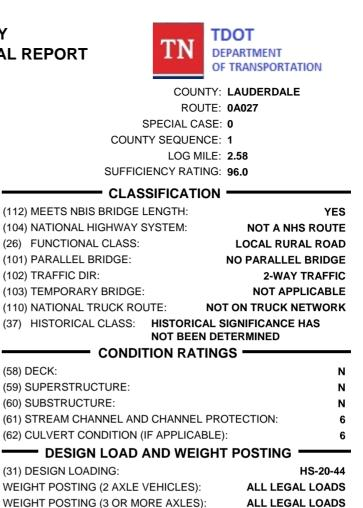
NATIONAL BRIDGE INVENTOR TENNESSEE INVENTORY AND APPRAIS	TN
	OF TRANSPORTATION
BRIDGE ID NUMBER: 490A0250001	COUNTY: LAUDERDALE
BRIDGE OWNER: LAUDERDALE COUNTY	ROUTE: 0A025
FIPS CODE: 00000	SPECIAL CASE: 0
ROAD NAME: FOUR MILE LN.	COUNTY SEQUENCE: 1
CROSSING: COTTON SLOUGH	LOG MILE: 2.68
LOCATION: N. OF YANKEE BAR	SUFFICIENCY RATING: 82.9
IDENTIFICATION	
(16a,b) LATITUDE: N 35.68689 DEGREES	(112) MEETS NBIS BRIDGE LENGTH: YES
(17a,b) LONGITUDE: W 89.85942 DEGREES	(104) NATIONAL HIGHWAY SYSTEM: NOT A NHS ROUTE
(98a) BORDER BRIDGE STATE CODE: N/A	(26) FUNCTIONAL CLASS: LOCAL RURAL ROAD
(98b) PERCENT SHARE: N/A	(101) PARALLEL BRIDGE: NO PARALLEL BRIDGE
(99) BORDER BRIDGE NUMBER: NOT APPLICABLE	(102) TRAFFIC DIR: 2-WAY TRAFFIC
	(103) TEMPORARY BRIDGE: NOT APPLICABLE
BRIDGE TYPE AND MATERIAL	(110) NATIONAL TRUCK ROUTE: NOT ON TRUCK NETWORK
(43a) MAIN SPAN MATERIAL: STEEL CONTINUOUS	(37) HISTORICAL CLASS: HISTORICAL SIGNIFICANCE HAS
(44a) APPR SPAN MATERIAL: NOT APPLICABLE	NOT BEEN DETERMINED
(45) NUMBER OF MAIN SPANS: 1	CONDITION RATINGS
(46) NUMBER OF APPROACH SPANS: 0	(58) DECK: 7
(107) TYPE OF DECK: WOOD OR TIMBER	(59) SUPERSTRUCTURE: 6
(108) TYPE OF WEARING SURFACE AND DECK PROTECTION:	(60) SUBSTRUCTURE: 7
A) TYPE OF SURFACE: ASPHALT	(61) STREAM CHANNEL AND CHANNEL PROTECTION: 6
B) TYPE MEMBRANE: NONE	(62) CULVERT CONDITION (IF APPLICABLE): N
C) TYPE PROTECTION: NONE	DESIGN LOAD AND WEIGHT POSTING
,	(31) DESIGN LOADING: OTHER OR UNKNOWN
AGE AND SERVICE	WEIGHT POSTING (2 AXLE VEHICLES): 13 TONS
(27) YEAR THE BRIDGE WAS BUILT: 2014	WEIGHT POSTING (3 OR MORE AXLES): 23 TONS
(106) YEAR THE BRIDGE WAS REHABILITATED: N/A	(70) BRIDGE POSTING CODE: 4
(42a) SERVICE ON BRIDGE: HIGHWAY	(41) WT POSTING STATUS: WEIGHT POSTED
(42b) UNDER BRIDGE: WATERWAY	APPRAISAL
(28a) NUMBER OF LANES CARRIED BY BRIDGE: 2	(67) STRUCTURAL EVALUATION: 6
(28b) NUMBER OF LANES UNDER THE BRIDGE: 0	(68) DECK GEOMETRY: 6
GEOMETRIC DATA	(69) UNDERCLEARANCE RATING:
(48) MAXIMUM SPAN LENGTH: 40.0 FT	(71) WATERWAY ADEQUACY: 5
(49) TOTAL BRIDGE LENGTH: 40.0 FT	(72) APPROACH ROADWAY ALIGNMENT: 8
(50a) LEFT SIDEWALK WIDTH: 0.0 FT	
(50b) RIGHT SIDEWALK WIDTH: 0.0 FT	(36) TRAFFIC SAFETY FEATURES: 0000
(51) BRIDGE CURB TO CURB WIDTH: 24.9 FT	(113) SCOUR CONDITION RATING: 5
(52) BRIDGE OUT TO OUT WIDTH: 26.2 FT	RECOMMENDED IMPROVEMENTS
(32) APPROACH ROADWAY (W/ SHLDS) WIDTH: 24.0 FT	(75) TYPE OF WORK: NOT APPLICABLE
(33) BRIDGE MEDIAN: NO MEDIAN	(76) LENGTH OF BRIDGE IMPROVEMENT: N/A
(34) BRIDGE SKEW: 0 DEGREES	(94) BRIDGE IMPROVEMENT COST:
(35) BRIDGE FLARE: NO FLARE	(95) ROADWAY IMPROVEMENT COST:
(520) MIN VERTICAL CLEARANCE OVER RD: NO RESTRICTION	(96) TOTAL PROJECT COST:
(47) MIN HORIZONTAL CLEARANCE ON ROADWAY: 24.9 FT	(97) YEAR OF IMPROVEMENT COST ESTIMATE:
(54a) VERT UNDERCLR: NOT A HIGHWAY OR RAILROAD	INSPECTION DATES
(54b) MIN VERTICAL UNDERCLEARANCE: NOT APPLICABLE	(90) DATE OF LAST REGULAR INSPECTION: 2/6/2020
(55a) HORZ UNDERCLR: NOT A HIGHWAY OR RAILROAD	(91) REGULAR INSPECTION FREQUENCY (MONTHS): 24
(55b) MIN HORZ UNDERCLR ON RIGHT: NOT APPLICABLE	(93b) DATE OF LAST UNDERWATER INSP (MO/YR): N/A
(56) MIN HORZ UNDERCLR ON LEFT: NOT APPLICABLE	(92b) UNDERWATER INSP FREQUENCY (MONTHS):
NAVIGATION DATA	(93c) DATE OF SPECIAL INSPECTION (MO/YR): N/A
(38) NAV CONTROL: NO NAVIGATION CONTROL	(92c) SPECIAL INSP FREQUENCY (MONTHS): N
(39) NAVIGATION VERTICAL CLEARANCE: N/A	BRODUCED DUDGUL STERO
(116) LIFT BRIDGE VERT CLEARANCE: N/A	PRODUCED PURSUANT TO
(40) NAVIGATION HORZ CLEARANCE: N/A	PUBLIC RECORDS REQUEST This document is covered by 23 USC §409
	and its production pursuant to a public
PUBLICATION DATE	document records request does not

PUBLICATION DATE 19-Mar-20

BRIDGE ID NUMBER: 490A0270003 BRIDGE OWNER: LAUDERDALE COUNTY FIPS CODE: 00000 ROAD NAME: SANFORD RD. CROSSING: BRANCH LOCATION: 2.6 MI NW OF HAYWOOD CO L IDENTIFICATION (16a,b) LATITUDE: 35.68997 DEGREES Ν (17a,b) LONGITUDE: w 89.47025 DEGREES (98a) BORDER BRIDGE STATE CODE: N/A (98b) PERCENT SHARE: N/A (99) BORDER BRIDGE NUMBER: NOT APPLICABLE (102) TRAFFIC DIR: BRIDGE TYPE AND MATERIAL (43a) MAIN SPAN MATERIAL: CONCRETE CONTINUOUS (44a) APPR SPAN MATERIAL: NOT APPLICABLE (45) NUMBER OF MAIN SPANS: 2 (58) DECK: (46) NUMBER OF APPROACH SPANS: 0 (107) TYPE OF DECK: CONCRETE CAST-IN-PLACE (108) TYPE OF WEARING SURFACE AND DECK PROTECTION: ASPHALT A) TYPE OF SURFACE: **B) TYPE MEMBRANE:** NONE NONE C) TYPE PROTECTION: — AGE AND SERVICE (27) YEAR THE BRIDGE WAS BUILT: 1984 (106) YEAR THE BRIDGE WAS REHABILITATED: N/A (70) BRIDGE POSTING CODE: (42a) SERVICE ON BRIDGE: HIGHWAY WATERWAY (42b) UNDER BRIDGE: (28a) NUMBER OF LANES CARRIED BY BRIDGE: 2 (28b) NUMBER OF LANES UNDER THE BRIDGE: 0 GEOMETRIC DATA -(48) MAXIMUM SPAN LENGTH: 12.1 FT (49) TOTAL BRIDGE LENGTH: 26.9 FT (50a) LEFT SIDEWALK WIDTH: 0.0 FT (50b) RIGHT SIDEWALK WIDTH: 00 FT (51) BRIDGE CURB TO CURB WIDTH: 22 FT (52) BRIDGE OUT TO OUT WIDTH: 25.6 FT (32) APPROACH ROADWAY (W/ SHLDS) WIDTH: 25.9 FT (33) BRIDGE MEDIAN: NO MEDIAN (34) BRIDGE SKEW: 0 DEGREES (35) BRIDGE FLARE: NO FLARE (520) MIN VERTICAL CLEARANCE OVER RD: NO RESTRICTION (47) MIN HORIZONTAL CLEARANCE ON ROADWAY: 22.0 FT (54a) VERT UNDERCLR: NOT A HIGHWAY OR RAILROAD (54b) MIN VERTICAL UNDERCLEARANCE: NOT APPLICABLE (55a) HORZ UNDERCLR: NOT A HIGHWAY OR RAILROAD (55b) MIN HORZ UNDERCLR ON RIGHT: NOT APPLICABLE (56) MIN HORZ UNDERCLR ON LEFT: NOT APPLICABLE NAVIGATION DATA (38) NAV CONTROL: **NO NAVIGATION CONTROL** (39) NAVIGATION VERTICAL CLEARANCE: N/A (116) LIFT BRIDGE VERT CLEARANCE: N/A (40) NAVIGATION HORZ CLEARANCE: N/A

PUBLICATION DATE

19-Mar-20



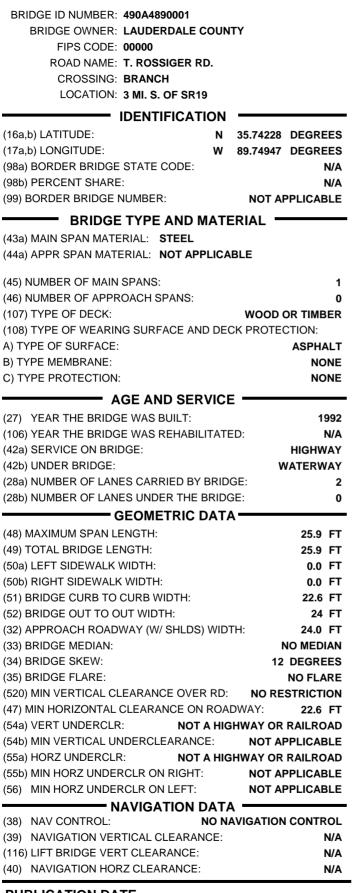
5

(41) WT POSTING STATUS: OPEN	
APPRAISAL	
(67) STRUCTURAL EVALUATION:	6
(68) DECK GEOMETRY:	5
(69) UNDERCLEARANCE RATING:	N
(71) WATERWAY ADEQUACY:	6
(72) APPROACH ROADWAY ALIGNMENT:	8
(36) TRAFFIC SAFETY FEATURES:	0000
(113) SCOUR CONDITION RATING:	8
RECOMMENDED IMPROVEMENTS	
(75) TYPE OF WORK: NOT APPLICABLE	
(76) LENGTH OF BRIDGE IMPROVEMENT:	N/A
(94) BRIDGE IMPROVEMENT COST:	
(95) ROADWAY IMPROVEMENT COST:	
(96) TOTAL PROJECT COST:	
(97) YEAR OF IMPROVEMENT COST ESTIMATE:	
INSPECTION DATES	
(90) DATE OF LAST REGULAR INSPECTION:	1/15/2020
(91) REGULAR INSPECTION FREQUENCY (MONTHS):	24

1/15/2020	(90) DATE OF LAST REGULAR INSPECTION:
24	(91) REGULAR INSPECTION FREQUENCY (MONTHS):
N/A	(93b) DATE OF LAST UNDERWATER INSP (MO/YR):
N	(92b) UNDERWATER INSP FREQUENCY (MONTHS):
N/A	(93c) DATE OF SPECIAL INSPECTION (MO/YR):
N	(92c) SPECIAL INSP FREQUENCY (MONTHS):

PRODUCED PURSUANT TO PUBLIC RECORDS REQUEST This document is covered by 23 USC §409 and its production pursuant to a public document records request does not waive the provisions of §409

NATIONAL BRIDGE INVENTOR TENNESSEE INVENTORY AND APPRAIS		
BRIDGE ID NUMBER: 490A0280001	COUNTY: LAUDERDALE	
BRIDGE OWNER: LAUDERDALE COUNTY	ROUTE: 0A028	
FIPS CODE: 00000	SPECIAL CASE: 0	
ROAD NAME: GRAMMER RD.	COUNTY SEQUENCE: 1	
CROSSING: JONES SLOUGH	LOG MILE: 0.03	
LOCATION: N.E. OF YANKEE BAR	SUFFICIENCY RATING: 85.9	
IDENTIFICATION		
(16a,b) LATITUDE: N 35.70097 DEGREES	(112) MEETS NBIS BRIDGE LENGTH: YES	
(17a,b) LONGITUDE: W 89.80472 DEGREES	(104) NATIONAL HIGHWAY SYSTEM: NOT A NHS ROUTE	
(98a) BORDER BRIDGE STATE CODE: N/A	(26) FUNCTIONAL CLASS: LOCAL RURAL ROAD	
(98b) PERCENT SHARE: N/A	(101) PARALLEL BRIDGE: NO PARALLEL BRIDGE	
(99) BORDER BRIDGE NUMBER: NOT APPLICABLE	(102) TRAFFIC DIR: 2-WAY TRAFFIC	
	(103) TEMPORARY BRIDGE: NOT APPLICABLE	
BRIDGE TYPE AND MATERIAL	(110) NATIONAL TRUCK ROUTE: NOT ON TRUCK NETWORK	
(43a) MAIN SPAN MATERIAL: PRESTRESSED CONCRETE CONTINUOUS (44a) APPR SPAN MATERIAL: NOT APPLICABLE	(37) HISTORICAL CLASS: BRIDGE IS NOT ELIGIBLE FOR THE NATIONAL REGISTER	
(444a) AFFIC SFAN MATERIAL. NOT AFFLICABLE (45) NUMBER OF MAIN SPANS: 2	CONDITION RATINGS	
(46) NUMBER OF APPROACH SPANS: 0	(58) DECK: 7	
(107) TYPE OF DECK: CONCRETE PRECAST PANELS	(59) SUPERSTRUCTURE: 5	
(108) TYPE OF WEARING SURFACE AND DECK PROTECTION:	(60) SUBSTRUCTURE: 7	
A) TYPE OF SURFACE: MONOLITHIC CONCRETE	(61) STREAM CHANNEL AND CHANNEL PROTECTION: 7	
B) TYPE MEMBRANE: NONE	(62) CULVERT CONDITION (IF APPLICABLE): N	
C) TYPE PROTECTION: EPOXY COATED REINFORCING	DESIGN LOAD AND WEIGHT POSTING	
·	(31) DESIGN LOADING: HS-20-44	
AGE AND SERVICE	WEIGHT POSTING (2 AXLE VEHICLES): ALL LEGAL LOADS	
(27) YEAR THE BRIDGE WAS BUILT: 1994	WEIGHT POSTING (3 OR MORE AXLES): ALL LEGAL LOADS	
(106) YEAR THE BRIDGE WAS REHABILITATED: N/A	(70) BRIDGE POSTING CODE: 5	
(42a) SERVICE ON BRIDGE: HIGHWAY	(41) WT POSTING STATUS: OPEN	
(42b) UNDER BRIDGE:WATERWAY(28a) NUMBER OF LANES CARRIED BY BRIDGE:2	APPRAISAL	
(28a) NUMBER OF LANES CARRIED BY BRIDGE: 2 (28b) NUMBER OF LANES UNDER THE BRIDGE: 0	(67) STRUCTURAL EVALUATION: 5	
	(68) DECK GEOMETRY: 6	
GEOMETRIC DATA	(69) UNDERCLEARANCE RATING: N	
(48) MAXIMUM SPAN LENGTH: 85.0 FT	(71) WATERWAY ADEQUACY: 7	
(49) TOTAL BRIDGE LENGTH: 169.9 FT	(72) APPROACH ROADWAY ALIGNMENT: 8	
(50a) LEFT SIDEWALK WIDTH: 0.0 FT	(36) TRAFFIC SAFETY FEATURES: 0000	
(50b) RIGHT SIDEWALK WIDTH: 0.0 FT	(113) SCOUR CONDITION RATING: 8	
(51) BRIDGE CURB TO CURB WIDTH: 25.9 FT	RECOMMENDED IMPROVEMENTS	
(52) BRIDGE OUT TO OUT WIDTH: 28.2 FT	(75) TYPE OF WORK: NOT APPLICABLE	
(32) APPROACH ROADWAY (W/ SHLDS) WIDTH:27.9 FT(33) BRIDGE MEDIAN:NO MEDIAN	(76) LENGTH OF BRIDGE IMPROVEMENT: N/A	
(34) BRIDGE SKEW: 30 DEGREES	(94) BRIDGE IMPROVEMENT COST:	
(35) BRIDGE FLARE: NO FLARE	(95) ROADWAY IMPROVEMENT COST:	
(520) MIN VERTICAL CLEARANCE OVER RD: NO RESTRICTION	(96) TOTAL PROJECT COST:	
(47) MIN HORIZONTAL CLEARANCE ON ROADWAY: 25.9 FT	(97) YEAR OF IMPROVEMENT COST ESTIMATE:	
(54a) VERT UNDERCLR: NOT A HIGHWAY OR RAILROAD	INSPECTION DATES	
(54b) MIN VERTICAL UNDERCLEARANCE: NOT APPLICABLE	(90) DATE OF LAST REGULAR INSPECTION: 2/6/2020	
(55a) HORZ UNDERCLR: NOT A HIGHWAY OR RAILROAD	(91) REGULAR INSPECTION FREQUENCY (MONTHS): 24	
(55b) MIN HORZ UNDERCLR ON RIGHT: NOT APPLICABLE	(93b) DATE OF LAST UNDERWATER INSP (MO/YR): N/A	
(56) MIN HORZ UNDERCLR ON LEFT: NOT APPLICABLE	(92b) UNDERWATER INSP FREQUENCY (MONTHS):	
	(93c) DATE OF SPECIAL INSPECTION (MO/YR):	
(38) NAV CONTROL: NO NAVIGATION CONTROL	(92c) SPECIAL INSP FREQUENCY (MONTHS): N	
(39) NAVIGATION VERTICAL CLEARANCE: N/A		
(116) LIFT BRIDGE VERT CLEARANCE: N/A	PRODUCED PURSUANT TO PUBLIC RECORDS REQUEST	
(40) NAVIGATION HORZ CLEARANCE: N/A	This document is covered by 23 USC §409	
	and its production pursuant to a public	
PUBLICATION DATE	document records request does not	





COUNTY: LAUDERDALE

ROUTE: 0A030

SPECIAL CASE: 0

COUNTY SEQUENCE: 1

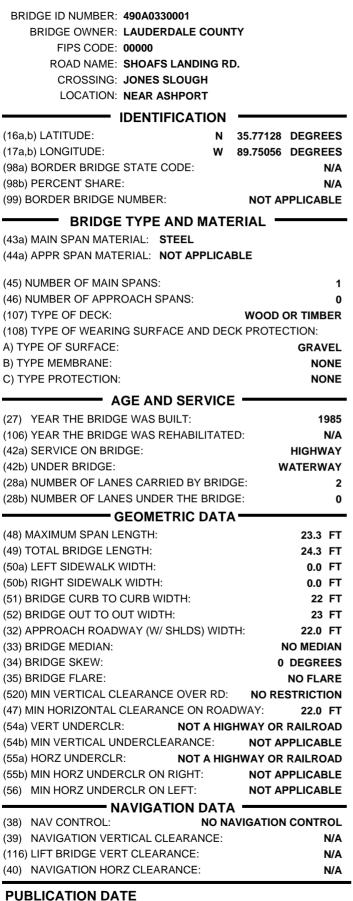
LOG MILE: 1.76 SUFFICIENCY RATING: 71.0

CLASSIFICATION .

(112) MEETS NBIS BRIDGE LENGTH:YES(104) NATIONAL HIGHWAY SYSTEM:NOT A NHS ROUTE(26) FUNCTIONAL CLASS:LOCAL RURAL ROAD(101) PARALLEL BRIDGE:NO PARALLEL BRIDGE(102) TRAFFIC DIR:2-WAY TRAFFIC(103) TEMPORARY BRIDGE:NOT A NHS ROUTE:(110) NATIONAL TRUCK ROUTE:NOT ON TRUCK NETWORK(37) HISTORICAL CLASS:HISTORICAL SIGNIFICANCE HAS NOT BEEN DETERMINEDCONDITION RATINGS	
(58) DECK:	5
(59) SUPERSTRUCTURE:	6
(60) SUBSTRUCTURE:	5
(61) STREAM CHANNEL AND CHANNEL PROTECTION:	6
(62) CULVERT CONDITION (IF APPLICABLE):	N
DESIGN LOAD AND WEIGHT POSTING	G ———
(31) DESIGN LOADING: OTHER OR	
WEIGHT POSTING (2 AXLE VEHICLES):	13 TONS
WEIGHT POSTING (3 OR MORE AXLES):	23 TONS
(70) BRIDGE POSTING CODE:	4
(41) WT POSTING STATUS: WEIGHT POSTED	
APPRAISAL	
(67) STRUCTURAL EVALUATION:	5
(68) DECK GEOMETRY:	5
(69) UNDERCLEARANCE RATING:	N
(71) WATERWAY ADEQUACY:	6
(72) APPROACH ROADWAY ALIGNMENT:	8
(36) TRAFFIC SAFETY FEATURES:	0000
(113) SCOUR CONDITION RATING:	U
RECOMMENDED IMPROVEMENTS	
(75) TYPE OF WORK: BRIDGE REHABILITATION	
(76) LENGTH OF BRIDGE IMPROVEMENT:	25.9 FT
(94) BRIDGE IMPROVEMENT COST:	\$120,000.00
(95) ROADWAY IMPROVEMENT COST:	\$13,000.00
(96) TOTAL PROJECT COST:	\$181,000.00
(97) YEAR OF IMPROVEMENT COST ESTIMATE:	2018
(90) DATE OF LAST REGULAR INSPECTION:	2/6/2020
(91) REGULAR INSPECTION FREQUENCY (MONTHS):	24 N/A
(93b) DATE OF LAST UNDERWATER INSP (MO/YR): (92b) UNDERWATER INSP FREQUENCY (MONTHS):	N/A
	NI
(93c) DATE OF SPECIAL INSPECTION (MO/VR)	N N/A
(93c) DATE OF SPECIAL INSPECTION (MO/YR): (92c) SPECIAL INSP FREQUENCY (MONTHS):	N N/A N

PRODUCED PURSUANT TO PUBLIC RECORDS REQUEST This document is covered by 23 USC §409 and its production pursuant to a public document records request does not waive the provisions of §409

PUBLICATION DATE 19-Mar-20



TDOT DEPARTMENT OF TRANSPORTATION

COUNTY: LAUDERDALE

ROUTE: 0A033

SPECIAL CASE: 0

COUNTY SEQUENCE: 1 LOG MILE: 0.32

SUFFICIENCY RATING: 54.8

CLASSIFICATION .

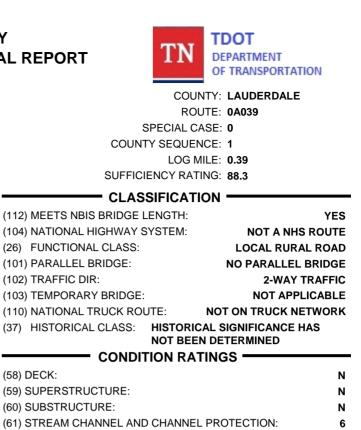
(112) MEETS NBIS BRIDGE LENGTH:YES(104) NATIONAL HIGHWAY SYSTEM:NOT A NHS ROUTE(26) FUNCTIONAL CLASS:LOCAL RURAL ROAD(101) PARALLEL BRIDGE:NO PARALLEL BRIDGE(102) TRAFFIC DIR:2-WAY TRAFFIC(103) TEMPORARY BRIDGE:NOT AN TRUCK NETWORK(37) HISTORICAL CLASS:BRIDGE IS NOT ELIGIBLE FOR THE NATIONAL REGISTER		
CONDITION RATINGS		
	7	
(59) SUPERSTRUCTURE:	6	
(60) SUBSTRUCTURE: (61) STREAM CHANNEL AND CHANNEL PROTECTION:	7	
(62) CULVERT CONDITION (IF APPLICABLE):	N N	
DESIGN LOAD AND WEIGHT POSTIN		
	-	
(31) DESIGN LOADING: OTHER OR WEIGHT POSTING (2 AXLE VEHICLES):	UNKNOWN 9 TONS	
WEIGHT POSTING (2 AXEE VEHICLES):	17 TONS	
(70) BRIDGE POSTING CODE:	3	
(41) WT POSTING STATUS: WEIGHT POSTED	Ū	
APPRAISAL		
(67) STRUCTURAL EVALUATION:	4	
(68) DECK GEOMETRY:	5	
(69) UNDERCLEARANCE RATING:	N	
(71) WATERWAY ADEQUACY:	6	
(72) APPROACH ROADWAY ALIGNMENT:	8	
(36) TRAFFIC SAFETY FEATURES:	0000	
(113) SCOUR CONDITION RATING:	U	
RECOMMENDED IMPROVEMENTS		
(75) TYPE OF WORK: BRIDGE REHABILITATION		
(76) LENGTH OF BRIDGE IMPROVEMENT:	24.3 FT	
(94) BRIDGE IMPROVEMENT COST:	\$114,000.00	
(95) ROADWAY IMPROVEMENT COST:	\$12,000.00	
(96) TOTAL PROJECT COST:	\$172,000.00	
(97) YEAR OF IMPROVEMENT COST ESTIMATE:	2018	
INSPECTION DATES		
(90) DATE OF LAST REGULAR INSPECTION:	3/10/2020	
(91) REGULAR INSPECTION FREQUENCY (MONTHS):	24	
(93b) DATE OF LAST UNDERWATER INSP (MO/YR):	N/A	
(92b) UNDERWATER INSP FREQUENCY (MONTHS):	Ν	
(93c) DATE OF SPECIAL INSPECTION (MO/YR):	N/A	
(92c) SPECIAL INSP FREQUENCY (MONTHS):	N	

PRODUCED PURSUANT TO PUBLIC RECORDS REQUEST This document is covered by 23 USC §409 and its production pursuant to a public document records request does not waive the provisions of §409

19-Mar-20

BRIDGE ID NUMBER: 490A0390001 BRIDGE OWNER: LAUDERDALE COUNTY FIPS CODE: 00000 ROAD NAME: BUTNER RD. CROSSING: BRANCH LOCATION: 2.5 MI W OF HAYWOOD CO LN IDENTIFICATION (16a,b) LATITUDE: Ν 35.74797 DEGREES (17a,b) LONGITUDE: w 89.45128 DEGREES (98a) BORDER BRIDGE STATE CODE: N/A (98b) PERCENT SHARE: N/A (99) BORDER BRIDGE NUMBER: NOT APPLICABLE BRIDGE TYPE AND MATERIAL (43a) MAIN SPAN MATERIAL: CONCRETE CONTINUOUS (44a) APPR SPAN MATERIAL: NOT APPLICABLE (45) NUMBER OF MAIN SPANS: 2 (46) NUMBER OF APPROACH SPANS: 0 (107) TYPE OF DECK: CONCRETE PRECAST PANELS (108) TYPE OF WEARING SURFACE AND DECK PROTECTION: **MONOLITHIC CONCRETE** A) TYPE OF SURFACE: **B) TYPE MEMBRANE:** NONE NONE C) TYPE PROTECTION: — AGE AND SERVICE -(27) YEAR THE BRIDGE WAS BUILT: 1991 (106) YEAR THE BRIDGE WAS REHABILITATED: N/A (42a) SERVICE ON BRIDGE: HIGHWAY WATERWAY (42b) UNDER BRIDGE: (28a) NUMBER OF LANES CARRIED BY BRIDGE: 2 (28b) NUMBER OF LANES UNDER THE BRIDGE: 0 GEOMETRIC DATA -(48) MAXIMUM SPAN LENGTH: 16.1 FT (49) TOTAL BRIDGE LENGTH: 33.1 FT (50a) LEFT SIDEWALK WIDTH: 0.0 FT (50b) RIGHT SIDEWALK WIDTH: 00 FT (51) BRIDGE CURB TO CURB WIDTH: 24.9 FT (52) BRIDGE OUT TO OUT WIDTH: 30.5 FT (32) APPROACH ROADWAY (W/ SHLDS) WIDTH: 27.9 FT (33) BRIDGE MEDIAN: NO MEDIAN (34) BRIDGE SKEW: 15 DEGREES (35) BRIDGE FLARE: NO FLARE (520) MIN VERTICAL CLEARANCE OVER RD: NO RESTRICTION (47) MIN HORIZONTAL CLEARANCE ON ROADWAY: 24.6 FT (54a) VERT UNDERCLR: NOT A HIGHWAY OR RAILROAD (54b) MIN VERTICAL UNDERCLEARANCE: NOT APPLICABLE (55a) HORZ UNDERCLR: NOT A HIGHWAY OR RAILROAD (55b) MIN HORZ UNDERCLR ON RIGHT: NOT APPLICABLE (56) MIN HORZ UNDERCLR ON LEFT: NOT APPLICABLE NAVIGATION DATA (38) NAV CONTROL: NO NAVIGATION CONTROL (39) NAVIGATION VERTICAL CLEARANCE: N/A (116) LIFT BRIDGE VERT CLEARANCE: N/A (40) NAVIGATION HORZ CLEARANCE: N/A **PUBLICATION DATE**

19-Mar-20



(102) TRAFFIC DIR:

(58) DECK:

	Ŭ
(62) CULVERT CONDITION (IF APPLICABLE):	7
DESIGN LOAD AND WEIGHT POSTING	
(31) DESIGN LOADING:	HS-20-44
WEIGHT POSTING (2 AXLE VEHICLES): ALL LEGAL LOADS	
WEIGHT POSTING (3 OR MORE AXLES): ALL LEGAL LOADS	
(70) BRIDGE POSTING CODE:	5
(41) WT POSTING STATUS: OPEN	
APPRAISAL	
(67) STRUCTURAL EVALUATION:	7
(68) DECK GEOMETRY:	5
(69) UNDERCLEARANCE RATING:	Ν
(71) WATERWAY ADEQUACY:	7
(72) APPROACH ROADWAY ALIGNMENT:	8
(36) TRAFFIC SAFETY FEATURES:	0000
(113) SCOUR CONDITION RATING:	8
RECOMMENDED IMPROVEMENTS	
(75) TYPE OF WORK: NOT APPLICABLE	
(76) LENGTH OF BRIDGE IMPROVEMENT:	N/A
(94) BRIDGE IMPROVEMENT COST:	
(95) ROADWAY IMPROVEMENT COST:	
(96) TOTAL PROJECT COST:	
(97) YEAR OF IMPROVEMENT COST ESTIMATE:	
INSPECTION DATES	
(90) DATE OF LAST REGULAR INSPECTION:	1/14/2020
(91) REGULAR INSPECTION FREQUENCY (MONTHS):	24
(93b) DATE OF LAST UNDERWATER INSP (MO/YR):	N/A
(92b) UNDERWATER INSP FREQUENCY (MONTHS):	Ν
(93c) DATE OF SPECIAL INSPECTION (MO/YR):	N/A

(92c) SPECIAL INSP FREQUENCY (MONTHS):

PRODUCED PURSUANT TO PUBLIC RECORDS REQUEST This document is covered by 23 USC §409 and its production pursuant to a public document records request does not waive the provisions of §409

Ν

NATIONAL BRIDGE INVENTOR TENNESSEE INVENTORY AND APPRAIS	TN
BRIDGE ID NUMBER: 490A0450001	COUNTY: LAUDERDALE
BRIDGE OWNER: LAUDERDALE COUNTY	ROUTE: 0A045
FIPS CODE: 00000	SPECIAL CASE: 0
ROAD NAME: JONES RD.	COUNTY SEQUENCE: 1
CROSSING: CANE CREEK	LOG MILE: 0.77
LOCATION: .8 MI. N. OF SR 87	SUFFICIENCY RATING: 90.6
IDENTIFICATION	CLASSIFICATION
(16a,b) LATITUDE: N 35.71064 DEGREES	(112) MEETS NBIS BRIDGE LENGTH: YES
(17a,b) LONGITUDE: W 89.66939 DEGREES	(104) NATIONAL HIGHWAY SYSTEM: NOT A NHS ROUTE
(98a) BORDER BRIDGE STATE CODE: N/A	(26) FUNCTIONAL CLASS: LOCAL RURAL ROAD
(98b) PERCENT SHARE: N/A	(101) PARALLEL BRIDGE: NO PARALLEL BRIDGE
(99) BORDER BRIDGE NUMBER: NOT APPLICABLE	(102) TRAFFIC DIR: 2-WAY TRAFFIC
BRIDGE TYPE AND MATERIAL	(103) TEMPORARY BRIDGE: NOT APPLICABLE
(43a) MAIN SPAN MATERIAL: PRESTRESSED CONCRETE CONTINUOUS	(110) NATIONAL TRUCK ROUTE: NOT ON TRUCK NETWORK (37) HISTORICAL CLASS: HISTORICAL SIGNIFICANCE HAS
(44a) APPR SPAN MATERIAL: NOT APPLICABLE	
(45) NUMBER OF MAIN SPANS: 3	(58) DECK: 7
(46) NUMBER OF APPROACH SPANS: 0	
(107) TYPE OF DECK: CONCRETE CAST-IN-PLACE	(59) SUPERSTRUCTURE: 7 (60) SUBSTRUCTURE: 7
(108) TYPE OF WEARING SURFACE AND DECK PROTECTION:	(61) STREAM CHANNEL AND CHANNEL PROTECTION: 6
A) TYPE OF SURFACE: MONOLITHIC CONCRETE	(62) CULVERT CONDITION (IF APPLICABLE):
B) TYPE MEMBRANE:NONEC) TYPE PROTECTION:EPOXY COATED REINFORCING	DESIGN LOAD AND WEIGHT POSTING
,	(31) DESIGN LOADING: HS-20-44
AGE AND SERVICE	WEIGHT POSTING (2 AXLE VEHICLES): ALL LEGAL LOADS
(27) YEAR THE BRIDGE WAS BUILT: 1988	WEIGHT POSTING (3 OR MORE AXLES): ALL LEGAL LOADS
(106) YEAR THE BRIDGE WAS REHABILITATED: N/A	(70) BRIDGE POSTING CODE: 5
(42a) SERVICE ON BRIDGE: HIGHWAY	(41) WT POSTING STATUS: OPEN
(42b) UNDER BRIDGE:WATERWAY(28a) NUMBER OF LANES CARRIED BY BRIDGE:2	APPRAISAL
(28a) NUMBER OF LANES CARRIED BY BRIDGE: 2 (28b) NUMBER OF LANES UNDER THE BRIDGE: 0	(67) STRUCTURAL EVALUATION: 7
GEOMETRIC DATA	(68) DECK GEOMETRY: 5
(48) MAXIMUM SPAN LENGTH: 64.0 FT	(69) UNDERCLEARANCE RATING: N
(49) TOTAL BRIDGE LENGTH: 190.9 FT	(71) WATERWAY ADEQUACY: 7
(50a) LEFT SIDEWALK WIDTH: 0.0 FT	(72) APPROACH ROADWAY ALIGNMENT: 8
(50b) RIGHT SIDEWALK WIDTH: 0.0 FT	(36) TRAFFIC SAFETY FEATURES: 0000
(51) BRIDGE CURB TO CURB WIDTH: 24 FT	(113) SCOUR CONDITION RATING: 8
(52) BRIDGE OUT TO OUT WIDTH: 26.2 FT	RECOMMENDED IMPROVEMENTS
(32) APPROACH ROADWAY (W/ SHLDS) WIDTH: 25.9 FT	(75) TYPE OF WORK: NOT APPLICABLE
(33) BRIDGE MEDIAN: NO MEDIAN	(76) LENGTH OF BRIDGE IMPROVEMENT: N/A
(34) BRIDGE SKEW: 15 DEGREES	(94) BRIDGE IMPROVEMENT COST:
(35) BRIDGE FLARE: NO FLARE	(95) ROADWAY IMPROVEMENT COST:
(520) MIN VERTICAL CLEARANCE OVER RD: NO RESTRICTION	(96) TOTAL PROJECT COST:
(47) MIN HORIZONTAL CLEARANCE ON ROADWAY: 24.0 FT	(97) YEAR OF IMPROVEMENT COST ESTIMATE:
(54a) VERT UNDERCLR: NOT A HIGHWAY OR RAILROAD	INSPECTION DATES
(54b) MIN VERTICAL UNDERCLEARANCE: NOT APPLICABLE	(90) DATE OF LAST REGULAR INSPECTION: 1/15/2020
(55a) HORZ UNDERCLR: NOT A HIGHWAY OR RAILROAD	(91) REGULAR INSPECTION FREQUENCY (MONTHS): 24
(55b) MIN HORZ UNDERCLR ON RIGHT: NOT APPLICABLE	(93b) DATE OF LAST UNDERWATER INSP (MO/YR): N/A
(56) MIN HORZ UNDERCLR ON LEFT: NOT APPLICABLE	(92b) UNDERWATER INSP FREQUENCY (MONTHS): N (93c) DATE OF SPECIAL INSPECTION (MO/YR): N/A
(38) NAV CONTROL: NO NAVIGATION CONTROL	(92c) SPECIAL INSP FREQUENCY (MONTHS): N
(39) NAVIGATION VERTICAL CLEARANCE: N/A	
(116) LIFT BRIDGE VERT CLEARANCE: N/A	PRODUCED PURSUANT TO
(40) NAVIGATION HORZ CLEARANCE: N/A	PUBLIC RECORDS REQUEST
	This document is covered by 23 USC §409 and its production pursuant to a public
PUBLICATION DATE	document records request does not

BRIDGE ID NUMBER: 490A0480001 BRIDGE OWNER: LAUDERDALE COUNTY FIPS CODE: 00000 ROAD NAME: LYNN SPUR RD. CROSSING: BRANCH	
LOCATION: 1.3 MI. E. OF FORT PILL	.ow
N3(17a,b) LONGITUDE:W(98a) BORDER BRIDGE STATE CODE:(98b) PERCENT SHARE:(99) BORDER BRIDGE NUMBER:	5.74019 DEGREES 9.65639 DEGREES N/A N/A NOT APPLICABLE
(43a) MAIN SPAN MATERIAL: STEEL (44a) APPR SPAN MATERIAL: NOT APPLICABL	
 (45) NUMBER OF MAIN SPANS: (46) NUMBER OF APPROACH SPANS: (107) TYPE OF DECK: (108) TYPE OF WEARING SURFACE AND DECK A) TYPE OF SURFACE: B) TYPE MEMBRANE: C) TYPE PROTECTION: 	1 0 WOOD OR TIMBER PROTECTION: ASPHALT NONE NONE
AGE AND SERVICE	
 (27) YEAR THE BRIDGE WAS BUILT: (106) YEAR THE BRIDGE WAS REHABILITATED: (42a) SERVICE ON BRIDGE: (42b) UNDER BRIDGE: (28a) NUMBER OF LANES CARRIED BY BRIDGE (28b) NUMBER OF LANES UNDER THE BRIDGE: 	HIGHWAY WATERWAY
GEOMETRIC DATA -	
 (54b) MIN VERTICAL UNDERCLEARANCE: (55a) HORZ UNDERCLR: NOT A HIGHV (55b) MIN HORZ UNDERCLR ON RIGHT: (56) MIN HORZ UNDERCLR ON LEFT: 	NO MEDIAN 0 DEGREES NO FLARE NO RESTRICTION /AY: 18.0 FT NAY OR RAILROAD NOT APPLICABLE NOT APPLICABLE NOT APPLICABLE
NAVIGATION DATA (38) NAV CONTROL: NO NAVI (39) NAVIGATION VERTICAL CLEARANCE: (116) LIFT BRIDGE VERT CLEARANCE: (40) NAVIGATION HORZ CLEARANCE: (116) LIFT BRIDGE VERT CLEARANCE:	IGATION CONTROL N/A N/A N/A
PUBLICATION DATE	



SPECIAL CASE: 0 COUNTY SEQUENCE: 1

LOG MILE: 0.26 SUFFICIENCY RATING: 28.9 - CLASSIFICATION -(112) MEETS NBIS BRIDGE LENGTH: YES (104) NATIONAL HIGHWAY SYSTEM: NOT A NHS ROUTE (26) FUNCTIONAL CLASS: LOCAL RURAL ROAD (101) PARALLEL BRIDGE: **NO PARALLEL BRIDGE** (102) TRAFFIC DIR: 2-WAY TRAFFIC (103) TEMPORARY BRIDGE: NOT APPLICABLE (110) NATIONAL TRUCK ROUTE: NOT ON TRUCK NETWORK HISTORICAL SIGNIFICANCE HAS (37) HISTORICAL CLASS: NOT BEEN DETERMINED CONDITION RATINGS -(58) DECK: 6 (59) SUPERSTRUCTURE: 6 (60) SUBSTRUCTURE: 6 (61) STREAM CHANNEL AND CHANNEL PROTECTION: 7 (62) CULVERT CONDITION (IF APPLICABLE): Ν DESIGN LOAD AND WEIGHT POSTING (31) DESIGN LOADING: OTHER OR UNKNOWN 5 TONS WEIGHT POSTING (2 AXLE VEHICLES): WEIGHT POSTING (3 OR MORE AXLES): 5 TONS (70) BRIDGE POSTING CODE: 3 (41) WT POSTING STATUS: WEIGHT POSTED APPRAISAL (67) STRUCTURAL EVALUATION: 3 (68) DECK GEOMETRY: 3 (69) UNDERCLEARANCE RATING: Ν (71) WATERWAY ADEQUACY: 6 (72) APPROACH ROADWAY ALIGNMENT: 8 (36) TRAFFIC SAFETY FEATURES: 0000 (113) SCOUR CONDITION RATING: 5 RECOMMENDED IMPROVEMENTS (75) TYPE OF WORK: BRIDGE REPLACEMENT (76) LENGTH OF BRIDGE IMPROVEMENT: 47.2 FT (94) BRIDGE IMPROVEMENT COST: \$298,000.00 (95) ROADWAY IMPROVEMENT COST: \$30,000.00 (96) TOTAL PROJECT COST: \$448,000.00 (97) YEAR OF IMPROVEMENT COST ESTIMATE: 2020 INSPECTION DATES (90) DATE OF LAST REGULAR INSPECTION: 1/21/2020 (91) REGULAR INSPECTION FREQUENCY (MONTHS): 24 (93b) DATE OF LAST UNDERWATER INSP (MO/YR): N/A (92b) UNDERWATER INSP FREQUENCY (MONTHS): Ν (93c) DATE OF SPECIAL INSPECTION (MO/YR): N/A (92c) SPECIAL INSP FREQUENCY (MONTHS): Ν

> PRODUCED PURSUANT TO PUBLIC RECORDS REQUEST This document is covered by 23 USC §409 and its production pursuant to a public document records request does not waive the provisions of §409

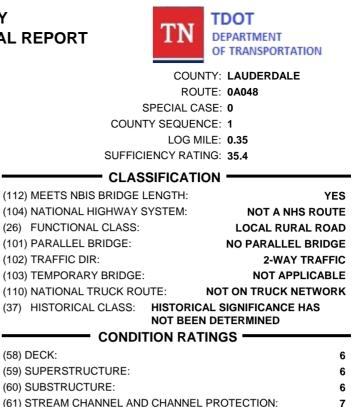
²UBLICATION DATE 19-Mar-20

NATIONAL BRIDGE INVENTORY
TENNESSEE INVENTORY AND APPRAISAL REPORT

BRIDGE ID NUMBER: 490A0480009 BRIDGE OWNER: LAUDERDALE COUNTY FIPS CODE: 00000 ROAD NAME: LYNN SPUR RD. CROSSING: BRANCH LOCATION: 3 MI N OF SR 87 IDENTIFICATION (16a,b) LATITUDE: Ν 35.74000 DEGREES (17a,b) LONGITUDE: w 89.65514 DEGREES (98a) BORDER BRIDGE STATE CODE: N/A (98b) PERCENT SHARE: N/A (99) BORDER BRIDGE NUMBER: NOT APPLICABLE BRIDGE TYPE AND MATERIAL (43a) MAIN SPAN MATERIAL: STEEL (44a) APPR SPAN MATERIAL: NOT APPLICABLE (45) NUMBER OF MAIN SPANS: 1 (46) NUMBER OF APPROACH SPANS: 0 (107) TYPE OF DECK: WOOD OR TIMBER (108) TYPE OF WEARING SURFACE AND DECK PROTECTION: A) TYPE OF SURFACE: **ASPHALT B) TYPE MEMBRANE:** NONE NONE C) TYPE PROTECTION: — AGE AND SERVICE -(27) YEAR THE BRIDGE WAS BUILT: 1975 (106) YEAR THE BRIDGE WAS REHABILITATED: N/A (42a) SERVICE ON BRIDGE: HIGHWAY WATERWAY (42b) UNDER BRIDGE: (28a) NUMBER OF LANES CARRIED BY BRIDGE: 2 (28b) NUMBER OF LANES UNDER THE BRIDGE: 0 GEOMETRIC DATA -(48) MAXIMUM SPAN LENGTH: 29.9 FT (49) TOTAL BRIDGE LENGTH: 29.9 FT (50a) LEFT SIDEWALK WIDTH: 0.0 FT (50b) RIGHT SIDEWALK WIDTH: 00 FT (51) BRIDGE CURB TO CURB WIDTH: 21.7 FT (52) BRIDGE OUT TO OUT WIDTH: 23 FT (32) APPROACH ROADWAY (W/ SHLDS) WIDTH: 22.0 FT (33) BRIDGE MEDIAN: NO MEDIAN (34) BRIDGE SKEW: 0 DEGREES (35) BRIDGE FLARE: **NO FLARE** (520) MIN VERTICAL CLEARANCE OVER RD: NO RESTRICTION (47) MIN HORIZONTAL CLEARANCE ON ROADWAY: 21.7 FT (54a) VERT UNDERCLR: NOT A HIGHWAY OR RAILROAD (54b) MIN VERTICAL UNDERCLEARANCE: NOT APPLICABLE (55a) HORZ UNDERCLR: NOT A HIGHWAY OR RAILROAD (55b) MIN HORZ UNDERCLR ON RIGHT: NOT APPLICABLE (56) MIN HORZ UNDERCLR ON LEFT: NOT APPLICABLE - NAVIGATION DATA (38) NAV CONTROL: NO NAVIGATION CONTROL (39) NAVIGATION VERTICAL CLEARANCE: N/A (116) LIFT BRIDGE VERT CLEARANCE: N/A (40) NAVIGATION HORZ CLEARANCE: N/A

PUBLICATION DATE

19-Mar-20



(102) TRAFFIC DIR:

(58) DECK:

(62) CULVERT CONDITION (IF APPLICABLE):	N
DESIGN LOAD AND WEIGHT POSTIN	
	G R UNKNOWN
	5 TONS
WEIGHT POSTING (2 AXLE VEHICLES):	
WEIGHT POSTING (3 OR MORE AXLES):	5 TONS
(70) BRIDGE POSTING CODE:	3
(41) WT POSTING STATUS: WEIGHT POSTED	
APPRAISAL	
(67) STRUCTURAL EVALUATION:	3
(68) DECK GEOMETRY:	4
(69) UNDERCLEARANCE RATING:	N
(71) WATERWAY ADEQUACY:	6
(72) APPROACH ROADWAY ALIGNMENT:	6
(36) TRAFFIC SAFETY FEATURES:	0000
(113) SCOUR CONDITION RATING:	5
RECOMMENDED IMPROVEMENTS	
(75) TYPE OF WORK: BRIDGE REPLACEMENT	
(76) LENGTH OF BRIDGE IMPROVEMENT:	51.8 FT
(94) BRIDGE IMPROVEMENT COST:	\$326,000.00
(95) ROADWAY IMPROVEMENT COST:	\$33,000.00
(96) TOTAL PROJECT COST:	\$490,000.00
(97) YEAR OF IMPROVEMENT COST ESTIMATE:	2020
INSPECTION DATES	
(90) DATE OF LAST REGULAR INSPECTION:	1/21/2020
(91) REGULAR INSPECTION FREQUENCY (MONTHS):	24
(93b) DATE OF LAST UNDERWATER INSP (MO/YR):	N/A
(92b) UNDERWATER INSP FREQUENCY (MONTHS):	
(93c) DATE OF SPECIAL INSPECTION (MO/YR):	N/A
(92c) SPECIAL INSP_FREQUENCY (MONTHS):	N

PRODUCED PURSUANT TO PUBLIC RECORDS REQUEST This document is covered by 23 USC §409 and its production pursuant to a public document records request does not waive the provisions of §409

(40) NAVIGATION HORZ CLEARANCE: PUBLICATION DATE	N/A
(116) LIFT BRIDGE VERT CLEARANCE:	N/A
(39) NAVIGATION VERTICAL CLEARANCE:	N/A
(38) NAV CONTROL: NO NAVI	IGATION CONTROL (S
(56) MIN HORZ UNDERCLR ON LEFT:	NOT APPLICABLE (S
(55b) MIN HORZ UNDERCLR ON RIGHT:	NOT APPLICABLE (9
	VAY OR RAILROAD (S
(54b) MIN VERTICAL UNDERCLEARANCE:	NOT APPLICABLE (S
(54a) VERT UNDERCLR: NOT A HIGHV	VAY OR RAILROAD
(47) MIN HORIZONTAL CLEARANCE ON ROADW	/AY: 21.7 FT ^{(§}
(520) MIN VERTICAL CLEARANCE OVER RD:	
(35) BRIDGE FLARE:	NO FLARE (S
(34) BRIDGE SKEW:	0 DEGREES
(33) BRIDGE MEDIAN:	NO MEDIAN
(32) APPROACH ROADWAY (W/ SHLDS) WIDTH:	22.0 FT
(52) BRIDGE OUT TO OUT WIDTH:	23 FT
(51) BRIDGE CURB TO CURB WIDTH:	21.7 FI
(50b) RIGHT SIDEWALK WIDTH:	0.0 FI (*
(50a) LEFT SIDEWALK WIDTH:	0.0 FT
(49) TOTAL BRIDGE LENGTH:	21.0 FT
(48) MAXIMUM SPAN LENGTH:	19.0 FT
GEOMETRIC DATA	(6
(28b) NUMBER OF LANES UNDER THE BRIDGE:	0 (6
(28a) NUMBER OF LANES CARRIED BY BRIDGE	
(42b) UNDER BRIDGE:	WATERWAY (4
(100) YEAR THE BRIDGE WAS REHABILITATED. (42a) SERVICE ON BRIDGE:	HIGHWAY
(27) YEAR THE BRIDGE WAS BUILT: (106) YEAR THE BRIDGE WAS REHABILITATED:	V i
(27) YEAR THE BRIDGE WAS BUILT:	1970 V
,	-
B) TYPE MEMBRANE: C) TYPE PROTECTION:	
A) TYPE OF SURFACE:	ASPHALT (NONE (
(108) TYPE OF WEARING SURFACE AND DECK	
(46) NUMBER OF APPROACH SPANS:	0
(45) NUMBER OF MAIN SPANS:	1
(43a) MAIN SPAN MATERIAL: STEEL (44a) APPR SPAN MATERIAL: NOT APPLICABL	(5
BRIDGE TYPE AND MATER	
(99) BORDER BRIDGE NUMBER:	
(98a) BORDER BRIDGE STATE CODE:	N/A (2
	9.65003 DEGREES (*
(16a,b) LATITUDE: N 3	5.74019 DEGREES (*
IDENTIFICATION -	
LOCATION: 5.5 MI N. OF SR 87	
CROSSING: BRANCH OF CANE CRE	EK
ROAD NAME: LYNN SPUR RD.	
FIPS CODE: 00000	
BRIDGE OWNER: LAUDERDALE COUNTY	
BRIDGE ID NUMBER: 490A0480003	

19-Mar-20



SPECIAL CASE: 0 COUNTY SEQUENCE: 1

LOG MILE: 0.63

SUFFICIENCY RATING: 28.3

- CLASSIFICATION -

CLASSII ICATION		
(112) MEETS NBIS BRIDGE LENGTH:	YES	
04) NATIONAL HIGHWAY SYSTEM: NOT A NHS ROUTE		
26) FUNCTIONAL CLASS: LOCAL RURAL ROAD		
(101) PARALLEL BRIDGE: NO PARAL	LEL BRIDGE	
(102) TRAFFIC DIR: 2-W	AY TRAFFIC	
(103) TEMPORARY BRIDGE: NOT A	APPLICABLE	
(110) NATIONAL TRUCK ROUTE: NOT ON TRUC	K NETWORK	
(37) HISTORICAL CLASS: HISTORICAL SIGNIFICAN	CE HAS	
NOT BEEN DETERMINED		
CONDITION RATINGS		
(58) DECK:	6	
(59) SUPERSTRUCTURE:	6	
(60) SUBSTRUCTURE:	5	
(61) STREAM CHANNEL AND CHANNEL PROTECTION:	6	
(62) CULVERT CONDITION (IF APPLICABLE):	Ν	
DESIGN LOAD AND WEIGHT POSTIN	G ———	
WEIGHT POSTING (2 AXLE VEHICLES):	5 TONS	
WEIGHT POSTING (3 OR MORE AXLES):	5 TONS	
(70) BRIDGE POSTING CODE:	3	
(41) WT POSTING STATUS: WEIGHT POSTED	5	
	_	
(67) STRUCTURAL EVALUATION:	3	
(68) DECK GEOMETRY:	4	
(69) UNDERCLEARANCE RATING:	N	
(71) WATERWAY ADEQUACY:	6	
(72) APPROACH ROADWAY ALIGNMENT:	8	
(36) TRAFFIC SAFETY FEATURES:	0000	
(113) SCOUR CONDITION RATING:	5	
RECOMMENDED IMPROVEMENTS		
(75) TYPE OF WORK: BRIDGE WIDENING (NO DECH NEEDED)	(REPAIRS	
(76) LENGTH OF BRIDGE IMPROVEMENT:	21 FT	
(94) BRIDGE IMPROVEMENT COST:	\$55,000.00	
(95) ROADWAY IMPROVEMENT COST:	\$6,000.00	
(96) TOTAL PROJECT COST:	\$83,000.00	
(97) YEAR OF IMPROVEMENT COST ESTIMATE:	2020	
INSPECTION DATES		
(90) DATE OF LAST REGULAR INSPECTION:	1/21/2020	
(91) REGULAR INSPECTION FREQUENCY (MONTHS):	24	
(93b) DATE OF LAST UNDERWATER INSP (MO/YR):	N/A	
(92b) UNDERWATER INSP FREQUENCY (MONTHS):	N	
(93c) DATE OF SPECIAL INSPECTION (MO/YR):	N/A	
(92c) SPECIAL INSP FREQUENCY (MONTHS):	N	

PRODUCED PURSUANT TO PUBLIC RECORDS REQUEST This document is covered by 23 USC §409 and its production pursuant to a public document records request does not waive the provisions of §409

NATIONAL BRIDGE INVENTOR TENNESSEE INVENTORY AND APPRAIS	
BRIDGE ID NUMBER: 490A0480005	COUNTY: LAUDERDALE
BRIDGE OWNER: LAUDERDALE COUNTY	ROUTE: 0A048
FIPS CODE: 00000	SPECIAL CASE: 0
ROAD NAME: LYNN SPUR RD.	COUNTY SEQUENCE: 1
CROSSING: CANE CREEK	LOG MILE: 1.67
LOCATION: 2.5 MI NORTH OF SR 87	SUFFICIENCY RATING: 90.6
IDENTIFICATION	CLASSIFICATION
(16a,b) LATITUDE: N 35.73272 DEGREES	(112) MEETS NBIS BRIDGE LENGTH: YES
(17a,b) LONGITUDE: W 89.64322 DEGREES	(104) NATIONAL HIGHWAY SYSTEM: NOT A NHS ROUTE
(98a) BORDER BRIDGE STATE CODE: N/A	(26) FUNCTIONAL CLASS: LOCAL RURAL ROAD
(98b) PERCENT SHARE: N/A	(101) PARALLEL BRIDGE: NO PARALLEL BRIDGE
(99) BORDER BRIDGE NUMBER: NOT APPLICABLE	(102) TRAFFIC DIR: 2-WAY TRAFFIC
BRIDGE TYPE AND MATERIAL	(103) TEMPORARY BRIDGE: NOT APPLICABLE
(43a) MAIN SPAN MATERIAL: PRESTRESSED CONCRETE CONTINUOUS	 (110) NATIONAL TRUCK ROUTE: NOT ON TRUCK NETWORK (37) HISTORICAL CLASS: BRIDGE IS NOT ELIGIBLE FOR THE NATIONAL REGISTER
(44a) APPR SPAN MATERIAL: NOT APPLICABLE	
(45) NUMBER OF MAIN SPANS: 3 (46) NUMBER OF APPROACH SPANS: 0	(58) DECK: 7
(107) TYPE OF DECK: CONCRETE PRECAST PANELS	(59) SUPERSTRUCTURE: 7
(108) TYPE OF WEARING SURFACE AND DECK PROTECTION:	(60) SUBSTRUCTURE: 6
A) TYPE OF SURFACE: MONOLITHIC CONCRETE	(61) STREAM CHANNEL AND CHANNEL PROTECTION: 5
B) TYPE MEMBRANE: NONE	(62) CULVERT CONDITION (IF APPLICABLE): N
C) TYPE PROTECTION: EPOXY COATED REINFORCING	DESIGN LOAD AND WEIGHT POSTING
AGE AND SERVICE	(31) DESIGN LOADING: HS-20-44
(27) YEAR THE BRIDGE WAS BUILT: 1990	WEIGHT POSTING (2 AXLE VEHICLES): ALL LEGAL LOADS
(106) YEAR THE BRIDGE WAS BOILT. (106) YEAR THE BRIDGE WAS REHABILITATED: N/A	WEIGHT POSTING (3 OR MORE AXLES): ALL LEGAL LOADS
(42a) SERVICE ON BRIDGE: HIGHWAY	(70) BRIDGE POSTING CODE: 5
(42b) UNDER BRIDGE: WATERWAY	(41) WT POSTING STATUS: OPEN
(28a) NUMBER OF LANES CARRIED BY BRIDGE: 2	APPRAISAL
(28b) NUMBER OF LANES UNDER THE BRIDGE: 0	(67) STRUCTURAL EVALUATION: 6
GEOMETRIC DATA	(68) DECK GEOMETRY: 5
(48) MAXIMUM SPAN LENGTH: 61.0 FT	(69) UNDERCLEARANCE RATING: N
(49) TOTAL BRIDGE LENGTH: 181.1 FT	(71) WATERWAY ADEQUACY: 7
(50a) LEFT SIDEWALK WIDTH: 0.0 FT	(72) APPROACH ROADWAY ALIGNMENT: 8
(50b) RIGHT SIDEWALK WIDTH: 0.0 FT	(36) TRAFFIC SAFETY FEATURES: 0000 (113) SCOUR CONDITION RATING: 8
(51) BRIDGE CURB TO CURB WIDTH: 24 FT	
(52) BRIDGE OUT TO OUT WIDTH: 26.2 FT	
(32) APPROACH ROADWAY (W/ SHLDS) WIDTH: 25.9 FT	(75) TYPE OF WORK: NOT APPLICABLE (76) LENGTH OF BRIDGE IMPROVEMENT: N/A
(33) BRIDGE MEDIAN: NO MEDIAN	(94) BRIDGE IMPROVEMENT COST:
(34) BRIDGE SKEW: 10 DEGREES	(95) ROADWAY IMPROVEMENT COST:
(35) BRIDGE FLARE: NO FLARE	(96) TOTAL PROJECT COST:
(520) MIN VERTICAL CLEARANCE OVER RD: NO RESTRICTION (47) MIN HORIZONTAL CLEARANCE ON ROADWAY: 24.0 FT	(97) YEAR OF IMPROVEMENT COST ESTIMATE:
(47) MIN HORIZONTAL CLEARANCE ON ROADWAT. 24.0 FT	INSPECTION DATES
(54b) MIN VERTICAL UNDERCLEARANCE: NOT APPLICABLE	(90) DATE OF LAST REGULAR INSPECTION: 1/21/2020
(55a) HORZ UNDERCLR: NOT A HIGHWAY OR RAILROAD	(91) REGULAR INSPECTION FREQUENCY (MONTHS): 24
(55b) MIN HORZ UNDERCLR ON RIGHT: NOT APPLICABLE	(93b) DATE OF LAST UNDERWATER INSP (MO/YR): N/A
(56) MIN HORZ UNDERCLR ON LEFT: NOT APPLICABLE	(92b) UNDERWATER INSP FREQUENCY (MONTHS):
NAVIGATION DATA	(93c) DATE OF SPECIAL INSPECTION (MO/YR): N/A
(38) NAV CONTROL: NO NAVIGATION CONTROL	(92c) SPECIAL INSP FREQUENCY (MONTHS): N
(39) NAVIGATION VERTICAL CLEARANCE: N/A	PRODUCED PURSUANT TO
(116) LIFT BRIDGE VERT CLEARANCE: N/A	PUBLIC RECORDS REQUEST
(40) NAVIGATION HORZ CLEARANCE: N/A	This document is covered by 23 USC §409
PUBLICATION DATE	and its production pursuant to a public document records request does not

NATIONAL BRIDGE INVENTOR TENNESSEE INVENTORY AND APPRAIS	
BRIDGE ID NUMBER: 490A0480007 BRIDGE OWNER: LAUDERDALE COUNTY FIPS CODE: 00000 ROAD NAME: JUNIUS LEE RD. CROSSING: BRANCH OF CANE CREEK LOCATION: 1.3 MI. N. OF SR 87	COUNTY: LAUDERDALE ROUTE: 0A048 SPECIAL CASE: 0 COUNTY SEQUENCE: 1 LOG MILE: 2.69 SUFFICIENCY RATING: 99,9
IDENTIFICATION (16a,b) LATITUDE: N 35.71989 DEGREES (17a,b) LONGITUDE: W 89.64814 DEGREES (98a) BORDER BRIDGE STATE CODE: N/A (98b) PERCENT SHARE: N/A (99) BORDER BRIDGE NUMBER: NOT APPLICABLE BRIDGE TYPE AND MATERIAL (43a) MAIN SPAN MATERIAL: (44a) APPR SPAN MATERIAL: NOT APPLICABLE	CLASSIFICATION (112) MEETS NBIS BRIDGE LENGTH: YES (104) NATIONAL HIGHWAY SYSTEM: NOT A NHS ROUTE (26) FUNCTIONAL CLASS: LOCAL RURAL ROAD (101) PARALLEL BRIDGE: NO PARALLEL BRIDGE (102) TRAFFIC DIR: 2-WAY TRAFFIC (103) TEMPORARY BRIDGE: NOT APPLICABLE (110) NATIONAL TRUCK ROUTE: NOT ON TRUCK NETWORK (37) HISTORICAL CLASS: HISTORICAL SIGNIFICANCE HAS NOT BEEN DETERMINED
(45) NUMBER OF MAIN SPANS:2(46) NUMBER OF APPROACH SPANS:0(107) TYPE OF DECK:CONCRETE CAST-IN-PLACE(108) TYPE OF WEARING SURFACE AND DECK PROTECTION:A) TYPE OF SURFACE:A) TYPE OF SURFACE:ASPHALTB) TYPE MEMBRANE:NONEC) TYPE PROTECTION:NONE	CONDITION RATINGS(58) DECK:N(59) SUPERSTRUCTURE:N(60) SUBSTRUCTURE:N(61) STREAM CHANNEL AND CHANNEL PROTECTION:6(62) CULVERT CONDITION (IF APPLICABLE):7DESIGN LOAD AND WEIGHT POSTING
AGE AND SERVICE (27) YEAR THE BRIDGE WAS BUILT: 2015 (106) YEAR THE BRIDGE WAS REHABILITATED: N/A (42a) SERVICE ON BRIDGE: HIGHWAY (42b) UNDER BRIDGE: WATERWAY (28a) NUMBER OF LANES CARRIED BY BRIDGE: 2 (28b) NUMBER OF LANES UNDER THE BRIDGE: 0	 (31) DESIGN LOADING: HS-20-44 WEIGHT POSTING (2 AXLE VEHICLES): WEIGHT POSTING (3 OR MORE AXLES): (70) BRIDGE POSTING CODE: 5 (41) WT POSTING STATUS: OPEN APPRAISAL (67) STRUCTURAL EVALUATION: 7
GEOMETRIC DATA	(68) DECK GEOMETRY: N
(48) MAXIMUM SPAN LENGTH: 16.0 FT (49) TOTAL BRIDGE LENGTH: 33.0 FT (50a) LEFT SIDEWALK WIDTH: 0.0 FT (50b) RIGHT SIDEWALK WIDTH: 0.0 FT (51) BRIDGE CURB TO CURB WIDTH: UNDER FILL	(69) UNDERCLEARANCE RATING:N(71) WATERWAY ADEQUACY:8(72) APPROACH ROADWAY ALIGNMENT:8(36) TRAFFIC SAFETY FEATURES:1011(113) SCOUR CONDITION RATING:8RECOMMENDED IMPROVEMENTS
(52) BRIDGE OUT TO OUT WIDTH:UNDER FILL(32) APPROACH ROADWAY (W/ SHLDS) WIDTH:24.0 FT(33) BRIDGE MEDIAN:NO MEDIAN(34) BRIDGE SKEW:30 DEGREES(35) BRIDGE FLARE:NO FLARE(520) MIN VERTICAL CLEARANCE OVER RD:NO RESTRICTION(47) MIN HORIZONTAL CLEARANCE ON ROADWAY:26.9 FT	 (75) TYPE OF WORK: NOT APPLICABLE (76) LENGTH OF BRIDGE IMPROVEMENT: N/A (94) BRIDGE IMPROVEMENT COST: (95) ROADWAY IMPROVEMENT COST: (96) TOTAL PROJECT COST: (97) YEAR OF IMPROVEMENT COST ESTIMATE:
(54a) VERT UNDERCLR: NOT A HIGHWAY OR RAILROAD (54b) MIN VERTICAL UNDERCLEARANCE: NOT APPLICABLE (55a) HORZ UNDERCLR: NOT A HIGHWAY OR RAILROAD (55b) MIN HORZ UNDERCLR ON RIGHT: NOT APPLICABLE (56) MIN HORZ UNDERCLR ON LEFT: NOT APPLICABLE (56) MIN HORZ UNDERCLR ON LEFT: NOT APPLICABLE (57) NAVIGATION DATA NON NAVIGATION CONTROL	INSPECTION DATES(90) DATE OF LAST REGULAR INSPECTION:1/15/2020(91) REGULAR INSPECTION FREQUENCY (MONTHS):24(93b) DATE OF LAST UNDERWATER INSP (MO/YR):N/A(92b) UNDERWATER INSP FREQUENCY (MONTHS):N(93c) DATE OF SPECIAL INSPECTION (MO/YR):N/A(93c) SPECIAL INSP. EPECULENCY (MONTHS):N

(38) NAV CONTROL: NO NAVIGATION CONTROL (39) NAVIGATION VERTICAL CLEARANCE: N/A (116) LIFT BRIDGE VERT CLEARANCE: N/A (40) NAVIGATION HORZ CLEARANCE: N/A

PRODUCED PURSUANT TO PUBLIC RECORDS REQUEST This document is covered by 23 USC §409 and its production pursuant to a public document records request does not waive the provisions of §409

(92c) SPECIAL INSP FREQUENCY (MONTHS):

Ν

PUBLICATION DATE 19-Mar-20

NATIONAL BRIDGE INVENTO TENNESSEE INVENTORY AND APPRAI	TN	
BRIDGE ID NUMBER: 490A0530001	COUNTY: LAUDERDALE	
BRIDGE OWNER: LAUDERDALE COUNTY	ROUTE: 0A053	
FIPS CODE: 00000	SPECIAL CASE: 0	
ROAD NAME: BECTON WILLIAMS RD.	COUNTY SEQUENCE: 1	
CROSSING: BRANCH OF CANE CREEK	LOG MILE: 0.90	
LOCATION: 6 MI. W. OF RIPLEY	SUFFICIENCY RATING: 85.9	
(16a,b) LATITUDE: N 35.76014 DEGREES	(112) MEETS NBIS BRIDGE LENGTH: YES	
(17a,b) LONGITUDE: W 89.63531 DEGREES	(104) NATIONAL HIGHWAY SYSTEM: NOT A NHS ROUTE	
(98a) BORDER BRIDGE STATE CODE: N/A	(26) FUNCTIONAL CLASS: LOCAL RURAL ROAD	
(98b) PERCENT SHARE: N/A	(101) PARALLEL BRIDGE: NO PARALLEL BRIDGE	
(99) BORDER BRIDGE NUMBER: NOT APPLICABLE	(102) TRAFFIC DIR: 2-WAY TRAFFIC	
BRIDGE TYPE AND MATERIAL	(103) TEMPORARY BRIDGE: NOT APPLICABLE	
(43a) MAIN SPAN MATERIAL: CONCRETE CONTINUOUS	(110) NATIONAL TRUCK ROUTE: NOT ON TRUCK NETWORK	
(44a) APPR SPAN MATERIAL: NOT APPLICABLE	(37) HISTORICAL CLASS: HISTORICAL SIGNIFICANCE HAS NOT BEEN DETERMINED	
(45) NUMBER OF MAIN SPANS: 2	CONDITION RATINGS	
(46) NUMBER OF APPROACH SPANS: 0	(58) DECK: N	
(107) TYPE OF DECK: CONCRETE CAST-IN-PLACE	(59) SUPERSTRUCTURE: N	
(108) TYPE OF WEARING SURFACE AND DECK PROTECTION:	(60) SUBSTRUCTURE: N	
A) TYPE OF SURFACE: ASPHALT	(61) STREAM CHANNEL AND CHANNEL PROTECTION: 6	
B) TYPE MEMBRANE: NONE	(62) CULVERT CONDITION (IF APPLICABLE): 6	
C) TYPE PROTECTION: NONE	DESIGN LOAD AND WEIGHT POSTING	
AGE AND SERVICE	(31) DESIGN LOADING: HS-20-44	
(27) YEAR THE BRIDGE WAS BUILT: 1984	WEIGHT POSTING (2 AXLE VEHICLES): ALL LEGAL LOADS	
(106) YEAR THE BRIDGE WAS REHABILITATED: N/A	WEIGHT POSTING (3 OR MORE AXLES): ALL LEGAL LOADS	
(42a) SERVICE ON BRIDGE: HIGHWAY	(70) BRIDGE POSTING CODE: 5	
(42b) UNDER BRIDGE: WATERWAY	(41) WT POSTING STATUS: OPEN	
(28a) NUMBER OF LANES CARRIED BY BRIDGE: 2	APPRAISAL	
(28b) NUMBER OF LANES UNDER THE BRIDGE: 0	(67) STRUCTURAL EVALUATION: 6	
GEOMETRIC DATA	(68) DECK GEOMETRY: 4	
(48) MAXIMUM SPAN LENGTH: 15.1 FT	(69) UNDERCLEARANCE RATING: N	
(49) TOTAL BRIDGE LENGTH: 34.1 FT	(71) WATERWAY ADEQUACY: 6	
(50a) LEFT SIDEWALK WIDTH: 0.0 FT	(72) APPROACH ROADWAY ALIGNMENT: 8	
(50b) RIGHT SIDEWALK WIDTH: 0.0 FT	(36) TRAFFIC SAFETY FEATURES: 0000 (113) SCOUR CONDITION RATING: 8	
(51) BRIDGE CURB TO CURB WIDTH: 22.3 FT		
(52) BRIDGE OUT TO OUT WIDTH: 25.6 FT		
(32) APPROACH ROADWAY (W/ SHLDS) WIDTH: 25.9 FT	(75) TYPE OF WORK: NOT APPLICABLE	
(33) BRIDGE MEDIAN: NO MEDIAN	(76) LENGTH OF BRIDGE IMPROVEMENT: N/A	
(34) BRIDGE SKEW: 15 DEGREES	(94) BRIDGE IMPROVEMENT COST:	
(35) BRIDGE FLARE: NO FLARE	(95) ROADWAY IMPROVEMENT COST:	
(520) MIN VERTICAL CLEARANCE OVER RD: NO RESTRICTION	(96) TOTAL PROJECT COST:(97) YEAR OF IMPROVEMENT COST ESTIMATE:	
(47) MIN HORIZONTAL CLEARANCE ON ROADWAY: 22.0 FT		
(54a) VERT UNDERCLR: NOT A HIGHWAY OR RAILROAD		
(54b) MIN VERTICAL UNDERCLEARANCE: NOT APPLICABLE	(90) DATE OF LAST REGULAR INSPECTION: 1/21/2020	
	(91) REGULAR INSPECTION FREQUENCY (MONTHS): 24	
(55b) MIN HORZ UNDERCLR ON RIGHT: NOT APPLICABLE	(93b) DATE OF LAST UNDERWATER INSP (MO/YR): N/A	
(56) MIN HORZ UNDERCLR ON LEFT: NOT APPLICABLE	(92b) UNDERWATER INSP FREQUENCY (MONTHS): N	
	(93c) DATE OF SPECIAL INSPECTION (MO/YR): N/A	

NO NAVIGATION CONTROL (38) NAV CONTROL: (39) NAVIGATION VERTICAL CLEARANCE: N/A (116) LIFT BRIDGE VERT CLEARANCE: N/A (40) NAVIGATION HORZ CLEARANCE: N/A

PRODUCED PURSUANT TO PUBLIC RECORDS REQUEST This document is covered by 23 USC §409 and its production pursuant to a public document records request does not waive the provisions of §409

(92c) SPECIAL INSP FREQUENCY (MONTHS):

Ν

PUBLICATION DATE 19-Mar-20

	ONAL BRIDGE IN VENTORY AND A		AL REPORT TN DEPAR	T RTMENT ANSPORTATION
BRIDGE ID NUMBER: 490A0	530005		COUNTY: LA	UDERDALE
BRIDGE OWNER: LAUDI			ROUTE: 0A	
FIPS CODE: 00000			SPECIAL CASE: 0	
ROAD NAME: BECT	ON WILLIAMS RD.		COUNTY SEQUENCE: 1	
CROSSING: BRAN	СН		LOG MILE: 1.2	0
LOCATION: 6 MI. V	V. OF RIPLEY		SUFFICIENCY RATING: 99.	9
(16a,b) LATITUDE:	N 35.75578	DEGREES	(112) MEETS NBIS BRIDGE LENGTH:	YES
(17a,b) LONGITUDE:	W 89.63547	DEGREES	(104) NATIONAL HIGHWAY SYSTEM:	NOT A NHS ROUTE
(98a) BORDER BRIDGE STATE	CODE:	N/A	(26) FUNCTIONAL CLASS:	OCAL RURAL ROAD
(98b) PERCENT SHARE:		N/A	(101) PARALLEL BRIDGE: NO	PARALLEL BRIDGE
(99) BORDER BRIDGE NUMBE	R: NOT AP	PLICABLE	(102) TRAFFIC DIR:	2-WAY TRAFFIC
BRIDGE TYPI	E AND MATERIAL —		(103) TEMPORARY BRIDGE:	NOT APPLICABLE
(43a) MAIN SPAN MATERIAL:				N TRUCK NETWORK
(44a) APPR SPAN MATERIAL:			(37) HISTORICAL CLASS: BRIDGE IS NOT E NATIONAL REGIS	
	.	1	CONDITION RATINGS	
(45) NUMBER OF MAIN SPANS (46) NUMBER OF APPROACH		0	(58) DECK:	Ν
(107) TYPE OF DECK:	CONCRETE CAST		(59) SUPERSTRUCTURE:	Ν
(108) TYPE OF WEARING SUR		-	(60) SUBSTRUCTURE:	Ν
A) TYPE OF SURFACE:	MONOLITHIC C		(61) STREAM CHANNEL AND CHANNEL PROTE	CTION: 7
B) TYPE MEMBRANE:	MONOEITINO O	NONE	(62) CULVERT CONDITION (IF APPLICABLE):	7
C) TYPE PROTECTION:	EPOXY COATED REIN	-	DESIGN LOAD AND WEIGHT P	
AGE A			(31) DESIGN LOADING: OT	HER OR UNKNOWN
(27) YEAR THE BRIDGE WAS		2002	WEIGHT POSTING (2 AXLE VEHICLES):	ALL LEGAL LOADS
(106) YEAR THE BRIDGE WAS		2002 N/A	WEIGHT POSTING (3 OR MORE AXLES):	ALL LEGAL LOADS
(42a) SERVICE ON BRIDGE:		HIGHWAY	(70) BRIDGE POSTING CODE:	5
(42b) UNDER BRIDGE:		ATERWAY	(41) WT POSTING STATUS: OPEN	
(28a) NUMBER OF LANES CAP		2	APPRAISAL	
(28b) NUMBER OF LANES UNI	DER THE BRIDGE:	0	(67) STRUCTURAL EVALUATION:	7
GEOM			(68) DECK GEOMETRY:	6
(48) MAXIMUM SPAN LENGTH	:	38.1 FT	(69) UNDERCLEARANCE RATING:	N
(49) TOTAL BRIDGE LENGTH:		38.1 FT	(71) WATERWAY ADEQUACY:	6
(50a) LEFT SIDEWALK WIDTH		0.0 FT	(72) APPROACH ROADWAY ALIGNMENT:	8
(50b) RIGHT SIDEWALK WIDTH	4:	0.0 FT		1011
(51) BRIDGE CURB TO CURB	WIDTH:	27.9 FT	(113) SCOUR CONDITION RATING:	8
(52) BRIDGE OUT TO OUT WIE	DTH:	33.5 FT	RECOMMENDED IMPROVEM	
(32) APPROACH ROADWAY (V	V/ SHLDS) WIDTH:	27.9 FT	(75) TYPE OF WORK: NOT APPLICABLE	
(33) BRIDGE MEDIAN:	N	O MEDIAN	(76) LENGTH OF BRIDGE IMPROVEMENT:	N/A
(34) BRIDGE SKEW:	45	DEGREES	(94) BRIDGE IMPROVEMENT COST:	
(35) BRIDGE FLARE:	I	NO FLARE	(95) ROADWAY IMPROVEMENT COST:	
(520) MIN VERTICAL CLEARAN		TRICTION	(96) TOTAL PROJECT COST:	E .
(47) MIN HORIZONTAL CLEAR		27.9 FT		
(54a) VERT UNDERCLR:				
(54b) MIN VERTICAL UNDERC			(90) DATE OF LAST REGULAR INSPECTION:	1/16/2020
			(91) REGULAR INSPECTION FREQUENCY (MON	
(55b) MIN HORZ UNDERCLR C			(93b) DATE OF LAST UNDERWATER INSP (MO/	
(56) MIN HORZ UNDERCLR C		PLICABLE	(92b) UNDERWATER INSP FREQUENCY (MONT (93c) DATE OF SPECIAL INSPECTION (MO/YR):	· · · · · · · · · · · · · · · · · · ·
(38) NAV CONTROL:	ATION DATA		(93c) DATE OF SPECIAL INSPECTION (MO/TR). (92c) SPECIAL INSP FREQUENCY (MONTHS):	N/A N
				IN

N/A

N/A

N/A

PRODUCED PURSUANT TO PUBLIC RECORDS REQUEST This document is covered by 23 USC §409 and its production pursuant to a public document records request does not waive the provisions of §409

PUBLICATION DATE 19-Mar-20

(39) NAVIGATION VERTICAL CLEARANCE:

(116) LIFT BRIDGE VERT CLEARANCE:

(40) NAVIGATION HORZ CLEARANCE:

NATIONAL BRIDGE INVENTOR TENNESSEE INVENTORY AND APPRAIS	TN
BRIDGE ID NUMBER: 490A0530003	COUNTY: LAUDERDALE
BRIDGE OWNER: LAUDERDALE COUNTY	ROUTE: 0A053
FIPS CODE: 00000	SPECIAL CASE: 0
ROAD NAME: WADE HUNTER RD.	COUNTY SEQUENCE: 1
CROSSING: CANE CREEK	LOG MILE: 2.72
LOCATION: 5 MI. W. OF RIPLEY	SUFFICIENCY RATING: 80.5
IDENTIFICATION	CLASSIFICATION
(16a,b) LATITUDE: N 35.74231 DEGREES	(112) MEETS NBIS BRIDGE LENGTH: YES
(17a,b) LONGITUDE: W 89.62481 DEGREES	(104) NATIONAL HIGHWAY SYSTEM: NOT A NHS ROUTE
(98a) BORDER BRIDGE STATE CODE: N/A	(26) FUNCTIONAL CLASS: LOCAL RURAL ROAD
(98b) PERCENT SHARE: N/A	(101) PARALLEL BRIDGE: NO PARALLEL BRIDGE
(99) BORDER BRIDGE NUMBER: NOT APPLICABLE	(102) TRAFFIC DIR: 2-WAY TRAFFIC
BRIDGE TYPE AND MATERIAL	(103) TEMPORARY BRIDGE: NOT APPLICABLE
(43a) MAIN SPAN MATERIAL: PRESTRESSED CONCRETE	(110) NATIONAL TRUCK ROUTE: NOT ON TRUCK NETWORK
CONTINUOUS	(37) HISTORICAL CLASS: HISTORICAL SIGNIFICANCE HAS NOT BEEN DETERMINED
(44a) APPR SPAN MATERIAL: NOT APPLICABLE	
(45) NUMBER OF MAIN SPANS: 4	(58) DECK: 7
(46) NUMBER OF APPROACH SPANS: 0	(59) SUPERSTRUCTURE: 6
(107) TYPE OF DECK: CONCRETE PRECAST PANELS	(60) SUBSTRUCTURE: 7
(108) TYPE OF WEARING SURFACE AND DECK PROTECTION:	(61) STREAM CHANNEL AND CHANNEL PROTECTION: 6
A) TYPE OF SURFACE: MONOLITHIC CONCRETE	(62) CULVERT CONDITION (IF APPLICABLE):
B) TYPE MEMBRANE: NONE	DESIGN LOAD AND WEIGHT POSTING
C) TYPE PROTECTION: NONE	
AGE AND SERVICE	(31) DESIGN LOADING: H-20-44
(27) YEAR THE BRIDGE WAS BUILT: 1984	WEIGHT POSTING (2 AXLE VEHICLES): ALL LEGAL LOADS
(106) YEAR THE BRIDGE WAS REHABILITATED: N/A	WEIGHT POSTING (3 OR MORE AXLES): ALL LEGAL LOADS
(42a) SERVICE ON BRIDGE: HIGHWAY	(70) BRIDGE POSTING CODE: 5
(42b) UNDER BRIDGE: WATERWAY	
(28a) NUMBER OF LANES CARRIED BY BRIDGE: 2	APPRAISAL
(28b) NUMBER OF LANES UNDER THE BRIDGE: 0	(67) STRUCTURAL EVALUATION: 6
GEOMETRIC DATA	(68) DECK GEOMETRY: 5
(48) MAXIMUM SPAN LENGTH: 77.1 FT	(69) UNDERCLEARANCE RATING: N
(49) TOTAL BRIDGE LENGTH: 229.0 FT	(71) WATERWAY ADEQUACY: 8
(50a) LEFT SIDEWALK WIDTH: 0.0 FT	(72) APPROACH ROADWAY ALIGNMENT: 6
(50b) RIGHT SIDEWALK WIDTH: 0.0 FT	(36) TRAFFIC SAFETY FEATURES: 0000
(51) BRIDGE CURB TO CURB WIDTH: 24 FT	(113) SCOUR CONDITION RATING: 8
(52) BRIDGE OUT TO OUT WIDTH: 27.6 FT	RECOMMENDED IMPROVEMENTS
(32) APPROACH ROADWAY (W/ SHLDS) WIDTH: 25.9 FT	(75) TYPE OF WORK: NOT APPLICABLE
(33) BRIDGE MEDIAN: NO MEDIAN	(76) LENGTH OF BRIDGE IMPROVEMENT: N/A
(34) BRIDGE SKEW: 15 DEGREES	(94) BRIDGE IMPROVEMENT COST:
(35) BRIDGE FLARE: NO FLARE	(95) ROADWAY IMPROVEMENT COST:
(520) MIN VERTICAL CLEARANCE OVER RD: NO RESTRICTION	(96) TOTAL PROJECT COST:
(47) MIN HORIZONTAL CLEARANCE ON ROADWAY: 24.0 FT	(97) YEAR OF IMPROVEMENT COST ESTIMATE:
(54a) VERT UNDERCLR: NOT A HIGHWAY OR RAILROAD	INSPECTION DATES
(54b) MIN VERTICAL UNDERCLEARANCE: NOT APPLICABLE	(90) DATE OF LAST REGULAR INSPECTION: 1/21/2020
(55a) HORZ UNDERCLR: NOT A HIGHWAY OR RAILROAD	(91) REGULAR INSPECTION FREQUENCY (MONTHS): 24
(55b) MIN HORZ UNDERCLR ON RIGHT: NOT APPLICABLE	(93b) DATE OF LAST UNDERWATER INSP (MO/YR): N/A
(56) MIN HORZ UNDERCLR ON LEFT: NOT APPLICABLE	(92b) UNDERWATER INSP FREQUENCY (MONTHS): N
NAVIGATION DATA	(93c) DATE OF SPECIAL INSPECTION (MO/YR): N/A
(38) NAV CONTROL: NO NAVIGATION CONTROL	(92c) SPECIAL INSP FREQUENCY (MONTHS): N
(39) NAVIGATION VERTICAL CLEARANCE: N/A	PRODUCED PURSUANT TO
(116) LIFT BRIDGE VERT CLEARANCE: N/A	PUBLIC RECORDS REQUEST
(40) NAVIGATION HORZ CLEARANCE: N/A	This document is covered by 23 USC §409
PUBLICATION DATE	and its production pursuant to a public

PUBLICATION DATE 19-Mar-20 PUBLIC RECORDS REQUEST This document is covered by 23 USC §40 and its production pursuant to a public document records request does not waive the provisions of §409

NATIONAL BRIDGE INVENTOR TENNESSEE INVENTORY AND APPRAIS	TN
BRIDGE ID NUMBER: 490A0550003	COUNTY: LAUDERDALE
BRIDGE OWNER: LAUDERDALE COUNTY	ROUTE: 0A055
FIPS CODE: 00000	SPECIAL CASE: 0
ROAD NAME: PARIS RD.	COUNTY SEQUENCE: 1
CROSSING: CANE CREEK	LOG MILE: 0.76
LOCATION: 4 MI. W. OF RIPLEY	SUFFICIENCY RATING: 96.4
	CLASSIFICATION
(16a,b) LATITUDE: N 35.74875 DEGREES	(112) MEETS NBIS BRIDGE LENGTH: YES
(17a,b) LONGITUDE: W 89.60917 DEGREES	(104) NATIONAL HIGHWAY SYSTEM: NOT A NHS ROUTE
(174,5) LONGTODE: W 89.00917 DEGREES (98a) BORDER BRIDGE STATE CODE: N/A	(26) FUNCTIONAL CLASS: LOCAL RURAL ROAD
(98b) PERCENT SHARE: N/A	(101) PARALLEL BRIDGE: NO PARALLEL BRIDGE
(99) BORDER BRIDGE NUMBER: NOT APPLICABLE	(102) TRAFFIC DIR: 2-WAY TRAFFIC
	(102) TEMPORARY BRIDGE: NOT APPLICABLE
BRIDGE TYPE AND MATERIAL	(110) NATIONAL TRUCK ROUTE: NOT ON TRUCK NETWORK
(43a) MAIN SPAN MATERIAL: PRESTRESSED CONCRETE CONTINUOUS	(37) HISTORICAL CLASS: BRIDGE IS NOT ELIGIBLE FOR THE NATIONAL REGISTER
(44a) APPR SPAN MATERIAL: NOT APPLICABLE	CONDITION RATINGS
(45) NUMBER OF MAIN SPANS: 3 (46) NUMBER OF APPROACH SPANS: 0	(58) DECK: 7
	(59) SUPERSTRUCTURE: 6
(107) TYPE OF DECK: CONCRETE PRECAST PANELS (108) TYPE OF WEARING SURFACE AND DECK PROTECTION:	(60) SUBSTRUCTURE: 7
	(61) STREAM CHANNEL AND CHANNEL PROTECTION: 6
A) TYPE OF SURFACE: MONOLITHIC CONCRETE B) TYPE MEMBRANE: NONE	(62) CULVERT CONDITION (IF APPLICABLE):
C) TYPE PROTECTION: EPOXY COATED REINFORCING	DESIGN LOAD AND WEIGHT POSTING
,	(31) DESIGN LOADING: HS-20-44
AGE AND SERVICE	WEIGHT POSTING (2 AXLE VEHICLES): ALL LEGAL LOADS
(27) YEAR THE BRIDGE WAS BUILT: 1995	WEIGHT POSTING (3 OR MORE AXLES): ALL LEGAL LOADS
(106) YEAR THE BRIDGE WAS REHABILITATED: N/A	(70) BRIDGE POSTING CODE: 5
(42a) SERVICE ON BRIDGE: HIGHWAY	(41) WT POSTING STATUS: OPEN
(42b) UNDER BRIDGE: WATERWAY	APPRAISAL
(28a) NUMBER OF LANES CARRIED BY BRIDGE: 2	(67) STRUCTURAL EVALUATION: 6
(28b) NUMBER OF LANES UNDER THE BRIDGE: 0	(68) DECK GEOMETRY: 6
GEOMETRIC DATA	(69) UNDERCLEARANCE RATING:
(48) MAXIMUM SPAN LENGTH: 63.0 FT	(71) WATERWAY ADEQUACY: 8
(49) TOTAL BRIDGE LENGTH: 188.0 FT	(72) APPROACH ROADWAY ALIGNMENT: 6
(50a) LEFT SIDEWALK WIDTH: 0.0 FT	(36) TRAFFIC SAFETY FEATURES: 1000
(50b) RIGHT SIDEWALK WIDTH: 0.0 FT	(113) SCOUR CONDITION RATING: 8
(51) BRIDGE CURB TO CURB WIDTH: 27.9 FT	RECOMMENDED IMPROVEMENTS
(52) BRIDGE OUT TO OUT WIDTH: 29.9 FT	(75) TYPE OF WORK: NOT APPLICABLE
(32) APPROACH ROADWAY (W/ SHLDS) WIDTH: 29.9 FT	(76) LENGTH OF BRIDGE IMPROVEMENT: N/A
(33) BRIDGE MEDIAN:NO MEDIAN(34) BRIDGE SKEW:0 DEGREES	(94) BRIDGE IMPROVEMENT COST:
(35) BRIDGE FLARE: NO FLARE	(95) ROADWAY IMPROVEMENT COST:
(52) MIN VERTICAL CLEARANCE OVER RD: NO RESTRICTION	(96) TOTAL PROJECT COST:
(47) MIN HORIZONTAL CLEARANCE ON ROADWAY: 27.9 FT	(97) YEAR OF IMPROVEMENT COST ESTIMATE:
(54a) VERT UNDERCLR: NOT A HIGHWAY OR RAILROAD	INSPECTION DATES
(54b) MIN VERTICAL UNDERCLEARANCE: NOT APPLICABLE	(90) DATE OF LAST REGULAR INSPECTION: 1/21/2020
(55a) HORZ UNDERCLR: NOT A HIGHWAY OR RAILROAD	(91) REGULAR INSPECTION FREQUENCY (MONTHS): 24
(55b) MIN HORZ UNDERCLR ON RIGHT: NOT APPLICABLE	(93b) DATE OF LAST UNDERWATER INSP (MO/YR): N/A
(56) MIN HORZ UNDERCLR ON LEFT: NOT APPLICABLE	(92b) UNDERWATER INSP FREQUENCY (MONTHS):
	(93c) DATE OF SPECIAL INSPECTION (MO/YR): N/A
(38) NAV CONTROL: NO NAVIGATION CONTROL	(92c) SPECIAL INSP FREQUENCY (MONTHS): N
(39) NAVIGATION VERTICAL CLEARANCE: N/A	
(116) LIFT BRIDGE VERT CLEARANCE: N/A	PRODUCED PURSUANT TO PUBLIC RECORDS REQUEST
(40) NAVIGATION HORZ CLEARANCE: N/A	This document is covered by 23 USC §409
and its production pursuant to a public	
PUBLICATION DATE	document records request does not

NATIONAL BRIDGE INVENTOR TENNESSEE INVENTORY AND APPRAIS	TX
BRIDGE ID NUMBER: 490A0560001	COUNTY: LAUDERDALE
BRIDGE OWNER: LAUDERDALE COUNTY	ROUTE: 0A056
FIPS CODE: 00000	SPECIAL CASE: 0
ROAD NAME: BIZZELL LN.	COUNTY SEQUENCE: 1
CROSSING: BRANCH	LOG MILE: 0.50
LOCATION: 3 MI. W. OF RIPLEY	SUFFICIENCY RATING: 97.0
IDENTIFICATION	
(16a,b) LATITUDE: N 35.73997 DEGREES	(112) MEETS NBIS BRIDGE LENGTH: YES
(17a,b) LONGITUDE: W 89.61083 DEGREES	(104) NATIONAL HIGHWAY SYSTEM: NOT A NHS ROUTE
(98a) BORDER BRIDGE STATE CODE: N/A	(26) FUNCTIONAL CLASS: LOCAL RURAL ROAD
(98b) PERCENT SHARE: N/A	(101) PARALLEL BRIDGE: NO PARALLEL BRIDGE
(99) BORDER BRIDGE NUMBER: NOT APPLICABLE	(102) TRAFFIC DIR: 2-WAY TRAFFIC
BRIDGE TYPE AND MATERIAL	(103) TEMPORARY BRIDGE: NOT APPLICABLE
	(110) NATIONAL TRUCK ROUTE: NOT ON TRUCK NETWORK
(43a) MAIN SPAN MATERIAL: CONCRETE CONTINUOUS (44a) APPR SPAN MATERIAL: NOT APPLICABLE	(37) HISTORICAL CLASS: BRIDGE IS NOT ELIGIBLE FOR THE NATIONAL REGISTER
(45) NUMBER OF MAIN SPANS: 2	
(45) NUMBER OF APPROACH SPANS: 2 (46) NUMBER OF APPROACH SPANS: 0	(58) DECK: N
(107) TYPE OF DECK: CONCRETE CAST-IN-PLACE	(59) SUPERSTRUCTURE: N
(108) TYPE OF WEARING SURFACE AND DECK PROTECTION:	(60) SUBSTRUCTURE: N
A) TYPE OF SURFACE: ASPHALT	(61) STREAM CHANNEL AND CHANNEL PROTECTION: 7
B) TYPE MEMBRANE: NONE	(62) CULVERT CONDITION (IF APPLICABLE): 7
C) TYPE PROTECTION: EPOXY COATED REINFORCING	DESIGN LOAD AND WEIGHT POSTING
AGE AND SERVICE	(31) DESIGN LOADING: HS-20-44
(27) YEAR THE BRIDGE WAS BUILT: 1997	WEIGHT POSTING (2 AXLE VEHICLES): ALL LEGAL LOADS
(27) YEAR THE BRIDGE WAS BUILT. 1997 (106) YEAR THE BRIDGE WAS REHABILITATED: N/A	WEIGHT POSTING (3 OR MORE AXLES): ALL LEGAL LOADS
(42a) SERVICE ON BRIDGE: HIGHWAY	(70) BRIDGE POSTING CODE: 5
(42b) UNDER BRIDGE: WATERWAY	(41) WT POSTING STATUS: OPEN
(28a) NUMBER OF LANES CARRIED BY BRIDGE: 2	APPRAISAL
(28b) NUMBER OF LANES UNDER THE BRIDGE: 0	(67) STRUCTURAL EVALUATION: 7
GEOMETRIC DATA	(68) DECK GEOMETRY: 6
(48) MAXIMUM SPAN LENGTH: 12.1 FT	(69) UNDERCLEARANCE RATING: N
(49) TOTAL BRIDGE LENGTH: 26.9 FT	(71) WATERWAY ADEQUACY: 6
(50a) LEFT SIDEWALK WIDTH: 0.0 FT	(72) APPROACH ROADWAY ALIGNMENT: 6
(50b) RIGHT SIDEWALK WIDTH: 0.0 FT	(36) TRAFFIC SAFETY FEATURES: 0000
(51) BRIDGE CURB TO CURB WIDTH: 24 FT	(113) SCOUR CONDITION RATING: 8
(52) BRIDGE OUT TO OUT WIDTH: 29.2 FT	RECOMMENDED IMPROVEMENTS
(32) APPROACH ROADWAY (W/ SHLDS) WIDTH: 24.0 FT	(75) TYPE OF WORK: NOT APPLICABLE
(33) BRIDGE MEDIAN: NO MEDIAN	(76) LENGTH OF BRIDGE IMPROVEMENT: N/A
(34) BRIDGE SKEW: 15 DEGREES	(94) BRIDGE IMPROVEMENT COST:
(35) BRIDGE FLARE: NO FLARE	(95) ROADWAY IMPROVEMENT COST:
(520) MIN VERTICAL CLEARANCE OVER RD: NO RESTRICTION	(96) TOTAL PROJECT COST:
(47) MIN HORIZONTAL CLEARANCE ON ROADWAY: 24.0 FT	(97) YEAR OF IMPROVEMENT COST ESTIMATE:
(54a) VERT UNDERCLR: NOT A HIGHWAY OR RAILROAD	INSPECTION DATES
(54b) MIN VERTICAL UNDERCLEARANCE: NOT APPLICABLE	(90) DATE OF LAST REGULAR INSPECTION: 1/16/2020
(55a) HORZ UNDERCLR: NOT A HIGHWAY OR RAILROAD	(91) REGULAR INSPECTION FREQUENCY (MONTHS): 24
(55b) MIN HORZ UNDERCLR ON RIGHT: NOT APPLICABLE	(93b) DATE OF LAST UNDERWATER INSP (MO/YR): N/A
(56) MIN HORZ UNDERCLR ON LEFT: NOT APPLICABLE	(92b) UNDERWATER INSP FREQUENCY (MONTHS):
NAVIGATION DATA	(93c) DATE OF SPECIAL INSPECTION (MO/YR): N/A
(38) NAV CONTROL: NO NAVIGATION CONTROL	(92c) SPECIAL INSP FREQUENCY (MONTHS): N
(39) NAVIGATION VERTICAL CLEARANCE: N/A	PRODUCED PURSUANT TO
(116) LIFT BRIDGE VERT CLEARANCE: N/A	PUBLIC RECORDS REQUEST
(40) NAVIGATION HORZ CLEARANCE: N/A	This document is covered by 23 USC §409
PUBLICATION DATE	and its production pursuant to a public document records request does not

NATIONAL BRIDGE INVENTOR TENNESSEE INVENTORY AND APPRAIS	TN
BRIDGE ID NUMBER: 490A0610001	COUNTY: LAUDERDALE
BRIDGE OWNER: LAUDERDALE COUNTY	ROUTE: 0A061
FIPS CODE: 00000	SPECIAL CASE: 0
ROAD NAME: THUMB RD.	COUNTY SEQUENCE: 1
CROSSING: BRANCH	LOG MILE: 1.09
LOCATION: 2 MI. W. OF HENNING	SUFFICIENCY RATING: 86.0
(16a,b) LATITUDE: N 35.68847 DEGREES	(112) MEETS NBIS BRIDGE LENGTH: YES
(17a,b) LONGITUDE: W 89.59175 DEGREES	(104) NATIONAL HIGHWAY SYSTEM: NOT A NHS ROUTE
(98a) BORDER BRIDGE STATE CODE: N/A	(26) FUNCTIONAL CLASS: LOCAL RURAL ROAD
(98b) PERCENT SHARE: N/A	(101) PARALLEL BRIDGE: NO PARALLEL BRIDGE
(99) BORDER BRIDGE NUMBER: NOT APPLICABLE	(102) TRAFFIC DIR: 2-WAY TRAFFIC
	(103) TEMPORARY BRIDGE: NOT APPLICABLE
BRIDGE TYPE AND MATERIAL	(110) NATIONAL TRUCK ROUTE: NOT ON TRUCK NETWORK
(43a) MAIN SPAN MATERIAL: CONCRETE CONTINUOUS (44a) APPR SPAN MATERIAL: NOT APPLICABLE	(37) HISTORICAL CLASS: HISTORICAL SIGNIFICANCE HAS NOT BEEN DETERMINED
(45) NUMBER OF MAIN SPANS: 3	CONDITION RATINGS
(46) NUMBER OF APPROACH SPANS: 0	(58) DECK: N
(107) TYPE OF DECK: CONCRETE CAST-IN-PLACE	(59) SUPERSTRUCTURE: N
(108) TYPE OF WEARING SURFACE AND DECK PROTECTION:	(60) SUBSTRUCTURE: N
A) TYPE OF SURFACE: ASPHALT	(61) STREAM CHANNEL AND CHANNEL PROTECTION: 5
B) TYPE MEMBRANE: NONE	(62) CULVERT CONDITION (IF APPLICABLE): 5
C) TYPE PROTECTION: NONE	DESIGN LOAD AND WEIGHT POSTING
AGE AND SERVICE	(31) DESIGN LOADING: HS-20-44
(27) YEAR THE BRIDGE WAS BUILT: 1984	WEIGHT POSTING (2 AXLE VEHICLES): ALL LEGAL LOADS
(106) YEAR THE BRIDGE WAS BOILT. 1964 (106) YEAR THE BRIDGE WAS REHABILITATED: N/A	WEIGHT POSTING (3 OR MORE AXLES): ALL LEGAL LOADS
(42a) SERVICE ON BRIDGE: HIGHWAY	(70) BRIDGE POSTING CODE: 5
(42a) SERVICE ON BRIDGE: HIGHWAT	(41) WT POSTING STATUS: OPEN
(28a) NUMBER OF LANES CARRIED BY BRIDGE: 2	APPRAISAL
(28b) NUMBER OF LANES UNDER THE BRIDGE: 0	(67) STRUCTURAL EVALUATION: 5
GEOMETRIC DATA	(68) DECK GEOMETRY: 6
(48) MAXIMUM SPAN LENGTH: 15.1 FT	(69) UNDERCLEARANCE RATING: N
(49) TOTAL BRIDGE LENGTH: 50.9 FT	(71) WATERWAY ADEQUACY: 6
(50a) LEFT SIDEWALK WIDTH: 0.0 FT	(72) APPROACH ROADWAY ALIGNMENT: 6
(50b) RIGHT SIDEWALK WIDTH: 0.0 FT	(36) TRAFFIC SAFETY FEATURES: 0000
(51) BRIDGE CURB TO CURB WIDTH: 29.9 FT	(113) SCOUR CONDITION RATING: 8
(52) BRIDGE OUT TO OUT WIDTH: 34.4 FT	RECOMMENDED IMPROVEMENTS
(32) APPROACH ROADWAY (W/ SHLDS) WIDTH: 25.9 FT	(75) TYPE OF WORK: NOT APPLICABLE
(33) BRIDGE MEDIAN: NO MEDIAN	(76) LENGTH OF BRIDGE IMPROVEMENT: N/A
(34) BRIDGE SKEW: 15 DEGREES	(94) BRIDGE IMPROVEMENT COST:
(35) BRIDGE FLARE: NO FLARE	(95) ROADWAY IMPROVEMENT COST:
(520) MIN VERTICAL CLEARANCE OVER RD: NO RESTRICTION	(96) TOTAL PROJECT COST:
(47) MIN HORIZONTAL CLEARANCE ON ROADWAY: 29.9 FT	(97) YEAR OF IMPROVEMENT COST ESTIMATE:
(54a) VERT UNDERCLR: NOT A HIGHWAY OR RAILROAD	INSPECTION DATES
(54b) MIN VERTICAL UNDERCLEARANCE: NOT APPLICABLE	(90) DATE OF LAST REGULAR INSPECTION: 1/16/2020
(55a) HORZ UNDERCLR: NOT A HIGHWAY OR RAILROAD	(91) REGULAR INSPECTION FREQUENCY (MONTHS): 24
(55b) MIN HORZ UNDERCLR ON RIGHT: NOT APPLICABLE	(93b) DATE OF LAST UNDERWATER INSP (MO/YR): N/A
(56) MIN HORZ UNDERCLR ON LEFT: NOT APPLICABLE	(92b) UNDERWATER INSP FREQUENCY (MONTHS): N
	(93c) DATE OF SPECIAL INSPECTION (MO/YR): N/A
(38) NAV CONTROL: NO NAVIGATION CONTROL	(92c) SPECIAL INSP FREQUENCY (MONTHS): N
(39) NAVIGATION VERTICAL CLEARANCE: N/A	PRODUCED PURSUANT TO
(116) LIFT BRIDGE VERT CLEARANCE:N/A(40) NAVIGATION HORZ CLEARANCE:N/A	PUBLIC RECORDS REQUEST
(40) NAVIGATION HORZ CLEARANCE: N/A	This document is covered by 23 USC §409
PUBLICATION DATE	and its production pursuant to a public document records request does not

NATIONAL BRIDGE INVENTOR TENNESSEE INVENTORY AND APPRAIS	TN
BRIDGE ID NUMBER: 490A0640001 BRIDGE OWNER: LAUDERDALE COUNTY FIPS CODE: 00000 ROAD NAME: FAYE BARFIELD RD.	COUNTY: LAUDERDALE ROUTE: 0A064 SPECIAL CASE: 0 COUNTY SEQUENCE: 1
CROSSING: BRANCH OF HATCHIE RIVER Location: 2 MI. N. OF Henning	LOG MILE: 0.72 SUFFICIENCY RATING: 99.0
IDENTIFICATION	CLASSIFICATION
N 35.69578 DEGREES (17a,b) LONGITUDE: W 89.59100 DEGREES (98a) BORDER BRIDGE STATE CODE: V N/A (98b) PERCENT SHARE: V N/A	(112) MEETS NBIS BRIDGE LENGTH:YES(104) NATIONAL HIGHWAY SYSTEM:NOT A NHS ROUTE(26) FUNCTIONAL CLASS:LOCAL RURAL ROAD(101) PARALLEL BRIDGE:NO PARALLEL BRIDGE
(99) BORDER BRIDGE NUMBER: NOT APPLICABLE BRIDGE TYPE AND MATERIAL (43a) MAIN SPAN MATERIAL: (43a) MAIN SPAN MATERIAL: PRESTRESSED CONCRETE (44a) APPR SPAN MATERIAL: NOT APPLICABLE	(102) TRAFFIC DIR:2-WAY TRAFFIC(103) TEMPORARY BRIDGE:NOT APPLICABLE(110) NATIONAL TRUCK ROUTE:NOT ON TRUCK NETWORK(37) HISTORICAL CLASS:HISTORICAL SIGNIFICANCE HAS NOT BEEN DETERMINED
(45) NUMBER OF MAIN SPANS: 1	CONDITION RATINGS
(46) NUMBER OF APPROACH SPANS: 0 (107) TYPE OF DECK: CONCRETE CAST-IN-PLACE (108) TYPE OF WEARING SURFACE AND DECK PROTECTION:	(58) DECK: 7 (59) SUPERSTRUCTURE: 8 (60) SUBSTRUCTURE: 8
A) TYPE OF SURFACE: MONOLITHIC CONCRETE B) TYPE MEMBRANE: NONE	(61) STREAM CHANNEL AND CHANNEL PROTECTION:6(62) CULVERT CONDITION (IF APPLICABLE):N
C) TYPE PROTECTION: NONE	DESIGN LOAD AND WEIGHT POSTING
AGE AND SERVICE	(31) DESIGN LOADING: HL-93
(27) YEAR THE BRIDGE WAS BUILT: 2019 (106) YEAR THE BRIDGE WAS REHABILITATED: N/A (42a) SERVICE ON BRIDGE: HIGHWAY	WEIGHT POSTING (2 AXLE VEHICLES):ALL LEGAL LOADSWEIGHT POSTING (3 OR MORE AXLES):ALL LEGAL LOADS(70) BRIDGE POSTING CODE:5(41) WT POSTING STATUS:OPEN
(42b) UNDER BRIDGE: WATERWAY (28a) NUMBER OF LANES CARRIED BY BRIDGE: 2	APPRAISAL
(28b) NUMBER OF LANES UNDER THE BRIDGE: 0	(67) STRUCTURAL EVALUATION: 8
GEOMETRIC DATA	(68) DECK GEOMETRY: 6
(48) MAXIMUM SPAN LENGTH: 60.0 FT (49) TOTAL BRIDGE LENGTH: 60.0 FT	(69) UNDERCLEARANCE RATING:N(71) WATERWAY ADEQUACY:8(72) APPROACH ROADWAY ALIGNMENT:8
(50a) LEFT SIDEWALK WIDTH: 0.0 FT (50b) RIGHT SIDEWALK WIDTH: 0.0 FT	(12) AIT ROACH ROADWAT ALIONMENT:8(36) TRAFFIC SAFETY FEATURES:1001(113) SCOUR CONDITION RATING:8
(51) BRIDGE CURB TO CURB WIDTH: 25.9 FT	
(52) BRIDGE OUT TO OUT WIDTH: 28.5 FT (32) APPROACH ROADWAY (W/ SHLDS) WIDTH: 25.9 FT	(75) TYPE OF WORK: NOT APPLICABLE
(32) AFTROACHTROADWAT (W) CHEBO) WIDTH.23.5 FT(33) BRIDGE MEDIAN:NO MEDIAN(34) BRIDGE SKEW:0 DEGREES	 (76) LENGTH OF BRIDGE IMPROVEMENT: N/A (94) BRIDGE IMPROVEMENT COST: N/A
(35) BRIDGE FLARE: NO FLARE	(95) ROADWAY IMPROVEMENT COST:
(520) MIN VERTICAL CLEARANCE OVER RD: NO RESTRICTION (47) MIN HORIZONTAL CLEARANCE ON ROADWAY: 25.9 FT	(96) TOTAL PROJECT COST:(97) YEAR OF IMPROVEMENT COST ESTIMATE:
(54a) VERT UNDERCLR: NOT A HIGHWAY OR RAILROAD	INSPECTION DATES
(54b) MIN VERTICAL UNDERCLEARANCE: NOT APPLICABLE	(90) DATE OF LAST REGULAR INSPECTION: 1/16/2020

NOT A HIGHWAY OR RAILROAD

NO NAVIGATION CONTROL

NOT APPLICABLE

NOT APPLICABLE

N/A

N/A

N/A

1/16/2020	(90) DATE OF LAST REGULAR INSPECTION:
24	(91) REGULAR INSPECTION FREQUENCY (MONTHS):
N/A	(93b) DATE OF LAST UNDERWATER INSP (MO/YR):
N	(92b) UNDERWATER INSP FREQUENCY (MONTHS):
N/A	(93c) DATE OF SPECIAL INSPECTION (MO/YR):
N	(92c) SPECIAL INSP FREQUENCY (MONTHS):

PRODUCED PURSUANT TO PUBLIC RECORDS REQUEST This document is covered by 23 USC §409 and its production pursuant to a public document records request does not waive the provisions of §409

PUBLICATION DATE 19-Mar-20

(55a) HORZ UNDERCLR:

(38) NAV CONTROL:

(55b) MIN HORZ UNDERCLR ON RIGHT:

(56) MIN HORZ UNDERCLR ON LEFT:


(116) LIFT BRIDGE VERT CLEARANCE:

(40) NAVIGATION HORZ CLEARANCE:

(39) NAVIGATION VERTICAL CLEARANCE:

- NAVIGATION DATA

BRIDGE ID NUMBER: 490A0650001 BRIDGE OWNER: LAUDERDALE COUNTY FIPS CODE: 00000 ROAD NAME: PATTON LN. CROSSING: BRANCH OF CANE CREEK LOCATION: 3.5 MI. W. OF RIPLEY IDENTIFICATION (16a,b) LATITUDE: Ν 35.73244 DEGREES (17a,b) LONGITUDE: w 89.60022 DEGREES (98a) BORDER BRIDGE STATE CODE: N/A (98b) PERCENT SHARE: N/A (99) BORDER BRIDGE NUMBER: NOT APPLICABLE BRIDGE TYPE AND MATERIAL (43a) MAIN SPAN MATERIAL: STEEL (44a) APPR SPAN MATERIAL: NOT APPLICABLE (45) NUMBER OF MAIN SPANS: 1 (46) NUMBER OF APPROACH SPANS: 0 (107) TYPE OF DECK: WOOD OR TIMBER (108) TYPE OF WEARING SURFACE AND DECK PROTECTION: ASPHALT A) TYPE OF SURFACE: **B) TYPE MEMBRANE:** NONE NONE C) TYPE PROTECTION: AGE AND SERVICE (27) YEAR THE BRIDGE WAS BUILT: 1975 (106) YEAR THE BRIDGE WAS REHABILITATED: N/A (42a) SERVICE ON BRIDGE: HIGHWAY WATERWAY (42b) UNDER BRIDGE: (28a) NUMBER OF LANES CARRIED BY BRIDGE: 2 (28b) NUMBER OF LANES UNDER THE BRIDGE: 0 GEOMETRIC DATA -(48) MAXIMUM SPAN LENGTH: 30.8 FT (49) TOTAL BRIDGE LENGTH: 30.8 FT (50a) LEFT SIDEWALK WIDTH: 0.0 FT (50b) RIGHT SIDEWALK WIDTH: 00 FT (51) BRIDGE CURB TO CURB WIDTH: 23 FT (52) BRIDGE OUT TO OUT WIDTH: 24 FT (32) APPROACH ROADWAY (W/ SHLDS) WIDTH: 25.9 FT (33) BRIDGE MEDIAN: NO MEDIAN (34) BRIDGE SKEW: 0 DEGREES (35) BRIDGE FLARE: **NO FLARE** (520) MIN VERTICAL CLEARANCE OVER RD: NO RESTRICTION (47) MIN HORIZONTAL CLEARANCE ON ROADWAY: 23.0 FT (54a) VERT UNDERCLR: NOT A HIGHWAY OR RAILROAD (54b) MIN VERTICAL UNDERCLEARANCE: NOT APPLICABLE (55a) HORZ UNDERCLR: NOT A HIGHWAY OR RAILROAD (55b) MIN HORZ UNDERCLR ON RIGHT: NOT APPLICABLE (56) MIN HORZ UNDERCLR ON LEFT: NOT APPLICABLE NAVIGATION DATA (38) NAV CONTROL: **NO NAVIGATION CONTROL** (39) NAVIGATION VERTICAL CLEARANCE: N/A (116) LIFT BRIDGE VERT CLEARANCE: N/A (40) NAVIGATION HORZ CLEARANCE: N/A



ROUTE: 0A065

SPECIAL CASE: 0

COUNTY SEQUENCE: 1

LOG MILE: 0.11

SUFFICIENCY RATING: 28.3

- CLASSIFICATION

(112) MEETS NBIS BRIDGE LENGTH: YES (104) NATIONAL HIGHWAY SYSTEM: NOT A NHS ROUTE (26) FUNCTIONAL CLASS: LOCAL RURAL ROAD (101) PARALLEL BRIDGE: NO PARALLEL BRIDGE (102) TRAFFIC DIR: 2-WAY TRAFFIC (103) TEMPORARY BRIDGE: NOT A PPLICABLE (110) NATIONAL TRUCK ROUTE: NOT ON TRUCK NETWORK (37) HISTORICAL CLASS: HISTORICAL SIGNIFICANCE HAS NOT BEEN DETERMINED		
••••••••		
	4	
(59) SUPERSTRUCTURE:	6	
(60) SUBSTRUCTURE:	6	
(61) STREAM CHANNEL AND CHANNEL PROTECTION:	6 N	
(62) CULVERT CONDITION (IF APPLICABLE):		
DESIGN LOAD AND WEIGHT POSTING		
WEIGHT POSTING (2 AXLE VEHICLES):	5 TONS	
WEIGHT POSTING (3 OR MORE AXLES):	5 TONS	
(70) BRIDGE POSTING CODE:(41) WT POSTING STATUS: CLOSED	3	
(67) STRUCTURAL EVALUATION:	0	
(68) DECK GEOMETRY:	0	
(69) UNDERCLEARANCE RATING:	N	
	6	
(72) APPROACH ROADWAY ALIGNMENT:	6	
	0000	
(113) SCOUR CONDITION RATING:	5	
RECOMMENDED IMPROVEMENTS		
(75) TYPE OF WORK: BRIDGE REPLACEMENT		
(76) LENGTH OF BRIDGE IMPROVEMENT:	52.8 FT	
(94) BRIDGE IMPROVEMENT COST:	\$332,000.00	
(95) ROADWAY IMPROVEMENT COST:	\$34,000.00	
(96) TOTAL PROJECT COST:	\$499,000.00	
(97) YEAR OF IMPROVEMENT COST ESTIMATE:	2020	
INSPECTION DATES		
(90) DATE OF LAST REGULAR INSPECTION:	1/16/2020	
(91) REGULAR INSPECTION FREQUENCY (MONTHS):	24	
(93b) DATE OF LAST UNDERWATER INSP (MO/YR):	N/A	
(92b) UNDERWATER INSP FREQUENCY (MONTHS):	Ν	
(93c) DATE OF SPECIAL INSPECTION (MO/YR):	N/A	
(92c) SPECIAL INSP FREQUENCY (MONTHS):	N	

PRODUCED PURSUANT TO PUBLIC RECORDS REQUEST This document is covered by 23 USC §409 and its production pursuant to a public document records request does not waive the provisions of §409

PUBLICATION DATE 19-Mar-20

NATIONAL BRIDGE INVENTOR TENNESSEE INVENTORY AND APPRAIS	TN	
BRIDGE ID NUMBER: 490A0700001	COUNTY: LAUDERDALE	
BRIDGE OWNER: LAUDERDALE COUNTY	ROUTE: 0A070	
FIPS CODE: 00000	SPECIAL CASE: 0	
ROAD NAME: GRIMES STORE RD.	COUNTY SEQUENCE: 1	
CROSSING: CANE CREEK	LOG MILE: 0.96	
LOCATION: 6 MI. W. OF RIPLEY	SUFFICIENCY RATING: 70.9	
IDENTIFICATION		
(16a,b) LATITUDE: N 35.75286 DEGREES	(112) MEETS NBIS BRIDGE LENGTH: YES	
(17a,b) LONGITUDE: W 89.58853 DEGREES	(104) NATIONAL HIGHWAY SYSTEM: NOT A NHS ROUTE	
(98a) BORDER BRIDGE STATE CODE: N/A	(26) FUNCTIONAL CLASS: LOCAL RURAL ROAD	
(98b) PERCENT SHARE: N/A	(101) PARALLEL BRIDGE: NO PARALLEL BRIDGE	
(99) BORDER BRIDGE NUMBER: NOT APPLICABLE	(102) TRAFFIC DIR: 2-WAY TRAFFIC	
BRIDGE TYPE AND MATERIAL	(103) TEMPORARY BRIDGE: NOT APPLICABLE	
	(110) NATIONAL TRUCK ROUTE: NOT ON TRUCK NETWORK	
(43a) MAIN SPAN MATERIAL: PRESTRESSED CONCRETE CONTINUOUS (37) HISTORICAL CLASS: HISTORICAL SIGNIFICANCE HAS		
(44a) APPR SPAN MATERIAL: NOT APPLICABLE		
(45) NUMBER OF MAIN SPANS: 3	(58) DECK: 7	
(46) NUMBER OF APPROACH SPANS: 0	(59) SUPERSTRUCTURE: 6	
(107) TYPE OF DECK: CONCRETE PRECAST PANELS	(60) SUBSTRUCTURE: 7	
(108) TYPE OF WEARING SURFACE AND DECK PROTECTION:	(61) STREAM CHANNEL AND CHANNEL PROTECTION: 6	
A) TYPE OF SURFACE: MONOLITHIC CONCRETE	(62) CULVERT CONDITION (IF APPLICABLE):	
B) TYPE MEMBRANE: NONE	DESIGN LOAD AND WEIGHT POSTING	
AGE AND SERVICE (31) DESIGN LOADING: HS-20-44 WEIGHT POSTING (2 AXLE VEHICLES): ALL LEGAL LOADS		
(27) YEAR THE BRIDGE WAS BUILT: 1992	WEIGHT POSTING (2 PALE VEHICLES): ALL LEGAL LOADS	
(106) YEAR THE BRIDGE WAS REHABILITATED: N/A	(70) BRIDGE POSTING CODE: 5	
(42a) SERVICE ON BRIDGE: HIGHWAY	(41) WT POSTING STATUS: OPEN	
(42b) UNDER BRIDGE: WATERWAY	APPRAISAL	
(28a) NUMBER OF LANES CARRIED BY BRIDGE: 2	(67) STRUCTURAL EVALUATION: 6	
(28b) NUMBER OF LANES UNDER THE BRIDGE: 0	(68) DECK GEOMETRY: 5	
GEOMETRIC DATA	(69) UNDERCLEARANCE RATING: N	
(48) MAXIMUM SPAN LENGTH: 69.9 FT	(71) WATERWAY ADEQUACY: 7	
(49) TOTAL BRIDGE LENGTH: 169.9 FT	(72) APPROACH ROADWAY ALIGNMENT: 8	
(50a) LEFT SIDEWALK WIDTH: 0.0 FT	(36) TRAFFIC SAFETY FEATURES: 1000	
(50b) RIGHT SIDEWALK WIDTH: 0.0 FT	(113) SCOUR CONDITION RATING: 8	
(51) BRIDGE CURB TO CURB WIDTH: 24 FT		
(52) BRIDGE OUT TO OUT WIDTH: 26.2 FT (32) APPROACH ROADWAY (W/ SHLDS) WIDTH: 27.9 FT		
(32) AT ROACH ROADWAT (W. SHEDS) WIDTH. 221.9 TT	(76) LENGTH OF BRIDGE IMPROVEMENT: 169.9 FT	
(34) BRIDGE SKEW: 5 DEGREES	(94) BRIDGE IMPROVEMENT COST: \$783,000.00	
(35) BRIDGE FLARE: NO FLARE	(95) ROADWAY IMPROVEMENT COST: \$79,000.00	
(520) MIN VERTICAL CLEARANCE OVER RD: NO RESTRICTION	(96) TOTAL PROJECT COST: \$1,175,000.00	
(47) MIN HORIZONTAL CLEARANCE ON ROADWAY: 24.0 FT	(97) YEAR OF IMPROVEMENT COST ESTIMATE: 2018	
(54a) VERT UNDERCLR: NOT A HIGHWAY OR RAILROAD	INSPECTION DATES	
(54b) MIN VERTICAL UNDERCLEARANCE: NOT APPLICABLE	(90) DATE OF LAST REGULAR INSPECTION: 1/21/2020	
(55a) HORZ UNDERCLR: NOT A HIGHWAY OR RAILROAD	(91) REGULAR INSPECTION FREQUENCY (MONTHS): 24	
(55b) MIN HORZ UNDERCLR ON RIGHT: NOT APPLICABLE	(93b) DATE OF LAST UNDERWATER INSP (MO/YR): N/A	
(56) MIN HORZ UNDERCLR ON LEFT: NOT APPLICABLE	(92b) UNDERWATER INSP FREQUENCY (MONTHS): N	
NAVIGATION DATA	(93c) DATE OF SPECIAL INSPECTION (MO/YR): N/A	
(38) NAV CONTROL: NO NAVIGATION CONTROL	(92c) SPECIAL INSP FREQUENCY (MONTHS): N	
(39) NAVIGATION VERTICAL CLEARANCE: N/A	PRODUCED PURSUANT TO	
(116) LIFT BRIDGE VERT CLEARANCE: N/A	PUBLIC RECORDS REQUEST	
(40) NAVIGATION HORZ CLEARANCE: N/A This document is covered by 23 USC \$409		
	PUBLICATION DATE and its production pursuant to a public	

PUBLICATION DATE 19-Mar-20 and its production pursuant to a public document records request does not waive the provisions of \$409

NATIONAL BRIDGE INVENTOR	TX	
TENNESSEE INVENTORY AND APPRAIS	SAL REPORT DEPARTMENT OF TRANSPORTATION	
BRIDGE ID NUMBER: 490A0790001 BRIDGE OWNER: LAUDERDALE COUNTY FIPS CODE: 00000	COUNTY: LAUDERDALE ROUTE: 0A079 SPECIAL CASE: 0	
ROAD NAME: BARLOW RD.	COUNTY SEQUENCE: 1	
CROSSING: BRANCH	LOG MILE: 2.17	
LOCATION: 1 MI. N. OF RIPLEY	SUFFICIENCY RATING: 96.4	
IDENTIFICATION	CLASSIFICATION	
(16a,b) LATITUDE: N 35.77092 DEGREES	(112) MEETS NBIS BRIDGE LENGTH: YES	
(17a,b) LONGITUDE: W 89.54647 DEGREES	(104) NATIONAL HIGHWAY SYSTEM: NOT A NHS ROUTE	
(98a) BORDER BRIDGE STATE CODE: N/A	(26) FUNCTIONAL CLASS: LOCAL RURAL ROAD	
(98b) PERCENT SHARE: N/A	(101) PARALLEL BRIDGE: NO PARALLEL BRIDGE	
(99) BORDER BRIDGE NUMBER: NOT APPLICABLE	(102) TRAFFIC DIR: 2-WAY TRAFFIC	
BRIDGE TYPE AND MATERIAL	(103) TEMPORARY BRIDGE: NOT APPLICABLE	
(43a) MAIN SPAN MATERIAL: CONCRETE CONTINUOUS (44a) APPR SPAN MATERIAL: NOT APPLICABLE (110) NATIONAL TRUCK ROUTE: NOT ON TRUCK NETWORK (37) HISTORICAL CLASS: HISTORICAL SIGNIFICANCE HAS NOT BEEN DETERMINED		
	CONDITION RATINGS	
(45) NUMBER OF MAIN SPANS: 2	(58) DECK: N	
(46) NUMBER OF APPROACH SPANS: 0 (107) TYPE OF DECK: NOT APPLICABLE	(59) SUPERSTRUCTURE:	
(108) TYPE OF WEARING SURFACE AND DECK PROTECTION:	(60) SUBSTRUCTURE: N	
A) TYPE OF SURFACE: NOT APPLICABLE	(61) STREAM CHANNEL AND CHANNEL PROTECTION: 6	
B) TYPE MEMBRANE: NOT APPLICABLE	(62) CULVERT CONDITION (IF APPLICABLE): 6	
C) TYPE PROTECTION: NOT APPLICABLE	DESIGN LOAD AND WEIGHT POSTING	
AGE AND SERVICE	(31) DESIGN LOADING: HS-20-44	
(27) YEAR THE BRIDGE WAS BUILT: 1984	WEIGHT POSTING (2 AXLE VEHICLES): ALL LEGAL LOADS	
(106) YEAR THE BRIDGE WAS BOILT. (106) YEAR THE BRIDGE WAS BOILT. (106) YEAR THE BRIDGE WAS REHABILITATED: N/A	WEIGHT POSTING (3 OR MORE AXLES): ALL LEGAL LOADS	
(42a) SERVICE ON BRIDGE: HIGHWAY	(70) BRIDGE POSTING CODE: 5	
(42b) UNDER BRIDGE: WATERWAY	(41) WT POSTING STATUS: OPEN	
(28a) NUMBER OF LANES CARRIED BY BRIDGE: 2	APPRAISAL	
(28b) NUMBER OF LANES UNDER THE BRIDGE: 0	(67) STRUCTURAL EVALUATION: 6	
GEOMETRIC DATA	(68) DECK GEOMETRY: N	
(48) MAXIMUM SPAN LENGTH: 15.1 FT	(69) UNDERCLEARANCE RATING: N (71) WATERWAY ADEQUACY: 7	
(49) TOTAL BRIDGE LENGTH: 33.1 FT	(72) APPROACH ROADWAY ALIGNMENT: 6	
(50a) LEFT SIDEWALK WIDTH: 0.0 FT	(36) TRAFFIC SAFETY FEATURES: 0000	
(50b) RIGHT SIDEWALK WIDTH: 0.0 FT	(113) SCOUR CONDITION RATING: 8	
(51) BRIDGE CURB TO CURB WIDTH: UNDER FILL	RECOMMENDED IMPROVEMENTS	
(52) BRIDGE OUT TO OUT WIDTH: UNDER FILL (32) APPROACH ROADWAY (W/ SHLDS) WIDTH: 25.9 FT	(75) TYPE OF WORK: NOT APPLICABLE	
(33) BRIDGE MEDIAN: NO MEDIAN	(76) LENGTH OF BRIDGE IMPROVEMENT: N/A	
(34) BRIDGE SKEW: 0 DEGREES	(94) BRIDGE IMPROVEMENT COST:	
(35) BRIDGE FLARE: NO FLARE	(95) ROADWAY IMPROVEMENT COST:	
(520) MIN VERTICAL CLEARANCE OVER RD: NO RESTRICTION	(96) TOTAL PROJECT COST:	
(47) MIN HORIZONTAL CLEARANCE ON ROADWAY: 27.2 FT	(97) YEAR OF IMPROVEMENT COST ESTIMATE:	
(54a) VERT UNDERCLR: NOT A HIGHWAY OR RAILROAD	INSPECTION DATES	
(54b) MIN VERTICAL UNDERCLEARANCE: NOT APPLICABLE	(90) DATE OF LAST REGULAR INSPECTION: 1/9/2020	
(55a) HORZ UNDERCLR: NOT A HIGHWAY OR RAILROAD	(91) REGULAR INSPECTION FREQUENCY (MONTHS): 24	
(55b) MIN HORZ UNDERCLR ON RIGHT: NOT APPLICABLE	(93b) DATE OF LAST UNDERWATER INSP (MO/YR): N/A	
(56) MIN HORZ UNDERCLR ON LEFT: NOT APPLICABLE	(92b) UNDERWATER INSP FREQUENCY (MONTHS): N	
(38) NAV CONTROL: NO NAVIGATION CONTROL	(93c) DATE OF SPECIAL INSPECTION (MO/YR): N/A (92c) SPECIAL INSP FREQUENCY (MONTHS): N	
(39) NAVIGATION VERTICAL CLEARANCE: N/A		
(116) LET BRIDGE VERT CLEARANCE N/A PRODUCED PURSUANT TO		
(40) NAVIGATION HORZ CLEARANCE: N/A PUBLIC RECORDS REQUEST This document is covered by 23 USC \$409		
PUBLICATION DATE	and its production pursuant to a public	

PUBLICATION DATE 19-Mar-20 This document is covered by 23 USC §4 and its production pursuant to a public document records request does not waive the provisions of §409

BRIDGE ID NUMBER: 490A0810005 BRIDGE OWNER: LAUDERDALE COUNTY FIPS CODE: 00000 ROAD NAME: CHISHOLM LAKE RD. CROSSING: BRANCH LOCATION: 2 MI. N. OF RIPLEY IDENTIFICATION (16a,b) LATITUDE: Ν 35.78067 DEGREES (17a,b) LONGITUDE: w 89.54639 DEGREES (98a) BORDER BRIDGE STATE CODE: N/A (98b) PERCENT SHARE: N/A (99) BORDER BRIDGE NUMBER: NOT APPLICABLE BRIDGE TYPE AND MATERIAL (43a) MAIN SPAN MATERIAL: STEEL (44a) APPR SPAN MATERIAL: NOT APPLICABLE (45) NUMBER OF MAIN SPANS: 1 (46) NUMBER OF APPROACH SPANS: 0 (107) TYPE OF DECK: WOOD OR TIMBER (108) TYPE OF WEARING SURFACE AND DECK PROTECTION: ASPHALT A) TYPE OF SURFACE: **B) TYPE MEMBRANE:** NONE NONE C) TYPE PROTECTION: — AGE AND SERVICE (27) YEAR THE BRIDGE WAS BUILT: 1975 (106) YEAR THE BRIDGE WAS REHABILITATED: N/A (42a) SERVICE ON BRIDGE: HIGHWAY WATERWAY (42b) UNDER BRIDGE: (28a) NUMBER OF LANES CARRIED BY BRIDGE: 2 (28b) NUMBER OF LANES UNDER THE BRIDGE: 0 GEOMETRIC DATA -(48) MAXIMUM SPAN LENGTH: 20.0 FT (49) TOTAL BRIDGE LENGTH: 21.0 FT (50a) LEFT SIDEWALK WIDTH: 0.0 FT (50b) RIGHT SIDEWALK WIDTH: 00 FT (51) BRIDGE CURB TO CURB WIDTH: 23.3 FT (52) BRIDGE OUT TO OUT WIDTH: 24.6 FT (32) APPROACH ROADWAY (W/ SHLDS) WIDTH: 26.9 FT (33) BRIDGE MEDIAN: **NO MEDIAN** (34) BRIDGE SKEW: 0 DEGREES (35) BRIDGE FLARE: **NO FLARE** (520) MIN VERTICAL CLEARANCE OVER RD: NO RESTRICTION (47) MIN HORIZONTAL CLEARANCE ON ROADWAY: 23.0 FT (54a) VERT UNDERCLR: NOT A HIGHWAY OR RAILROAD (54b) MIN VERTICAL UNDERCLEARANCE: NOT APPLICABLE (55a) HORZ UNDERCLR: NOT A HIGHWAY OR RAILROAD (55b) MIN HORZ UNDERCLR ON RIGHT: NOT APPLICABLE (56) MIN HORZ UNDERCLR ON LEFT: NOT APPLICABLE NAVIGATION DATA -(38) NAV CONTROL: **NO NAVIGATION CONTROL** (39) NAVIGATION VERTICAL CLEARANCE: N/A (116) LIFT BRIDGE VERT CLEARANCE: N/A (40) NAVIGATION HORZ CLEARANCE: N/A



COUNTY: LAUDERDALE ROUTE: 0A081

SPECIAL CASE: 0

COUNTY SEQUENCE: 1

LOG MILE: 0.45

SUFFICIENCY RATING: 47.8

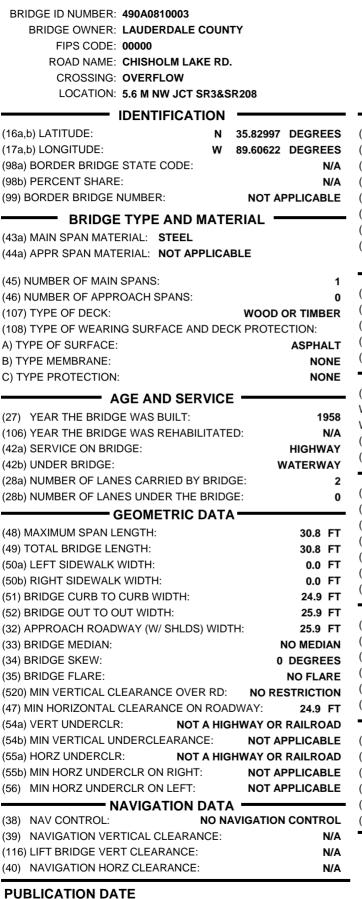
- CLASSIFICATION

CLASSII ICATION	
(112) MEETS NBIS BRIDGE LENGTH:	NO
(104) NATIONAL HIGHWAY SYSTEM: NOT A NHS ROUTE	
	JRAL ROAD
(101) PARALLEL BRIDGE: NO PARALL	EL BRIDGE
(102) TRAFFIC DIR: 2-WA	Y TRAFFIC
(103) TEMPORARY BRIDGE: NOT A	PPLICABLE
(110) NATIONAL TRUCK ROUTE: NOT ON TRUCK	NETWORK
(37) HISTORICAL CLASS: HISTORICAL SIGNIFICANC	E HAS
NOT BEEN DETERMINED	
CONDITION RATINGS	
(58) DECK:	6
(59) SUPERSTRUCTURE:	6
(60) SUBSTRUCTURE:	5
(61) STREAM CHANNEL AND CHANNEL PROTECTION:	6
(62) CULVERT CONDITION (IF APPLICABLE):	N
DESIGN LOAD AND WEIGHT POSTING	; ——
(31) DESIGN LOADING: OTHER OR	UNKNOWN
WEIGHT POSTING (2 AXLE VEHICLES):	10 TONS
WEIGHT POSTING (3 OR MORE AXLES):	18 TONS
(70) BRIDGE POSTING CODE:	4
(41) WT POSTING STATUS: WEIGHT POSTED	
APPRAISAL	
(67) STRUCTURAL EVALUATION:	4
(68) DECK GEOMETRY:	4
(69) UNDERCLEARANCE RATING:	N
(71) WATERWAY ADEQUACY:	6
(72) APPROACH ROADWAY ALIGNMENT:	8
(36) TRAFFIC SAFETY FEATURES:	0000
(113) SCOUR CONDITION RATING:	5
RECOMMENDED IMPROVEMENTS	-
(75) TYPE OF WORK: BRIDGE WIDENING (NO DECK	
(13) THE OF WORK. BRIDGE WIDENING (NO DECK NEEDED)	REFAIRS
(76) LENGTH OF BRIDGE IMPROVEMENT:	21 FT
(76) LENGTH OF BRIDGE IMPROVEMENT:(94) BRIDGE IMPROVEMENT COST:	21 FT \$57,000.00
(94) BRIDGE IMPROVEMENT COST:	\$57,000.00
(94) BRIDGE IMPROVEMENT COST:(95) ROADWAY IMPROVEMENT COST:	\$57,000.00 \$6,000.00
(94) BRIDGE IMPROVEMENT COST:(95) ROADWAY IMPROVEMENT COST:(96) TOTAL PROJECT COST:	\$57,000.00 \$6,000.00 \$86,000.00
 (94) BRIDGE IMPROVEMENT COST: (95) ROADWAY IMPROVEMENT COST: (96) TOTAL PROJECT COST: (97) YEAR OF IMPROVEMENT COST ESTIMATE: 	\$57,000.00 \$6,000.00 \$86,000.00
 (94) BRIDGE IMPROVEMENT COST: (95) ROADWAY IMPROVEMENT COST: (96) TOTAL PROJECT COST: (97) YEAR OF IMPROVEMENT COST ESTIMATE: INSPECTION DATES	\$57,000.00 \$6,000.00 \$86,000.00 2018
 (94) BRIDGE IMPROVEMENT COST: (95) ROADWAY IMPROVEMENT COST: (96) TOTAL PROJECT COST: (97) YEAR OF IMPROVEMENT COST ESTIMATE: INSPECTION DATES (90) DATE OF LAST REGULAR INSPECTION:	\$57,000.00 \$6,000.00 \$86,000.00 2018 1/9/2020
 (94) BRIDGE IMPROVEMENT COST: (95) ROADWAY IMPROVEMENT COST: (96) TOTAL PROJECT COST: (97) YEAR OF IMPROVEMENT COST ESTIMATE: INSPECTION DATES (90) DATE OF LAST REGULAR INSPECTION: (91) REGULAR INSPECTION FREQUENCY (MONTHS):	\$57,000.00 \$6,000.00 \$86,000.00 2018 1/9/2020 24
 (94) BRIDGE IMPROVEMENT COST: (95) ROADWAY IMPROVEMENT COST: (96) TOTAL PROJECT COST: (97) YEAR OF IMPROVEMENT COST ESTIMATE: INSPECTION DATES (90) DATE OF LAST REGULAR INSPECTION: (91) REGULAR INSPECTION FREQUENCY (MONTHS): (93b) DATE OF LAST UNDERWATER INSP (MO/YR): 	\$57,000.00 \$6,000.00 \$86,000.00 2018 1/9/2020 24 N/A
 (94) BRIDGE IMPROVEMENT COST: (95) ROADWAY IMPROVEMENT COST: (96) TOTAL PROJECT COST: (97) YEAR OF IMPROVEMENT COST ESTIMATE: INSPECTION DATES (90) DATE OF LAST REGULAR INSPECTION: (91) REGULAR INSPECTION FREQUENCY (MONTHS): (93b) DATE OF LAST UNDERWATER INSP (MO/YR): (92b) UNDERWATER INSP FREQUENCY (MONTHS): 	\$57,000.00 \$6,000.00 \$86,000.00 2018 1/9/2020 24 N/A N

PRODUCED PURSUANT TO PUBLIC RECORDS REQUEST This document is covered by 23 USC §409 and its production pursuant to a public document records request does not waive the provisions of §409

PUBLICATION DATE 19-Mar-20

NATIONAL BRIDGE INVENTOR TENNESSEE INVENTORY AND APPRAIS	TN	
BRIDGE ID NUMBER: 490A0810001	COUNTY: LAUDERDALE	
BRIDGE OWNER: LAUDERDALE COUNTY	ROUTE: 0A081	
FIPS CODE: 00000	SPECIAL CASE: 0	
ROAD NAME: CHISHOLM LAKE RD.	COUNTY SEQUENCE: 1	
CROSSING: COLD CREEK	LOG MILE: 4.64	
LOCATION: 5 MI N.W. OF RIPLEY	SUFFICIENCY RATING: 99.7	
IDENTIFICATION	CLASSIFICATION	
(16a,b) LATITUDE: N 35.81456 DEGREES	(112) MEETS NBIS BRIDGE LENGTH: YES	
(17a,b) LONGITUDE: W 89.59508 DEGREES	(104) NATIONAL HIGHWAY SYSTEM: NOT A NHS ROUTE	
(98a) BORDER BRIDGE STATE CODE: N/A	(26) FUNCTIONAL CLASS: LOCAL RURAL ROAD	
(98b) PERCENT SHARE: N/A	(101) PARALLEL BRIDGE: NO PARALLEL BRIDGE	
(99) BORDER BRIDGE NUMBER: NOT APPLICABLE	(102) TRAFFIC DIR: 2-WAY TRAFFIC	
BRIDGE TYPE AND MATERIAL	(103) TEMPORARY BRIDGE: NOT APPLICABLE	
(43a) MAIN SPAN MATERIAL: CONCRETE CONTINUOUS (44a) APPR SPAN MATERIAL: NOT APPLICABLE	 (110) NATIONAL TRUCK ROUTE: NOT ON TRUCK NETWORK (37) HISTORICAL CLASS: HISTORICAL SIGNIFICANCE HAS NOT BEEN DETERMINED 	
(45) NUMBER OF MAIN SPANS:3(46) NUMBER OF APPROACH SPANS:0	(58) DECK: N	
(107) TYPE OF DECK: CONCRETE CAST-IN-PLACE	(59) SUPERSTRUCTURE: N	
(108) TYPE OF WEARING SURFACE AND DECK PROTECTION:	(60) SUBSTRUCTURE: N	
A) TYPE OF SURFACE: MONOLITHIC CONCRETE	(61) STREAM CHANNEL AND CHANNEL PROTECTION: 6	
B) TYPE MEMBRANE: NONE	(62) CULVERT CONDITION (IF APPLICABLE): 6	
C) TYPE PROTECTION: EPOXY COATED REINFORCING	DESIGN LOAD AND WEIGHT POSTING	
AGE AND SERVICE	(31) DESIGN LOADING: HL-93	
	WEIGHT POSTING (2 AXLE VEHICLES): ALL LEGAL LOADS	
(27) YEAR THE BRIDGE WAS BUILT: 2016	WEIGHT POSTING (3 OR MORE AXLES): ALL LEGAL LOADS	
(106) YEAR THE BRIDGE WAS REHABILITATED:N/A(42a) SERVICE ON BRIDGE:HIGHWAY	(70) BRIDGE POSTING CODE: 5	
(42a) SERVICE ON BRIDGE. HIGHWAY	(41) WT POSTING STATUS: OPEN	
(28a) NUMBER OF LANES CARRIED BY BRIDGE: 2	APPRAISAL	
(28b) NUMBER OF LANES UNDER THE BRIDGE: 0	(67) STRUCTURAL EVALUATION: 6	
	(68) DECK GEOMETRY: N	
(48) MAXIMUM SPAN LENGTH: 18.0 FT	(69) UNDERCLEARANCE RATING: N	
(49) TOTAL BRIDGE LENGTH: 54.1 FT	(71) WATERWAY ADEQUACY: 7	
(50a) LEFT SIDEWALK WIDTH: 0.0 FT	(72) APPROACH ROADWAY ALIGNMENT: 6	
(50b) RIGHT SIDEWALK WIDTH: 0.0 FT	(36) TRAFFIC SAFETY FEATURES: 1011	
(51) BRIDGE CURB TO CURB WIDTH: UNDER FILL	(113) SCOUR CONDITION RATING: 5	
(52) BRIDGE OUT TO OUT WIDTH: UNDER FILL	RECOMMENDED IMPROVEMENTS	
(32) APPROACH ROADWAY (W/ SHLDS) WIDTH: 25.9 FT	(75) TYPE OF WORK: NOT APPLICABLE	
(33) BRIDGE MEDIAN: NO MEDIAN	(76) LENGTH OF BRIDGE IMPROVEMENT: N/A	
(34) BRIDGE SKEW: 0 DEGREES	(94) BRIDGE IMPROVEMENT COST:	
(35) BRIDGE FLARE: NO FLARE	(95) ROADWAY IMPROVEMENT COST:	
(520) MIN VERTICAL CLEARANCE OVER RD: NO RESTRICTION	(96) TOTAL PROJECT COST:	
(47) MIN HORIZONTAL CLEARANCE ON ROADWAY: 25.9 FT	(97) YEAR OF IMPROVEMENT COST ESTIMATE:	
(54a) VERT UNDERCLR: NOT A HIGHWAY OR RAILROAD	INSPECTION DATES	
(54b) MIN VERTICAL UNDERCLEARANCE: NOT APPLICABLE	(90) DATE OF LAST REGULAR INSPECTION: 1/9/2020	
(55a) HORZ UNDERCLR: NOT A HIGHWAY OR RAILROAD	(91) REGULAR INSPECTION FREQUENCY (MONTHS): 24	
(55b) MIN HORZ UNDERCLR ON RIGHT: NOT APPLICABLE	(93b) DATE OF LAST UNDERWATER INSP (MO/YR): N/A	
(56) MIN HORZ UNDERCLR ON LEFT: NOT APPLICABLE	(92b) UNDERWATER INSP FREQUENCY (MONTHS): N	
	(93c) DATE OF SPECIAL INSPECTION (MO/YR): N/A	
(38) NAV CONTROL: NO NAVIGATION CONTROL	(92c) SPECIAL INSP FREQUENCY (MONTHS): N	
(39) NAVIGATION VERTICAL CLEARANCE: N/A (116) LIFT BRIDGE VERT CLEARANCE: N/A	PRODUCED PURSUANT TO	
(40) NAVIGATION HORZ CLEARANCE: N/A	PUBLIC RECORDS REQUEST	
	This document is covered by 23 USC §409	
PUBLICATION DATE	and its production pursuant to a public document records request does not	



Y ALREPORT UNDERSTRICT COUNTY COUNTY COUNTY COUNTY COUNTY COUNTY COUNTY SEQUENCE: 1 COUNT

(104) NATIONAL HIGHWAY SYSTEM:	NOT A NHS ROUTE	
26) FUNCTIONAL CLASS: LOCAL RURAL ROAD		
(101) PARALLEL BRIDGE: NO PARALLEL BRIDGE		
(102) TRAFFIC DIR: 2-WAY TRAFFIC		
(103) TEMPORARY BRIDGE:	NOT APPLICABLE	
(110) NATIONAL TRUCK ROUTE: NOT ON	TRUCK NETWORK	
(37) HISTORICAL CLASS: HISTORICAL SIGNI		
CONDITION RATINGS -		
(58) DECK:	6	
(59) SUPERSTRUCTURE:	6	
(60) SUBSTRUCTURE:	6	
(62) CULVERT CONDITION (IF APPLICABLE):	N	
DESIGN LOAD AND WEIGHT PO	STING	
	IER OR UNKNOWN	
WEIGHT POSTING (2 AXLE VEHICLES):	10 TONS	
WEIGHT POSTING (3 OR MORE AXLES):	18 TONS	
(70) BRIDGE POSTING CODE:	4	
(41) WT POSTING STATUS: WEIGHT POSTED		
APPRAISAL		
(67) STRUCTURAL EVALUATION:	5	
(68) DECK GEOMETRY:	5	
(69) UNDERCLEARANCE RATING:	N	
(71) WATERWAY ADEQUACY:	6	
(72) APPROACH ROADWAY ALIGNMENT:	8	
(36) TRAFFIC SAFETY FEATURES:	0000	
(113) SCOUR CONDITION RATING:	5	
RECOMMENDED IMPROVEM	ENTS ———	
(75) TYPE OF WORK: BRIDGE REHABILITATI	ON	
(76) LENGTH OF BRIDGE IMPROVEMENT:	30.8 FT	
(94) BRIDGE IMPROVEMENT COST:	\$157,000.00	
(95) ROADWAY IMPROVEMENT COST:	\$16,000.00	
(96) TOTAL PROJECT COST:	\$236,000.00	
(97) YEAR OF IMPROVEMENT COST ESTIMATE	: 2018	
INSPECTION DATES		
(90) DATE OF LAST REGULAR INSPECTION:	5/16/2018	
(91) REGULAR INSPECTION FREQUENCY (MONT		
(93b) DATE OF LAST UNDERWATER INSP (MO/YI		
(92b) UNDERWATER INSP FREQUENCY (MONTH	S): N	
(93c) DATE OF SPECIAL INSPECTION (MO/YR):	N/A	
(92c) SPECIAL INSP FREQUENCY (MONTHS):	N	

PRODUCED PURSUANT TO PUBLIC RECORDS REQUEST This document is covered by 23 USC §409 and its production pursuant to a public document records request does not waive the provisions of §409

19-Mar-20

NATIONAL BRIDGE INVENTO TENNESSEE INVENTORY AND APPRAI	TN		
BRIDGE ID NUMBER: 490A0930001	COUNTY: LAUDERDALE		
BRIDGE OWNER: LAUDERDALE COUNTY	ROUTE: 0A093		
FIPS CODE: 00000	SPECIAL CASE: 0		
ROAD NAME: BALD KNOB RD.	COUNTY SEQUENCE: 1		
CROSSING: BRANCH	LOG MILE: 2.00		
LOCATION: 8 MI. N. OF RIPLEY	SUFFICIENCY RATING: 97.0		
(16a,b) LATITUDE: N 35.83197 DEGREES	(112) MEETS NBIS BRIDGE LENGTH: YES		
(17a,b) LONGITUDE: W 89.51200 DEGREES	(104) NATIONAL HIGHWAY SYSTEM: NOT A NHS ROUTE		
(98a) BORDER BRIDGE STATE CODE: N/A	(26) FUNCTIONAL CLASS: LOCAL RURAL ROAD		
(98b) PERCENT SHARE: N/A	(101) PARALLEL BRIDGE: NO PARALLEL BRIDGE		
(99) BORDER BRIDGE NUMBER: NOT APPLICABLE	(102) TRAFFIC DIR: 2-WAY TRAFFIC		
	(103) TEMPORARY BRIDGE: NOT APPLICABLE		
	(110) NATIONAL TRUCK ROUTE: NOT ON TRUCK NETWORK		
(43a) MAIN SPAN MATERIAL: CONCRETE CONTINUOUS (44a) APPR SPAN MATERIAL: NOT APPLICABLE	(37) HISTORICAL CLASS: HISTORICAL SIGNIFICANCE HAS NOT BEEN DETERMINED		
(45) NUMBER OF MAIN SPANS: 2	CONDITION RATINGS		
(46) NUMBER OF APPROACH SPANS: 0	(58) DECK: N		
(107) TYPE OF DECK: CONCRETE PRECAST PANELS	(59) SUPERSTRUCTURE: N		
(108) TYPE OF WEARING SURFACE AND DECK PROTECTION:	(60) SUBSTRUCTURE: N		
A) TYPE OF SURFACE: ASPHALT	(61) STREAM CHANNEL AND CHANNEL PROTECTION: 6		
B) TYPE MEMBRANE: NONE	(62) CULVERT CONDITION (IF APPLICABLE): 7		
C) TYPE PROTECTION: NONE	DESIGN LOAD AND WEIGHT POSTING		
AGE AND SERVICE	(31) DESIGN LOADING: HS-20-44		
(27) YEAR THE BRIDGE WAS BUILT: 1984	WEIGHT POSTING (2 AXLE VEHICLES): ALL LEGAL LOADS		
(106) YEAR THE BRIDGE WAS REHABILITATED: N/A	WEIGHT POSTING (3 OR MORE AXLES): ALL LEGAL LOADS		
(42a) SERVICE ON BRIDGE: HIGHWAY	(70) BRIDGE POSTING CODE: 5		
(42b) UNDER BRIDGE: WATERWAY	(41) WT POSTING STATUS: OPEN		
(28a) NUMBER OF LANES CARRIED BY BRIDGE: 2	APPRAISAL		
(28b) NUMBER OF LANES UNDER THE BRIDGE: 0	(67) STRUCTURAL EVALUATION: 7		
GEOMETRIC DATA	(68) DECK GEOMETRY: 6		
(48) MAXIMUM SPAN LENGTH: 12.1 FT	(69) UNDERCLEARANCE RATING: N		
(49) TOTAL BRIDGE LENGTH: 25.9 FT	(71) WATERWAY ADEQUACY: 6		
(50a) LEFT SIDEWALK WIDTH: 0.0 FT	(72) APPROACH ROADWAY ALIGNMENT: 8		
(50b) RIGHT SIDEWALK WIDTH: 0.0 FT	(36) TRAFFIC SAFETY FEATURES: 0000		
(51) BRIDGE CURB TO CURB WIDTH: 26.6 FT	(113) SCOUR CONDITION RATING: 8		
(52) BRIDGE OUT TO OUT WIDTH: 41.3 FT	RECOMMENDED IMPROVEMENTS		
(32) APPROACH ROADWAY (W/ SHLDS) WIDTH: 25.9 FT	(75) TYPE OF WORK: NOT APPLICABLE		
(33) BRIDGE MEDIAN: NO MEDIAN	(76) LENGTH OF BRIDGE IMPROVEMENT: N/A		
(34) BRIDGE SKEW: 0 DEGREES	(94) BRIDGE IMPROVEMENT COST:		
(35) BRIDGE FLARE: NO FLARE	(95) ROADWAY IMPROVEMENT COST:		
(520) MIN VERTICAL CLEARANCE OVER RD: NO RESTRICTION	(96) TOTAL PROJECT COST:		
(47) MIN HORIZONTAL CLEARANCE ON ROADWAY: 26.2 FT	(97) YEAR OF IMPROVEMENT COST ESTIMATE:		
(54a) VERT UNDERCLR: NOT A HIGHWAY OR RAILROAD	INSPECTION DATES		
(54b) MIN VERTICAL UNDERCLEARANCE: NOT APPLICABLE	(90) DATE OF LAST REGULAR INSPECTION: 1/13/2020		
(55a) HORZ UNDERCLR: NOT A HIGHWAY OR RAILROAD	(91) REGULAR INSPECTION FREQUENCY (MONTHS): 24		
(55b) MIN HORZ UNDERCLR ON RIGHT: NOT APPLICABLE	(93b) DATE OF LAST UNDERWATER INSP (MO/YR): N/A		
(56) MIN HORZ UNDERCLR ON LEFT: NOT APPLICABLE	(92b) UNDERWATER INSP FREQUENCY (MONTHS): N		
(38) NAV CONTROL: NO NAVIGATION CONTROL	(92c) SPECIAL INSP FREQUENCY (MONTHS): N		
(39) NAVIGATION VERTICAL CLEARANCE: N/A	PRODUCED PURSUANT TO		
(116) LIFT BRIDGE VERT CLEARANCE: N/A	PUBLIC RECORDS REQUEST		
(40) NAVIGATION HORZ CLEARANCE: N/A	This document is covered by 23 USC §409		
PUBLICATION DATE	and its production pursuant to a public		

PUBLIC RECORDS REQUEST This document is covered by 23 USC \$409 and its production pursuant to a public document records request does not waive the provisions of \$409

NATIONAL BRIDGE INVENTOR	TDOT	
TENNESSEE INVENTORY AND APPRAIS	CAL REPORT TN DEPARTMENT OF TRANSPORTATION	
BRIDGE ID NUMBER: 490A0940001	COUNTY: LAUDERDALE	
BRIDGE OWNER: LAUDERDALE COUNTY	ROUTE: 0A094	
FIPS CODE: 00000	SPECIAL CASE: 0	
ROAD NAME: SUTTON RD.	COUNTY SEQUENCE: 1	
CROSSING: BRANCH	LOG MILE: 1.08	
LOCATION: 6 MI. N. OF RIPLEY	SUFFICIENCY RATING: 78.4	
IDENTIFICATION	CLASSIFICATION	
(16a,b) LATITUDE: N 35.81786 DEGREES	(112) MEETS NBIS BRIDGE LENGTH: YES	
(17a,b) LONGITUDE: W 89.52003 DEGREES	(104) NATIONAL HIGHWAY SYSTEM: NOT A NHS ROUTE	
(98a) BORDER BRIDGE STATE CODE: N/A	(26) FUNCTIONAL CLASS: LOCAL RURAL ROAD	
(98b) PERCENT SHARE: N/A	(101) PARALLEL BRIDGE: NO PARALLEL BRIDGE	
(99) BORDER BRIDGE NUMBER: NOT APPLICABLE	(102) TRAFFIC DIR: 2-WAY TRAFFIC	
BRIDGE TYPE AND MATERIAL	(103) TEMPORARY BRIDGE: NOT APPLICABLE	
(43a) MAIN SPAN MATERIAL: STEEL CONTINUOUS	(110) NATIONAL TRUCK ROUTE: NOT ON TRUCK NETWORK	
(44a) APPR SPAN MATERIAL: NOT APPLICABLE	(37) HISTORICAL CLASS: HISTORICAL SIGNIFICANCE HAS NOT BEEN DETERMINED	
	CONDITION RATINGS	
(45) NUMBER OF MAIN SPANS: 2 (46) NUMBER OF APPROACH SPANS: 0	(58) DECK: 7	
(107) TYPE OF DECK: WOOD OR TIMBER	(59) SUPERSTRUCTURE: 6	
(107) TYPE OF DECK. WOOD OR TIMBER (108) TYPE OF WEARING SURFACE AND DECK PROTECTION:	(60) SUBSTRUCTURE: 6	
A) TYPE OF SURFACE: AND DECK PROTECTION.	(61) STREAM CHANNEL AND CHANNEL PROTECTION: 6	
B) TYPE MEMBRANE: NONE	(62) CULVERT CONDITION (IF APPLICABLE):	
C) TYPE PROTECTION: NONE	DESIGN LOAD AND WEIGHT POSTING	
·	(31) DESIGN LOADING: OTHER OR UNKNOWN	
AGE AND SERVICE	WEIGHT POSTING (2 AXLE VEHICLES): ALL LEGAL LOADS	
(27) YEAR THE BRIDGE WAS BUILT: 1969	WEIGHT POSTING (2 AXLE VEHICLES): ALL LEGAL LOADS	
(106) YEAR THE BRIDGE WAS REHABILITATED: N/A	(70) BRIDGE POSTING CODE: 5	
(42a) SERVICE ON BRIDGE: HIGHWAY	(41) WT POSTING STATUS: WEIGHT POSTED	
(42b) UNDER BRIDGE: WATERWAY	APPRAISAL	
(28a) NUMBER OF LANES CARRIED BY BRIDGE: 2		
(28b) NUMBER OF LANES UNDER THE BRIDGE: 0	(67) STRUCTURAL EVALUATION: 6 (68) DECK GEOMETRY: 4	
GEOMETRIC DATA	(68) DECK GEOMETRY: 4 (69) UNDERCLEARANCE RATING: N	
(48) MAXIMUM SPAN LENGTH: 16.1 FT		
(49) TOTAL BRIDGE LENGTH: 30.8 FT	(71) WATERWAY ADEQUACY: 6	
(50a) LEFT SIDEWALK WIDTH: 0.0 FT	(72) APPROACH ROADWAY ALIGNMENT: 8	
(50b) RIGHT SIDEWALK WIDTH: 0.0 FT	(36) TRAFFIC SAFETY FEATURES: 0000 (113) SCOUR CONDITION RATING: 5	
(51) BRIDGE CURB TO CURB WIDTH: 19 FT		
(52) BRIDGE OUT TO OUT WIDTH: 20 FT		
(32) APPROACH ROADWAY (W/ SHLDS) WIDTH: 24.0 FT	(75) TYPE OF WORK: BRIDGE REPLACEMENT	
(33) BRIDGE MEDIAN: NO MEDIAN	(76) LENGTH OF BRIDGE IMPROVEMENT: 52.8 FT	
(34) BRIDGE SKEW: 0 DEGREES	(94) BRIDGE IMPROVEMENT COST: \$286,000.00	
(35) BRIDGE FLARE: NO FLARE	(95) ROADWAY IMPROVEMENT COST: \$29,000.00	
(520) MIN VERTICAL CLEARANCE OVER RD: NO RESTRICTION	(96) TOTAL PROJECT COST: \$430,000.00	
(47) MIN HORIZONTAL CLEARANCE ON ROADWAY: 18.7 FT	(97) YEAR OF IMPROVEMENT COST ESTIMATE: 2020	
(54a) VERT UNDERCLR: NOT A HIGHWAY OR RAILROAD	INSPECTION DATES	
(54b) MIN VERTICAL UNDERCLEARANCE: NOT APPLICABLE	(90) DATE OF LAST REGULAR INSPECTION: 1/13/2020	
(55a) HORZ UNDERCLR: NOT A HIGHWAY OR RAILROAD	(91) REGULAR INSPECTION FREQUENCY (MONTHS): 24	
(55b) MIN HORZ UNDERCLR ON RIGHT: NOT APPLICABLE	(93b) DATE OF LAST UNDERWATER INSP (MO/YR): N/A	
(56) MIN HORZ UNDERCLR ON LEFT: NOT APPLICABLE	(92b) UNDERWATER INSP FREQUENCY (MONTHS):	
NAVIGATION DATA	(93c) DATE OF SPECIAL INSPECTION (MO/YR): N/A	
(38) NAV CONTROL: NO NAVIGATION CONTROL	(92c) SPECIAL INSP FREQUENCY (MONTHS):	
(39) NAVIGATION VERTICAL CLEARANCE: N/A	PRODUCED PURSUANT TO	
(116) LIFT BRIDGE VERT CLEARANCE: N/A	PUBLIC RECORDS REQUEST	
(40) NAVIGATION HORZ CLEARANCE: N/A	This document is covered by 23 USC §409	
PUBLICATION DATE	and its production pursuant to a public	

NATIONAL BRIDGE INVENTOR TENNESSEE INVENTORY AND APPRAIS	
BRIDGE ID NUMBER: 490A0950001	COUNTY: LAUDERDALE
BRIDGE OWNER: LAUDERDALE COUNTY	ROUTE: 0A095
FIPS CODE: 00000	SPECIAL CASE: 0
ROAD NAME: VOSS RD.	COUNTY SEQUENCE: 1
CROSSING: BRANCH	LOG MILE: 0.06
LOCATION: 6 MI. N. OF RIPLEY	SUFFICIENCY RATING: 100.0
(16a,b) LATITUDE: N 35.81675 DEGREES	(112) MEETS NBIS BRIDGE LENGTH: YES
(17a,b) LONGITUDE: W 89.52036 DEGREES	(104) NATIONAL HIGHWAY SYSTEM: NOT A NHS ROUTE
(98a) BORDER BRIDGE STATE CODE: N/A	
(99) BORDER BRIDGE NUMBER: NOT APPLICABLE	(102) TRAFFIC DIR: 2-WAY TRAFFIC
BRIDGE TYPE AND MATERIAL	(103) TEMPORARY BRIDGE: NOT APPLICABLE
(43a) MAIN SPAN MATERIAL: CONCRETE CONTINUOUS (44a) APPR SPAN MATERIAL: NOT APPLICABLE	 (110) NATIONAL TRUCK ROUTE: NOT ON TRUCK NETWORK (37) HISTORICAL CLASS: HISTORICAL SIGNIFICANCE HAS NOT BEEN DETERMINED
(45) NUMBER OF MAIN SPANS: 3	CONDITION RATINGS
(46) NUMBER OF APPROACH SPANS: 0	(58) DECK: N
(107) TYPE OF DECK: CONCRETE CAST-IN-PLACE	(59) SUPERSTRUCTURE: N
(108) TYPE OF WEARING SURFACE AND DECK PROTECTION:	(60) SUBSTRUCTURE: N
A) TYPE OF SURFACE: MONOLITHIC CONCRETE	(61) STREAM CHANNEL AND CHANNEL PROTECTION: 6
B) TYPE MEMBRANE: NONE	(62) CULVERT CONDITION (IF APPLICABLE): 7
C) TYPE PROTECTION: NONE	DESIGN LOAD AND WEIGHT POSTING
•	(31) DESIGN LOADING: HL-93
AGE AND SERVICE	WEIGHT POSTING (2 AXLE VEHICLES): ALL LEGAL LOADS
(27) YEAR THE BRIDGE WAS BUILT: 2016	WEIGHT POSTING (3 OR MORE AXLES): ALL LEGAL LOADS
(106) YEAR THE BRIDGE WAS REHABILITATED: N/A	(70) BRIDGE POSTING CODE: 5
(42a) SERVICE ON BRIDGE: HIGHWAY	(41) WT POSTING STATUS: OPEN
(42b) UNDER BRIDGE: WATERWAY	APPRAISAL
(28a) NUMBER OF LANES CARRIED BY BRIDGE: 2	
(28b) NUMBER OF LANES UNDER THE BRIDGE: 0	(67) STRUCTURAL EVALUATION: 7 (68) DECK GEOMETRY: N
GEOMETRIC DATA	(69) UNDERCLEARANCE RATING:
(48) MAXIMUM SPAN LENGTH: 18.0 FT	(71) WATERWAY ADEQUACY: 8
(49) TOTAL BRIDGE LENGTH: 56.1 FT	(72) APPROACH ROADWAY ALIGNMENT: 6
(50a) LEFT SIDEWALK WIDTH: 0.0 FT	(36) TRAFFIC SAFETY FEATURES: 1011
(50b) RIGHT SIDEWALK WIDTH: 0.0 FT	(113) SCOUR CONDITION RATING: 5
(51) BRIDGE CURB TO CURB WIDTH: UNDER FILL	
(52) BRIDGE OUT TO OUT WIDTH: UNDER FILL	
(32) APPROACH ROADWAY (W/ SHLDS) WIDTH: 25.9 FT	(75) TYPE OF WORK: NOT APPLICABLE
(33) BRIDGE MEDIAN: NO MEDIAN	(76) LENGTH OF BRIDGE IMPROVEMENT: N/A
(34) BRIDGE SKEW: 0 DEGREES	(94) BRIDGE IMPROVEMENT COST:
(35) BRIDGE FLARE: NO FLARE	(95) ROADWAY IMPROVEMENT COST:
(520) MIN VERTICAL CLEARANCE OVER RD: NO RESTRICTION	(96) TOTAL PROJECT COST:
(47) MIN HORIZONTAL CLEARANCE ON ROADWAY: 25.9 FT	(97) YEAR OF IMPROVEMENT COST ESTIMATE:
(54a) VERT UNDERCLR: NOT A HIGHWAY OR RAILROAD	INSPECTION DATES
(54b) MIN VERTICAL UNDERCLEARANCE: NOT APPLICABLE	(90) DATE OF LAST REGULAR INSPECTION: 1/13/2020
(55a) HORZ UNDERCLR: NOT A HIGHWAY OR RAILROAD	(91) REGULAR INSPECTION FREQUENCY (MONTHS): 24
(55b) MIN HORZ UNDERCLR ON RIGHT: NOT APPLICABLE	(93b) DATE OF LAST UNDERWATER INSP (MO/YR): N/A
(56) MIN HORZ UNDERCLR ON LEFT: NOT APPLICABLE	(92b) UNDERWATER INSP FREQUENCY (MONTHS): N
NAVIGATION DATA	(93c) DATE OF SPECIAL INSPECTION (MO/YR): N/A
(38) NAV CONTROL: NO NAVIGATION CONTROL	(92c) SPECIAL INSP FREQUENCY (MONTHS): N
(39) NAVIGATION VERTICAL CLEARANCE: N/A	PRODUCED PURSUANT TO
(116) LIFT BRIDGE VERT CLEARANCE: N/A	PUBLIC RECORDS REQUEST
(40) NAVIGATION HORZ CLEARANCE: N/A	This document is covered by 23 USC §409
PUBLICATION DATE	and its production pursuant to a public
	document records request does not

NATIONAL BRIDGE INVENTOR TENNESSEE INVENTORY AND APPRAIS	TN
BRIDGE ID NUMBER: 490A0990001	COUNTY: LAUDERDALE
BRIDGE OWNER: LAUDERDALE COUNTY	ROUTE: 0A099
FIPS CODE: 00000	SPECIAL CASE: 0
ROAD NAME: DR. LEWIS RD.	COUNTY SEQUENCE: 1
CROSSING: COLD CREEK	LOG MILE: 1.29
LOCATION: DR. LEWIS RD	SUFFICIENCY RATING: 90.7
IDENTIFICATION	
(16a,b) LATITUDE: N 35.82172 DEGREES	(112) MEETS NBIS BRIDGE LENGTH: YES
(17a,b) LONGITUDE: W 89.54497 DEGREES	(104) NATIONAL HIGHWAY SYSTEM: NOT A NHS ROUTE
(98a) BORDER BRIDGE STATE CODE: N/A	(26) FUNCTIONAL CLASS: LOCAL RURAL ROAD
(98b) PERCENT SHARE: N/A	(101) PARALLEL BRIDGE: NO PARALLEL BRIDGE
(99) BORDER BRIDGE NUMBER: NOT APPLICABLE	(102) TRAFFIC DIR: 2-WAY TRAFFIC
BRIDGE TYPE AND MATERIAL	(103) TEMPORARY BRIDGE: NOT APPLICABLE
(43a) MAIN SPAN MATERIAL: CONCRETE CONTINUOUS	(110) NATIONAL TRUCK ROUTE: NOT ON TRUCK NETWORK
(44a) APPR SPAN MATERIAL: CONCRETE CONTINUOUS (44a) APPR SPAN MATERIAL: NOT APPLICABLE	(37) HISTORICAL CLASS: HISTORICAL SIGNIFICANCE HAS NOT BEEN DETERMINED
(45) NUMBER OF MAIN SPANS: 3	CONDITION RATINGS
(46) NUMBER OF APPROACH SPANS: 0	(58) DECK: N
(107) TYPE OF DECK: CONCRETE CAST-IN-PLACE	(59) SUPERSTRUCTURE: N
(108) TYPE OF WEARING SURFACE AND DECK PROTECTION:	(60) SUBSTRUCTURE: N
A) TYPE OF SURFACE: NONE	(61) STREAM CHANNEL AND CHANNEL PROTECTION: 6
B) TYPE MEMBRANE: NONE	(62) CULVERT CONDITION (IF APPLICABLE): 7
C) TYPE PROTECTION: NONE	DESIGN LOAD AND WEIGHT POSTING
AGE AND SERVICE	(31) DESIGN LOADING: HL-93
(27) YEAR THE BRIDGE WAS BUILT: 2012	WEIGHT POSTING (2 AXLE VEHICLES): ALL LEGAL LOADS
(106) YEAR THE BRIDGE WAS REHABILITATED: N/A	WEIGHT POSTING (3 OR MORE AXLES): ALL LEGAL LOADS
(42a) SERVICE ON BRIDGE: HIGHWAY	(70) BRIDGE POSTING CODE: 5
(42b) UNDER BRIDGE: WATERWAY	(41) WT POSTING STATUS: OPEN
(28a) NUMBER OF LANES CARRIED BY BRIDGE: 2	APPRAISAL
(28b) NUMBER OF LANES UNDER THE BRIDGE: 0	(67) STRUCTURAL EVALUATION: 7
GEOMETRIC DATA	(68) DECK GEOMETRY: 5
(48) MAXIMUM SPAN LENGTH: 18.7 FT	(69) UNDERCLEARANCE RATING: N
(49) TOTAL BRIDGE LENGTH: 55.4 FT	(71) WATERWAY ADEQUACY: 6
(50a) LEFT SIDEWALK WIDTH: 0.0 FT	(72) APPROACH ROADWAY ALIGNMENT: 6
(50b) RIGHT SIDEWALK WIDTH: 0.0 FT	(36) TRAFFIC SAFETY FEATURES: 0000
(51) BRIDGE CURB TO CURB WIDTH: 24 FT	(113) SCOUR CONDITION RATING: 5
(52) BRIDGE OUT TO OUT WIDTH: 32.2 FT	RECOMMENDED IMPROVEMENTS
(32) APPROACH ROADWAY (W/ SHLDS) WIDTH: 24.0 FT	(75) TYPE OF WORK: NOT APPLICABLE
(33) BRIDGE MEDIAN: NO MEDIAN	(76) LENGTH OF BRIDGE IMPROVEMENT: N/A
(34) BRIDGE SKEW: 15 DEGREES	(94) BRIDGE IMPROVEMENT COST:
(35) BRIDGE FLARE: NO FLARE	(95) ROADWAY IMPROVEMENT COST:(96) TOTAL PROJECT COST:
(520) MIN VERTICAL CLEARANCE OVER RD: NO RESTRICTION	(90) YEAR OF IMPROVEMENT COST ESTIMATE:
(47) MIN HORIZONTAL CLEARANCE ON ROADWAY: 24.0 FT	
(54a) VERT UNDERCLR: NOT A HIGHWAY OR RAILROAD	
(54b) MIN VERTICAL UNDERCLEARANCE: NOT APPLICABLE (55a) HORZ UNDERCLR: NOT A HIGHWAY OR RAILROAD	(90) DATE OF LAST REGULAR INSPECTION:1/9/2020(91) REGULAR INSPECTION FREQUENCY (MONTHS):24
(55b) MIN HORZ UNDERCLR ON RIGHT: NOT A PLICABLE	(93b) DATE OF LAST UNDERWATER INSP (MO/YR): N/A
(56) MIN HORZ UNDERCLR ON KIGHT. NOT APPLICABLE	(92b) UNDERWATER INSP FREQUENCY (MONTHS):
	(93c) DATE OF SPECIAL INSPECTION (MO/YR): N/A
(38) NAV CONTROL: NO NAVIGATION CONTROL	(92c) SPECIAL INSP_FREQUENCY (MONTHS):
(39) NAVIGATION VERTICAL CLEARANCE: N/A	
(116) LIFT BRIDGE VERT CLEARANCE: N/A	PRODUCED PURSUANT TO PUPLIC RECORDS REQUEST
(40) NAVIGATION HORZ CLEARANCE: N/A	PUBLIC RECORDS REQUEST This document is covered by 23 USC §409
	and its production pursuant to a public
PUBLICATION DATE 19-Mar-20	document records request does not waive the provisions of \$409

waive the provisions of §409

NATIONAL BRIDGE INVEN TENNESSEE INVENTORY AND APPF	TN		
BRIDGE ID NUMBER: 490A1010001	COUNTY: LAUDERDALE ROUTE: 0A099		
BRIDGE OWNER: LAUDERDALE COUNTY FIPS CODE: 00000	SPECIAL CASE: 0		
ROAD NAME: DR. LEWIS RD.	COUNTY SEQUENCE: 1		
CROSSING: BRANCH	LOG MILE: 2.63		
LOCATION: 6 MI. N. OF RIPLEY	SUFFICIENCY RATING: 83.2		
(16a,b) LATITUDE: N 35.82331 DEGR			
(17a,b) LONGITUDE: W 89.52944 DEGR			
(98a) BORDER BRIDGE STATE CODE:	N/A (26) FUNCTIONAL CLASS: LOCAL RURAL ROAD		
(98b) PERCENT SHARE:	N/A (101) PARALLEL BRIDGE: NO PARALLEL BRIDGE		
(99) BORDER BRIDGE NUMBER: NOT APPLICA			
	(103) TEMPORARY BRIDGE: NOT APPLICABLE		
BRIDGE TYPE AND MATERIAL	(110) NATIONAL TRUCK ROUTE: NOT ON TRUCK NETWORK		
(43a) MAIN SPAN MATERIAL: CONCRETE (44a) APPR SPAN MATERIAL: NOT APPLICABLE	(37) HISTORICAL CLASS: HISTORICAL SIGNIFICANCE HAS NOT BEEN DETERMINED		
	CONDITION RATINGS		
(45) NUMBER OF MAIN SPANS:	1 (58) DECK: 6		
(46) NUMBER OF APPROACH SPANS: (107) TYPE OF DECK: CONCRETE PRECAST PAN			
	(60) SUBSTRUCTURE: 6		
(108) TYPE OF WEARING SURFACE AND DECK PROTECTION:			
A) TYPE OF SURFACE: ASPH			
,	DNE DESIGN LOAD AND WEIGHT POSTING		
,	(31) DESIGN LOADING: OTHER OR UNKNOWN		
AGE AND SERVICE	WEIGHT POSTING (2 AXLE VEHICLES): ALL LEGAL LOADS		
(27) YEAR THE BRIDGE WAS BUILT:	975 WEIGHT POSTING (2 AXLE VEHICLES): ALL LEGAL LOADS		
(106) YEAR THE BRIDGE WAS REHABILITATED:	N/A (70) BRIDGE POSTING CODE: 5		
(42a) SERVICE ON BRIDGE: HIGH	(41) WT POSTING STATUS: WEIGHT POSTED		
(42b) UNDER BRIDGE: WATERN	VAY		
(28a) NUMBER OF LANES CARRIED BY BRIDGE:			
(28b) NUMBER OF LANES UNDER THE BRIDGE:	0 (67) STRUCTURAL EVALUATION: 6		
GEOMETRIC DATA	(68) DECK GEOMETRY: 5		
(48) MAXIMUM SPAN LENGTH: 28.9	(69) UNDERCLEARANCE RATING: N		
	(71) WATERWAY ADEQUACY: 6		
(50a) LEFT SIDEWALK WIDTH: 0.0	(72) APPROACH ROADWAY ALIGNMENT: 8		
	(36) TRAFFIC SAFETY FEATURES: 0000		
(51) BRIDGE CURB TO CURB WIDTH: 24	(113) SCOUR CONDITION RATING: 5		
(52) BRIDGE OUT TO OUT WIDTH: 25.6	FT RECOMMENDED IMPROVEMENTS		
(32) APPROACH ROADWAY (W/ SHLDS) WIDTH: 24.0	FT (75) TYPE OF WORK: NOT APPLICABLE		
(33) BRIDGE MEDIAN: NO MED			
(34) BRIDGE SKEW: 0 DEGR	EES (94) BRIDGE IMPROVEMENT COST:		
(35) BRIDGE FLARE: NO FL	ARE (95) ROADWAY IMPROVEMENT COST:		
(520) MIN VERTICAL CLEARANCE OVER RD: NO RESTRICT	ION (96) TOTAL PROJECT COST:		
(47) MIN HORIZONTAL CLEARANCE ON ROADWAY: 24.0	FT (97) YEAR OF IMPROVEMENT COST ESTIMATE:		
(54a) VERT UNDERCLR: NOT A HIGHWAY OR RAILR	DAD INSPECTION DATES		
(54b) MIN VERTICAL UNDERCLEARANCE: NOT APPLICA	BLE (90) DATE OF LAST REGULAR INSPECTION: 1/13/2020		
(55a) HORZ UNDERCLR: NOT A HIGHWAY OR RAILR	DAD (91) REGULAR INSPECTION FREQUENCY (MONTHS): 24		
(55b) MIN HORZ UNDERCLR ON RIGHT: NOT APPLICA			
(56) MIN HORZ UNDERCLR ON LEFT: NOT APPLICA			
	(93c) DATE OF SPECIAL INSPECTION (MO/YR): N/A		
(38) NAV CONTROL: NO NAVIGATION CONT	ROL (92c) SPECIAL INSP FREQUENCY (MONTHS): N		
(39) NAVIGATION VERTICAL CLEARANCE:	N/A		
(116) LIFT BRIDGE VERT CLEARANCE:	N/A PRODUCED PURSUANT TO PUBLIC DECORDS DECUEST		
(40) NAVIGATION HORZ CLEARANCE:	PUBLIC RECORDS REQUEST N/A This document is covered by 23 USC §409		
	and its production pursuant to a public		
PUBLICATION DATE	and its production pursuant to a public		

This document is covered by 23 USC §40 and its production pursuant to a public document records request does not waive the provisions of §409

NATIONAL BRIDGE INVENTOR TENNESSEE INVENTORY AND APPRAIS	TN
BRIDGE ID NUMBER: 490A1020001 BRIDGE OWNER: LAUDERDALE COUNTY FIPS CODE: 00000 ROAD NAME: JEFF WEBB RD. CROSSING: COLD CREEK LOCATION: 7 MI. N. OF RIPLEY	COUNTY: LAUDERDALE ROUTE: 0A102 SPECIAL CASE: 0 COUNTY SEQUENCE: 1 LOG MILE: 2.50 SUFFICIENCY RATING: 97.9
IDENTIFICATION	
(16a,b) LATITUDE: N 35.83211 DEGREES (17a,b) LONGITUDE: W 89.56650 DEGREES (98a) BORDER BRIDGE STATE CODE: N/A (98b) PERCENT SHARE: N/A (99) BORDER BRIDGE NUMBER: NOT APPLICABLE BRIDGE TYPE AND MATERIAL (43a) MAIN SPAN MATERIAL: (43a) MAIN SPAN MATERIAL: VOT APPLICABLE	CLASSIFICATION (112) MEETS NBIS BRIDGE LENGTH: YES (104) NATIONAL HIGHWAY SYSTEM: NOT A NHS ROUTE (26) FUNCTIONAL CLASS: LOCAL RURAL ROAD (101) PARALLEL BRIDGE: NO PARALLEL BRIDGE (102) TRAFFIC DIR: 2-WAY TRAFFIC (103) TEMPORARY BRIDGE: NOT A PPLICABLE (110) NATIONAL TRUCK ROUTE: NOT ON TRUCK NETWORK (37) HISTORICAL CLASS: BRIDGE IS NOT ELIGIBLE FOR THE NATIONAL REGISTER NATIONAL REGISTER
(45) NUMBER OF MAIN SPANS: 1	CONDITION RATINGS
(46) NUMBER OF APPROACH SPANS: 0 (107) TYPE OF DECK: CONCRETE PRECAST PANELS (108) TYPE OF WEARING SURFACE AND DECK PROTECTION: A) TYPE OF SURFACE: MONOLITHIC CONCRETE B) TYPE MEMBRANE: NONE	(58) DECK: 7 (59) SUPERSTRUCTURE: 7 (60) SUBSTRUCTURE: 7 (61) STREAM CHANNEL AND CHANNEL PROTECTION: 6 (62) CULVERT CONDITION (IF APPLICABLE): N
C) TYPE PROTECTION: EPOXY COATED REINFORCING	(31) DESIGN LOADING: HS-20-44
AGE AND SERVICE (27) YEAR THE BRIDGE WAS BUILT: 1997 (106) YEAR THE BRIDGE WAS REHABILITATED: N/A (42a) SERVICE ON BRIDGE: HIGHWAY (42b) UNDER BRIDGE: WATERWAY (22b) NUMBER OF LANES CARDIED BY REIDCE: 2	WEIGHT POSTING (2 AXLE VEHICLES): ALL LEGAL LOADS WEIGHT POSTING (3 OR MORE AXLES): (70) BRIDGE POSTING CODE: 5 (41) WT POSTING STATUS: OPEN APPRAISAL
(28a) NUMBER OF LANES CARRIED BY BRIDGE:2(28b) NUMBER OF LANES UNDER THE BRIDGE:0	(67) STRUCTURAL EVALUATION: 7
GEOMETRIC DATA	(68) DECK GEOMETRY: 6
(48) MAXIMUM SPAN LENGTH: 89.9 FT (49) TOTAL BRIDGE LENGTH: 89.9 FT (50a) LEFT SIDEWALK WIDTH: 0.0 FT (50b) RIGHT SIDEWALK WIDTH: 0.0 FT (51) BRIDGE CURB TO CURB WIDTH: 25.9 FT	(69) UNDERCLEARANCE RATING:N(71) WATERWAY ADEQUACY:8(72) APPROACH ROADWAY ALIGNMENT:8(36) TRAFFIC SAFETY FEATURES:1000(113) SCOUR CONDITION RATING:8RECOMMENDED IMPROVEMENTS
(52) BRIDGE OUT TO OUT WIDTH:28.2 FT(32) APPROACH ROADWAY (W/ SHLDS) WIDTH:27.9 FT(33) BRIDGE MEDIAN:NO MEDIAN(34) BRIDGE SKEW:30 DEGREES(35) BRIDGE FLARE:NO FLARE(520) MIN VERTICAL CLEARANCE OVER RD:NO RESTRICTION(47) MIN HORIZONTAL CLEARANCE ON ROADWAY:25.9 FT(542) VERTINDERCLE:NOT A HIGHWAY OR BAIL BOAD	(75) TYPE OF WORK: NOT APPLICABLE (76) LENGTH OF BRIDGE IMPROVEMENT: N/A (94) BRIDGE IMPROVEMENT COST: (95) ROADWAY IMPROVEMENT COST: (96) TOTAL PROJECT COST: (97) YEAR OF IMPROVEMENT COST ESTIMATE: INSPECTION DATES
(54a) VERT UNDERCLR: NOT A HIGHWAY OR RAILROAD (54b) MIN VERTICAL UNDERCLEARANCE: NOT APPLICABLE (55a) HORZ UNDERCLR: NOT A HIGHWAY OR RAILROAD (55b) MIN HORZ UNDERCLR ON RIGHT: NOT APPLICABLE (56) MIN HORZ UNDERCLR ON LEFT: NOT APPLICABLE (56) MIN HORZ UNDERCLR ON LEFT: NOT APPLICABLE (58) NAV CONTROL: NO NAVIGATION CONTROL	(90) DATE OF LAST REGULAR INSPECTION DATES(91) REGULAR INSPECTION FREQUENCY (MONTHS):1/9/2020(93b) DATE OF LAST UNDERWATER INSP (MO/YR):N/A(92b) UNDERWATER INSP FREQUENCY (MONTHS):N(93c) DATE OF SPECIAL INSPECTION (MO/YR):N/A(92c) SPECIAL INSP FREQUENCY (MONTHS):N
(39) NAVIGATION VERTICAL CLEARANCE:N/A(116) LIFT BRIDGE VERT CLEARANCE:N/A(40) NAVIGATION HORZ CLEARANCE:N/APUBLICATION DATE10 Mar 20	PRODUCED PURSUANT TO PUBLIC RECORDS REQUEST This document is covered by 23 USC §409 and its production pursuant to a public document records request does not

NATIONAL BRIDGE INVENTOR TENNESSEE INVENTORY AND APPRAIS	TN
BRIDGE ID NUMBER: 490A1100001	COUNTY: LAUDERDALE
BRIDGE OWNER: LAUDERDALE COUNTY	ROUTE: 0A110
FIPS CODE: 00000	SPECIAL CASE: 0
ROAD NAME: TURKEY HILL RD.	COUNTY SEQUENCE: 1
CROSSING: BRANCH	LOG MILE: 1.76
LOCATION: 1.3 MI. N. OF RIPLEY	SUFFICIENCY RATING: 98.2
	CLASSIFICATION
(16a,b) LATITUDE: N 35.78792 DEGREES	(112) MEETS NBIS BRIDGE LENGTH: YES
(17a,b) LONGITUDE: W 89.60117 DEGREES	(104) NATIONAL HIGHWAY SYSTEM: NOT A NHS ROUTE
(98a) BORDER BRIDGE STATE CODE: N/A	(26) FUNCTIONAL CLASS: LOCAL RURAL ROAD
(98b) PERCENT SHARE: N/A	(101) PARALLEL BRIDGE: NO PARALLEL BRIDGE
(99) BORDER BRIDGE NUMBER: NOT APPLICABLE	(102) TRAFFIC DIR: 2-WAY TRAFFIC
BRIDGE TYPE AND MATERIAL	(103) TEMPORARY BRIDGE: NOT APPLICABLE
-	(110) NATIONAL TRUCK ROUTE: NOT ON TRUCK NETWORK
(43a) MAIN SPAN MATERIAL: CONCRETE CONTINUOUS (44a) APPR SPAN MATERIAL: NOT APPLICABLE (37) HISTORICAL CLASS: HISTORICAL SIGNIFICANCE HAS NOT BEEN DETERMINED	
(45) NUMBER OF MAIN SPANS: 1	(58) DECK: 7
(46) NUMBER OF APPROACH SPANS: 0	(59) SUPERSTRUCTURE: 8
(107) TYPE OF DECK: CONCRETE PRECAST PANELS	(60) SUBSTRUCTURE: 8
(108) TYPE OF WEARING SURFACE AND DECK PROTECTION:	(61) STREAM CHANNEL AND CHANNEL PROTECTION: 7
A) TYPE OF SURFACE: MONOLITHIC CONCRETE	(62) CULVERT CONDITION (IF APPLICABLE):
B) TYPE MEMBRANE: NONE	DESIGN LOAD AND WEIGHT POSTING
C) TYPE PROTECTION: NONE	
AGE AND SERVICE	(31) DESIGN LOADING: HS-15-44
(27) YEAR THE BRIDGE WAS BUILT: 2019	WEIGHT POSTING (2 AXLE VEHICLES): ALL LEGAL LOADS
(106) YEAR THE BRIDGE WAS REHABILITATED: N/A	WEIGHT POSTING (3 OR MORE AXLES): ALL LEGAL LOADS
(42a) SERVICE ON BRIDGE: HIGHWAY	(70) BRIDGE POSTING CODE: 5
(42b) UNDER BRIDGE: WATERWAY	(41) WT POSTING STATUS: OPEN
(28a) NUMBER OF LANES CARRIED BY BRIDGE: 2	
(28b) NUMBER OF LANES UNDER THE BRIDGE: 0	(67) STRUCTURAL EVALUATION: 8
GEOMETRIC DATA	(68) DECK GEOMETRY: 5
(48) MAXIMUM SPAN LENGTH: 85.0 FT	(69) UNDERCLEARANCE RATING: N
(49) TOTAL BRIDGE LENGTH: 85.0 FT	(71) WATERWAY ADEQUACY: 6
(50a) LEFT SIDEWALK WIDTH: 0.0 FT	(72) APPROACH ROADWAY ALIGNMENT: 6
(50b) RIGHT SIDEWALK WIDTH: 0.0 FT	(36) TRAFFIC SAFETY FEATURES: 1111
(51) BRIDGE CURB TO CURB WIDTH: 25.9 FT	(113) SCOUR CONDITION RATING: 5
(52) BRIDGE OUT TO OUT WIDTH: 28.2 FT	RECOMMENDED IMPROVEMENTS
(32) APPROACH ROADWAY (W/ SHLDS) WIDTH: 25.9 FT	(75) TYPE OF WORK: NOT APPLICABLE
(33) BRIDGE MEDIAN: NO MEDIAN	(76) LENGTH OF BRIDGE IMPROVEMENT: N/A
(34) BRIDGE SKEW: 0 DEGREES	(94) BRIDGE IMPROVEMENT COST:
(35) BRIDGE FLARE: NO FLARE	(95) ROADWAY IMPROVEMENT COST:
(520) MIN VERTICAL CLEARANCE OVER RD: NO RESTRICTION	(96) TOTAL PROJECT COST:
(47) MIN HORIZONTAL CLEARANCE ON ROADWAY: 25.9 FT	(97) YEAR OF IMPROVEMENT COST ESTIMATE:
(54a) VERT UNDERCLR: NOT A HIGHWAY OR RAILROAD	INSPECTION DATES
(54b) MIN VERTICAL UNDERCLEARANCE: NOT APPLICABLE	(90) DATE OF LAST REGULAR INSPECTION: 1/16/2020
(55a) HORZ UNDERCLR: NOT A HIGHWAY OR RAILROAD	(91) REGULAR INSPECTION FREQUENCY (MONTHS): 24
(55b) MIN HORZ UNDERCLR ON RIGHT: NOT APPLICABLE	(93b) DATE OF LAST UNDERWATER INSP (MO/YR): N/A
(56) MIN HORZ UNDERCLR ON LEFT: NOT APPLICABLE	(92b) UNDERWATER INSP FREQUENCY (MONTHS):
NAVIGATION DATA	(93c) DATE OF SPECIAL INSPECTION (MO/YR): N/A
(38) NAV CONTROL: NO NAVIGATION CONTROL	(92c) SPECIAL INSP FREQUENCY (MONTHS): N
(39) NAVIGATION VERTICAL CLEARANCE: N/A	PRODUCED PURSUANT TO
(116) LIFT BRIDGE VERT CLEARANCE: N/A	PUBLIC RECORDS REQUEST
(40) NAVIGATION HORZ CLEARANCE: N/A	This document is covered by 23 USC §409
PUBLICATION DATE	and its production pursuant to a public

This document is covered by 23 USC \$40 and its production pursuant to a public document records request does not waive the provisions of \$409

NATIONAL BRIDGE INVENTO TENNESSEE INVENTORY AND APPRAIS	TIM
BRIDGE ID NUMBER: 490A1100005	COUNTY: LAUDERDALE
BRIDGE OWNER: LAUDERDALE COUNTY	ROUTE: 0A110
FIPS CODE: 00000	SPECIAL CASE: 0
ROAD NAME: TURKEY HILL RD.	COUNTY SEQUENCE: 1
CROSSING: BRANCH	LOG MILE: 2.33
LOCATION: 1 MI. N. OF RIPLEY	SUFFICIENCY RATING: 96.9
(16a,b) LATITUDE: N 35.78017 DEGREES	(112) MEETS NBIS BRIDGE LENGTH: YES
(17a,b) LONGITUDE: W 89.59942 DEGREES	(104) NATIONAL HIGHWAY SYSTEM: NOT A NHS ROUTE
(98a) BORDER BRIDGE STATE CODE: N/A	(26) FUNCTIONAL CLASS: LOCAL RURAL ROAD
(98b) PERCENT SHARE: N/A (99) BORDER BRIDGE NUMBER: NOT APPLICABLE	(101) PARALLEL BRIDGE:NO PARALLEL BRIDGE(102) TRAFFIC DIR:2-WAY TRAFFIC
(99) BORDER BRIDGE NUMBER: NOT APPLICABLE	
BRIDGE TYPE AND MATERIAL	(103) TEMPORARY BRIDGE: NOT APPLICABLE
(43a) MAIN SPAN MATERIAL: CONCRETE CONTINUOUS	(110) NATIONAL TRUCK ROUTE: NOT ON TRUCK NETWORK
(44a) APPR SPAN MATERIAL: NOT APPLICABLE	(37) HISTORICAL CLASS: HISTORICAL SIGNIFICANCE HAS NOT BEEN DETERMINED
	CONDITION RATINGS
(45) NUMBER OF MAIN SPANS:2(46) NUMBER OF APPROACH SPANS:0	(58) DECK: N
(107) TYPE OF DECK: NOT APPLICABLE	(59) SUPERSTRUCTURE:
	(60) SUBSTRUCTURE: N
(108) TYPE OF WEARING SURFACE AND DECK PROTECTION:	(61) STREAM CHANNEL AND CHANNEL PROTECTION: 6
A) TYPE OF SURFACE: NOT APPLICABLE	(62) CULVERT CONDITION (IF APPLICABLE): 7
B) TYPE MEMBRANE: NOT APPLICABLE	DESIGN LOAD AND WEIGHT POSTING
C) TYPE PROTECTION: NOT APPLICABLE	
AGE AND SERVICE	(31) DESIGN LOADING: HS-20-44 WEIGHT POSTING (2 AXLE VEHICLES): ALL LEGAL LOADS
(27) YEAR THE BRIDGE WAS BUILT: 1984	WEIGHT POSTING (2 AXEE VEHICLES): ALL LEGAL LOADS
(106) YEAR THE BRIDGE WAS REHABILITATED: N/A	(70) BRIDGE POSTING CODE: 5
(42a) SERVICE ON BRIDGE: HIGHWAY	(41) WT POSTING STATUS: OPEN
(42b) UNDER BRIDGE: WATERWAY	
(28a) NUMBER OF LANES CARRIED BY BRIDGE: 2	
(28b) NUMBER OF LANES UNDER THE BRIDGE: 0	(67) STRUCTURAL EVALUATION: 7
GEOMETRIC DATA	(68) DECK GEOMETRY: N
(48) MAXIMUM SPAN LENGTH: 9.8 FT	(69) UNDERCLEARANCE RATING: N
(49) TOTAL BRIDGE LENGTH: 23.0 FT	(71) WATERWAY ADEQUACY: 6
(50a) LEFT SIDEWALK WIDTH: 0.0 FT	(72) APPROACH ROADWAY ALIGNMENT: 8
(50b) RIGHT SIDEWALK WIDTH: 0.0 FT	(36) TRAFFIC SAFETY FEATURES: 0000
(51) BRIDGE CURB TO CURB WIDTH: UNDER FILL	(113) SCOUR CONDITION RATING: 8
(52) BRIDGE OUT TO OUT WIDTH: UNDER FILL	RECOMMENDED IMPROVEMENTS
(32) APPROACH ROADWAY (W/ SHLDS) WIDTH: 25.9 FT	(75) TYPE OF WORK: NOT APPLICABLE
(33) BRIDGE MEDIAN: NO MEDIAN	(76) LENGTH OF BRIDGE IMPROVEMENT: N/A
(34) BRIDGE SKEW: 15 DEGREES	(94) BRIDGE IMPROVEMENT COST:
(35) BRIDGE FLARE: NO FLARE	(95) ROADWAY IMPROVEMENT COST:
(520) MIN VERTICAL CLEARANCE OVER RD: NO RESTRICTION	(96) TOTAL PROJECT COST:
(47) MIN HORIZONTAL CLEARANCE ON ROADWAY: 27.9 FT	(97) YEAR OF IMPROVEMENT COST ESTIMATE:
(54a) VERT UNDERCLR: NOT A HIGHWAY OR RAILROAD	INSPECTION DATES
(54b) MIN VERTICAL UNDERCLEARANCE: NOT APPLICABLE	(90) DATE OF LAST REGULAR INSPECTION: 1/16/2020
(55a) HORZ UNDERCLR: NOT A HIGHWAY OR RAILROAD	(91) REGULAR INSPECTION FREQUENCY (MONTHS): 24
(55b) MIN HORZ UNDERCLR ON RIGHT: NOT APPLICABLE	(93b) DATE OF LAST UNDERWATER INSP (MO/YR): N/A
(56) MIN HORZ UNDERCLR ON LEFT: NOT APPLICABLE	(92b) UNDERWATER INSP FREQUENCY (MONTHS): N
NAVIGATION DATA	
(38) NAV CONTROL: NO NAVIGATION CONTROL	(92c) SPECIAL INSP FREQUENCY (MONTHS): N
(39) NAVIGATION VERTICAL CLEARANCE: N/A	BRANHORN BURGHAND TO
(116) LIFT BRIDGE VERT CLEARANCE: N/A	PRODUCED PURSUANT TO PUBLIC RECORDS REQUEST
(40) NAVIGATION HORZ CLEARANCE: N/A	This document is covered by 23 USC §409
	and its production pursuant to a public

and its production pursuant to a public document records request does not waive the provisions of §409

NATIONAL BRIDGE INVENTOR TENNESSEE INVENTORY AND APPRAIS			
BRIDGE ID NUMBER: 490A1110001	COUNTY: LAUDERDALE		
BRIDGE OWNER: LAUDERDALE COUNTY	ROUTE: 0A111		
FIPS CODE: 00000	SPECIAL CASE: 0		
ROAD NAME: WALNUT GROVE RD.	COUNTY SEQUENCE: 1		
CROSSING: BRANCH	LOG MILE: 2.04		
LOCATION: 6 MI N.W. OF RIPLEY	SUFFICIENCY RATING: 85.2		
	CLASSIFICATION		
(16a,b) LATITUDE: N 35.79175 DEGREES	(112) MEETS NBIS BRIDGE LENGTH: YES		
(17a,b) LONGITUDE: W 89.61475 DEGREES	(104) NATIONAL HIGHWAY SYSTEM: NOT A NHS ROUTE		
(98a) BORDER BRIDGE STATE CODE: N/A	(26) FUNCTIONAL CLASS: LOCAL RURAL ROAD		
(98b) PERCENT SHARE: N/A	(101) PARALLEL BRIDGE: NO PARALLEL BRIDGE		
(99) BORDER BRIDGE NUMBER: NOT APPLICABLE	(102) TRAFFIC DIR: 2-WAY TRAFFIC		
BRIDGE TYPE AND MATERIAL	(103) TEMPORARY BRIDGE: NOT APPLICABLE		
(43a) MAIN SPAN MATERIAL: CONCRETE CONTINUOUS	(110) NATIONAL TRUCK ROUTE: NOT ON TRUCK NETWORK		
(44a) APPR SPAN MATERIAL: NOT APPLICABLE	(37) HISTORICAL CLASS: HISTORICAL SIGNIFICANCE HAS NOT BEEN DETERMINED		
(45) NUMBER OF MAIN SPANS: 3	CONDITION RATINGS		
(46) NUMBER OF APPROACH SPANS: 0	(58) DECK: N		
(107) TYPE OF DECK: CONCRETE CAST-IN-PLACE	(59) SUPERSTRUCTURE: N		
(108) TYPE OF WEARING SURFACE AND DECK PROTECTION:	(60) SUBSTRUCTURE: N		
A) TYPE OF SURFACE: MONOLITHIC CONCRETE	(61) STREAM CHANNEL AND CHANNEL PROTECTION: 6		
B) TYPE MEMBRANE: NONE	(62) CULVERT CONDITION (IF APPLICABLE): 7		
C) TYPE PROTECTION: NONE	DESIGN LOAD AND WEIGHT POSTING		
AGE AND SERVICE	(31) DESIGN LOADING: HS-20-44		
(27) YEAR THE BRIDGE WAS BUILT: 1986	WEIGHT POSTING (2 AXLE VEHICLES): ALL LEGAL LOADS		
(106) YEAR THE BRIDGE WAS REHABILITATED: N/A	WEIGHT POSTING (3 OR MORE AXLES): ALL LEGAL LOADS		
(42a) SERVICE ON BRIDGE: HIGHWAY	(70) BRIDGE POSTING CODE:5(41) WT POSTING STATUS:OPEN		
(42b) UNDER BRIDGE: WATERWAY			
(28a) NUMBER OF LANES CARRIED BY BRIDGE: 2			
(28b) NUMBER OF LANES UNDER THE BRIDGE: 0	(67) STRUCTURAL EVALUATION: 6		
GEOMETRIC DATA	(68) DECK GEOMETRY: 4 (69) UNDERCLEARANCE RATING: N		
(48) MAXIMUM SPAN LENGTH: 15.1 FT	(71) WATERWAY ADEQUACY: 6		
(49) TOTAL BRIDGE LENGTH: 48.9 FT	(72) APPROACH ROADWAY ALIGNMENT: 8		
(50a) LEFT SIDEWALK WIDTH: 0.0 FT	(36) TRAFFIC SAFETY FEATURES: 0000		
(50b) RIGHT SIDEWALK WIDTH: 0.0 FT	(113) SCOUR CONDITION RATING: 8		
(51) BRIDGE CURB TO CURB WIDTH: 22 FT	RECOMMENDED IMPROVEMENTS		
(52) BRIDGE OUT TO OUT WIDTH: 25.3 FT	(75) TYPE OF WORK: NOT APPLICABLE		
(32) APPROACH ROADWAY (W/ SHLDS) WIDTH: 25.9 FT	(76) LENGTH OF BRIDGE IMPROVEMENT: N/A		
(33) BRIDGE MEDIAN: NO MEDIAN			
(34) BRIDGE SKEW: 15 DEGREES			
	(94) BRIDGE IMPROVEMENT COST:		
(35) BRIDGE FLARE: NO FLARE	(94) BRIDGE IMPROVEMENT COST:(95) ROADWAY IMPROVEMENT COST:		
(520) MIN VERTICAL CLEARANCE OVER RD: NO RESTRICTION	(94) BRIDGE IMPROVEMENT COST:		
(520) MIN VERTICAL CLEARANCE OVER RD:NO RESTRICTION(47) MIN HORIZONTAL CLEARANCE ON ROADWAY:22.0 FT	 (94) BRIDGE IMPROVEMENT COST: (95) ROADWAY IMPROVEMENT COST: (96) TOTAL PROJECT COST: (97) YEAR OF IMPROVEMENT COST ESTIMATE: 		
(520) MIN VERTICAL CLEARANCE OVER RD:NO RESTRICTION(47) MIN HORIZONTAL CLEARANCE ON ROADWAY:22.0 FT(54a) VERT UNDERCLR:NOT A HIGHWAY OR RAILROAD	 (94) BRIDGE IMPROVEMENT COST: (95) ROADWAY IMPROVEMENT COST: (96) TOTAL PROJECT COST: (97) YEAR OF IMPROVEMENT COST ESTIMATE: INSPECTION DATES		
(520) MIN VERTICAL CLEARANCE OVER RD:NO RESTRICTION(47) MIN HORIZONTAL CLEARANCE ON ROADWAY:22.0 FT(54a) VERT UNDERCLR:NOT A HIGHWAY OR RAILROAD(54b) MIN VERTICAL UNDERCLEARANCE:NOT APPLICABLE	 (94) BRIDGE IMPROVEMENT COST: (95) ROADWAY IMPROVEMENT COST: (96) TOTAL PROJECT COST: (97) YEAR OF IMPROVEMENT COST ESTIMATE: INSPECTION DATES (90) DATE OF LAST REGULAR INSPECTION: 1/16/2020		
(520) MIN VERTICAL CLEARANCE OVER RD:NO RESTRICTION(47) MIN HORIZONTAL CLEARANCE ON ROADWAY:22.0 FT(54a) VERT UNDERCLR:NOT A HIGHWAY OR RAILROAD	 (94) BRIDGE IMPROVEMENT COST: (95) ROADWAY IMPROVEMENT COST: (96) TOTAL PROJECT COST: (97) YEAR OF IMPROVEMENT COST ESTIMATE: INSPECTION DATES (90) DATE OF LAST REGULAR INSPECTION: 1/16/2020 (91) REGULAR INSPECTION FREQUENCY (MONTHS): 24 		
(520) MIN VERTICAL CLEARANCE OVER RD:NO RESTRICTION(47) MIN HORIZONTAL CLEARANCE ON ROADWAY:22.0 FT(54a) VERT UNDERCLR:NOT A HIGHWAY OR RAILROAD(54b) MIN VERTICAL UNDERCLEARANCE:NOT APPLICABLE(55a) HORZ UNDERCLR:NOT A HIGHWAY OR RAILROAD	(94) BRIDGE IMPROVEMENT COST: (95) ROADWAY IMPROVEMENT COST: (96) TOTAL PROJECT COST: (97) YEAR OF IMPROVEMENT COST ESTIMATE: INSPECTION DATES (90) DATE OF LAST REGULAR INSPECTION: (91) REGULAR INSPECTION FREQUENCY (MONTHS): (93b) DATE OF LAST UNDERWATER INSP (MO/YR):		
(520) MIN VERTICAL CLEARANCE OVER RD:NO RESTRICTION(47) MIN HORIZONTAL CLEARANCE ON ROADWAY:22.0 FT(54a) VERT UNDERCLR:NOT A HIGHWAY OR RAILROAD(54b) MIN VERTICAL UNDERCLEARANCE:NOT APPLICABLE(55a) HORZ UNDERCLR:NOT A HIGHWAY OR RAILROAD(55b) MIN HORZ UNDERCLR ON RIGHT:NOT APPLICABLE(56) MIN HORZ UNDERCLR ON LEFT:NOT APPLICABLE	(94) BRIDGE IMPROVEMENT COST: (95) ROADWAY IMPROVEMENT COST: (96) TOTAL PROJECT COST: (97) YEAR OF IMPROVEMENT COST ESTIMATE: INSPECTION DATES (90) DATE OF LAST REGULAR INSPECTION: (91) REGULAR INSPECTION FREQUENCY (MONTHS): (93b) DATE OF LAST UNDERWATER INSP (MO/YR):		
 (520) MIN VERTICAL CLEARANCE OVER RD: NO RESTRICTION (47) MIN HORIZONTAL CLEARANCE ON ROADWAY: 22.0 FT (54a) VERT UNDERCLR: NOT A HIGHWAY OR RAILROAD (54b) MIN VERTICAL UNDERCLEARANCE: NOT APPLICABLE (55a) HORZ UNDERCLR: NOT A HIGHWAY OR RAILROAD (55b) MIN HORZ UNDERCLR ON RIGHT: NOT APPLICABLE 	 (94) BRIDGE IMPROVEMENT COST: (95) ROADWAY IMPROVEMENT COST: (96) TOTAL PROJECT COST: (97) YEAR OF IMPROVEMENT COST ESTIMATE: INSPECTION DATES (90) DATE OF LAST REGULAR INSPECTION: (91) REGULAR INSPECTION FREQUENCY (MONTHS): (93b) DATE OF LAST UNDERWATER INSP (MO/YR): (92b) UNDERWATER INSP FREQUENCY (MONTHS): N 		
(520) MIN VERTICAL CLEARANCE OVER RD: NO RESTRICTION (47) MIN HORIZONTAL CLEARANCE ON ROADWAY: 22.0 FT (54a) VERT UNDERCLR: NOT A HIGHWAY OR RAILROAD (54b) MIN VERTICAL UNDERCLEARANCE: NOT APPLICABLE (55a) HORZ UNDERCLR: NOT A HIGHWAY OR RAILROAD (55b) MIN HORZ UNDERCLR ON RIGHT: NOT APPLICABLE (56) MIN HORZ UNDERCLR ON LEFT: NOT APPLICABLE NAVIGATION DATA	(94) BRIDGE IMPROVEMENT COST: (95) ROADWAY IMPROVEMENT COST: (96) TOTAL PROJECT COST: (97) YEAR OF IMPROVEMENT COST ESTIMATE: INSPECTION DATES (90) DATE OF LAST REGULAR INSPECTION: (91) REGULAR INSPECTION FREQUENCY (MONTHS): (93b) DATE OF LAST UNDERWATER INSP (MO/YR): (92b) UNDERWATER INSP FREQUENCY (MONTHS): (93c) DATE OF SPECIAL INSPECTION (MO/YR): (92c) SPECIAL INSP FREQUENCY (MONTHS):		
(520) MIN VERTICAL CLEARANCE OVER RD: NO RESTRICTION (47) MIN HORIZONTAL CLEARANCE ON ROADWAY: 22.0 FT (54a) VERT UNDERCLR: NOT A HIGHWAY OR RAILROAD (54b) MIN VERTICAL UNDERCLEARANCE: NOT APPLICABLE (55a) HORZ UNDERCLR: NOT A HIGHWAY OR RAILROAD (55b) MIN HORZ UNDERCLR: NOT A HIGHWAY OR RAILROAD (55b) MIN HORZ UNDERCLR ON RIGHT: NOT APPLICABLE (56) MIN HORZ UNDERCLR ON LEFT: NOT APPLICABLE (56) MIN HORZ UNDERCLR ON LEFT: NOT APPLICABLE (38) NAV CONTROL: NO NAVIGATION CONTROL	(94) BRIDGE IMPROVEMENT COST: (95) ROADWAY IMPROVEMENT COST: (96) TOTAL PROJECT COST: (97) YEAR OF IMPROVEMENT COST ESTIMATE: INSPECTION DATES (90) DATE OF LAST REGULAR INSPECTION: (91) REGULAR INSPECTION FREQUENCY (MONTHS): (93b) DATE OF LAST UNDERWATER INSP (MO/YR): (92b) UNDERWATER INSP FREQUENCY (MONTHS): (93c) DATE OF SPECIAL INSPECTION (MO/YR):		

ST This document is covered by 23 USC §409 and its production pursuant to a public document records request does not waive the provisions of §409

NATIONAL BRIDGE INVENTOR TENNESSEE INVENTORY AND APPRAIS	TN	
BRIDGE ID NUMBER: 490A1120001	COUNTY: LAUDERDALE	
BRIDGE OWNER: LAUDERDALE COUNTY	ROUTE: 0A112	
FIPS CODE: 00000	SPECIAL CASE: 0	
ROAD NAME: WALNUT GROVE RD.	COUNTY SEQUENCE: 1	
CROSSING: BRANCH	LOG MILE: 0.20	
LOCATION: 4 MI. W. OF RIPLEY	SUFFICIENCY RATING: 85.2	
IDENTIFICATION	CLASSIFICATION	
(16a,b) LATITUDE: N 35.77847 DEGREES	(112) MEETS NBIS BRIDGE LENGTH: YES	
(17a,b) LONGITUDE: W 89.61567 DEGREES	(104) NATIONAL HIGHWAY SYSTEM: NOT A NHS ROUTE	
(98a) BORDER BRIDGE STATE CODE: N/A	(26) FUNCTIONAL CLASS: LOCAL RURAL ROAD	
(98b) PERCENT SHARE: N/A	(101) PARALLEL BRIDGE: NO PARALLEL BRIDGE	
(99) BORDER BRIDGE NUMBER: NOT APPLICABLE	(102) TRAFFIC DIR: 2-WAY TRAFFIC	
BRIDGE TYPE AND MATERIAL	(103) TEMPORARY BRIDGE: NOT APPLICABLE	
(43a) MAIN SPAN MATERIAL: CONCRETE CONTINUOUS	(110) NATIONAL TRUCK ROUTE: NOT ON TRUCK NETWORK	
(44a) APPR SPAN MATERIAL: NOT APPLICABLE	(37) HISTORICAL CLASS: HISTORICAL SIGNIFICANCE HAS NOT BEEN DETERMINED	
(45) NUMBER OF MAIN SPANS: 2	CONDITION RATINGS	
(46) NUMBER OF APPROACH SPANS: 0	(58) DECK: N	
(107) TYPE OF DECK: CONCRETE CAST-IN-PLACE	(59) SUPERSTRUCTURE: N	
(108) TYPE OF WEARING SURFACE AND DECK PROTECTION:	(60) SUBSTRUCTURE: N	
A) TYPE OF SURFACE: ASPHALT	(61) STREAM CHANNEL AND CHANNEL PROTECTION: 7	
B) TYPE MEMBRANE: NONE	(62) CULVERT CONDITION (IF APPLICABLE): 7	
C) TYPE PROTECTION: NONE	DESIGN LOAD AND WEIGHT POSTING	
AGE AND SERVICE	(31) DESIGN LOADING: HS-20-44	
(27) YEAR THE BRIDGE WAS BUILT: 1984	WEIGHT POSTING (2 AXLE VEHICLES): ALL LEGAL LOADS	
(106) YEAR THE BRIDGE WAS REHABILITATED: N/A	WEIGHT POSTING (3 OR MORE AXLES): ALL LEGAL LOADS	
(42a) SERVICE ON BRIDGE: HIGHWAY	(70) BRIDGE POSTING CODE: 5	
(42b) UNDER BRIDGE: WATERWAY	(41) WT POSTING STATUS: OPEN	
(28a) NUMBER OF LANES CARRIED BY BRIDGE: 2	APPRAISAL	
(28b) NUMBER OF LANES UNDER THE BRIDGE: 0	(67) STRUCTURAL EVALUATION: 7	
GEOMETRIC DATA	(68) DECK GEOMETRY: 4 (69) UNDERCLEARANCE RATING: N	
(48) MAXIMUM SPAN LENGTH: 12.1 FT		
(49) TOTAL BRIDGE LENGTH: 25.9 FT		
(50a) LEFT SIDEWALK WIDTH: 0.0 FT	(72) APPROACH ROADWAY ALIGNMENT: 8 (36) TRAFFIC SAFETY FEATURES: 0000	
(50b) RIGHT SIDEWALK WIDTH: 0.0 FT	(113) SCOUR CONDITION RATING: 8	
(51) BRIDGE CURB TO CURB WIDTH: 22 FT		
(52) BRIDGE OUT TO OUT WIDTH: 25.6 FT		
(32) APPROACH ROADWAY (W/ SHLDS) WIDTH: 25.9 FT	(75) TYPE OF WORK: NOT APPLICABLE (76) LENGTH OF BRIDGE IMPROVEMENT: N/A	
(33) BRIDGE MEDIAN: NO MEDIAN	(94) BRIDGE IMPROVEMENT COST:	
(34) BRIDGE SKEW: 0 DEGREES	(95) ROADWAY IMPROVEMENT COST:	
(35) BRIDGE FLARE: NO FLARE	(96) TOTAL PROJECT COST:	
(520) MIN VERTICAL CLEARANCE OVER RD: NO RESTRICTION	(97) YEAR OF IMPROVEMENT COST ESTIMATE:	
(47) MIN HORIZONTAL CLEARANCE ON ROADWAY: 22.0 FT		
(54b) MIN VERTICAL UNDERCLEARANCE:NOT APPLICABLE(55a) HORZ UNDERCLR:NOT A HIGHWAY OR RAILROAD	(90) DATE OF LAST REGULAR INSPECTION:1/16/2020(91) REGULAR INSPECTION FREQUENCY (MONTHS):24	
(55b) MIN HORZ UNDERCLR ON RIGHT: NOT A HIGHWAT OR RAILROAD	(93b) DATE OF LAST UNDERWATER INSP (MO/YR): N/A	
(56) MIN HORZ UNDERCLR ON RIGHT. NOT APPLICABLE	(93b) UNDERWATER INSP (MO/TR). N/A (92b) UNDERWATER INSP FREQUENCY (MONTHS): N	
	(93c) DATE OF SPECIAL INSPECTION (MO/YR): N/A	
(38) NAV CONTROL: NO NAVIGATION CONTROL	(92c) SPECIAL INSP_FREQUENCY (MONTHS):	
(39) NAVIGATION VERTICAL CLEARANCE: N/A		
(116) LIFT BRIDGE VERT CLEARANCE: N/A	PRODUCED PURSUANT TO	
(40) NAVIGATION HORZ CLEARANCE: N/A	PUBLIC RECORDS REQUEST This document is governed by 23 USC 8400	
	This document is covered by 23 USC §409	

s covered by 23 USC §409 and its production pursuant to a public document records request does not waive the provisions of §409

NATIONAL BRIDGE INVENTOR TENNESSEE INVENTORY AND APPRAIS	TN
BRIDGE ID NUMBER: 490A1150001	COUNTY: LAUDERDALE
BRIDGE OWNER: LAUDERDALE COUNTY	ROUTE: 0A115
FIPS CODE: 00000	SPECIAL CASE: 0
ROAD NAME: BARR RD.	COUNTY SEQUENCE: 1
CROSSING: MID FK OF FORKED DEER	LOG MILE: 1.91
LOCATION: 4 MI. N. OF SR19	SUFFICIENCY RATING: 86.1
IDENTIFICATION	CLASSIFICATION
(16a,b) LATITUDE: N 35.80921 DEGREES	(112) MEETS NBIS BRIDGE LENGTH: YES
(17a,b) LONGITUDE: W 89.62704 DEGREES	(104) NATIONAL HIGHWAY SYSTEM: NOT A NHS ROUTE
(98a) BORDER BRIDGE STATE CODE: N/A	(26) FUNCTIONAL CLASS: LOCAL RURAL ROAD
(98b) PERCENT SHARE: N/A	(101) PARALLEL BRIDGE: NO PARALLEL BRIDGE
(99) BORDER BRIDGE NUMBER: NOT APPLICABLE	(102) TRAFFIC DIR: 2-WAY TRAFFIC
BRIDGE TYPE AND MATERIAL	(103) TEMPORARY BRIDGE: NOT APPLICABLE
(43a) MAIN SPAN MATERIAL: CONCRETE CONTINUOUS (44a) APPR SPAN MATERIAL: NOT APPLICABLE	(110) NATIONAL TRUCK ROUTE: NOT ON TRUCK NETWORK (37) HISTORICAL CLASS: HISTORICAL SIGNIFICANCE HAS NOT BEEN DETERMINED
(45) NUMBER OF MAIN SPANS: 3	CONDITION RATINGS
(46) NUMBER OF APPROACH SPANS: 0	(58) DECK: N
(107) TYPE OF DECK: CONCRETE CAST-IN-PLACE	(59) SUPERSTRUCTURE: N
(108) TYPE OF WEARING SURFACE AND DECK PROTECTION:	(60) SUBSTRUCTURE: N
A) TYPE OF SURFACE: MONOLITHIC CONCRETE	(61) STREAM CHANNEL AND CHANNEL PROTECTION: 6
B) TYPE MEMBRANE: NONE	(62) CULVERT CONDITION (IF APPLICABLE): 7
C) TYPE PROTECTION: EPOXY COATED REINFORCING	DESIGN LOAD AND WEIGHT POSTING
AGE AND SERVICE	(31) DESIGN LOADING: HS-20-44
(27) YEAR THE BRIDGE WAS BUILT: 1991	WEIGHT POSTING (2 AXLE VEHICLES): ALL LEGAL LOADS
(106) YEAR THE BRIDGE WAS REHABILITATED: N/A	WEIGHT POSTING (3 OR MORE AXLES): ALL LEGAL LOADS
(42a) SERVICE ON BRIDGE: HIGHWAY	(70) BRIDGE POSTING CODE:5(41) WT POSTING STATUS:OPEN
(42b) UNDER BRIDGE: WATERWAY	(41) WT POSTING STATUS: OPEN
(28a) NUMBER OF LANES CARRIED BY BRIDGE: 2	· · · · · · · · · · · · · · · · · · ·
(28b) NUMBER OF LANES UNDER THE BRIDGE: 0	(67) STRUCTURAL EVALUATION:6(68) DECK GEOMETRY:5
GEOMETRIC DATA	(69) UNDERCLEARANCE RATING: N
(48) MAXIMUM SPAN LENGTH: 12.1 FT	(71) WATERWAY ADEQUACY: 7
(49) TOTAL BRIDGE LENGTH: 40.0 FT	(72) APPROACH ROADWAY ALIGNMENT: 6
(50a) LEFT SIDEWALK WIDTH: 0.0 FT	(36) TRAFFIC SAFETY FEATURES: 0000
(50b) RIGHT SIDEWALK WIDTH: 0.0 FT	(113) SCOUR CONDITION RATING: 8
(51) BRIDGE CURB TO CURB WIDTH: 24.3 FT	RECOMMENDED IMPROVEMENTS
(52) BRIDGE OUT TO OUT WIDTH: 29.2 FT (32) APPROACH ROADWAY (W/ SHLDS) WIDTH: 25.9 FT	(75) TYPE OF WORK: NOT APPLICABLE
(32) AFFROACH ROADwall (W. Shiebs) Width. 23.9 FT	(76) LENGTH OF BRIDGE IMPROVEMENT: N/A
(34) BRIDGE SKEW: 15 DEGREES	(94) BRIDGE IMPROVEMENT COST:
(35) BRIDGE FLARE: NO FLARE	(95) ROADWAY IMPROVEMENT COST:
(520) MIN VERTICAL CLEARANCE OVER RD: NO RESTRICTION	(96) TOTAL PROJECT COST:
(47) MIN HORIZONTAL CLEARANCE ON ROADWAY: 24.3 FT	(97) YEAR OF IMPROVEMENT COST ESTIMATE:
(54a) VERT UNDERCLR: NOT A HIGHWAY OR RAILROAD	INSPECTION DATES
(54b) MIN VERTICAL UNDERCLEARANCE: NOT APPLICABLE	(90) DATE OF LAST REGULAR INSPECTION: 2/6/2020
(55a) HORZ UNDERCLR: NOT A HIGHWAY OR RAILROAD	(91) REGULAR INSPECTION FREQUENCY (MONTHS): 24
(55b) MIN HORZ UNDERCLR ON RIGHT: NOT APPLICABLE	(93b) DATE OF LAST UNDERWATER INSP (MO/YR): N/A
(56) MIN HORZ UNDERCLR ON LEFT: NOT APPLICABLE	(92b) UNDERWATER INSP FREQUENCY (MONTHS):
	(93c) DATE OF SPECIAL INSPECTION (MO/YR): N/A
(38) NAV CONTROL: NO NAVIGATION CONTROL	(92c) SPECIAL INSP_FREQUENCY (MONTHS):
(39) NAVIGATION VERTICAL CLEARANCE:N/A(116) LIFT BRIDGE VERT CLEARANCE:N/A	PRODUCED PURSUANT TO
(40) NAVIGATION HORZ CLEARANCE: N/A	PUBLIC RECORDS REQUEST
	This document is covered by 23 USC §409 and its preduction pursuant to a public
PUBLICATION DATE	and its production pursuant to a public document records request does not

N/A

0

N/A

BRIDGE ID NUMBER: 490A1150003 BRIDGE OWNER: LAUDERDALE COUNTY FIPS CODE: 00000 ROAD NAME: BARR RD. CROSSING: MID FK FORKED DEER RIVER LOCATION: 3 MI. S. OF SR 88 IDENTIFICATION (16a,b) LATITUDE: Ν 35.82050 DEGREES (17a,b) LONGITUDE: w 89.65972 DEGREES (98a) BORDER BRIDGE STATE CODE:

(98b) PERCENT SHARE: N/A (99) BORDER BRIDGE NUMBER: NOT APPLICABLE BRIDGE TYPE AND MATERIAL (43a) MAIN SPAN MATERIAL: PRESTRESSED CONCRETE CONTINUOUS (44a) APPR SPAN MATERIAL: NOT APPLICABLE (45) NUMBER OF MAIN SPANS: 3 (46) NUMBER OF APPROACH SPANS: (107) TYPE OF DECK: CONCRETE PRECAST PANELS (108) TYPE OF WEARING SURFACE AND DECK PROTECTION: **MONOLITHIC CONCRETE** A) TYPE OF SURFACE: **B) TYPE MEMBRANE:** NONE **EPOXY COATED REINFORCING C) TYPE PROTECTION:** — AGE AND SERVICE – (27) YEAR THE BRIDGE WAS BUILT: 1996 (106) YEAR THE BRIDGE WAS REHABILITATED: N/A (42a) SERVICE ON BRIDGE: HIGHWAY (42b) UNDER BRIDGE: WATERWAY

(28a) NUMBER OF LANES CARRIED BY BRIDGE: 2 (28b) NUMBER OF LANES UNDER THE BRIDGE: 0 GEOMETRIC DATA -(48) MAXIMUM SPAN LENGTH: 69.9 FT (49) TOTAL BRIDGE LENGTH: 174.9 FT (50a) LEFT SIDEWALK WIDTH: 0.0 FT (50b) RIGHT SIDEWALK WIDTH: 00 FT (51) BRIDGE CURB TO CURB WIDTH: 24 FT (52) BRIDGE OUT TO OUT WIDTH: 25.9 FT (32) APPROACH ROADWAY (W/ SHLDS) WIDTH: 20.0 FT (33) BRIDGE MEDIAN: NO MEDIAN (34) BRIDGE SKEW: 0 DEGREES (35) BRIDGE FLARE: NO FLARE (520) MIN VERTICAL CLEARANCE OVER RD: NO RESTRICTION (47) MIN HORIZONTAL CLEARANCE ON ROADWAY: 24.0 FT (54a) VERT UNDERCLR: NOT A HIGHWAY OR RAILROAD (54b) MIN VERTICAL UNDERCLEARANCE: NOT APPLICABLE (55a) HORZ UNDERCLR: NOT A HIGHWAY OR RAILROAD (55b) MIN HORZ UNDERCLR ON RIGHT: NOT APPLICABLE (56) MIN HORZ UNDERCLR ON LEFT: NOT APPLICABLE NAVIGATION DATA (38) NAV CONTROL: NO NAVIGATION CONTROL (39) NAVIGATION VERTICAL CLEARANCE: N/A (116) LIFT BRIDGE VERT CLEARANCE: N/A



COUNTY: LAUDERDALE ROUTE: 0A115

SPECIAL CASE: 0

COUNTY SEQUENCE: 1

LOG MILE: 4.26

SUFFICIENCY RATING: 90.6

CLASSIFICATION -

(26)FUNCTIONAL CLASS:LOCAL RU(101)PARALLEL BRIDGE:NO PARALLE(102)TRAFFIC DIR:2-WA(103)TEMPORARY BRIDGE:NOT AP(110)NATIONAL TRUCK ROUTE:NOT ON TRUCK(37)HISTORICAL CLASS:BRIDGE IS NOT ELIGIBLE F NATIONAL REGISTER	EL BRIDGE Y TRAFFIC PLICABLE NETWORK
CONDITION RATINGS	
	7
	7
(60) SUBSTRUCTURE:	7
(61) STREAM CHANNEL AND CHANNEL PROTECTION:	6
(62) CULVERT CONDITION (IF APPLICABLE):	N
DESIGN LOAD AND WEIGHT POSTING	
(31) DESIGN LOADING:	HS-20-44
· · · · · · · · · · · · · · · · · · ·	AL LOADS
(70) BRIDGE POSTING CODE:	5
(41) WT POSTING STATUS: OPEN	
APPRAISAL	
(67) STRUCTURAL EVALUATION:	7
(68) DECK GEOMETRY:	5
(69) UNDERCLEARANCE RATING:	Ν
(71) WATERWAY ADEQUACY:	8
(72) APPROACH ROADWAY ALIGNMENT:	8
(36) TRAFFIC SAFETY FEATURES:	1000
(113) SCOUR CONDITION RATING:	8
RECOMMENDED IMPROVEMENTS	
(75) TYPE OF WORK: NOT APPLICABLE	
(76) LENGTH OF BRIDGE IMPROVEMENT:	N/A
(94) BRIDGE IMPROVEMENT COST:	
(95) ROADWAY IMPROVEMENT COST:	
(96) TOTAL PROJECT COST:	
(97) YEAR OF IMPROVEMENT COST ESTIMATE:	
INSPECTION DATES	
(90) DATE OF LAST REGULAR INSPECTION:	3/10/2020
(91) REGULAR INSPECTION FREQUENCY (MONTHS):	24
(93b) DATE OF LAST UNDERWATER INSP (MO/YR):	N/A
(92b) UNDERWATER INSP FREQUENCY (MONTHS):	Ν
(93c) DATE OF SPECIAL INSPECTION (MO/YR):	N/A
(92c) SPECIAL INSP FREQUENCY (MONTHS):	Ν

PRODUCED PURSUANT TO PUBLIC RECORDS REQUEST This document is covered by 23 USC §409 and its production pursuant to a public document records request does not waive the provisions of §409

PUBLICATION DATE 19-Mar-20

(40) NAVIGATION HORZ CLEARANCE:

NATIONAL BRIDGE INVENTOR	RY TDOT	
TENNESSEE INVENTORY AND APPRAIS	SAL REPORT TN DEPARTMENT OF TRANSPORTATION	
BRIDGE ID NUMBER: 490A1170003	COUNTY: LAUDERDALE	
BRIDGE OWNER: LAUDERDALE COUNTY	ROUTE: 04117	
FIPS CODE: 00000	SPECIAL CASE: 0	
ROAD NAME: BARR RD.	COUNTY SEQUENCE: 1	
CROSSING: BRANCH	LOG MILE: 3.75	
LOCATION: 4 MI. N. OF SR 88	SUFFICIENCY RATING: 79.6	
IDENTIFICATION	CLASSIFICATION	
(16a,b) LATITUDE: N 35.84336 DEGREES	(112) MEETS NBIS BRIDGE LENGTH: YES	
(17a,b) LONGITUDE: W 89.68842 DEGREES	(104) NATIONAL HIGHWAY SYSTEM: NOT A NHS ROUTE	
(98a) BORDER BRIDGE STATE CODE: N/A	(26) FUNCTIONAL CLASS: LOCAL RURAL ROAD	
(98b) PERCENT SHARE: N/A	(101) PARALLEL BRIDGE: NO PARALLEL BRIDGE	
(99) BORDER BRIDGE NUMBER: NOT APPLICABLE	(102) TRAFFIC DIR: 2-WAY TRAFFIC	
BRIDGE TYPE AND MATERIAL	(103) TEMPORARY BRIDGE: NOT APPLICABLE	
(43a) MAIN SPAN MATERIAL: STEEL	(110) NATIONAL TRUCK ROUTE: NOT ON TRUCK NETWORK	
(43a) MAIN SPAN MATERIAL: STEEL (44a) APPR SPAN MATERIAL: NOT APPLICABLE	(37) HISTORICAL CLASS: HISTORICAL SIGNIFICANCE HAS NOT BEEN DETERMINED	
	CONDITION RATINGS	
(45) NUMBER OF MAIN SPANS:3(46) NUMBER OF APPROACH SPANS:0	(58) DECK: 7	
(,	(59) SUPERSTRUCTURE: 7	
(107) TYPE OF DECK: WOOD OR TIMBER	(60) SUBSTRUCTURE: 6	
(108) TYPE OF WEARING SURFACE AND DECK PROTECTION:	(61) STREAM CHANNEL AND CHANNEL PROTECTION: 6	
A) TYPE OF SURFACE: ASPHALT	(62) CULVERT CONDITION (IF APPLICABLE):	
B) TYPE MEMBRANE: NONE	DESIGN LOAD AND WEIGHT POSTING	
C) TYPE PROTECTION: NONE		
AGE AND SERVICE	(31) DESIGN LOADING: OTHER OR UNKNOWN	
(27) YEAR THE BRIDGE WAS BUILT: 2002	WEIGHT POSTING (2 AXLE VEHICLES): ALL LEGAL LOADS	
(106) YEAR THE BRIDGE WAS REHABILITATED: N/A	WEIGHT POSTING (3 OR MORE AXLES): ALL LEGAL LOADS (70) BRIDGE POSTING CODE: 5	
(42a) SERVICE ON BRIDGE: HIGHWAY	(41) WT POSTING STATUS: WEIGHT POSTED	
(42b) UNDER BRIDGE: WATERWAY	APPRAISAL	
(28a) NUMBER OF LANES CARRIED BY BRIDGE: 2		
(28b) NUMBER OF LANES UNDER THE BRIDGE: 0	(67) STRUCTURAL EVALUATION: 6	
GEOMETRIC DATA	(68) DECK GEOMETRY: 4	
(48) MAXIMUM SPAN LENGTH: 19.4 FT	(69) UNDERCLEARANCE RATING: N	
(49) TOTAL BRIDGE LENGTH: 58.7 FT	(71) WATERWAY ADEQUACY: 6	
(50a) LEFT SIDEWALK WIDTH: 0.0 FT	(72) APPROACH ROADWAY ALIGNMENT: 8	
(50b) RIGHT SIDEWALK WIDTH: 0.0 FT	(36) TRAFFIC SAFETY FEATURES: 0000	
(51) BRIDGE CURB TO CURB WIDTH: 22.3 FT	(113) SCOUR CONDITION RATING: U	
(52) BRIDGE OUT TO OUT WIDTH: 24.3 FT	RECOMMENDED IMPROVEMENTS	
(32) APPROACH ROADWAY (W/ SHLDS) WIDTH: 24.0 FT	(75) TYPE OF WORK: BRIDGE WIDENING (NO DECK REPAIRS NEEDED)	
(33) BRIDGE MEDIAN: NO MEDIAN	(76) LENGTH OF BRIDGE IMPROVEMENT: 58.7 FT	
(34) BRIDGE SKEW: 0 DEGREES	(94) BRIDGE IMPROVEMENT COST: \$102,000.00	
(35) BRIDGE FLARE: NO FLARE	(95) ROADWAY IMPROVEMENT COST: \$11,000.00	
(520) MIN VERTICAL CLEARANCE OVER RD: NO RESTRICTION	(96) TOTAL PROJECT COST: \$154,000.00	
(47) MIN HORIZONTAL CLEARANCE ON ROADWAY: 22.3 FT	(97) YEAR OF IMPROVEMENT COST ESTIMATE: 2020	
(54a) VERT UNDERCLR: NOT A HIGHWAY OR RAILROAD	INSPECTION DATES	
(54b) MIN VERTICAL UNDERCLEARANCE: NOT APPLICABLE	(90) DATE OF LAST REGULAR INSPECTION: 2/6/2020	
(55a) HORZ UNDERCLR: NOT A HIGHWAY OR RAILROAD	(91) REGULAR INSPECTION FREQUENCY (MONTHS): 24	
(55b) MIN HORZ UNDERCLR ON RIGHT: NOT APPLICABLE	(93b) DATE OF LAST UNDERWATER INSP (MO/YR): N/A	
(56) MIN HORZ UNDERCLR ON LEFT: NOT APPLICABLE	(92b) UNDERWATER INSP FREQUENCY (MONTHS):	
	(93c) DATE OF SPECIAL INSPECTION (MO/YR): N/A	
(38) NAV CONTROL: NO NAVIGATION CONTROL	(92c) SPECIAL INSP FREQUENCY (MONTHS):	
(39) NAVIGATION VERTICAL CLEARANCE: N/A		
(116) LIFT BRIDGE VERT CLEARANCE: N/A	PRODUCED PURSUANT TO	
(40) NAVIGATION HORZ CLEARANCE: N/A	PUBLIC RECORDS REQUEST This document is covered by 23 USC §409	
	and its production pursuant to a public	

and its production pursuant to a public document records request does not waive the provisions of §409

NATIONAL BRIDGE INVENTOR TENNESSEE INVENTORY AND APPRAIS	TN
BRIDGE ID NUMBER: 490A1170001	COUNTY: LAUDERDALE
BRIDGE OWNER: LAUDERDALE COUNTY	ROUTE: 0A117
FIPS CODE: 00000	SPECIAL CASE: 0
ROAD NAME: BARR RD.	COUNTY SEQUENCE: 1
CROSSING: DITCH	LOG MILE: 5.37
LOCATION: 2.5 MI. N. OF SR 88	SUFFICIENCY RATING: 95.4
	CLASSIFICATION
(16a,b) LATITUDE: N 35.83267 DEGREES	(112) MEETS NBIS BRIDGE LENGTH: YES
(17a,b) LONGITUDE: W 89.66428 DEGREES	(104) NATIONAL HIGHWAY SYSTEM: NOT A NHS ROUTE
(98a) BORDER BRIDGE STATE CODE: N/A	(26) FUNCTIONAL CLASS: LOCAL RURAL ROAD
(98b) PERCENT SHARE: N/A	(101) PARALLEL BRIDGE: NO PARALLEL BRIDGE
(99) BORDER BRIDGE NUMBER: NOT APPLICABLE	(102) TRAFFIC DIR: 2-WAY TRAFFIC
BRIDGE TYPE AND MATERIAL	(103) TEMPORARY BRIDGE: NOT APPLICABLE
(43a) MAIN SPAN MATERIAL: PRESTRESSED CONCRETE (44a) APPR SPAN MATERIAL: NOT APPLICABLE	(110) NATIONAL TRUCK ROUTE:NOT ON TRUCK NETWORK(37) HISTORICAL CLASS:BRIDGE IS NOT ELIGIBLE FOR THENATIONAL DECISIONDECISION
	NATIONAL REGISTER CONDITION RATINGS
(45) NUMBER OF MAIN SPANS: 1 (46) NUMBER OF APPROACH SPANS: 0	(58) DECK: 7
(107) TYPE OF DECK: CONCRETE PRECAST PANELS	(59) SUPERSTRUCTURE: 6
(107) TYPE OF WEARING SURFACE AND DECK PROTECTION:	(60) SUBSTRUCTURE: 7
A) TYPE OF SURFACE: MONOLITHIC CONCRETE	(61) STREAM CHANNEL AND CHANNEL PROTECTION: 6
	(62) CULVERT CONDITION (IF APPLICABLE):
B) TYPE MEMBRANE: NONE (02) COLVERT CONDITION (IF AFFLICABLE). NON	
AGE AND SERVICE	(31) DESIGN LOADING: HS-20-44
	WEIGHT POSTING (2 AXLE VEHICLES): ALL LEGAL LOADS
(27) YEAR THE BRIDGE WAS BUILT: 1999	WEIGHT POSTING (3 OR MORE AXLES): ALL LEGAL LOADS
(106) YEAR THE BRIDGE WAS REHABILITATED: N/A	(70) BRIDGE POSTING CODE: 5
(42a) SERVICE ON BRIDGE:HIGHWAY(42b) UNDER BRIDGE:WATERWAY	(41) WT POSTING STATUS: OPEN
(28a) NUMBER OF LANES CARRIED BY BRIDGE: 2	APPRAISAL
(28b) NUMBER OF LANES UNDER THE BRIDGE: 0	(67) STRUCTURAL EVALUATION: 6
GEOMETRIC DATA	(68) DECK GEOMETRY: 5
	(69) UNDERCLEARANCE RATING: N
(48) MAXIMUM SPAN LENGTH: 89.9 FT (49) TOTAL BRIDGE LENGTH: 89.9 FT	(71) WATERWAY ADEQUACY: 7
(50a) LEFT SIDEWALK WIDTH: 0.0 FT	(72) APPROACH ROADWAY ALIGNMENT: 8
(50b) RIGHT SIDEWALK WIDTH: 0.0 FT	(36) TRAFFIC SAFETY FEATURES: 1000
(51) BRIDGE CURB TO CURB WIDTH: 25.6 FT	(113) SCOUR CONDITION RATING: 8
(52) BRIDGE OUT TO OUT WIDTH: 27.9 FT	RECOMMENDED IMPROVEMENTS
(32) APPROACH ROADWAY (W/ SHLDS) WIDTH: 24.0 FT	(75) TYPE OF WORK: NOT APPLICABLE
(33) BRIDGE MEDIAN: NO MEDIAN	(76) LENGTH OF BRIDGE IMPROVEMENT: N/A
(34) BRIDGE SKEW: 0 DEGREES	(94) BRIDGE IMPROVEMENT COST:
(35) BRIDGE FLARE: NO FLARE	(95) ROADWAY IMPROVEMENT COST:
(520) MIN VERTICAL CLEARANCE OVER RD: NO RESTRICTION	(96) TOTAL PROJECT COST:
(47) MIN HORIZONTAL CLEARANCE ON ROADWAY: 25.6 FT	(97) YEAR OF IMPROVEMENT COST ESTIMATE:
(54a) VERT UNDERCLR: NOT A HIGHWAY OR RAILROAD	INSPECTION DATES
(54b) MIN VERTICAL UNDERCLEARANCE: NOT APPLICABLE	(90) DATE OF LAST REGULAR INSPECTION: 2/6/2020
(55a) HORZ UNDERCLR: NOT A HIGHWAY OR RAILROAD	(91) REGULAR INSPECTION FREQUENCY (MONTHS): 24
(55b) MIN HORZ UNDERCLR ON RIGHT: NOT APPLICABLE	(93b) DATE OF LAST UNDERWATER INSP (MO/YR): N/A
(56) MIN HORZ UNDERCLR ON LEFT: NOT APPLICABLE	(92b) UNDERWATER INSP FREQUENCY (MONTHS): N
(38) NAV CONTROL: NO NAVIGATION CONTROL	(93c) DATE OF SPECIAL INSPECTION (MO/YR): N/A (92c) SPECIAL INSP FREQUENCY (MONTHS): N
(38) NAV CONTROL: NO NAVIGATION CONTROL (39) NAVIGATION VERTICAL CLEARANCE: N/A	(92c) SPECIAL INSP_FREQUENCY (MONTHS):
(116) LIFT BRIDGE VERT CLEARANCE: N/A	PRODUCED PURSUANT TO
(40) NAVIGATION HORZ CLEARANCE: N/A	PUBLIC RECORDS REQUEST
	This document is covered by 23 USC §409 and its production pursuant to a public
PUBLICATION DATE	and its production pursuant to a public document records request does not

NATIONAL BRIDGE INVENTOR TENNESSEE INVENTORY AND APPRAIS	TN
BRIDGE ID NUMBER: 490A1210001	COUNTY: LAUDERDALE
BRIDGE OWNER: LAUDERDALE COUNTY	ROUTE: 0A121
FIPS CODE: 00000	SPECIAL CASE: 0
ROAD NAME: DEE WEBB RD.	COUNTY SEQUENCE: 1
CROSSING: OLD BED FORKED DEER	LOG MILE: 2.27
LOCATION: 2.2 MI. E. OF SR88	SUFFICIENCY RATING: 87.0
IDENTIFICATION	
(16a,b) LATITUDE: N 35.88108 DEGREES	(112) MEETS NBIS BRIDGE LENGTH: YES
(17a,b) LONGITUDE: W 89.59733 DEGREES	(104) NATIONAL HIGHWAY SYSTEM: NOT A NHS ROUTE
(98a) BORDER BRIDGE STATE CODE: N/A	(26) FUNCTIONAL CLASS: LOCAL RURAL ROAD
(98b) PERCENT SHARE: N/A	(101) PARALLEL BRIDGE: NO PARALLEL BRIDGE
(99) BORDER BRIDGE NUMBER: NOT APPLICABLE	(102) TRAFFIC DIR: 2-WAY TRAFFIC
BRIDGE TYPE AND MATERIAL	(103) TEMPORARY BRIDGE: NOT APPLICABLE
(43a) MAIN SPAN MATERIAL: PRESTRESSED CONCRETE	(110) NATIONAL TRUCK ROUTE: NOT ON TRUCK NETWORK
CONTINUOUS	(37) HISTORICAL CLASS: HISTORICAL SIGNIFICANCE HAS NOT BEEN DETERMINED
(44a) APPR SPAN MATERIAL: NOT APPLICABLE	
(45) NUMBER OF MAIN SPANS: 6 (46) NUMBER OF APPROACH SPANS: 0	(58) DECK: 7
	(59) SUPERSTRUCTURE: 7
(107) TYPE OF DECK: CONCRETE PRECAST PANELS (108) TYPE OF WEARING SURFACE AND DECK PROTECTION:	(60) SUBSTRUCTURE: 7
A) TYPE OF SURFACE: MONOLITHIC CONCRETE	(61) STREAM CHANNEL AND CHANNEL PROTECTION: 7
B) TYPE MEMBRANE: NONE	(62) CULVERT CONDITION (IF APPLICABLE): N
C) TYPE PROTECTION: NONE	DESIGN LOAD AND WEIGHT POSTING
-,	(31) DESIGN LOADING: HS-20-44
AGE AND SERVICE	WEIGHT POSTING (2 AXLE VEHICLES): ALL LEGAL LOADS
(27) YEAR THE BRIDGE WAS BUILT: 1988	WEIGHT POSTING (3 OR MORE AXLES): ALL LEGAL LOADS
(106) YEAR THE BRIDGE WAS REHABILITATED: N/A	(70) BRIDGE POSTING CODE: 5
(42a) SERVICE ON BRIDGE: HIGHWAY	(41) WT POSTING STATUS: OPEN
(42b) UNDER BRIDGE: WATERWAY	APPRAISAL
(28a) NUMBER OF LANES CARRIED BY BRIDGE: 2	(67) STRUCTURAL EVALUATION: 7
(28b) NUMBER OF LANES UNDER THE BRIDGE: 0	(68) DECK GEOMETRY: 5
GEOMETRIC DATA	(69) UNDERCLEARANCE RATING: N
(48) MAXIMUM SPAN LENGTH: 54.1 FT	(71) WATERWAY ADEQUACY: 6
(49) TOTAL BRIDGE LENGTH: 319.9 FT	(72) APPROACH ROADWAY ALIGNMENT: 8
(50a) LEFT SIDEWALK WIDTH: 0.0 FT	(36) TRAFFIC SAFETY FEATURES: 1000
(50b) RIGHT SIDEWALK WIDTH: 0.0 FT	(113) SCOUR CONDITION RATING: 8
(51) BRIDGE CURB TO CURB WIDTH: 24 FT	RECOMMENDED IMPROVEMENTS
(52) BRIDGE OUT TO OUT WIDTH: 26.2 FT (32) APPROACH ROADWAY (W/ SHLDS) WIDTH: 25.9 FT	(75) TYPE OF WORK: NOT APPLICABLE
(32) AFFROACH ROADWAT (W/ SHEDS) WIDTH. 23.9 FT	(76) LENGTH OF BRIDGE IMPROVEMENT: N/A
(34) BRIDGE SKEW: 0 DEGREES	(94) BRIDGE IMPROVEMENT COST:
(35) BRIDGE FLARE: NO FLARE	(95) ROADWAY IMPROVEMENT COST:
(520) MIN VERTICAL CLEARANCE OVER RD: NO RESTRICTION	(96) TOTAL PROJECT COST:
(47) MIN HORIZONTAL CLEARANCE ON ROADWAY: 24.0 FT	(97) YEAR OF IMPROVEMENT COST ESTIMATE:
(54a) VERT UNDERCLR: NOT A HIGHWAY OR RAILROAD	INSPECTION DATES
(54b) MIN VERTICAL UNDERCLEARANCE: NOT APPLICABLE	(90) DATE OF LAST REGULAR INSPECTION: 3/27/2018
(55a) HORZ UNDERCLR: NOT A HIGHWAY OR RAILROAD	(91) REGULAR INSPECTION FREQUENCY (MONTHS): 24
(55b) MIN HORZ UNDERCLR ON RIGHT: NOT APPLICABLE	(93b) DATE OF LAST UNDERWATER INSP (MO/YR): 06/2016
(56) MIN HORZ UNDERCLR ON LEFT: NOT APPLICABLE	(92b) UNDERWATER INSP FREQUENCY (MONTHS): Y60
NAVIGATION DATA	(93c) DATE OF SPECIAL INSPECTION (MO/YR): N/A
(38) NAV CONTROL: NO NAVIGATION CONTROL	(92c) SPECIAL INSP FREQUENCY (MONTHS): N
(39) NAVIGATION VERTICAL CLEARANCE: N/A	DDADLICED DUDCHANT TA
(116) LIFT BRIDGE VERT CLEARANCE: N/A	PRODUCED PURSUANT TO PUBLIC RECORDS REQUEST
(40) NAVIGATION HORZ CLEARANCE: N/A	This document is covered by 23 USC \$409
PUBLICATION DATE	and its production pursuant to a public

This document is covered by 23 USC \$40 and its production pursuant to a public document records request does not waive the provisions of \$409

NATIONAL BRIDGE INVENTO TENNESSEE INVENTORY AND APPRAI	TN	
BRIDGE ID NUMBER: 490A1210003	COUNTY: LAUDERDALE	
BRIDGE OWNER: LAUDERDALE COUNTY	ROUTE: 0A121	
FIPS CODE: 00000	SPECIAL CASE: 0	
ROAD NAME: DEE WEBB RD.	COUNTY SEQUENCE: 1	
CROSSING: KNOB CREEK	LOG MILE: 3.81	
LOCATION: 3.8 MI E OF SR88	SUFFICIENCY RATING: 25.6	
IDENTIFICATION	CLASSIFICATION	
(16a,b) LATITUDE: N 35.88036 DEGREES	(112) MEETS NBIS BRIDGE LENGTH: YES	
(17a,b) LONGITUDE: W 89.56983 DEGREES	(104) NATIONAL HIGHWAY SYSTEM: NOT A NHS ROUTE	
(98a) BORDER BRIDGE STATE CODE: N/A	(26) FUNCTIONAL CLASS: LOCAL RURAL ROAD	
(98b) PERCENT SHARE: N/A	(101) PARALLEL BRIDGE: NO PARALLEL BRIDGE	
(99) BORDER BRIDGE NUMBER: NOT APPLICABLE	(102) TRAFFIC DIR: 2-WAY TRAFFIC	
BRIDGE TYPE AND MATERIAL	(103) TEMPORARY BRIDGE: TEMPORARY BRIDGE IN-PLACE	
(43a) MAIN SPAN MATERIAL: STEEL CONTINUOUS (44a) APPR SPAN MATERIAL: NOT APPLICABLE	(110) NATIONAL TRUCK ROUTE: NOT ON TRUCK NETWORK (37) HISTORICAL CLASS: HISTORICAL SIGNIFICANCE HAS	
(45) NUMBER OF MAIN SPANS: 2		
(46) NUMBER OF APPROACH SPANS: 0		
(107) TYPE OF DECK: WOOD OR TIMBER	(60) SUBSTRUCTURE: 4	
(108) TYPE OF WEARING SURFACE AND DECK PROTECTION:		
A) TYPE OF SURFACE: ASPHALT B) TYPE MEMBRANE: NONE		
C) TYPE PROTECTION: NONE		
-,	(31) DESIGN LOADING: OTHER OR UNKNOWN	
AGE AND SERVICE	WEIGHT POSTING (2 AXLE VEHICLES): ALL LEGAL LOADS	
(27) YEAR THE BRIDGE WAS BUILT: 1970	WEIGHT POSTING (2 AXLE VEHICLES): ALL LEGAL LOADS WEIGHT POSTING (3 OR MORE AXLES): ALL LEGAL LOADS	
(106) YEAR THE BRIDGE WAS REHABILITATED: N/A	(70) BRIDGE POSTING CODE: 5	
(42a) SERVICE ON BRIDGE: HIGHWAY	(41) WT POSTING STATUS: OPEN. TEMP STRUCTURE	
(42b) UNDER BRIDGE: WATERWAY		
(28a) NUMBER OF LANES CARRIED BY BRIDGE: 2		
(28b) NUMBER OF LANES UNDER THE BRIDGE: 0	(68) DECK GEOMETRY: 5	
GEOMETRIC DATA		
(48) MAXIMUM SPAN LENGTH: 21.0 FT	(71) WATERWAY ADEQUACY: 6	
(49) TOTAL BRIDGE LENGTH: 41.0 FT	(72) APPROACH ROADWAY ALIGNMENT: 8	
(50a) LEFT SIDEWALK WIDTH: 0.0 FT	(36) TRAFFIC SAFETY FEATURES: 0000	
(50b) RIGHT SIDEWALK WIDTH: 0.0 FT	(113) SCOUR CONDITION RATING: 5	
(51) BRIDGE CURB TO CURB WIDTH: 24.9 FT	RECOMMENDED IMPROVEMENTS	
(52) BRIDGE OUT TO OUT WIDTH: 26.2 FT		
(32) APPROACH ROADWAY (W/ SHLDS) WIDTH: 29.9 FT (33) BRIDGE MEDIAN: NO MEDIAN		
(33) BRIDGE MEDIAN:NO MEDIAN(34) BRIDGE SKEW:0 DEGREES		
(35) BRIDGE FLARE: NO FLARE		
(520) MIN VERTICAL CLEARANCE OVER RD: NO RESTRICTION		
(47) MIN HORIZONTAL CLEARANCE ON ROADWAY: 24.9 FT		
(54a) VERT UNDERCLR: NOT A HIGHWAY OR RAILROAD		
(54b) MIN VERTICAL UNDERCLEARANCE: NOT APPLICABLE		
(55a) HORZ UNDERCLR: NOT A HIGHWAY OR RAILROAD		
(55b) MIN HORZ UNDERCLR ON RIGHT: NOT APPLICABLE		
(56) MIN HORZ UNDERCLR ON LEFT: NOT APPLICABLE		
NAVIGATION DATA	(93c) DATE OF SPECIAL INSPECTION (MO/YR): N/A	
(38) NAV CONTROL: NO NAVIGATION CONTROL	(92c) SPECIAL INSP FREQUENCY (MONTHS): N	
(39) NAVIGATION VERTICAL CLEARANCE: N/A	BRADHARD DUBALLANG TO	
(116) LIFT BRIDGE VERT CLEARANCE: N/A	PRODUCED PURSUANT TO PUBLIC RECORDS REQUEST	
(40) NAVIGATION HORZ CLEARANCE: N/A	This document is covered by 23 USC \$409	
	and its production pursuant to a public	
PUBLICATION DATE	document records request does not	

NATIONAL BRIDGE INVENTOR TENNESSEE INVENTORY AND APPRAIS	TN	
BRIDGE ID NUMBER: 490A1240001	COUNTY: LAUDERDALE	
BRIDGE OWNER: LAUDERDALE COUNTY	ROUTE: 0A124	
FIPS CODE: 00000	SPECIAL CASE: 0	
ROAD NAME: PORTERS GAP RD.	COUNTY SEQUENCE: 1	
CROSSING: KNOB CREEK	LOG MILE: 2.26	
LOCATION: 3 MI. S. OF SR 88	SUFFICIENCY RATING: 93.6	
(16a,b) LATITUDE: N 35.87164 DEGREES	(112) MEETS NBIS BRIDGE LENGTH: YES	
(17a,b) LONGITUDE: W 89.50153 DEGREES	(104) NATIONAL HIGHWAY SYSTEM: NOT A NHS ROUTE	
(98a) BORDER BRIDGE STATE CODE: N/A	(26) FUNCTIONAL CLASS: LOCAL RURAL ROAD	
(98b) PERCENT SHARE: N/A	(101) PARALLEL BRIDGE: NO PARALLEL BRIDGE	
(99) BORDER BRIDGE NUMBER: NOT APPLICABLE	(102) TRAFFIC DIR: 2-WAY TRAFFIC	
	(102) TEMPORARY BRIDGE: NOT APPLICABLE	
BRIDGE TYPE AND MATERIAL	(110) NATIONAL TRUCK ROUTE: NOT ON TRUCK NETWORK	
(43a) MAIN SPAN MATERIAL: PRESTRESSED CONCRETE CONTINUOUS (37) HISTORICAL CLASS: BRIDGE IS NOT ELIGIBLE FOR THE		
(44a) APPR SPAN MATERIAL: NOT APPLICABLE		
(45) NUMBER OF MAIN SPANS: 3		
(46) NUMBER OF APPROACH SPANS: 0	(58) DECK: 7	
(107) TYPE OF DECK: CONCRETE PRECAST PANELS	(59) SUPERSTRUCTURE: 7	
(108) TYPE OF WEARING SURFACE AND DECK PROTECTION:	(60) SUBSTRUCTURE: 7	
A) TYPE OF SURFACE: MONOLITHIC CONCRETE	(61) STREAM CHANNEL AND CHANNEL PROTECTION: 6	
B) TYPE MEMBRANE: NONE	(62) CULVERT CONDITION (IF APPLICABLE): N	
C) TYPE PROTECTION: EPOXY COATED REINFORCING	DESIGN LOAD AND WEIGHT POSTING	
AGE AND SERVICE	(31) DESIGN LOADING: OTHER OR UNKNOWN	
(27) YEAR THE BRIDGE WAS BUILT: 1999	WEIGHT POSTING (2 AXLE VEHICLES): ALL LEGAL LOADS	
(106) YEAR THE BRIDGE WAS REHABILITATED: N/A	WEIGHT POSTING (3 OR MORE AXLES): ALL LEGAL LOADS	
(42a) SERVICE ON BRIDGE: HIGHWAY	(70) BRIDGE POSTING CODE: 5	
(42b) UNDER BRIDGE: WATERWAY	(41) WT POSTING STATUS: OPEN	
(28a) NUMBER OF LANES CARRIED BY BRIDGE: 2	APPRAISAL	
(28b) NUMBER OF LANES UNDER THE BRIDGE: 0	(67) STRUCTURAL EVALUATION: 7	
GEOMETRIC DATA	(68) DECK GEOMETRY: 5	
(48) MAXIMUM SPAN LENGTH: 58.4 FT	(69) UNDERCLEARANCE RATING: N	
(49) TOTAL BRIDGE LENGTH: 180.1 FT	(71) WATERWAY ADEQUACY: 7	
(50a) LEFT SIDEWALK WIDTH: 0.0 FT	(72) APPROACH ROADWAY ALIGNMENT: 8	
(50b) RIGHT SIDEWALK WIDTH: 0.0 FT	(36) TRAFFIC SAFETY FEATURES: 1111	
(51) BRIDGE CURB TO CURB WIDTH: 24 FT	(113) SCOUR CONDITION RATING: 8	
(52) BRIDGE OUT TO OUT WIDTH: 25.9 FT	RECOMMENDED IMPROVEMENTS	
(32) APPROACH ROADWAY (W/ SHLDS) WIDTH: 24.0 FT	(75) TYPE OF WORK: NOT APPLICABLE	
(33) BRIDGE MEDIAN: NO MEDIAN	(76) LENGTH OF BRIDGE IMPROVEMENT: N/A	
(34) BRIDGE SKEW: 15 DEGREES	(94) BRIDGE IMPROVEMENT COST:	
(35) BRIDGE FLARE: NO FLARE	(95) ROADWAY IMPROVEMENT COST:	
(520) MIN VERTICAL CLEARANCE OVER RD: NO RESTRICTION	(96) TOTAL PROJECT COST:	
(47) MIN HORIZONTAL CLEARANCE ON ROADWAY: 23.6 FT	(97) YEAR OF IMPROVEMENT COST ESTIMATE:	
(54a) VERT UNDERCLR: NOT A HIGHWAY OR RAILROAD	INSPECTION DATES	
(54b) MIN VERTICAL UNDERCLEARANCE: NOT APPLICABLE	(90) DATE OF LAST REGULAR INSPECTION: 1/13/2020	
(55a) HORZ UNDERCLR: NOT A HIGHWAY OR RAILROAD	(91) REGULAR INSPECTION FREQUENCY (MONTHS): 24	
(55b) MIN HORZ UNDERCLR ON RIGHT: NOT APPLICABLE	(93b) DATE OF LAST UNDERWATER INSP (MO/YR): N/A	
(56) MIN HORZ UNDERCLR ON LEFT: NOT APPLICABLE	(92b) UNDERWATER INSP FREQUENCY (MONTHS): N	
	(93c) DATE OF SPECIAL INSPECTION (MO/YR): N/A	
(38) NAV CONTROL: NO NAVIGATION CONTROL	(92c) SPECIAL INSP FREQUENCY (MONTHS):	
(39) NAVIGATION VERTICAL CLEARANCE: N/A		
(116) LIFT BRIDGE VERT CLEARANCE: N/A	PRODUCED PURSUANT TO	
(40) NAVIGATION HORZ CLEARANCE: N/A	PUBLIC RECORDS REQUEST	
	This document is covered by 23 USC \$409	
PUBLICATION DATE	and its production pursuant to a public	

Fhis document is covered by 23 USC §40 and its production pursuant to a public document records request does not waive the provisions of §409

NATIONAL BRIDGE INVENTOR TENNESSEE INVENTORY AND APPRAIS	TNI
BRIDGE ID NUMBER: 490A1310001	COUNTY: LAUDERDALE
BRIDGE OWNER: LAUDERDALE COUNTY	ROUTE: 0A131
FIPS CODE: 00000	SPECIAL CASE: 0
ROAD NAME: CATES RD.	COUNTY SEQUENCE: 1
CROSSING: BRANCH	LOG MILE: 1.54
LOCATION: 3 MI. W. OF SR3	SUFFICIENCY RATING: 83.0
IDENTIFICATION	CLASSIFICATION
(16a,b) LATITUDE: N 35.86794 DEGREES	(112) MEETS NBIS BRIDGE LENGTH: NO
(17a,b) LONGITUDE: W 89.48156 DEGREES	(104) NATIONAL HIGHWAY SYSTEM: NOT A NHS ROUTE
(98a) BORDER BRIDGE STATE CODE: N/A	(26) FUNCTIONAL CLASS: LOCAL RURAL ROAD
(98b) PERCENT SHARE: N/A	(101) PARALLEL BRIDGE: NO PARALLEL BRIDGE
(99) BORDER BRIDGE NUMBER: NOT APPLICABLE	(102) TRAFFIC DIR: 2-WAY TRAFFIC
BRIDGE TYPE AND MATERIAL	(103) TEMPORARY BRIDGE: NOT APPLICABLE
(43a) MAIN SPAN MATERIAL: CONCRETE (44a) APPR SPAN MATERIAL: NOT APPLICABLE	(110) NATIONAL TRUCK ROUTE: NOT ON TRUCK NETWORK (37) HISTORICAL CLASS: HISTORICAL SIGNIFICANCE HAS NOT BEEN DETERMINED
	CONDITION RATINGS
(45) NUMBER OF MAIN SPANS: 1 (46) NUMBER OF APPROACH SPANS: 0	(58) DECK: N
(107) TYPE OF DECK: CONCRETE CAST-IN-PLACE	(59) SUPERSTRUCTURE: N
(108) TYPE OF WEARING SURFACE AND DECK PROTECTION:	(60) SUBSTRUCTURE: N
A) TYPE OF SURFACE: MONOLITHIC CONCRETE	(61) STREAM CHANNEL AND CHANNEL PROTECTION: 6
B) TYPE MEMBRANE: NONE	(62) CULVERT CONDITION (IF APPLICABLE): 7
C) TYPE PROTECTION: NONE	DESIGN LOAD AND WEIGHT POSTING
AGE AND SERVICE	(31) DESIGN LOADING: HS-20-44
(27) YEAR THE BRIDGE WAS BUILT: 1989	WEIGHT POSTING (2 AXLE VEHICLES): ALL LEGAL LOADS
(106) YEAR THE BRIDGE WAS REHABILITATED: N/A	WEIGHT POSTING (3 OR MORE AXLES): ALL LEGAL LOADS
(42a) SERVICE ON BRIDGE: HIGHWAY	(70) BRIDGE POSTING CODE: 5
(42b) UNDER BRIDGE: WATERWAY	(41) WT POSTING STATUS: OPEN
(28a) NUMBER OF LANES CARRIED BY BRIDGE: 2	APPRAISAL
(28b) NUMBER OF LANES UNDER THE BRIDGE: 0	(67) STRUCTURAL EVALUATION: 7
GEOMETRIC DATA	(68) DECK GEOMETRY: 4
(48) MAXIMUM SPAN LENGTH: 18.4 FT	(69) UNDERCLEARANCE RATING: N
(49) TOTAL BRIDGE LENGTH: 18.4 FT	(71) WATERWAY ADEQUACY: 8
(50a) LEFT SIDEWALK WIDTH: 0.0 FT	(72) APPROACH ROADWAY ALIGNMENT: 8
(50b) RIGHT SIDEWALK WIDTH: 0.0 FT	(36) TRAFFIC SAFETY FEATURES: 0000 (113) SCOUR CONDITION RATING: 8
(51) BRIDGE CURB TO CURB WIDTH: 21 FT	
(52) BRIDGE OUT TO OUT WIDTH: 24.6 FT	
(32) APPROACH ROADWAY (W/ SHLDS) WIDTH: 24.0 FT	(75) TYPE OF WORK: NOT APPLICABLE (76) LENGTH OF BRIDGE IMPROVEMENT: N/A
(33) BRIDGE MEDIAN: NO MEDIAN	(76) LENGTH OF BRIDGE IMPROVEMENT: N/A (94) BRIDGE IMPROVEMENT COST:
(34) BRIDGE SKEW: 0 DEGREES	(95) ROADWAY IMPROVEMENT COST:
(35) BRIDGE FLARE: NO FLARE	(96) TOTAL PROJECT COST:
(520) MIN VERTICAL CLEARANCE OVER RD: NO RESTRICTION (47) MIN HORIZONTAL CLEARANCE ON ROADWAY: 21.0 FT	(97) YEAR OF IMPROVEMENT COST ESTIMATE:
(47) MIN HORIZONTAL CELARANCE ON ROADWAT. 21.0 FT	INSPECTION DATES
(54b) MIN VERTICAL UNDERCLEARANCE: NOT APPLICABLE	(90) DATE OF LAST REGULAR INSPECTION: 1/8/2020
(55a) HORZ UNDERCLR: NOT A HIGHWAY OR RAILROAD	(91) REGULAR INSPECTION FREQUENCY (MONTHS): 24
(55b) MIN HORZ UNDERCLR ON RIGHT: NOT APPLICABLE	(93b) DATE OF LAST UNDERWATER INSP (MO/YR): N/A
(56) MIN HORZ UNDERCLR ON LEFT: NOT APPLICABLE	(92b) UNDERWATER INSP FREQUENCY (MONTHS):
	(93c) DATE OF SPECIAL INSPECTION (MO/YR): N/A
(38) NAV CONTROL: NO NAVIGATION CONTROL	(92c) SPECIAL INSP FREQUENCY (MONTHS): N
(39) NAVIGATION VERTICAL CLEARANCE: N/A	PRODUCED PURSUANT TO
(116) LIFT BRIDGE VERT CLEARANCE: N/A	PUBLIC RECORDS REQUEST
(40) NAVIGATION HORZ CLEARANCE: N/A	This document is covered by 23 USC §409
PUBLICATION DATE	and its production pursuant to a public document records request does not

NATIONAL BRIDGE INVENTOR TENNESSEE INVENTORY AND APPRAIS		
BRIDGE ID NUMBER: 490A1340001 COUNTY: LAUDERDALE		
BRIDGE OWNER: LAUDERDALE COUNTY	ROUTE: 0A134	
FIPS CODE: 00000	SPECIAL CASE: 0	
ROAD NAME: STEELMAN RD.	COUNTY SEQUENCE: 1	
CROSSING: BRANCH	LOG MILE: 1.10	
LOCATION: 1.5 MI, W. OF SR3	SUFFICIENCY RATING: 51.2	
IDENTIFICATION	CLASSIFICATION	
(16a,b) LATITUDE: N 35.85228 DEGREES	(112) MEETS NBIS BRIDGE LENGTH: YES	
(17a,b) LONGITUDE: W 89.46522 DEGREES	(104) NATIONAL HIGHWAY SYSTEM: NOT A NHS ROUTE	
(98a) BORDER BRIDGE STATE CODE: N/A	(26) FUNCTIONAL CLASS: LOCAL RURAL ROAD	
(98b) PERCENT SHARE: N/A	(101) PARALLEL BRIDGE: NO PARALLEL BRIDGE	
(99) BORDER BRIDGE NUMBER: NOT APPLICABLE	(102) TRAFFIC DIR: 2-WAY TRAFFIC	
BRIDGE TYPE AND MATERIAL	(103) TEMPORARY BRIDGE: NOT APPLICABLE	
(43a) MAIN SPAN MATERIAL: WOOD OR TIMBER	(110) NATIONAL TRUCK ROUTE: NOT ON TRUCK NETWORK	
(44a) APPR SPAN MATERIAL: NOT APPLICABLE	(37) HISTORICAL CLASS: HISTORICAL SIGNIFICANCE HAS	
	NOT BEEN DETERMINED	
(45) NUMBER OF MAIN SPANS: 1		
(46) NUMBER OF APPROACH SPANS: 0	(58) DECK: 6	
(107) TYPE OF DECK: WOOD OR TIMBER	(59) SUPERSTRUCTURE: 6	
(108) TYPE OF WEARING SURFACE AND DECK PROTECTION:	(60) SUBSTRUCTURE: 6	
A) TYPE OF SURFACE: ASPHALT	(61) STREAM CHANNEL AND CHANNEL PROTECTION: 5	
B) TYPE MEMBRANE: NONE	(62) CULVERT CONDITION (IF APPLICABLE):	
C) TYPE PROTECTION: NONE	DESIGN LOAD AND WEIGHT POSTING	
AGE AND SERVICE	(31) DESIGN LOADING: OTHER OR UNKNOWN	
(27) YEAR THE BRIDGE WAS BUILT: 1999	WEIGHT POSTING (2 AXLE VEHICLES): 7 TONS	
(106) YEAR THE BRIDGE WAS REHABILITATED: N/A	WEIGHT POSTING (3 OR MORE AXLES): 12 TONS	
(42a) SERVICE ON BRIDGE: HIGHWAY	(70) BRIDGE POSTING CODE: 3	
(42b) UNDER BRIDGE: WATERWAY	(41) WT POSTING STATUS: WEIGHT POSTED	
(28a) NUMBER OF LANES CARRIED BY BRIDGE: 2	APPRAISAL	
(28b) NUMBER OF LANES UNDER THE BRIDGE: 0	(67) STRUCTURAL EVALUATION: 4	
GEOMETRIC DATA	(68) DECK GEOMETRY: 4	
(48) MAXIMUM SPAN LENGTH: 26.9 FT	(69) UNDERCLEARANCE RATING: N	
(49) TOTAL BRIDGE LENGTH: 27.6 FT	(71) WATERWAY ADEQUACY: 6	
(50a) LEFT SIDEWALK WIDTH: 0.0 FT	(72) APPROACH ROADWAY ALIGNMENT: 6	
(50b) RIGHT SIDEWALK WIDTH: 0.0 FT	(36) TRAFFIC SAFETY FEATURES: 0000	
(51) BRIDGE CURB TO CURB WIDTH: 22.3 FT	(113) SCOUR CONDITION RATING: 8	
(52) BRIDGE OUT TO OUT WIDTH: 23.6 FT	RECOMMENDED IMPROVEMENTS	
(32) APPROACH ROADWAY (W/ SHLDS) WIDTH: 24.0 FT	(75) TYPE OF WORK: BRIDGE WIDENING (NO DECK REPAIRS NEEDED)	
(33) BRIDGE MEDIAN: NO MEDIAN	(76) LENGTH OF BRIDGE IMPROVEMENT: 27.6 FT	
(34) BRIDGE SKEW: 8 DEGREES	(94) BRIDGE IMPROVEMENT COST: \$64,000.00	
(35) BRIDGE FLARE: NO FLARE	(95) ROADWAY IMPROVEMENT COST: \$7,000.00	
(520) MIN VERTICAL CLEARANCE OVER RD: NO RESTRICTION	(96) TOTAL PROJECT COST: \$97,000.00	
(47) MIN HORIZONTAL CLEARANCE ON ROADWAY: 22.3 FT	(97) YEAR OF IMPROVEMENT COST ESTIMATE: 2020	
(54a) VERT UNDERCLR: NOT A HIGHWAY OR RAILROAD	INSPECTION DATES	
(54b) MIN VERTICAL UNDERCLEARANCE: NOT APPLICABLE	(90) DATE OF LAST REGULAR INSPECTION: 1/7/2020	
(55a) HORZ UNDERCLR: NOT A HIGHWAY OR RAILROAD	(91) REGULAR INSPECTION FREQUENCY (MONTHS): 24	
(55b) MIN HORZ UNDERCLR ON RIGHT: NOT APPLICABLE	(93b) DATE OF LAST UNDERWATER INSP (MO/YR): N/A	
(56) MIN HORZ UNDERCLR ON LEFT: NOT APPLICABLE	(92b) UNDERWATER INSP FREQUENCY (MONTHS): N	
NAVIGATION DATA	(93c) DATE OF SPECIAL INSPECTION (MO/YR): N/A	
(38) NAV CONTROL: NO NAVIGATION CONTROL	(92c) SPECIAL INSP FREQUENCY (MONTHS): N	
(39) NAVIGATION VERTICAL CLEARANCE: N/A	PRODUCED PURSUANT TO	
(116) LIFT BRIDGE VERT CLEARANCE: N/A	PUBLIC RECORDS REQUEST	
(40) NAVIGATION HORZ CLEARANCE: N/A	This document is covered by 23 USC §409 and its production pursuant to a public	

PUBLIC RECORDS REQUEST This document is covered by 23 USC §409 and its production pursuant to a public document records request does not waive the provisions of §409

NATIONAL BRIDGE INVENTOR TENNESSEE INVENTORY AND APPRAIS	TN	
BRIDGE ID NUMBER: 490A1340003	COUNTY: LAUDERDALE	
BRIDGE OWNER: LAUDERDALE COUNTY	ROUTE: 0A134	
FIPS CODE: 00000	SPECIAL CASE: 0	
ROAD NAME: STEELMAN RD.	COUNTY SEQUENCE: 1	
CROSSING: DOUBLE BRANCH	LOG MILE: 1.18	
LOCATION: 1.2 MI. W. OF SR3	SUFFICIENCY RATING: 74.2	
IDENTIFICATION		
(16a,b) LATITUDE: N 35.85317 DEGREES	(112) MEETS NBIS BRIDGE LENGTH: YES	
(17a,b) LONGITUDE: W 89.46444 DEGREES	(104) NATIONAL HIGHWAY SYSTEM: NOT A NHS ROUTE	
(98a) BORDER BRIDGE STATE CODE: N/A	(26) FUNCTIONAL CLASS: LOCAL RURAL ROAD	
(98b) PERCENT SHARE: N/A	(101) PARALLEL BRIDGE: NO PARALLEL BRIDGE	
(99) BORDER BRIDGE NUMBER: NOT APPLICABLE	(102) TRAFFIC DIR: 2-WAY TRAFFIC	
	(103) TEMPORARY BRIDGE: NOT APPLICABLE	
BRIDGE TYPE AND MATERIAL	(110) NATIONAL TRUCK ROUTE: NOT ON TRUCK NETWORK	
(43a) MAIN SPAN MATERIAL: CONCRETE CONTINUOUS (44a) APPR SPAN MATERIAL: NOT APPLICABLE	(37) HISTORICAL CLASS: HISTORICAL SIGNIFICANCE HAS NOT BEEN DETERMINED	
(45) NUMBER OF MAIN SPANS: 2	CONDITION RATINGS	
(46) NUMBER OF APPROACH SPANS: 0	(58) DECK: N	
(107) TYPE OF DECK: CONCRETE CAST-IN-PLACE	(59) SUPERSTRUCTURE: N	
(108) TYPE OF WEARING SURFACE AND DECK PROTECTION:	(60) SUBSTRUCTURE: N	
A) TYPE OF SURFACE: ASPHALT	(61) STREAM CHANNEL AND CHANNEL PROTECTION: 5	
B) TYPE MEMBRANE: NONE	(62) CULVERT CONDITION (IF APPLICABLE): 5	
C) TYPE PROTECTION: NONE	DESIGN LOAD AND WEIGHT POSTING	
AGE AND SERVICE	(31) DESIGN LOADING: HS-20-44	
(27) YEAR THE BRIDGE WAS BUILT: 1984	WEIGHT POSTING (2 AXLE VEHICLES): ALL LEGAL LOADS	
(106) YEAR THE BRIDGE WAS BOILT. (106) YEAR THE BRIDGE WAS REHABILITATED: N/A	WEIGHT POSTING (3 OR MORE AXLES): ALL LEGAL LOADS	
(42a) SERVICE ON BRIDGE: HIGHWAY	(70) BRIDGE POSTING CODE: 5	
(42b) UNDER BRIDGE: WATERWAY	(41) WT POSTING STATUS: WEIGHT POSTED	
(28a) NUMBER OF LANES CARRIED BY BRIDGE: 2	APPRAISAL	
(28b) NUMBER OF LANES UNDER THE BRIDGE: 0	(67) STRUCTURAL EVALUATION: 5	
GEOMETRIC DATA	(68) DECK GEOMETRY: 4	
(48) MAXIMUM SPAN LENGTH: 12.1 FT	(69) UNDERCLEARANCE RATING: N	
(49) TOTAL BRIDGE LENGTH: 25.9 FT	(71) WATERWAY ADEQUACY: 6	
(50a) LEFT SIDEWALK WIDTH: 0.0 FT	(72) APPROACH ROADWAY ALIGNMENT: 8	
(50b) RIGHT SIDEWALK WIDTH: 0.0 FT	(36) TRAFFIC SAFETY FEATURES: 0000	
(51) BRIDGE CURB TO CURB WIDTH: 22 FT	(113) SCOUR CONDITION RATING: 4	
(52) BRIDGE OUT TO OUT WIDTH: 25.9 FT	RECOMMENDED IMPROVEMENTS	
(32) APPROACH ROADWAY (W/ SHLDS) WIDTH: 25.9 FT	(75) TYPE OF WORK: BRIDGE REHABILITATION	
(33) BRIDGE MEDIAN: NO MEDIAN	(76) LENGTH OF BRIDGE IMPROVEMENT: 25.9 FT	
(34) BRIDGE SKEW: 0 DEGREES	(94) BRIDGE IMPROVEMENT COST: \$130,000.00	
(35) BRIDGE FLARE: NO FLARE	(95) ROADWAY IMPROVEMENT COST: \$14,000.00	
(520) MIN VERTICAL CLEARANCE OVER RD: NO RESTRICTION	(96) TOTAL PROJECT COST: \$196,000.00	
(47) MIN HORIZONTAL CLEARANCE ON ROADWAY: 22.0 FT	(97) YEAR OF IMPROVEMENT COST ESTIMATE: 2020	
(54a) VERT UNDERCLR: NOT A HIGHWAY OR RAILROAD	INSPECTION DATES	
(54b) MIN VERTICAL UNDERCLEARANCE: NOT APPLICABLE	(90) DATE OF LAST REGULAR INSPECTION: 1/7/2020	
(55a) HORZ UNDERCLR: NOT A HIGHWAY OR RAILROAD	(91) REGULAR INSPECTION FREQUENCY (MONTHS): 24	
(55b) MIN HORZ UNDERCLR ON RIGHT: NOT APPLICABLE	(93b) DATE OF LAST UNDERWATER INSP (MO/YR): N/A	
(56) MIN HORZ UNDERCLR ON LEFT: NOT APPLICABLE	(92b) UNDERWATER INSP FREQUENCY (MONTHS): N	
	(93c) DATE OF SPECIAL INSPECTION (MO/YR): N/A	
(38) NAV CONTROL: NO NAVIGATION CONTROL	(92c) SPECIAL INSP_FREQUENCY (MONTHS):	
(39) NAVIGATION VERTICAL CLEARANCE: N/A	PRODUCED PURSUANT TO	
(116) LIFT BRIDGE VERT CLEARANCE: N/A	PUBLIC RECORDS REQUEST	
(40) NAVIGATION HORZ CLEARANCE: N/A	This document is covered by 23 USC §409	
PUBLICATION DATE	and its production pursuant to a public	
10 M 20	document records request does not	

and its production pursuant to a publ document records request does not waive the provisions of §409

BRIDGE ID NUMBER: 490A1340007 BRIDGE OWNER: LAUDERDALE COUNTY FIPS CODE: 00000 ROAD NAME: STEELMAN RD. CROSSING: BRANCH LOCATION: 1.9 M NW JCT SR3&SR180 IDENTIFICATION (16a,b) LATITUDE: Ν 35.86650 DEGREES (17a,b) LONGITUDE: w 89.45772 DEGREES (98a) BORDER BRIDGE STATE CODE: N/A (98b) PERCENT SHARE: N/A (99) BORDER BRIDGE NUMBER: NOT APPLICABLE BRIDGE TYPE AND MATERIAL (43a) MAIN SPAN MATERIAL: CONCRETE CONTINUOUS (44a) APPR SPAN MATERIAL: NOT APPLICABLE (45) NUMBER OF MAIN SPANS: 2 (46) NUMBER OF APPROACH SPANS: 0 (107) TYPE OF DECK: NOT APPLICABLE (108) TYPE OF WEARING SURFACE AND DECK PROTECTION: NOT APPLICABLE A) TYPE OF SURFACE: **B) TYPE MEMBRANE:** NOT APPLICABLE NOT APPLICABLE C) TYPE PROTECTION: — AGE AND SERVICE -(27) YEAR THE BRIDGE WAS BUILT: 1984 (106) YEAR THE BRIDGE WAS REHABILITATED: N/A (42a) SERVICE ON BRIDGE: HIGHWAY WATERWAY (42b) UNDER BRIDGE: (28a) NUMBER OF LANES CARRIED BY BRIDGE: 2 (28b) NUMBER OF LANES UNDER THE BRIDGE: 0 GEOMETRIC DATA (48) MAXIMUM SPAN LENGTH: 9.8 FT (49) TOTAL BRIDGE LENGTH: 23.0 FT 0.0 FT (50a) LEFT SIDEWALK WIDTH: (50b) RIGHT SIDEWALK WIDTH: 0.0 FT (51) BRIDGE CURB TO CURB WIDTH: 26.2 FT (52) BRIDGE OUT TO OUT WIDTH: 30.8 FT (32) APPROACH ROADWAY (W/ SHLDS) WIDTH: 25.9 FT NO MEDIAN (33) BRIDGE MEDIAN: (34) BRIDGE SKEW: 15 DEGREES (35) BRIDGE FLARE: **NO FLARE** (520) MIN VERTICAL CLEARANCE OVER RD: NO RESTRICTION (47) MIN HORIZONTAL CLEARANCE ON ROADWAY: 26.2 FT (54a) VERT UNDERCLR: NOT A HIGHWAY OR RAILROAD (54b) MIN VERTICAL UNDERCLEARANCE: NOT APPLICABLE (55a) HORZ UNDERCLR: NOT A HIGHWAY OR RAILROAD (55b) MIN HORZ UNDERCLR ON RIGHT: NOT APPLICABLE (56) MIN HORZ UNDERCLR ON LEFT: NOT APPLICABLE NAVIGATION DATA (38) NAV CONTROL: NO NAVIGATION CONTROL (92c) SPECIAL INSP FREQUENCY (MONTHS): (39) NAVIGATION VERTICAL CLEARANCE: N/A (116) LIFT BRIDGE VERT CLEARANCE: N/A (40) NAVIGATION HORZ CLEARANCE: N/A **PUBLICATION DATE**

19-Mar-20



COUNTY SEQUENCE: 1 LOG MILE: 2.18 SUFFICIENCY RATING: 95.9 - CLASSIFICATION -(112) MEETS NBIS BRIDGE LENGTH: YES (104) NATIONAL HIGHWAY SYSTEM: NOT A NHS ROUTE (26) FUNCTIONAL CLASS: LOCAL RURAL ROAD (101) PARALLEL BRIDGE: **NO PARALLEL BRIDGE** (102) TRAFFIC DIR: 2-WAY TRAFFIC (103) TEMPORARY BRIDGE: NOT APPLICABLE (110) NATIONAL TRUCK ROUTE: NOT ON TRUCK NETWORK HISTORICAL SIGNIFICANCE HAS (37) HISTORICAL CLASS: NOT BEEN DETERMINED CONDITION RATINGS • (58) DECK: Ν (59) SUPERSTRUCTURE: Ν (60) SUBSTRUCTURE: Ν (61) STREAM CHANNEL AND CHANNEL PROTECTION: 6 (62) CULVERT CONDITION (IF APPLICABLE): 6 DESIGN LOAD AND WEIGHT POSTING (31) DESIGN LOADING: HS-20-44 ALL LEGAL LOADS WEIGHT POSTING (2 AXLE VEHICLES): WEIGHT POSTING (3 OR MORE AXLES): ALL LEGAL LOADS (70) BRIDGE POSTING CODE: 5 (41) WT POSTING STATUS: OPEN APPRAISAL (67) STRUCTURAL EVALUATION: 6 (68) DECK GEOMETRY: 5 (69) UNDERCLEARANCE RATING: Ν (71) WATERWAY ADEQUACY: 6 (72) APPROACH ROADWAY ALIGNMENT: 8 (36) TRAFFIC SAFETY FEATURES: 0000 (113) SCOUR CONDITION RATING: 8 RECOMMENDED IMPROVEMENTS (75) TYPE OF WORK: NOT APPLICABLE (76) LENGTH OF BRIDGE IMPROVEMENT: N/A (94) BRIDGE IMPROVEMENT COST: ROADWAY IMPROVEMENT COST: (95)(96) TOTAL PROJECT COST: (97) YEAR OF IMPROVEMENT COST ESTIMATE: INSPECTION DATES (90) DATE OF LAST REGULAR INSPECTION: 1/7/2020 (91) REGULAR INSPECTION FREQUENCY (MONTHS): 24 (93b) DATE OF LAST UNDERWATER INSP (MO/YR): N/A (92b) UNDERWATER INSP FREQUENCY (MONTHS): Ν (93c) DATE OF SPECIAL INSPECTION (MO/YR): N/A

> **PRODUCED PURSUANT TO** PUBLIC RECORDS REQUEST This document is covered by 23 USC §409 and its production pursuant to a public document records request does not waive the provisions of §409

Ν

NATIONAL BRIDGE INVENTOR TENNESSEE INVENTORY AND APPRAIS	TN	
BRIDGE ID NUMBER: 490A1340009	COUNTY: LAUDERDALE	
BRIDGE OWNER: LAUDERDALE COUNTY	ROUTE: 0A134	
FIPS CODE: 00000	SPECIAL CASE: 0	
ROAD NAME: STEELMAN RD.	COUNTY SEQUENCE: 1	
CROSSING: BRANCH	LOG MILE: 2.57	
LOCATION: 2 MI. W. OF SR 3	SUFFICIENCY RATING: 85.9	
IDENTIFICATION	CLASSIFICATION	
(16a,b) LATITUDE: N 35.87169 DEGREES	(112) MEETS NBIS BRIDGE LENGTH: YES	
(17a,b) LONGITUDE: W 89.45519 DEGREES	(104) NATIONAL HIGHWAY SYSTEM: NOT A NHS ROUTE	
(98a) BORDER BRIDGE STATE CODE: N/A	(26) FUNCTIONAL CLASS: LOCAL RURAL ROAD	
(98b) PERCENT SHARE: N/A	(101) PARALLEL BRIDGE: NO PARALLEL BRIDGE	
(99) BORDER BRIDGE NUMBER: NOT APPLICABLE	(102) TRAFFIC DIR: 2-WAY TRAFFIC	
BRIDGE TYPE AND MATERIAL	(103) TEMPORARY BRIDGE: NOT APPLICABLE	
(43a) MAIN SPAN MATERIAL: CONCRETE CONTINUOUS	(110) NATIONAL TRUCK ROUTE: NOT ON TRUCK NETWORK	
(44a) APPR SPAN MATERIAL: NOT APPLICABLE	(37) HISTORICAL CLASS: HISTORICAL SIGNIFICANCE HAS NOT BEEN DETERMINED	
(45) NUMBER OF MAIN SPANS: 2	(58) DECK: N	
(46) NUMBER OF APPROACH SPANS: 0	(59) SUPERSTRUCTURE: N	
(107) TYPE OF DECK: NOT APPLICABLE	(60) SUBSTRUCTURE:	
(108) TYPE OF WEARING SURFACE AND DECK PROTECTION:	(61) STREAM CHANNEL AND CHANNEL PROTECTION: 5	
A) TYPE OF SURFACE: NOT APPLICABLE	(62) CULVERT CONDITION (IF APPLICABLE): 5	
B) TYPE MEMBRANE:NOT APPLICABLEC) TYPE PROTECTION:NOT APPLICABLE	— DESIGN LOAD AND WEIGHT POSTING —	
,	(31) DESIGN LOADING: HS-20-44	
AGE AND SERVICE	WEIGHT POSTING (2 AXLE VEHICLES): ALL LEGAL LOADS	
(27) YEAR THE BRIDGE WAS BUILT: 1984	WEIGHT POSTING (3 OR MORE AXLES): ALL LEGAL LOADS	
(106) YEAR THE BRIDGE WAS REHABILITATED: N/A	(70) BRIDGE POSTING CODE: 5	
(42a) SERVICE ON BRIDGE: HIGHWAY	(41) WT POSTING STATUS: OPEN	
(42b) UNDER BRIDGE: WATERWAY	APPRAISAL	
(28a) NUMBER OF LANES CARRIED BY BRIDGE: 2	(67) STRUCTURAL EVALUATION: 5	
GEOMETRIC DATA	(69) UNDERCLEARANCE RATING: N	
(48) MAXIMUM SPAN LENGTH: 12.1 FT	(71) WATERWAY ADEQUACY: 6	
(49) TOTAL BRIDGE LENGTH: 25.9 FT	(72) APPROACH ROADWAY ALIGNMENT: 8	
(50a) LEFT SIDEWALK WIDTH: 0.0 FT	(36) TRAFFIC SAFETY FEATURES: 0000	
(50b) RIGHT SIDEWALK WIDTH: 0.0 FT	(113) SCOUR CONDITION RATING: 4	
(51) BRIDGE CURB TO CURB WIDTH:UNDER FILL(52) BRIDGE OUT TO OUT WIDTH:UNDER FILL	RECOMMENDED IMPROVEMENTS	
(32) APPROACH ROADWAY (W/ SHLDS) WIDTH: 27.9 FT	(75) TYPE OF WORK: NOT APPLICABLE	
(33) BRIDGE MEDIAN: NO MEDIAN	(76) LENGTH OF BRIDGE IMPROVEMENT: N/A	
(34) BRIDGE SKEW: 0 DEGREES	(94) BRIDGE IMPROVEMENT COST:	
(35) BRIDGE FLARE: NO FLARE	(95) ROADWAY IMPROVEMENT COST:	
(520) MIN VERTICAL CLEARANCE OVER RD: NO RESTRICTION	(96) TOTAL PROJECT COST:	
(47) MIN HORIZONTAL CLEARANCE ON ROADWAY: 25.9 FT	(97) YEAR OF IMPROVEMENT COST ESTIMATE:	
(54a) VERT UNDERCLR: NOT A HIGHWAY OR RAILROAD	INSPECTION DATES	
(54b) MIN VERTICAL UNDERCLEARANCE: NOT APPLICABLE	(90) DATE OF LAST REGULAR INSPECTION: 1/8/2020	
(55a) HORZ UNDERCLR: NOT A HIGHWAY OR RAILROAD	(91) REGULAR INSPECTION FREQUENCY (MONTHS): 24	
(55b) MIN HORZ UNDERCLR ON RIGHT: NOT APPLICABLE	(93b) DATE OF LAST UNDERWATER INSP (MO/YR): N/A	
(56) MIN HORZ UNDERCLR ON LEFT: NOT APPLICABLE	(92b) UNDERWATER INSP FREQUENCY (MONTHS):	
NAVIGATION DATA	(93c) DATE OF SPECIAL INSPECTION (MO/YR): N/A	
(38) NAV CONTROL: NO NAVIGATION CONTROL	(92c) SPECIAL INSP FREQUENCY (MONTHS): N	
(39) NAVIGATION VERTICAL CLEARANCE: N/A	PRODUCED PURSUANT TO	
(116) LIFT BRIDGE VERT CLEARANCE: N/A	PUBLIC RECORDS REQUEST	
(40) NAVIGATION HORZ CLEARANCE: N/A	This document is covered by 23 USC §409	
PUBLICATION DATE	and its production pursuant to a public	

This document is covered by 23 USC §40 and its production pursuant to a public document records request does not waive the provisions of §409

NATIONAL BRIDGE INVENTOR TENNESSEE INVENTORY AND APPRAIS	
BRIDGE ID NUMBER: 490A1350001	COUNTY:
BRIDGE OWNER: LAUDERDALE COUNTY	ROUTE
FIPS CODE: 00000 ROAD NAME: PENNINGTON RD.	SPECIAL CASE: COUNTY SEQUENCE:
CROSSING: BRANCH	LOG MILE:
LOCATION: 2 MI. W. OF SR 3	SUFFICIENCY RATING:
IDENTIFICATION	CLASSIFICATION
(16a,b) LATITUDE: N 35.85233 DEGREES	(112) MEETS NBIS BRIDGE LENGTH:
(17a,b) LONGITUDE: W 89.46364 DEGREES	(104) NATIONAL HIGHWAY SYSTEM:
(98a) BORDER BRIDGE STATE CODE: N/A	(26) FUNCTIONAL CLASS:
(98b) PERCENT SHARE: N/A	(101) PARALLEL BRIDGE:
(99) BORDER BRIDGE NUMBER: NOT APPLICABLE	(102) TRAFFIC DIR:
BRIDGE TYPE AND MATERIAL	(103) TEMPORARY BRIDGE:
(43a) MAIN SPAN MATERIAL: STEEL	(110) NATIONAL TRUCK ROUTE: NO (37) HISTORICAL CLASS: HISTORICAL S
(44a) APPR SPAN MATERIAL: NOT APPLICABLE	(37) THEFORICAL CLASS. HISTORICAL
(45) NUMBER OF MAIN SPANS: 1	
(46) NUMBER OF APPROACH SPANS: 0	(58) DECK:
(107) TYPE OF DECK: OTHER	(59) SUPERSTRUCTURE:
(108) TYPE OF WEARING SURFACE AND DECK PROTECTION:	(60) SUBSTRUCTURE:
A) TYPE OF SURFACE: GRAVEL	(61) STREAM CHANNEL AND CHANNEL PR
B) TYPE MEMBRANE: NONE	(62) CULVERT CONDITION (IF APPLICABLE
C) TYPE PROTECTION: NONE	DESIGN LOAD AND WEIGH
AGE AND SERVICE	(31) DESIGN LOADING:
(27) YEAR THE BRIDGE WAS BUILT: 2009	WEIGHT POSTING (2 AXLE VEHICLES):
(106) YEAR THE BRIDGE WAS REHABILITATED: N/A	WEIGHT POSTING (3 OR MORE AXLES):
(42a) SERVICE ON BRIDGE: HIGHWAY	(70) BRIDGE POSTING CODE:
(42b) UNDER BRIDGE: WATERWAY	(41) WT POSTING STATUS: WEIGHT PO
(28a) NUMBER OF LANES CARRIED BY BRIDGE: 2	

	-	
(28b) NUMBER OF LANES UNDER THE BRIDG	E: 0	
GEOMETRIC DATA		
(48) MAXIMUM SPAN LENGTH:	31.0 FT	
(49) TOTAL BRIDGE LENGTH:	31.0 FT	
(50a) LEFT SIDEWALK WIDTH:	0.0 FT	
(50b) RIGHT SIDEWALK WIDTH:	0.0 FT	
(51) BRIDGE CURB TO CURB WIDTH:	24.3 FT	
(52) BRIDGE OUT TO OUT WIDTH:	25.9 FT	
(32) APPROACH ROADWAY (W/ SHLDS) WIDT	H: 24.0 FT	
(33) BRIDGE MEDIAN:	NO MEDIAN	
(34) BRIDGE SKEW:	13 DEGREES	
(35) BRIDGE FLARE:	NO FLARE	
(520) MIN VERTICAL CLEARANCE OVER RD:	NO RESTRICTION	
(47) MIN HORIZONTAL CLEARANCE ON ROAD	WAY: 24.3 FT	
(54a) VERT UNDERCLR: NOT A HIGH	HWAY OR RAILROAD	
(54b) MIN VERTICAL UNDERCLEARANCE:		
(55a) HORZ UNDERCLR: NOT A HIGH		
(55b) MIN HORZ UNDERCLR ON RIGHT:		
(56) MIN HORZ UNDERCLR ON LEFT:	NOT APPLICABLE	
NAVIGATION DATA		
(38) NAV CONTROL: NO NA		
(39) NAVIGATION VERTICAL CLEARANCE:	N/A	
(116) LIFT BRIDGE VERT CLEARANCE:	N/A	
(40) NAVIGATION HORZ CLEARANCE:	N/A	



Y: LAUDERDALE E: 0A135

E: 0

E: 1

E: 0.06

G: 86.8

N -

(26)FUNCTIONAL CLASS:LOCAL RUE(101)PARALLEL BRIDGE:NO PARALLE(102)TRAFFIC DIR:2-WAY	L BRIDGE 7 TRAFFIC PLICABLE IETWORK	
CONDITION RATINGS		
(58) DECK:	7	
(59) SUPERSTRUCTURE:	6	
(60) SUBSTRUCTURE:	6	
(61) STREAM CHANNEL AND CHANNEL PROTECTION:	6	
(62) CULVERT CONDITION (IF APPLICABLE):	Ν	
DESIGN LOAD AND WEIGHT POSTING		
(31) DESIGN LOADING: OTHER OR U	NKNOWN	
WEIGHT POSTING (2 AXLE VEHICLES): ALL LEGA	AL LOADS	
WEIGHT POSTING (3 OR MORE AXLES): ALL LEGA	AL LOADS	
(70) BRIDGE POSTING CODE:	5	
(41) WT POSTING STATUS: WEIGHT POSTED		
APPRAISAL		
(67) STRUCTURAL EVALUATION:	6	
(68) DECK GEOMETRY:	6	
(69) UNDERCLEARANCE RATING:	Ν	
(71) WATERWAY ADEQUACY:	6	
(72) APPROACH ROADWAY ALIGNMENT:	8	
(36) TRAFFIC SAFETY FEATURES:	0000	
(113) SCOUR CONDITION RATING:	5	
RECOMMENDED IMPROVEMENTS		
(75) TYPE OF WORK: NOT APPLICABLE		
(76) LENGTH OF BRIDGE IMPROVEMENT:	N/A	
(94) BRIDGE IMPROVEMENT COST:		
(95) ROADWAY IMPROVEMENT COST:		
(96) TOTAL PROJECT COST:		
(97) YEAR OF IMPROVEMENT COST ESTIMATE:		
INSPECTION DATES		
(90) DATE OF LAST REGULAR INSPECTION:	1/7/2020	
(91) REGULAR INSPECTION FREQUENCY (MONTHS):	24	
(93b) DATE OF LAST UNDERWATER INSP (MO/YR):	N/A	
(92b) UNDERWATER INSP FREQUENCY (MONTHS):	Ν	
(93c) DATE OF SPECIAL INSPECTION (MO/YR):	N/A	
(92c) SPECIAL INSP FREQUENCY (MONTHS):	Ν	

PRODUCED PURSUANT TO PUBLIC RECORDS REQUEST This document is covered by 23 USC §409 and its production pursuant to a public document records request does not waive the provisions of §409

PUBLICATION DATE 19-Mar-20

BRIDGE ID NUMBER: 490A1350003 BRIDGE OWNER: LAUDERDALE COUNTY FIPS CODE: 00000 ROAD NAME: PENNINGTON RD. CROSSING: BRANCH LOCATION: 1 MI. W. OF SR 3 IDENTIFICATION (16a,b) LATITUDE: Ν 35.85300 DEGREES (17a,b) LONGITUDE: w 89.45728 DEGREES (98a) BORDER BRIDGE STATE CODE: N/A (98b) PERCENT SHARE: N/A (99) BORDER BRIDGE NUMBER: NOT APPLICABLE BRIDGE TYPE AND MATERIAL (43a) MAIN SPAN MATERIAL: STEEL (44a) APPR SPAN MATERIAL: NOT APPLICABLE (45) NUMBER OF MAIN SPANS: 1 (46) NUMBER OF APPROACH SPANS: 0 WOOD OR TIMBER (107) TYPE OF DECK: (108) TYPE OF WEARING SURFACE AND DECK PROTECTION: A) TYPE OF SURFACE: GRAVEL **B) TYPE MEMBRANE:** NONE NONE C) TYPE PROTECTION: — AGE AND SERVICE (27) YEAR THE BRIDGE WAS BUILT: 2006 (106) YEAR THE BRIDGE WAS REHABILITATED: N/A (42a) SERVICE ON BRIDGE: HIGHWAY WATERWAY (42b) UNDER BRIDGE: (28a) NUMBER OF LANES CARRIED BY BRIDGE: 2 (28b) NUMBER OF LANES UNDER THE BRIDGE: 0 GEOMETRIC DATA -(48) MAXIMUM SPAN LENGTH: 31.0 FT (49) TOTAL BRIDGE LENGTH: 31.0 FT (50a) LEFT SIDEWALK WIDTH: 0.0 FT (50b) RIGHT SIDEWALK WIDTH: 00 FT (51) BRIDGE CURB TO CURB WIDTH: 23.6 FT (52) BRIDGE OUT TO OUT WIDTH: 25.3 FT (32) APPROACH ROADWAY (W/ SHLDS) WIDTH: 24.0 FT (33) BRIDGE MEDIAN: NO MEDIAN (34) BRIDGE SKEW: **15 DEGREES** (35) BRIDGE FLARE: NO FLARE (520) MIN VERTICAL CLEARANCE OVER RD: NO RESTRICTION (47) MIN HORIZONTAL CLEARANCE ON ROADWAY: 23.6 FT (54a) VERT UNDERCLR: NOT A HIGHWAY OR RAILROAD (54b) MIN VERTICAL UNDERCLEARANCE: NOT APPLICABLE (55a) HORZ UNDERCLR: NOT A HIGHWAY OR RAILROAD (55b) MIN HORZ UNDERCLR ON RIGHT: NOT APPLICABLE (56) MIN HORZ UNDERCLR ON LEFT: NOT APPLICABLE NAVIGATION DATA (38) NAV CONTROL: **NO NAVIGATION CONTROL** (39) NAVIGATION VERTICAL CLEARANCE: N/A (116) LIFT BRIDGE VERT CLEARANCE: N/A (40) NAVIGATION HORZ CLEARANCE: N/A **PUBLICATION DATE**

19-Mar-20



COUNTY: LAUDERDALE

ROUTE: 0A135

SPECIAL CASE: 0

COUNTY SEQUENCE: 1

LOG MILE: 0.45 SUFFICIENCY RATING: 67.2

CLASSIFICATION .

(26)FUNCTIONAL CLASS:LOCAL R(101)PARALLEL BRIDGE:NO PARALL(102)TRAFFIC DIR:2-W	-
	_
	7
	7
(60) SUBSTRUCTURE:	6
(61) STREAM CHANNEL AND CHANNEL PROTECTION:	6 N
(62) CULVERT CONDITION (IF APPLICABLE):	N
DESIGN LOAD AND WEIGHT POSTING	-
	UNKNOWN
WEIGHT POSTING (2 AXLE VEHICLES):	8 TONS
WEIGHT POSTING (3 OR MORE AXLES):	15 TONS
(70) BRIDGE POSTING CODE:	3
(41) WT POSTING STATUS: WEIGHT POSTED	
(67) STRUCTURAL EVALUATION:	4
	5
(69) UNDERCLEARANCE RATING:	N
	6
(72) APPROACH ROADWAY ALIGNMENT:	8
(36) TRAFFIC SAFETY FEATURES: (113) SCOUR CONDITION RATING:	0000 5
RECOMMENDED IMPROVEMENTS	5
(75) TYPE OF WORK: BRIDGE REHABILITATION	
(75) TYPE OF WORK: BRIDGE REHABILITATION(76) LENGTH OF BRIDGE IMPROVEMENT:	31.2 FT
(75) TYPE OF WORK: BRIDGE REHABILITATION(76) LENGTH OF BRIDGE IMPROVEMENT:(94) BRIDGE IMPROVEMENT COST:	\$141,000.00
 (75) TYPE OF WORK: BRIDGE REHABILITATION (76) LENGTH OF BRIDGE IMPROVEMENT: (94) BRIDGE IMPROVEMENT COST: (95) ROADWAY IMPROVEMENT COST: 	\$141,000.00 \$15,000.00
 (75) TYPE OF WORK: BRIDGE REHABILITATION (76) LENGTH OF BRIDGE IMPROVEMENT: (94) BRIDGE IMPROVEMENT COST: (95) ROADWAY IMPROVEMENT COST: (96) TOTAL PROJECT COST: 	\$141,000.00 \$15,000.00 \$212,000.00
 (75) TYPE OF WORK: BRIDGE REHABILITATION (76) LENGTH OF BRIDGE IMPROVEMENT: (94) BRIDGE IMPROVEMENT COST: (95) ROADWAY IMPROVEMENT COST: (96) TOTAL PROJECT COST: (97) YEAR OF IMPROVEMENT COST ESTIMATE: 	\$141,000.00 \$15,000.00
 (75) TYPE OF WORK: BRIDGE REHABILITATION (76) LENGTH OF BRIDGE IMPROVEMENT: (94) BRIDGE IMPROVEMENT COST: (95) ROADWAY IMPROVEMENT COST: (96) TOTAL PROJECT COST: (97) YEAR OF IMPROVEMENT COST ESTIMATE: INSPECTION DATES	\$141,000.00 \$15,000.00 \$212,000.00 2020
 (75) TYPE OF WORK: BRIDGE REHABILITATION (76) LENGTH OF BRIDGE IMPROVEMENT: (94) BRIDGE IMPROVEMENT COST: (95) ROADWAY IMPROVEMENT COST: (96) TOTAL PROJECT COST: (97) YEAR OF IMPROVEMENT COST ESTIMATE: INSPECTION DATES (90) DATE OF LAST REGULAR INSPECTION: 	\$141,000.00 \$15,000.00 \$212,000.00 2020 1/7/2020
 (75) TYPE OF WORK: BRIDGE REHABILITATION (76) LENGTH OF BRIDGE IMPROVEMENT: (94) BRIDGE IMPROVEMENT COST: (95) ROADWAY IMPROVEMENT COST: (96) TOTAL PROJECT COST: (97) YEAR OF IMPROVEMENT COST ESTIMATE: INSPECTION DATES (90) DATE OF LAST REGULAR INSPECTION: (91) REGULAR INSPECTION FREQUENCY (MONTHS): 	\$141,000.00 \$15,000.00 \$212,000.00 2020 1/7/2020 24
 (75) TYPE OF WORK: BRIDGE REHABILITATION (76) LENGTH OF BRIDGE IMPROVEMENT: (94) BRIDGE IMPROVEMENT COST: (95) ROADWAY IMPROVEMENT COST: (96) TOTAL PROJECT COST: (97) YEAR OF IMPROVEMENT COST ESTIMATE: INSPECTION DATES (90) DATE OF LAST REGULAR INSPECTION: (91) REGULAR INSPECTION FREQUENCY (MONTHS): (93b) DATE OF LAST UNDERWATER INSP (MO/YR): 	\$141,000.00 \$15,000.00 \$212,000.00 2020 1/7/2020 24 N/A
 (75) TYPE OF WORK: BRIDGE REHABILITATION (76) LENGTH OF BRIDGE IMPROVEMENT: (94) BRIDGE IMPROVEMENT COST: (95) ROADWAY IMPROVEMENT COST: (96) TOTAL PROJECT COST: (97) YEAR OF IMPROVEMENT COST ESTIMATE: INSPECTION DATES (90) DATE OF LAST REGULAR INSPECTION: (91) REGULAR INSPECTION FREQUENCY (MONTHS): (93b) DATE OF LAST UNDERWATER INSP (MO/YR): (92b) UNDERWATER INSP FREQUENCY (MONTHS): 	\$141,000.00 \$15,000.00 \$212,000.00 2020 1/7/2020 24 N/A N
 (75) TYPE OF WORK: BRIDGE REHABILITATION (76) LENGTH OF BRIDGE IMPROVEMENT: (94) BRIDGE IMPROVEMENT COST: (95) ROADWAY IMPROVEMENT COST: (96) TOTAL PROJECT COST: (97) YEAR OF IMPROVEMENT COST ESTIMATE: INSPECTION DATES (90) DATE OF LAST REGULAR INSPECTION: (91) REGULAR INSPECTION FREQUENCY (MONTHS): (93b) DATE OF LAST UNDERWATER INSP (MO/YR): 	\$141,000.00 \$15,000.00 \$212,000.00 2020 1/7/2020 24 N/A

PRODUCED PURSUANT TO PUBLIC RECORDS REQUEST This document is covered by 23 USC §409 and its production pursuant to a public document records request does not waive the provisions of §409

NATIONAL BRIDGE INVENTOR TENNESSEE INVENTORY AND APPRAIS	TN
BRIDGE ID NUMBER: 490A1350005	COUNTY: LAUDERDALE
BRIDGE OWNER: LAUDERDALE COUNTY	ROUTE: 0A135
FIPS CODE: 00000	SPECIAL CASE: 0
ROAD NAME: PENNINGTON RD.	COUNTY SEQUENCE: 1
CROSSING: BRANCH	LOG MILE: 1.57
LOCATION: .1 MI EAST OF SR 3	SUFFICIENCY RATING: 97.0
(16a,b) LATITUDE: N 35.85094 DEGREES	(112) MEETS NBIS BRIDGE LENGTH: YES
(17a,b) LONGITUDE: W 89.43842 DEGREES	(104) NATIONAL HIGHWAY SYSTEM: NOT A NHS ROUTE
(98a) BORDER BRIDGE STATE CODE: N/A	(26) FUNCTIONAL CLASS: LOCAL RURAL ROAD
(98b) PERCENT SHARE: N/A	(101) PARALLEL BRIDGE: NO PARALLEL BRIDGE
(99) BORDER BRIDGE NUMBER: NOT APPLICABLE	(102) TRAFFIC DIR: 2-WAY TRAFFIC
BRIDGE TYPE AND MATERIAL	(103) TEMPORARY BRIDGE: NOT APPLICABLE
(43a) MAIN SPAN MATERIAL: CONCRETE CONTINUOUS	(110) NATIONAL TRUCK ROUTE: NOT ON TRUCK NETWORK
(44a) APPR SPAN MATERIAL: NOT APPLICABLE	(37) HISTORICAL CLASS: HISTORICAL SIGNIFICANCE HAS NOT BEEN DETERMINED
	CONDITION RATINGS
(45) NUMBER OF MAIN SPANS: 2	(58) DECK: N
(46) NUMBER OF APPROACH SPANS: 0	(59) SUPERSTRUCTURE: N
(107) TYPE OF DECK: NOT APPLICABLE	(60) SUBSTRUCTURE: N
(108) TYPE OF WEARING SURFACE AND DECK PROTECTION:	(61) STREAM CHANNEL AND CHANNEL PROTECTION: 6
A) TYPE OF SURFACE: NOT APPLICABLE	(62) CULVERT CONDITION (IF APPLICABLE): 7
B) TYPE MEMBRANE: NOT APPLICABLE	DESIGN LOAD AND WEIGHT POSTING
C) TYPE PROTECTION: NOT APPLICABLE	
AGE AND SERVICE	(31) DESIGN LOADING: HS-20-44
(27) YEAR THE BRIDGE WAS BUILT: 1985	WEIGHT POSTING (2 AXLE VEHICLES): ALL LEGAL LOADS
(106) YEAR THE BRIDGE WAS REHABILITATED: N/A	WEIGHT POSTING (3 OR MORE AXLES): ALL LEGAL LOADS (70) BRIDGE POSTING CODE: 5
(42a) SERVICE ON BRIDGE: HIGHWAY	(41) WT POSTING STATUS: OPEN
(42b) UNDER BRIDGE: WATERWAY	
(28a) NUMBER OF LANES CARRIED BY BRIDGE: 2	APPRAISAL
(28b) NUMBER OF LANES UNDER THE BRIDGE: 0	(67) STRUCTURAL EVALUATION: 7
GEOMETRIC DATA	(68) DECK GEOMETRY: N
(48) MAXIMUM SPAN LENGTH: 17.1 FT	(69) UNDERCLEARANCE RATING: N
(49) TOTAL BRIDGE LENGTH: 38.1 FT	(71) WATERWAY ADEQUACY: 7
(50a) LEFT SIDEWALK WIDTH: 0.0 FT	(72) APPROACH ROADWAY ALIGNMENT: 8
(50b) RIGHT SIDEWALK WIDTH: 0.0 FT	(36) TRAFFIC SAFETY FEATURES: 0000
(51) BRIDGE CURB TO CURB WIDTH: UNDER FILL	(113) SCOUR CONDITION RATING: 8
(52) BRIDGE OUT TO OUT WIDTH: UNDER FILL	RECOMMENDED IMPROVEMENTS
(32) APPROACH ROADWAY (W/ SHLDS) WIDTH: 29.9 FT	(75) TYPE OF WORK: NOT APPLICABLE
(33) BRIDGE MEDIAN: NO MEDIAN	(76) LENGTH OF BRIDGE IMPROVEMENT: N/A
(34) BRIDGE SKEW: 30 DEGREES	(94) BRIDGE IMPROVEMENT COST:
(35) BRIDGE FLARE: NO FLARE	(95) ROADWAY IMPROVEMENT COST:
(520) MIN VERTICAL CLEARANCE OVER RD: NO RESTRICTION	(96) TOTAL PROJECT COST:
(47) MIN HORIZONTAL CLEARANCE ON ROADWAY: 24.9 FT	(97) YEAR OF IMPROVEMENT COST ESTIMATE:
(54a) VERT UNDERCLR: NOT A HIGHWAY OR RAILROAD	INSPECTION DATES
(54b) MIN VERTICAL UNDERCLEARANCE: NOT APPLICABLE	(90) DATE OF LAST REGULAR INSPECTION: 1/13/2020
(55a) HORZ UNDERCLR: NOT A HIGHWAY OR RAILROAD	(91) REGULAR INSPECTION FREQUENCY (MONTHS): 24
(55b) MIN HORZ UNDERCLR ON RIGHT: NOT APPLICABLE	(93b) DATE OF LAST UNDERWATER INSP (MO/YR): N/A
(56) MIN HORZ UNDERCLR ON LEFT: NOT APPLICABLE	(92b) UNDERWATER INSP FREQUENCY (MONTHS):
NAVIGATION DATA	(93c) DATE OF SPECIAL INSPECTION (MO/YR): N/A
(38) NAV CONTROL: NO NAVIGATION CONTROL	(92c) SPECIAL INSP FREQUENCY (MONTHS):
(39) NAVIGATION VERTICAL CLEARANCE: N/A	PRODUCED PURSUANT TO
(116) LIFT BRIDGE VERT CLEARANCE: N/A	PUBLIC RECORDS REQUEST
(40) NAVIGATION HORZ CLEARANCE: N/A	This document is covered by 23 USC §409
	and its production pursuant to a public

and its production pursuant to a public document records request does not waive the provisions of §409

NATIONAL BRIDGE INVENTORY TENNESSEE INVENTORY AND APPRAISAL REPORT	Т
BRIDGE ID NUMBER: 490A1350007	
BRIDGE OWNER: LAUDERDALE COUNTY	
FIPS CODE: 00000	SPECI

ROAD NAME: PENNINGTON RD.

CROSSING: BRANCH

LOCATION: 1.6 MI. W. OF SR 3

IDENTIFICATION

(98b) PERCENT SHARE: N (99) BORDER BRIDGE NUMBER: NOT APPLICABI BRIDGE TYPE AND MATERIAL	ES /A /A		
(43a) MAIN SPAN MATERIAL: STEEL CONTINUOUS (44a) APPR SPAN MATERIAL: NOT APPLICABLE			
(45) NUMBER OF MAIN SPANS: (46) NUMBER OF APPROACH SPANS: (107) TYPE OF DECK: WOOD OR TIMBE (108) TYPE OF WEARING SURFACE AND DECK PROTECTION: A) TYPE OF SURFACE: WOOD OR TIMBE B) TYPE MEMBRANE: NOM C) TYPE PROTECTION: NOM	ER		
(27) YEAR THE BRIDGE WAS BUILT: 20	96		
	/A		
(42a) SERVICE ON BRIDGE: HIGHWA	Υ		
(42b) UNDER BRIDGE: WATERWA	٩Y		
(28a) NUMBER OF LANES CARRIED BY BRIDGE:	2		
(28b) NUMBER OF LANES UNDER THE BRIDGE:	0		
	GEOMETRIC DATA		
(48) MAXIMUM SPAN LENGTH: 16.4 I			
(49) TOTAL BRIDGE LENGTH: 30.5 I	т		
(49) TOTAL BRIDGE LENGTH: 30.5 30.5 0.0<	-т -т		
(49) TOTAL BRIDGE LENGTH: 30.5 I (50a) LEFT SIDEWALK WIDTH: 0.0 I (50b) RIGHT SIDEWALK WIDTH: 0.0 I	=т =т =т		
(49) TOTAL BRIDGE LENGTH: 30.5 I (50a) LEFT SIDEWALK WIDTH: 0.0 I (50b) RIGHT SIDEWALK WIDTH: 0.0 I (51) BRIDGE CURB TO CURB WIDTH: 22.3 I	=T =T =T =T		
(49) TOTAL BRIDGE LENGTH: 30.5 I (50a) LEFT SIDEWALK WIDTH: 0.0 I (50b) RIGHT SIDEWALK WIDTH: 0.0 I (51) BRIDGE CURB TO CURB WIDTH: 22.3 I (52) BRIDGE OUT TO OUT WIDTH: 24 I	=T =T =T =T =T		
(49) TOTAL BRIDGE LENGTH: 30.5 (50a) LEFT SIDEWALK WIDTH: 0.0 (50b) RIGHT SIDEWALK WIDTH: 0.0 (51) BRIDGE CURB TO CURB WIDTH: 22.3 (52) BRIDGE OUT TO OUT WIDTH: 24	=T =T =T =T =T		
(49) TOTAL BRIDGE LENGTH: 30.5 (50a) LEFT SIDEWALK WIDTH: 0.0 (50b) RIGHT SIDEWALK WIDTH: 0.0 (51) BRIDGE CURB TO CURB WIDTH: 22.3 (52) BRIDGE OUT TO OUT WIDTH: 24 (32) APPROACH ROADWAY (W/ SHLDS) WIDTH: 23.0	=T =T =T =T =T		
(49) TOTAL BRIDGE LENGTH: 30.5 H (50a) LEFT SIDEWALK WIDTH: 0.0 H (50b) RIGHT SIDEWALK WIDTH: 0.0 H (51) BRIDGE CURB TO CURB WIDTH: 22.3 H (52) BRIDGE OUT TO OUT WIDTH: 24 H (32) APPROACH ROADWAY (W/ SHLDS) WIDTH: 23.0 H (33) BRIDGE MEDIAN: NO MEDIAH (34) BRIDGE SKEW: 0 DEGREE (35) BRIDGE FLARE: NO FLAF	=T =T =T =T =T N		
(49) TOTAL BRIDGE LENGTH: 30.5 (50a) LEFT SIDEWALK WIDTH: 0.0 (50b) RIGHT SIDEWALK WIDTH: 0.0 (51) BRIDGE CURB TO CURB WIDTH: 22.3 (52) BRIDGE OUT TO OUT WIDTH: 24 (32) APPROACH ROADWAY (W/ SHLDS) WIDTH: 23.0 (33) BRIDGE MEDIAN: NO MEDIA (34) BRIDGE SKEW: 0 DEGREE (35) BRIDGE FLARE: NO FLAF (520) MIN VERTICAL CLEARANCE OVER RD: NO RESTRICTION	=T =T =T =T =T =N =S =S		
(49) TOTAL BRIDGE LENGTH: 30.5 (50a) LEFT SIDEWALK WIDTH: 0.0 (50b) RIGHT SIDEWALK WIDTH: 0.0 (51) BRIDGE CURB TO CURB WIDTH: 22.3 (52) BRIDGE OUT TO OUT WIDTH: 24 (32) APPROACH ROADWAY (W/ SHLDS) WIDTH: 23.0 (33) BRIDGE MEDIAN: NO MEDIA (34) BRIDGE SKEW: 0 DEGREE (35) BRIDGE FLARE: NO FLAF (520) MIN VERTICAL CLEARANCE OVER RD: NO RESTRICTION (47) MIN HORIZONTAL CLEARANCE ON ROADWAY: 22.3	T T T T T T T T S S E D N T		
(49) TOTAL BRIDGE LENGTH:30.5(50a) LEFT SIDEWALK WIDTH:0.0(50b) RIGHT SIDEWALK WIDTH:0.0(51) BRIDGE CURB TO CURB WIDTH:22.3(52) BRIDGE OUT TO OUT WIDTH:24(32) APPROACH ROADWAY (W/ SHLDS) WIDTH:23.0(33) BRIDGE MEDIAN:NO MEDIA(34) BRIDGE SKEW:0(35) BRIDGE FLARE:NO FLAF(520) MIN VERTICAL CLEARANCE OVER RD:NO RESTRICTIO(47) MIN HORIZONTAL CLEARANCE ON ROADWAY:22.3(54a) VERT UNDERCLR:NOT A HIGHWAY OR RAILROAD	TTTTTTTTTTT		
(49) TOTAL BRIDGE LENGTH:30.5(50a) LEFT SIDEWALK WIDTH:0.0(50b) RIGHT SIDEWALK WIDTH:0.0(51) BRIDGE CURB TO CURB WIDTH:22.3(52) BRIDGE OUT TO OUT WIDTH:24(32) APPROACH ROADWAY (W/ SHLDS) WIDTH:23.0(33) BRIDGE MEDIAN:NO MEDIA(34) BRIDGE SKEW:0 DEGREE(35) BRIDGE FLARE:NO FLAF(520) MIN VERTICAL CLEARANCE OVER RD:NO RESTRICTIO(47) MIN HORIZONTAL CLEARANCE ON ROADWAY:22.3(54a) VERT UNDERCLR:NOT A HIGHWAY OR RAILROA(54b) MIN VERTICAL UNDERCLEARANCE:NOT APPLICABINE	TTTTTTTTTTTTTTTTTTTTTTTTTTTTTTTTTTTTTT		
(49) TOTAL BRIDGE LENGTH:30.5(50a) LEFT SIDEWALK WIDTH:0.0(50b) RIGHT SIDEWALK WIDTH:0.0(51) BRIDGE CURB TO CURB WIDTH:22.3(52) BRIDGE OUT TO OUT WIDTH:24(32) APPROACH ROADWAY (W/ SHLDS) WIDTH:23.0(33) BRIDGE MEDIAN:NO MEDIA(34) BRIDGE SKEW:0 DEGREE(35) BRIDGE FLARE:NO FLAR(520) MIN VERTICAL CLEARANCE OVER RD:NO RESTRICTIO(47) MIN HORIZONTAL CLEARANCE ON ROADWAY:22.3(54a) VERT UNDERCLR:NOT A HIGHWAY OR RAILROA(55a) HORZ UNDERCLR:NOT A HIGHWAY OR RAILROA			
(49) TOTAL BRIDGE LENGTH:30.5(50a) LEFT SIDEWALK WIDTH:0.0(50b) RIGHT SIDEWALK WIDTH:0.0(51) BRIDGE CURB TO CURB WIDTH:22.3(52) BRIDGE OUT TO OUT WIDTH:24(32) APPROACH ROADWAY (W/ SHLDS) WIDTH:23.0(33) BRIDGE MEDIAN:NO MEDIA(34) BRIDGE SKEW:0 DEGREE(35) BRIDGE FLARE:NO FLAR(520) MIN VERTICAL CLEARANCE OVER RD:NO RESTRICTIO(47) MIN HORIZONTAL CLEARANCE ON ROADWAY:22.3(54a) VERT UNDERCLR:NOT A HIGHWAY OR RAILROA(55b) MIN HORZ UNDERCLR ON RIGHT:NOT APPLICABI	T T T T T T N S E N T D E D E		
(49) TOTAL BRIDGE LENGTH:30.5(50a) LEFT SIDEWALK WIDTH:0.0(50b) RIGHT SIDEWALK WIDTH:0.0(51) BRIDGE CURB TO CURB WIDTH:22.3(52) BRIDGE OUT TO OUT WIDTH:24(32) APPROACH ROADWAY (W/ SHLDS) WIDTH:23.0(33) BRIDGE MEDIAN:NO MEDIA(34) BRIDGE SKEW:0 DEGREE(35) BRIDGE FLARE:NO FLAF(520) MIN VERTICAL CLEARANCE OVER RD:NO RESTRICTION(47) MIN HORIZONTAL CLEARANCE ON ROADWAY:22.3(54a) VERT UNDERCLR:NOT A HIGHWAY OR RAILROAD(55b) MIN HORZ UNDERCLR ON RIGHT:NOT APPLICABIE(56) MIN HORZ UNDERCLR ON LEFT:NOT APPLICABIE	T T T T T T N S E N T D E D E		
(49) TOTAL BRIDGE LENGTH:30.5(50a) LEFT SIDEWALK WIDTH:0.0(50b) RIGHT SIDEWALK WIDTH:0.0(51) BRIDGE CURB TO CURB WIDTH:22.3(52) BRIDGE OUT TO OUT WIDTH:24(32) APPROACH ROADWAY (W/ SHLDS) WIDTH:23.0(33) BRIDGE MEDIAN:NO MEDIA(34) BRIDGE SKEW:0 DEGREE(35) BRIDGE FLARE:NO FLAR(520) MIN VERTICAL CLEARANCE OVER RD:NO RESTRICTIO(47) MIN HORIZONTAL CLEARANCE ON ROADWAY:22.3(54a) VERT UNDERCLR:NOT A HIGHWAY OR RAILROA(55b) MIN HORZ UNDERCLR ON RIGHT:NOT APPLICABI			
(49) TOTAL BRIDGE LENGTH:30.5(50a) LEFT SIDEWALK WIDTH:0.0(50b) RIGHT SIDEWALK WIDTH:0.0(51) BRIDGE CURB TO CURB WIDTH:22.3(52) BRIDGE OUT TO OUT WIDTH:24(32) APPROACH ROADWAY (W/ SHLDS) WIDTH:23.0(33) BRIDGE MEDIAN:NO MEDIA(34) BRIDGE SKEW:0 DEGREE(35) BRIDGE FLARE:NO FLAF(520) MIN VERTICAL CLEARANCE OVER RD:NO RESTRICTIC(47) MIN HORIZONTAL CLEARANCE ON ROADWAY:22.3(54a) VERT UNDERCLR:NOT A HIGHWAY OR RAILROA(55b) MIN HORZ UNDERCLR ON RIGHT:NOT APPLICABE(55c) MIN HORZ UNDERCLR ON LEFT:NOT APPLICABE(56) MIN HORZ UNDERCLR ON LEFT:NOT APPLICABE(38) NAV CONTROL:NO NAVIGATION CONTROL			
(49) TOTAL BRIDGE LENGTH:30.5(50a) LEFT SIDEWALK WIDTH:0.0(50b) RIGHT SIDEWALK WIDTH:0.0(51) BRIDGE CURB TO CURB WIDTH:22.3(52) BRIDGE OUT TO OUT WIDTH:24(32) APPROACH ROADWAY (W/ SHLDS) WIDTH:23.0(33) BRIDGE MEDIAN:NO MEDIA(34) BRIDGE SKEW:0 DEGREE(35) BRIDGE FLARE:NO FLAF(520) MIN VERTICAL CLEARANCE OVER RD:NO RESTRICTIO(47) MIN HORIZONTAL CLEARANCE ON ROADWAY:22.3(54a) VERT UNDERCLR:NOT A HIGHWAY OR RAILROA(54b) MIN VERTICAL UNDERCLEARANCE:NOT APPLICABE(55b) MIN HORZ UNDERCLR ON RIGHT:NOT APPLICABE(56) MIN HORZ UNDERCLR ON LEFT:NOT APPLICABE(38) NAV CONTROL:NO NAVIGATION CONTROL(39) NAVIGATION VERTICAL CLEARANCE:NO			
(49) TOTAL BRIDGE LENGTH:30.5 f(50a) LEFT SIDEWALK WIDTH:0.0 f(50b) RIGHT SIDEWALK WIDTH:0.0 f(51) BRIDGE CURB TO CURB WIDTH:22.3 f(52) BRIDGE OUT TO OUT WIDTH:24 f(32) APPROACH ROADWAY (W/ SHLDS) WIDTH:23.0 f(33) BRIDGE MEDIAN:NO MEDIA(34) BRIDGE SKEW:0 DEGREE(35) BRIDGE FLARE:NO FLAR(520) MIN VERTICAL CLEARANCE OVER RD:NO RESTRICTIO(47) MIN HORIZONTAL CLEARANCE ON ROADWAY:22.3 f(54a) VERT UNDERCLR:NOT A HIGHWAY OR RAILROA(54b) MIN VERTICAL UNDERCLEARANCE:NOT APPLICABE(55a) HORZ UNDERCLR:NOT A HIGHWAY OR RAILROA(56) MIN HORZ UNDERCLR ON RIGHT:NOT APPLICABE(38) NAV CONTROL:NO NAVIGATION CONTRO(39) NAVIGATION VERTICAL CLEARANCE:N(39) NAVIGATION VERTICAL CLEARANCE:N(116) LIFT BRIDGE VERT CLEARANCE:N			

19-Mar-20

TDOT DEPARTMENT OF TRANSPORTATION COUNTY: LAUDERDALE

ROUTE: 0A135

SPECIAL CASE: 0

COUNTY SEQUENCE: 1

LOG MILE: 1.65

SUFFICIENCY RATING: 79.6

- CLASSIFICATION -

(26)FUNCTIONAL CLASS:LOCAL RU(101)PARALLEL BRIDGE:NO PARALLI(102)TRAFFIC DIR:2-WA(103)TEMPORARY BRIDGE:NOT AF(110)NATIONAL TRUCK ROUTE:NOT ON TRUCK(37)HISTORICAL CLASS:HISTORICAL SIGNIFICANCI NOT BEEN DETERMINED	Y TRAFFIC PPLICABLE NETWORK
	-
	7
(59) SUPERSTRUCTURE: (60) SUBSTRUCTURE:	6 7
(61) STREAM CHANNEL AND CHANNEL PROTECTION:	6
(62) CULVERT CONDITION (IF APPLICABLE):	Ň
DESIGN LOAD AND WEIGHT POSTING	
(31) DESIGN LOADING: OTHER OR	
	AL LOADS
	AL LOADS
(70) BRIDGE POSTING CODE:	5
(41) WT POSTING STATUS: OPEN	
APPRAISAL	
(67) STRUCTURAL EVALUATION:	6
(68) DECK GEOMETRY:	4
(69) UNDERCLEARANCE RATING:	Ν
(71) WATERWAY ADEQUACY:	6
(72) APPROACH ROADWAY ALIGNMENT:	6
(36) TRAFFIC SAFETY FEATURES:	0000
(113) SCOUR CONDITION RATING:	5
RECOMMENDED IMPROVEMENTS	
(75) TYPE OF WORK: BRIDGE REHABILITATION	
(76) LENGTH OF BRIDGE IMPROVEMENT:	30.5 FT
	\$151,000.00
(95) ROADWAY IMPROVEMENT COST:	\$16,000.00
	\$227,000.00
	2020
(90) DATE OF LAST REGULAR INSPECTION:	1/13/2020
(91) REGULAR INSPECTION FREQUENCY (MONTHS): (93b) DATE OF LAST UNDERWATER INSP (MO/YR):	24 N/A
(93b) DATE OF LAST UNDERWATER INSP (MO/TR). (92b) UNDERWATER INSP FREQUENCY (MONTHS):	N/A N
(93c) DATE OF SPECIAL INSPECTION (MO/YR):	N/A
(92c) SPECIAL INSP FREQUENCY (MONTHS):	N

PRODUCED PURSUANT TO PUBLIC RECORDS REQUEST This document is covered by 23 USC §409 and its production pursuant to a public document records request does not waive the provisions of §409

NATIONAL BRIDGE INVENTOR TENNESSEE INVENTORY AND APPRAIS	TN	
BRIDGE ID NUMBER: 490A1360001 BRIDGE OWNER: LAUDERDALE COUNTY FIPS CODE: 00000 ROAD NAME: SMITH RD. CROSSING: BRANCH LOCATION: 2 MI. W. OF SR 3	COUNTY: LAUDERDALE ROUTE: 0A136 SPECIAL CASE: 0 COUNTY SEQUENCE: 1 LOG MILE: 0.21 SUFFICIENCY RATING: 42.0	
(16a,b) LATITUDE: N 35.87058 DEGREES	(112) MEETS NBIS BRIDGE LENGTH: YES	
(17a,b) LONGITUDE: W 89.44514 DEGREES	(104) NATIONAL HIGHWAY SYSTEM: NOT A NHS ROUTE	
(98a) BORDER BRIDGE STATE CODE: N/A	(26) FUNCTIONAL CLASS: LOCAL RURAL ROAD	
(98b) PERCENT SHARE: N/A	(101) PARALLEL BRIDGE: NO PARALLEL BRIDGE	
(99) BORDER BRIDGE NUMBER: NOT APPLICABLE	(102) TRAFFIC DIR: 2-WAY TRAFFIC	
BRIDGE TYPE AND MATERIAL	(103) TEMPORARY BRIDGE: NOT APPLICABLE	
(43a) MAIN SPAN MATERIAL: STEEL	(110) NATIONAL TRUCK ROUTE: NOT ON TRUCK NETWORK	
(44a) APPR SPAN MATERIAL: NOT APPLICABLE	(37) HISTORICAL CLASS: HISTORICAL SIGNIFICANCE HAS NOT BEEN DETERMINED	
(45) NUMBER OF MAIN SPANS: 2	CONDITION RATINGS	
(46) NUMBER OF APPROACH SPANS: 0	(58) DECK: 7	
(107) TYPE OF DECK: WOOD OR TIMBER	(59) SUPERSTRUCTURE: 6	
(108) TYPE OF WEARING SURFACE AND DECK PROTECTION:	(60) SUBSTRUCTURE: 6	
A) TYPE OF SURFACE: ASPHALT	(61) STREAM CHANNEL AND CHANNEL PROTECTION: 5	
B) TYPE MEMBRANE: NONE	(62) CULVERT CONDITION (IF APPLICABLE): N	
C) TYPE PROTECTION: NONE	DESIGN LOAD AND WEIGHT POSTING	
AGE AND SERVICE	(31) DESIGN LOADING: OTHER OR UNKNOWN	
(27) YEAR THE BRIDGE WAS BUILT: 1975	WEIGHT POSTING (2 AXLE VEHICLES): 3 TONS	
(106) YEAR THE BRIDGE WAS REHABILITATED: N/A	WEIGHT POSTING (3 OR MORE AXLES): 3 TONS	
(42a) SERVICE ON BRIDGE: HIGHWAY	(70) BRIDGE POSTING CODE: 3	
(42b) UNDER BRIDGE: WATERWAY	(41) WT POSTING STATUS: WEIGHT POSTED	
(28a) NUMBER OF LANES CARRIED BY BRIDGE: 2	APPRAISAL	
(28b) NUMBER OF LANES UNDER THE BRIDGE: 0	(67) STRUCTURAL EVALUATION: 3	
GEOMETRIC DATA	(68) DECK GEOMETRY: 5	
(48) MAXIMUM SPAN LENGTH: 40.0 FT	(69) UNDERCLEARANCE RATING: N	
(49) TOTAL BRIDGE LENGTH: 60.0 FT	(71) WATERWAY ADEQUACY: 6	
(50a) LEFT SIDEWALK WIDTH: 0.0 FT	(72) APPROACH ROADWAY ALIGNMENT: 8	
(50b) RIGHT SIDEWALK WIDTH: 0.0 FT	(36) TRAFFIC SAFETY FEATURES: 0000	
(51) BRIDGE CURB TO CURB WIDTH: 22.6 FT	(113) SCOUR CONDITION RATING: 4	
(52) BRIDGE OUT TO OUT WIDTH: 24 FT	RECOMMENDED IMPROVEMENTS	
(32) APPROACH ROADWAY (W/ SHLDS) WIDTH: 22.0 FT	(75) TYPE OF WORK: BRIDGE REHABILITATION	
(33) BRIDGE MEDIAN: NO MEDIAN	(76) LENGTH OF BRIDGE IMPROVEMENT: 60 FT	
(34) BRIDGE SKEW: 0 DEGREES	(94) BRIDGE IMPROVEMENT COST: \$253,000.00	
(35) BRIDGE FLARE: NO FLARE	(95) ROADWAY IMPROVEMENT COST: \$26,000.00	
(520) MIN VERTICAL CLEARANCE OVER RD: NO RESTRICTION	(96) TOTAL PROJECT COST: \$380,000.00	
(47) MIN HORIZONTAL CLEARANCE ON ROADWAY: 22.6 FT	(97) YEAR OF IMPROVEMENT COST ESTIMATE: 2020	
(54a) VERT UNDERCLR: NOT A HIGHWAY OR RAILROAD	INSPECTION DATES	
(54b) MIN VERTICAL UNDERCLEARANCE: NOT APPLICABLE	(90) DATE OF LAST REGULAR INSPECTION: 1/8/2020	
(55a) HORZ UNDERCLR: NOT A HIGHWAY OR RAILROAD	(91) REGULAR INSPECTION FREQUENCY (MONTHS): 24	

NOT APPLICABLE

NOT APPLICABLE

N/A

N/A

N/A

NO NAVIGATION CONTROL

OT ARTMENT RANSPORTATION

4 **MENTS** ATION 60 FT \$253,000.00 \$26,000.00 \$380,000.00 ATE: 2020 1/8/2020 ONTHS): 24 (93b) DATE OF LAST UNDERWATER INSP (MO/YR): N/A (92b) UNDERWATER INSP FREQUENCY (MONTHS): Ν (93c) DATE OF SPECIAL INSPECTION (MO/YR): N/A (92c) SPECIAL INSP FREQUENCY (MONTHS): Ν **PRODUCED PURSUANT TO** PUBLIC RECORDS REQUEST This document is covered by 23 USC §409 and its production pursuant to a public document records request does not waive the provisions of §409

PUBLICATION DATE 19-Mar-20

(38) NAV CONTROL:

(55b) MIN HORZ UNDERCLR ON RIGHT:

(56) MIN HORZ UNDERCLR ON LEFT:

(116) LIFT BRIDGE VERT CLEARANCE:

(40) NAVIGATION HORZ CLEARANCE:

(39) NAVIGATION VERTICAL CLEARANCE:

- NAVIGATION DATA

NATIONAL BRIDGE INVENTOR TENNESSEE INVENTORY AND APPRAIS	
BRIDGE ID NUMBER: 490A1400001 BRIDGE OWNER: LAUDERDALE COUNTY FIPS CODE: 31820 ROAD NAME: OLDS RD.	COUNTY: LAUDERDALE ROUTE: 0A140 SPECIAL CASE: 0 COUNTY SEQUENCE: 1
CROSSING: BRANCH Location: 3.5 MI. W. of SR3	LOG MILE: 1.91 SUFFICIENCY RATING: 98.0
IDENTIFICATION	CLASSIFICATION
N 35.88394 DEGREES (17a,b) LONGITUDE: W 89.48400 DEGREES (98a) BORDER BRIDGE STATE CODE: N/A N/A (98b) PERCENT SHARE: V N/A	(112) MEETS NBIS BRIDGE LENGTH:YES(104) NATIONAL HIGHWAY SYSTEM:NOT A NHS ROUTE(26) FUNCTIONAL CLASS:LOCAL RURAL ROAD(101) PARALLEL BRIDGE:NO PARALLEL BRIDGE
(99) BORDER BRIDGE NUMBER: NOT APPLICABLE	(102) TRAFFIC DIR: 2-WAY TRAFFIC
BRIDGE TYPE AND MATERIAL (43a) MAIN SPAN MATERIAL: PRESTRESSED CONCRETE (44a) APPR SPAN MATERIAL: NOT APPLICABLE	(103) TEMPORARY BRIDGE: NOT APPLICABLE (110) NATIONAL TRUCK ROUTE: NOT ON TRUCK NETWORK (37) HISTORICAL CLASS: HISTORICAL SIGNIFICANCE HAS NOT BEEN DETERMINED
(45) NUMBER OF MAIN SPANS: 1	CONDITION RATINGS
(46) NUMBER OF APPROACH SPANS:0(107) TYPE OF DECK:CONCRETE CAST-IN-PLACE(108) TYPE OF WEARING SURFACE AND DECK PROTECTION:A) TYPE OF SURFACE:NONE	(58) DECK: 8 (59) SUPERSTRUCTURE: 8 (60) SUBSTRUCTURE: 8 (61) STREAM CHANNEL AND CHANNEL PROTECTION: 8
B) TYPE MEMBRANE: NONE	(62) CULVERT CONDITION (IF APPLICABLE): N
C) TYPE PROTECTION: NONE	DESIGN LOAD AND WEIGHT POSTING
AGE AND SERVICE	(31) DESIGN LOADING: HL-93
(27) YEAR THE BRIDGE WAS BUILT: 2019	WEIGHT POSTING (2 AXLE VEHICLES): ALL LEGAL LOADS
(106) YEAR THE BRIDGE WAS REHABILITATED: #Error	WEIGHT POSTING (3 OR MORE AXLES): ALL LEGAL LOADS (70) BRIDGE POSTING CODE: 5
(42a) SERVICE ON BRIDGE: HIGHWAY	(41) WT POSTING STATUS: OPEN
(42b) UNDER BRIDGE: WATERWAY	
(28a) NUMBER OF LANES CARRIED BY BRIDGE:2(28b) NUMBER OF LANES UNDER THE BRIDGE:0	(67) STRUCTURAL EVALUATION: 8
GEOMETRIC DATA	(68) DECK GEOMETRY: 6
(48) MAXIMUM SPAN LENGTH: 70.0 FT	(69) UNDERCLEARANCE RATING: N
(49) TOTAL BRIDGE LENGTH: 70.0 FT	(71) WATERWAY ADEQUACY: 8
(50a) LEFT SIDEWALK WIDTH: 0.0 FT	(72) APPROACH ROADWAY ALIGNMENT: 8
(50b) RIGHT SIDEWALK WIDTH: 0.0 FT	(36) TRAFFIC SAFETY FEATURES: 0001 (113) SCOUR CONDITION RATING: 8
(51) BRIDGE CURB TO CURB WIDTH: 25.9 FT	
(52) BRIDGE OUT TO OUT WIDTH: 28.2 FT (32) APPROACH ROADWAY (W/ SHLDS) WIDTH: 25.9 FT	(75) TYPE OF WORK: NOT APPLICABLE
(33) BRIDGE MEDIAN: NO MEDIAN	(76) LENGTH OF BRIDGE IMPROVEMENT: N/A
(34) BRIDGE SKEW: 30 DEGREES	(94) BRIDGE IMPROVEMENT COST:
(35) BRIDGE FLARE: NO FLARE	(95) ROADWAY IMPROVEMENT COST:
(520) MIN VERTICAL CLEARANCE OVER RD: NO RESTRICTION	(96) TOTAL PROJECT COST:
(47) MIN HORIZONTAL CLEARANCE ON ROADWAY: 25.9 FT	(97) YEAR OF IMPROVEMENT COST ESTIMATE: INSPECTION DATES
(54a) VERT UNDERCLR:NOT A HIGHWAY OR RAILROAD(54b) MIN VERTICAL UNDERCLEARANCE:NOT APPLICABLE	(90) DATE OF LAST REGULAR INSPECTION: 2/10/2020
(55a) HORZ UNDERCLR: NOT A HIGHWAY OR RAILROAD	(91) REGULAR INSPECTION FREQUENCY (MONTHS): 24
(55b) MIN HORZ UNDERCLR ON RIGHT: NOT APPLICABLE	(93b) DATE OF LAST UNDERWATER INSP (MO/YR): N/A
(56) MIN HORZ UNDERCLR ON LEFT: NOT APPLICABLE	(92b) UNDERWATER INSP FREQUENCY (MONTHS): N
NAVIGATION DATA	(93c) DATE OF SPECIAL INSPECTION (MO/YR): N/A
(38) NAV CONTROL: NO NAVIGATION CONTROL	(92c) SPECIAL INSP_FREQUENCY (MONTHS): N
(39) NAVIGATION VERTICAL CLEARANCE:N/A(116) LIFT BRIDGE VERT CLEARANCE:N/A	PRODUCED PURSUANT TO
(40) NAVIGATION HORZ CLEARANCE: N/A	PUBLIC RECORDS REQUEST
	This document is covered by 23 USC \$409 and its production pursuant to a public
PUBLICATION DATE	document records request does not

NATIONAL BRIDGE INVENTOR TENNESSEE INVENTORY AND APPRAIS	TN
BRIDGE ID NUMBER: 490A1420001	COUNTY: LAUDERDALE
BRIDGE OWNER: LAUDERDALE COUNTY	ROUTE: 0A142
FIPS CODE: 00000	SPECIAL CASE: 0
ROAD NAME: KEY CORNER RD.	COUNTY SEQUENCE: 1
CROSSING: BRANCH	LOG MILE: 0.91
LOCATION: 1 MI. N. OF SR88	SUFFICIENCY RATING: 97.0
IDENTIFICATION	
(16a,b) LATITUDE: N 35.92842 DEGREES	(112) MEETS NBIS BRIDGE LENGTH: YES
(17a,b) LONGITUDE: W 89.49678 DEGREES	(104) NATIONAL HIGHWAY SYSTEM: NOT A NHS ROUTE
(98a) BORDER BRIDGE STATE CODE: N/A	(26) FUNCTIONAL CLASS: LOCAL RURAL ROAD
(98b) PERCENT SHARE: N/A	(101) PARALLEL BRIDGE: NO PARALLEL BRIDGE
(99) BORDER BRIDGE NUMBER: NOT APPLICABLE	(102) TRAFFIC DIR: 2-WAY TRAFFIC
	(103) TEMPORARY BRIDGE: NOT APPLICABLE
BRIDGE TYPE AND MATERIAL	(110) NATIONAL TRUCK ROUTE: NOT ON TRUCK NETWORK
(43a) MAIN SPAN MATERIAL: CONCRETE CONTINUOUS (44a) APPR SPAN MATERIAL: NOT APPLICABLE	(37) HISTORICAL CLASS: HISTORICAL SIGNIFICANCE HAS
(Ha) ATTROLATINATERIAL. NOT AT LIVABLE	
(45) NUMBER OF MAIN SPANS: 2	CONDITION RATINGS
(46) NUMBER OF APPROACH SPANS: 0	(58) DECK: N
(107) TYPE OF DECK: NOT APPLICABLE	(59) SUPERSTRUCTURE: N
(108) TYPE OF WEARING SURFACE AND DECK PROTECTION:	(60) SUBSTRUCTURE: N
A) TYPE OF SURFACE: NOT APPLICABLE	(61) STREAM CHANNEL AND CHANNEL PROTECTION: 7
B) TYPE MEMBRANE: NOT APPLICABLE	(62) CULVERT CONDITION (IF APPLICABLE): 7
C) TYPE PROTECTION: NOT APPLICABLE	DESIGN LOAD AND WEIGHT POSTING
AGE AND SERVICE	(31) DESIGN LOADING: HS-20-44
(27) YEAR THE BRIDGE WAS BUILT: 1984	WEIGHT POSTING (2 AXLE VEHICLES): ALL LEGAL LOADS
(106) YEAR THE BRIDGE WAS REHABILITATED: N/A	WEIGHT POSTING (3 OR MORE AXLES): ALL LEGAL LOADS
(42a) SERVICE ON BRIDGE: HIGHWAY	(70) BRIDGE POSTING CODE: 5
(42b) UNDER BRIDGE: WATERWAY	(41) WT POSTING STATUS: OPEN
(28a) NUMBER OF LANES CARRIED BY BRIDGE: 2	APPRAISAL
(28b) NUMBER OF LANES UNDER THE BRIDGE: 0	(67) STRUCTURAL EVALUATION: 7
GEOMETRIC DATA	(68) DECK GEOMETRY: N
(48) MAXIMUM SPAN LENGTH: 12.1 FT	(69) UNDERCLEARANCE RATING: N
	(71) WATERWAY ADEQUACY: 6
(49) TOTAL BRIDGE LENGTH: 25.9 FT (50a) LEFT SIDEWALK WIDTH: 0.0 FT	(72) APPROACH ROADWAY ALIGNMENT: 6
(50b) RIGHT SIDEWALK WIDTH: 0.0 FT	(36) TRAFFIC SAFETY FEATURES: 0000
(51) BRIDGE CURB TO CURB WIDTH: UNDER FILL	(113) SCOUR CONDITION RATING: 8
(52) BRIDGE OUT TO OUT WIDTH: UNDER FILL	RECOMMENDED IMPROVEMENTS
(32) APPROACH ROADWAY (W/ SHLDS) WIDTH: 23.0 FT	(75) TYPE OF WORK: NOT APPLICABLE
(33) BRIDGE MEDIAN: NO MEDIAN	(76) LENGTH OF BRIDGE IMPROVEMENT: N/A
(34) BRIDGE SKEW: 0 DEGREES	(94) BRIDGE IMPROVEMENT COST:
(35) BRIDGE FLARE: NO FLARE	(95) ROADWAY IMPROVEMENT COST:
(520) MIN VERTICAL CLEARANCE OVER RD: NO RESTRICTION	(96) TOTAL PROJECT COST:
(47) MIN HORIZONTAL CLEARANCE ON ROADWAY: 26.9 FT	(97) YEAR OF IMPROVEMENT COST ESTIMATE:
(54a) VERT UNDERCLR: NOT A HIGHWAY OR RAILROAD	INSPECTION DATES
(54b) MIN VERTICAL UNDERCLEARANCE: NOT APPLICABLE	(90) DATE OF LAST REGULAR INSPECTION: 1/9/2020
(55a) HORZ UNDERCLR: NOT A HIGHWAY OR RAILROAD	(91) REGULAR INSPECTION FREQUENCY (MONTHS): 24
(55b) MIN HORZ UNDERCLR ON RIGHT: NOT APPLICABLE	(93b) DATE OF LAST UNDERWATER INSP (MO/YR): N/A
(56) MIN HORZ UNDERCLR ON LEFT: NOT APPLICABLE	(92b) UNDERWATER INSP FREQUENCY (MONTHS): N
NAVIGATION DATA	(93c) DATE OF SPECIAL INSPECTION (MO/YR): N/A
(38) NAV CONTROL: NO NAVIGATION CONTROL	(92c) SPECIAL INSP FREQUENCY (MONTHS): N
(39) NAVIGATION VERTICAL CLEARANCE: N/A	ΒΡΩΝΙΩΈΝ ΒΙΒΩΊΙΑΝΤ ΤΟ
(116) LIFT BRIDGE VERT CLEARANCE: N/A	PRODUCED PURSUANT TO PUBLIC RECORDS REQUEST
	I UDLIC KECONDS KEQUESI

N/A

PRODUCED PURSUANT TO PUBLIC RECORDS REQUEST This document is covered by 23 USC §409 and its production pursuant to a public document records request does not waive the provisions of §409

PUBLICATION DATE 19-Mar-20

(40) NAVIGATION HORZ CLEARANCE:

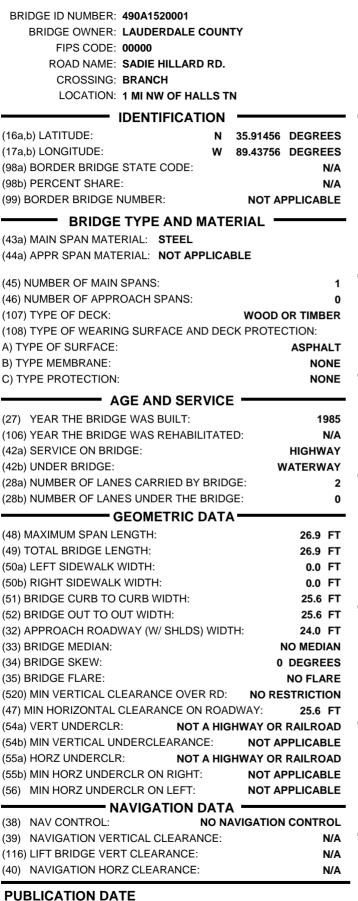
NATIONAL BRIDGE INVENTOR TENNESSEE INVENTORY AND APPRAIS	TN
BRIDGE ID NUMBER: 490A1420005	COUNTY: LAUDERDALE
	ROUTE: 0A142
FIPS CODE: 00000 ROAD NAME: KEY CORNER RD.	SPECIAL CASE: 0 COUNTY SEQUENCE: 1
CROSSING: BRANCH	LOG MILE: 1.92
LOCATION: 2 MI. N. OF SR88	SUFFICIENCY RATING: 38.9
	CLASSIFICATION
(16a,b) LATITUDE: N 36.01035 DEGREES	(112) MEETS NBIS BRIDGE LENGTH: YES
(17a,b) LONGITUDE: W 88.46643 DEGREES	(104) NATIONAL HIGHWAY SYSTEM: NOT A NHS ROUTE
(98a) BORDER BRIDGE STATE CODE: N/A	(26) FUNCTIONAL CLASS: LOCAL RURAL ROAD
(98b) PERCENT SHARE: N/A	(101) PARALLEL BRIDGE: NO PARALLEL BRIDGE
(99) BORDER BRIDGE NUMBER: NOT APPLICABLE	(102) TRAFFIC DIR: 2-WAY TRAFFIC
BRIDGE TYPE AND MATERIAL	(103) TEMPORARY BRIDGE: TEMPORARY BRIDGE IN-PLACE
(43a) MAIN SPAN MATERIAL: WOOD OR TIMBER	(110) NATIONAL TRUCK ROUTE: NOT ON TRUCK NETWORK
(44a) APPR SPAN MATERIAL: NOT APPLICABLE	(37) HISTORICAL CLASS: HISTORICAL SIGNIFICANCE HAS NOT BEEN DETERMINED
	CONDITION RATINGS
(45) NUMBER OF MAIN SPANS: 1 (46) NUMBER OF APPROACH SPANS: 0	(58) DECK: 5
(107) TYPE OF DECK: WOOD OR TIMBER	(59) SUPERSTRUCTURE: 5
(107) TYPE OF DECK. WOOD OR TIMBER (108) TYPE OF WEARING SURFACE AND DECK PROTECTION:	(60) SUBSTRUCTURE: 4
A) TYPE OF SURFACE: AND DECK FROTECTION.	(61) STREAM CHANNEL AND CHANNEL PROTECTION: 7
B) TYPE MEMBRANE: NONE	(62) CULVERT CONDITION (IF APPLICABLE):
C) TYPE PROTECTION: NONE	DESIGN LOAD AND WEIGHT POSTING
,	(31) DESIGN LOADING: H-15-44
AGE AND SERVICE	WEIGHT POSTING (2 AXLE VEHICLES): ALL LEGAL LOADS
(27) YEAR THE BRIDGE WAS BUILT: 1970	WEIGHT POSTING (3 OR MORE AXLES): ALL LEGAL LOADS
(106) YEAR THE BRIDGE WAS REHABILITATED: N/A	(70) BRIDGE POSTING CODE: 5
(42a) SERVICE ON BRIDGE: HIGHWAY	(41) WT POSTING STATUS: OPEN, TEMP STRUCTURE
(42b) UNDER BRIDGE: WATERWAY	APPRAISAL
(28a) NUMBER OF LANES CARRIED BY BRIDGE: 2	(67) STRUCTURAL EVALUATION: 3
(28b) NUMBER OF LANES UNDER THE BRIDGE: 0	(68) DECK GEOMETRY: 5
GEOMETRIC DATA	(69) UNDERCLEARANCE RATING:
(48) MAXIMUM SPAN LENGTH: 22.0 FT	(71) WATERWAY ADEQUACY: 6
(49) TOTAL BRIDGE LENGTH: 22.0 FT	(72) APPROACH ROADWAY ALIGNMENT: 6
(50a) LEFT SIDEWALK WIDTH: 0.0 FT	(36) TRAFFIC SAFETY FEATURES: 0000
(50b) RIGHT SIDEWALK WIDTH: 0.0 FT	(113) SCOUR CONDITION RATING: 5
(51) BRIDGE CURB TO CURB WIDTH: 21 FT	RECOMMENDED IMPROVEMENTS
(52) BRIDGE OUT TO OUT WIDTH: 22 FT	(75) TYPE OF WORK: BRIDGE REPLACEMENT
(32) APPROACH ROADWAY (W/ SHLDS) WIDTH: 22.0 FT	(76) LENGTH OF BRIDGE IMPROVEMENT: 42.7 FT
(33) BRIDGE MEDIAN: NO MEDIAN (34) BRIDGE SKEW: 35 DEGREES	(94) BRIDGE IMPROVEMENT COST: \$241,000.00
(35) BRIDGE FLARE: NO FLARE	(95) ROADWAY IMPROVEMENT COST: \$25,000.00
(520) MIN VERTICAL CLEARANCE OVER RD: NO RESTRICTION	(96) TOTAL PROJECT COST: \$362,000.00
(47) MIN HORIZONTAL CLEARANCE ON ROADWAY: 21.0 FT	(97) YEAR OF IMPROVEMENT COST ESTIMATE: 2020
(54a) VERT UNDERCLR: NOT A HIGHWAY OR RAILROAD	INSPECTION DATES
(54b) MIN VERTICAL UNDERCLEARANCE: NOT APPLICABLE	(90) DATE OF LAST REGULAR INSPECTION: 1/9/2020
(55a) HORZ UNDERCLR: NOT A HIGHWAY OR RAILROAD	(91) REGULAR INSPECTION FREQUENCY (MONTHS): 24
(55b) MIN HORZ UNDERCLR ON RIGHT: NOT APPLICABLE	(93b) DATE OF LAST UNDERWATER INSP (MO/YR): N/A
(56) MIN HORZ UNDERCLR ON LEFT: NOT APPLICABLE	(92b) UNDERWATER INSP FREQUENCY (MONTHS):
NAVIGATION DATA	(93c) DATE OF SPECIAL INSPECTION (MO/YR): N/A
(38) NAV CONTROL: NO NAVIGATION CONTROL	(92c) SPECIAL INSP FREQUENCY (MONTHS): N
(39) NAVIGATION VERTICAL CLEARANCE: N/A	DDADIGED DUDGUANT TA
(116) LIFT BRIDGE VERT CLEARANCE: N/A	PRODUCED PURSUANT TO PUBLIC RECORDS REQUEST
(40) NAVIGATION HORZ CLEARANCE: N/A	This document is covered by 23 USC §409
	and its production pursuant to a public

PUBLIC RECORDS REQUEST This document is covered by 23 USC \$409 and its production pursuant to a public document records request does not waive the provisions of \$409

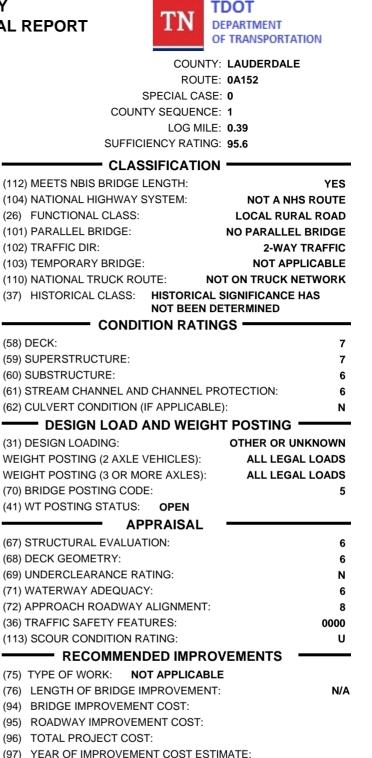
(17a,b) LONGITUDE: W 89.43017 DEGREES (17a,b) LONGITUDE: W 89.43017 DEGREES (19a) BORDER BRIDGE STATE CODE: NA (19b) PERCENT SHARE: NA (19b) PERCENT SHARE: NA (19b) BORDER BRIDGE TYPE AND MATERIAL (26) FUNCTIONAL LIGHWAY SYSTEM: NO PARALLEL BRIDGE: (14a) MATDRA MATERIAL: CONTAPPLICABLE NO PARALLEL BRIDGE: (14b) ANTIONAL TIGUK ROUTE: NO TA NHS ROUT (14b) ANTIONAL TIGUK ROUTE: NO PARALLEL BRIDGE: (14b) ANTIONAL TIGUK ROUTE: NO PARALLEL BRIDGE (14b) ANTIONAL TIGUK ROUTE: NO PARALLEL BRIDGE: (14b) ANTIONAL TIGUK ROUTE: NO PARALLEL BRIDGE: (14b) ANTIONAL TIGUK ROUTE: NO PARALLEL BRIDGE: (14b) ANTIONAL TIGUK ROUTE: NOT A TRUCK NETWORK (14b) ANTIONAL TIGUK ROUTE: NOT A TRUCK NETWORK (14b) ANTIONAL TIGUK ROUTE: NOT A TRUCK NETWORK (14c) ANTIONAL TIGUK ROUTE: NOT A TRUCK NETWORK (14c) ANTIONAL TIGUK ROUTE: NOT A TRUCK NETWORK (17) TYPE OF SURFACE: MONOLITHIC CONCRETE (17) TYPE OF OURFACE: POXY COATE REINFORCIME (17) TYPE PROTECTION: EPOXY COATE REINFORCIME	NATIONAL BRIDGE INVENTOR TENNESSEE INVENTORY AND APPRAIS	TNI
BRIGGE OWNER: LAUDERDALE COUNTY FIDE CODE: 0000 ROAD NAME: CHAMBERS CREEK RD. CROSSING: CHAMBERS BRANCH LOCATICS: ZMW, OF SR3 COUNTY SEQUENCE: 1 LOG MLE: 0.50 SUFFCIENCY RATING: 97.0 COUNTY SEQUENCE: 1 LOG MLE: 0.50 SUFFCIENCY RATING: 97.0 CLASSIFICATION (163) NATIONAL HIGHWAY SYSTEM: NOT ANS ROUT (163) NATIONAL HIGHWAY SYSTEM: NOT ANS ROUT (163) NATIONAL HIGHWAY SYSTEM: NOT ANS ROUT (164) NATIONAL HIGHWAY SYSTEM: NOT ANS ROUT (163) NATIONAL HIGHWAY SYSTEM: NOT ANS ROUT (164) NATIONAL FILLORATE: NOT APPLICABLE (164) NATIONAL FILLORATE: NOT APPLICABLE (164) NATIONAL FILLORATE: NOT APPLICABLE (165) NUMBER OF ANRONE NOT APPLICABLE (160) TYPE OF DECK: NOT APPLICABLE (160) NUMBER OF ANRONE NOT APPLICABLE (160) TYPE OF DECK: NOT APPLICABLE (160) NUMBER OF ANRONE NOT APPLICABLE (160) NUMBER OF APROACH SPANS: 2 (160) TYPE OF DECK: NOT APPLICABLE (161) NATIONAL REGISTER (161) NATIONAL REGISTER (161) NATIONAL REGISTER (161) NATIONAL REGISTER (161) NATIONAL REGISTER (161) NATIONAL REGISTER (161) STREAM CHANNEL PROTECTION: (162) CLASSIFICATION (162) TYPE OF DECK: NOT APPLICABLE (161) NATIONAL REGISTER (161) NATIONAL REGISTER (161) NATIONAL REGISTER (161) NATIONAL REGISTER (161) NATIONAL REGISTER (161) STREAM CHANNEL AND CHANNEL PROTECTION: (161) TYPE OF DECK: NOT APPLICABLE (161) STREAM CHANNEL AND CHANNEL PROTECTION: (161) TYPE OF DECK: NOT APPLICABLE (161) STREAM CHANNEL AND CHANNEL PROTECTION: (161) TYPE OF DECK: NOT APPLICABLE (161) STREAM CHANNEL AND CHANNEL PROTECTION: (162) CLASSIFICATION OF ATA (163) NUMBER OF LANES CARRIED BY BRIDGE: NOT APPLICABLE (164) NAMANIMAN SPAN LENGTH: 10-10F (164) MAXIMUM SPAN LENGTH: 10-10F (1	BRIDGE ID NUMBER: 490A1510001	COUNTY: LAUDERDALE
ROAD NAME: CHAMBERS CREEK RD. COUNTY SEQUENCE: 1 CROSSING: CHAMBERS BRANCH LOG MILE: 9.50 LOCATION: 2 MI W. OF SR3 SUFFICIENCY RATING: 97.0 IDENTIFICATION (17) MISTONAL CLASSIFICATION (17) MISTONAL CLASS NOT APPLICABLE (17) MISTONAL CLASS. LOCAL RURAL RD (18) BORDER BRIDGE STATE CODE: NOT APPLICABLE (18) BORDER BRIDGE STATE CONCETTE CONTINUOUS (10) TRAFFIC DIR: (14) MARY SPAN MATERIAL: CONCETTE CONTINUOUS (14) APPR SPAN MATERIAL: CONCETTE CONTINUOUS (14) MARY SPAN MATERIAL: CONCETTE CONTINUOUS (14) MARY SPAN MATERIAL: CONCETTE CONTINUOUS (14) MARY SPAN MATERIAL: CONCETTE CONTINUOUS (16) NUMBER OF APROACH SPANS: 2 (10) TYPE OF DEWARNING SURFACE AND DECK PROTECTION: (10) TRAFFIC DIR: (10) TYPE OF AND SPANS: 2 (10) TYPE OF DEWARNING SURFACE: NONOLITHIC CONCETTE (10) TYPE OF EVANDRAVEL MONOLITHIC CONCETTE (10) TYPE OF DEWARNANCE: NONOLITHIC CONCETTE (11) TYPE OF DEWARNANCE: NONOLITHIC CONCETTE (12) TYPE OF DEWARNANCE: NONOLITHIC CONCETTE (12) TYPE OF DEWARNANEL <td< th=""><th>BRIDGE OWNER: LAUDERDALE COUNTY</th><th>ROUTE: 0A151</th></td<>	BRIDGE OWNER: LAUDERDALE COUNTY	ROUTE: 0A151
CROSSING: CHAMBERS BRANCH LOCATION: 2 MI W. OF SR3 IDENTIFICATION IDENTIFICA	FIPS CODE: 00000	SPECIAL CASE: 0
LUCATION: 2 MIW. OF SR3 UCCATION: 2 MIW. SR3	ROAD NAME: CHAMBERS CREEK RD.	COUNTY SEQUENCE: 1
IDENTIFICATION CLASSIFICATION (1fa,b) LATITUDE: N 35.93505 DEGRESS (17a,b) LONGTUDE: W 89.43017 DEGRESS (17a,b) LONGTUDE: W 89.43017 DEGRESS (17a,b) LONGTUDE: W 89.43017 DEGRESS (104) ANDAL HIGHWAY SYSTEM: NOT A ANHS ROUT (109) BORDER BRIDGE STATE CODE: NA (100) PERCENT SHARE: NOT APPLICABLE (101) PARALLEL BRIDGE: NOT APPLICABLE (102) TAPE OF BRIDGE NUMBER: NOT APPLICABLE (103) NUMBER OF APROACH SPANS: 0 (107) TYPE OF DECK: CONCEPTE CASTINPLACE (107) TYPE OF WEARING SURFACE AND DECK PROTECTION: EODY CONCEPTE CASTINPLACE (107) TYPE OF DECK: CONCEPTE CASTINPLACE (107) TYPE OF WEARING SURFACE AND DECK PROTECTION: (63) DECK: (107) TYPE OF WEARING SURFACE AND DECK PROTECTION: (63) DECK: (107) TYPE OF WEARING SURFACE: MONOLTHIC CONCRETE (107) TYPE OF SURFACE: MONOLTHIC CONCRETE (107) TYPE OF SURFACE: MONOLTHIC CONCRETE (107) TYPE OF SURFACE: MONOLTHIC CONCRETE (108) TYPE OF WEARING SURFACE MONOLTHIC CONCRETE (109) TYPE OF WEARING SURFACE MONOLTHIC CONCRETE	CROSSING: CHAMBERS BRANCH	LOG MILE: 0.50
(16a,b) LATITUDE: N 35,93506 DEGREES W 89,43017 DEGREES (112) MEETS NBIS BRIDGE LENGTH: YE (16a,b) LATITUDE: W 89,43017 DEGREES W 89,43017 DEGREES NOT A NHS ROUT (26a) BORDER BRIDGE STATE CODE: N/A (96b) BORDER BRIDGE TYPE AND MATERIAL WIGHT PARALLEL BRIDGE: NOT APPLICABLE (33) MAIN SPAN MATERIAL: CONCRETE CONTINUOUS (102) TARFIC DIR: 2-WAY TRAFFI (103) TEMPORARY BRIDGE: NOT APPLICABLE (45) NUMBER OF MAIN SPANS: 2 (65) BUCCK: NOT APPLICABLE (101) PARALLEL BRIDGE NOT APPLICABLE (46) NUMBER OF APPROACH SPANS: 0 (60) SUPERSTRUCTURE: (60) SUPERSTRUCTURE: (61) SUPERSTRUCTURE: (100) TYPE OF WEARING SUFFACE AND DECK PROTECTION: EPOXY COATED REINFORCIME (65) DECK: (60) SUPERSTRUCTURE: (104) NTPE OF SURFACE: MONDLITHIC CONCRETE (60) SUBSTRUCTURE: (61) STREAM CHANNEL AND CHANNEL PROTECTION: (107) TYPE OF DECK: EPOXY COATED REINFORCIME (61) TREAM CHANNEL AND CHANNEL PROTECTION: (61) STREAM CHANNEL AND CHANNEL PROTECTION: (110) TYPE OF WEAR THE BRIDGE: NOT APPLICABLE (71) WEIGHT POSTING (3 OR MORE AXLES): ALL LEGAL LOAD (100) TYPE OF LANES CARRIED BY BRIDGE: (71) TYPE OF WORK: APPRAISAL (72) TYPE OF WORK: ALL L	LOCATION: 2 MI W. OF SR3	SUFFICIENCY RATING: 97.0
(174.b) LONGTUDE: W 83.43017 DEGRES (188) BORDER BRIDGE STATE CODE: NA (189) PERCENT SHARE: NA (190) NATIONAL LIGSS: LOCAL RURAL ROA (190) PERCENT SHARE: NOT APPLICABLE (133) MAIN SPAN MATERIAL: NOT APPLICABLE (133) MAIN SPAN MATERIAL: NOT APPLICABLE (134) NATIONAL HIGHWAY SYSTEM: NOT APPLICABLE (135) MAIN SPAN MATERIAL: NOT APPLICABLE (136) MUMBER OF MAIN SPANS: 2 (45) NUMBER OF APPROACH SPANS: 2 (100) TYPE OF DEGK: CONCRETE CASTINPLAGE (104) TYPE OF DEGK: CONCRETE CASTINE/LAGE (105) TYPE OF DEGK: CONCRETE CASTINE/LAGE (106) TYPE OF DEGK: CONDITING CONCRETE (107) TYPE OF DEGK: CONDITING CONCRETE (108) TYPE APRATER: NOME (27) TYPE OF DEGK: CONDITING CONCRETE (27) TYPE NOTECTION: EPSXYLCE (28) NUMBER OF LINES UNDER THE BRIDGE: 0 (28) NUMBER OF LANES UNDERT	IDENTIFICATION	
(174.b) LONGITUDE: W 89.43017 DEGRES (198) BORDER BRIDGE STATE CODE: NIA (198) BORDER BRIDGE STATE CODE: NIA (199) BORDER BRIDGE STATE CODE: NIA (190) MATCINAL LIGSK: LOCAL RURAL ROA (190) BORDER BRIDGE STATE CODE: NOT APPLICABLE (190) BORDER BRIDGE STYPE AND MATERIAL: NOT APPLICABLE (191) MATCINAL FUCK ROUTE: NOT APPLICABLE (193) MAIN SPAN MATERIAL: NOT APPLICABLE (190) WART RIAL: NOT APPLICABLE (46) NUMBER OF MAIN SPANS: 2 (46) NUMBER OF APPROACH SPANS: 2 (100) TYPE OF DEGK: CONCRETE CAST-IN-PLACE (100) TYPE OF DEGK: CONCRETE CAST-IN-PLACE (101) TYPE OF DEGK: CONCRETE CAST-IN-PLACE (103) TYPE OF BERGE: MONE (104) YEAR THE BRIDGE WAS BUILT: 2003 (105) TREAM CHANNEL AND CHANNEL PROTECTION: (61) DESIGN LOAD AND WEIGHT POSTING (104) WART HE BRIDGE: NOME (105) TREAM CHANNEL AND CHANNEL PROTECTION: (62) CUVERT CONDITION (IF APPLICABLE) (106) WART HE BRIDGE: NOME (107) YEAR THE BRIDGE CORRECTION: NOME (108) MARTINAL BURGTH:		
(98b) PERCENT SHARE: NA (99) BORDER BRIDGE NUBBER: NOT APPLICABLE (101) PARALLEL BRIDGE: NOT APPLICABLE (132) TARFOC DIR: 2:WAY TRAFFI (133) MAIN SPAN MATERIAL: CONCRETE CONTINUOUS (143) APPR SPAN MATERIAL: NOT APPLICABLE (150) NUBBER OF MAIN SPANS: 2 (160) TYPE OF DECK: CONCRETE CASTIN-PLACE (160) TYPE OF DECK: CONCRETE CASTIN-PLACE (160) TYPE OF DECK: CONDUCTION RATINGS (160) TYPE OF DECK: CONDUCTION RATINGS (161) TYPE OF DECK: CONDUCTION RATINGS (170) TYPE OF DECK: CONDUCTION RATINGS (171) TYPE OF DECK: CONDUCTION RATINGS (172) TYPE OF DECK: CONDUCTION RATINGS (173) TYPE OF DECK: MONOLITHIC CONCRETE (17) TYPE OF SURFACE: NONE (17) TYPE OF BURGE: NONE (172) TYPE OF ROTECTION: EPOXY COATED REINFORCING (171) TYPE OF SURFACE: NONE (172) TYPE OF SURFACE: NONE (173) TYPE OF SURFACE: NONE (174) VER RITCE MARINUM (175) TYPE OF SURFACE: NONE		(104) NATIONAL HIGHWAY SYSTEM: NOT A NHS ROUTE
(99) BORDER BRIDGE NUMBER: NOT APPLICABLE (102) TRAFFIC DIR: 2-WAY TRAFFI (133) MAIN SPAN MATERIAL: CONCRETE CONTINUOUS (133) MAIN SPAN MATERIAL: NOT APPLICABLE (143) APR SPAN MATERIAL: NOT APPLICABLE NOT APPLICABLE NOT APPLICABLE (145) NUMBER OF MAIN SPAN 2 OT ATEUCK ROUTE: NOT APPLICABLE (161) TYPE OF MAIN SPAN 2 (162) TYPE OF WEARING SURFACE AND DECK PROTECTION: (163) DECK: (160) SUBFRICUTURE: (160) SUBFRICUTURE: <td< th=""><th>(98a) BORDER BRIDGE STATE CODE: N/A</th><th>(26) FUNCTIONAL CLASS: LOCAL RURAL ROAD</th></td<>	(98a) BORDER BRIDGE STATE CODE: N/A	(26) FUNCTIONAL CLASS: LOCAL RURAL ROAD
BRIDGE TYPE AND MATERIAL (103) TEMPORARY BRIDGE: NOT APPLICABL (43) ANIN SPAN MATERIAL: CONCRETE CONTINUOUS (10) NATIONAL TRUCK ROUTE: NOT ON TRUCK NETWORD (44) APPR SPAN MATERIAL: NOT APPLICABLE (10) NATIONAL TRUCK ROUTE: NOT ON TRUCK NETWORD (45) NUMBER OF MAIN SPANS: 2 (60) TYPE OF MAIN SPANS: 2 (53) DECK: (59) SUPERSTRUCTURE: (59) SUPERSTRUCTURE: (59) SUPERSTRUCTURE: (59) SUPERSTRUCTURE: (51) STREAM CHANNEL AND CHANNEL PROTECTION: (52) CULVERT CONDITION (FAPULCABLE): (51) STREAM CHANNEL AND CHANNEL PROTECTION: (52) CULVERT CONDITION (FAPULCABLE): (51) STREAM CHANNEL AND CHANNEL AND CHANNEL PROTECTION: (52) CULVERT CONDITION (FAPULCABLE): (51) STREAM CHANNEL AND CHANNEL AND CHANNEL PROTECTION: (52) CULVERT CONDITION (FAPULCABLE): (51) STREAM CHANNEL AND CHANNEL PROTECTION: (52) CULVERT CONDITION (FAPULCABLE): (52) CULVERT CONDITION (FAPULCABLE): (52) CULVERT CONDITION (FAPULCABLE): (52) CULVERT CONDITION (FAPULCABLE): (53) DESIGN LOADING: (74) WIFOSTING STATUS: (75) RENOTURAL EVALUATION: (76) RENOTE: (70) RENOTE POSTING (SOR): (70) RENOTE POSTING (SOR): (70) RENOTICAL CLEARANCE RATING: (71) WITERWAY ADECUACY: (72) APPROACH ROADWAY AUGMENTI: (71) WATERWAY ADECUACY: (72) APPROACH ROADWAY AUGMENTI: (73) RENOTURAL EVALUATION: (74) WITERSTATUS: (74)	(98b) PERCENT SHARE: N/A	(101) PARALLEL BRIDGE: NO PARALLEL BRIDGE
BRIDGE TYPE AND MATERIAL (103) TEMPORARY BRIDGE: NOT APPLICABL (133) MAIN SPAN MATERIAL: CONCRETE CONTINUOUS (101) NATIONAL TRUCK ROUTE: NOT APPLICABLE (143) APPR SPAN MATERIAL: NOT APPLICABLE (101) NATIONAL TRUCK ROUTE: NOT APPLICABLE (143) APPR SPAN MATERIAL: NOT APPLICABLE (101) NATIONAL TRUCK ROUTE: NOT APPLICABLE (145) NUMBER OF APPR SPAN MATERIAL: NOT APPLICABLE (107) TYPE OF DECK: CONCRETE CAST-IN-PLACE (69) SUPERSTRUCTURE: (108) TYPE OF BURGACE: (109) TYPE OF BURGACE: (109) TYPE OF SURFACE: NONE (109) TYPE OF SURFACE: (101) STREAM CHANNEL AND CHANNEL PROTECTION: (102) CULVERT CONDITION RATINGS (27) YEAR THE BRIDGE WAS BUILT: 2003 NUMERO FLANES CARRIED BY BRIDGE: MONOLITHIC CONCRETE (119) TOSTING (2 ALL EVENICLES): ALL LEGAL LOAD (106) YEAR THE BRIDGE WAS BUILT: 2003 WEIGHT POSTING (3 OR MORE AXLES): ALL LEGAL LOAD (106) YEAR THE BRIDGE: MAREAU WATERWAY (102) NUMER OF LANES CARRIED BY BRIDGE: (104) WT POSTING STATUS: (104) WT POSTING STATUS: (104) WT POSTING STATUS: (104) WT POSTING STATUS: (103) SCUR CONDITION RATING: (119) UTAL BRIDGE LENGTH: (114) SCORE CONDWAY AUGANEANCE: (113) SCORE CONDWAY AUGANEANCE: (114) WT POSTIN		
(110) NATIONAL TRUCK ROUTE: NOT ON TRUCK NETWOR (130) MAITERIAL: NOT APPLICABLE (130) MAITERIAL: NOT APPLICABLE (143) MAIN SPAN MATERIAL: NOT APPLICABLE (150) NUMBER OF MAIN SPANS: (160) TYPE OF DECK: CONCRETE CAST-IN-PLACE (170) TYPE OF WEARING SURFACE AND DECK PROTECTION: (170) TYPE OF WEARING SURFACE AND DECK PR		
(44a) APPR SPAN MATERIAL: NOT APPLICABLE (3) HISTORICAL CLASS: MIDGE IS NOT ELIGIBLE FOR THE NATIONAL REGISTER (45) NUMBER OF MAIN SPANS: 2 (46) NUMBER OF APROACH SPANS: 2 (47) TYPE OF DECK: CONCRETE CAST-IN-PLACE (10) TYPE OF DECK: CONCRETE CAST-IN-PLACE (10) SUBSTRUCTURE: (69) SUBSTRUCTURE: (10) SUBSTRUCTURE: (69) SUBSTRUCTURE: (11) TYPE OF DECK: MONOLITHIC CONCRETE (12) TYPE OF SURFACE: MONOLITHIC CONCRETE (12) TYPE OF SURFACE: MONOLITHIC CONCRETE (13) TYPE APROTECTION: EPOXY COATED REINFORCING (27) YEAR THE BRIDGE WAS REHABILITATED: NAA (14) WT POSTING (3 OR MORE AXLES): ALL LEGAL LOAD (16) SERVICE ON BRIDGE: WATERWAY (42a) SERVICE ON BRIDGE: WATERWAY (42b) MUMER OF LANES UNDER THE BRIDGE: 0 (28b) NUMBER OF LANES UNDER THE BRIDGE: 0 (49) MAXIMUM SPAN LENSTH: 16.1 FT (48) MAXIMUM SPAN LENSTH: 16.1 FT (49) MIGGE CURB TO CURB WIDTH: 0.0 FT (29) ANIGE CURB TO CURB WIDTH: 0.0 FT (29) ARIGE SCUP: 0 DEGREES (30) BRIDGE CURB TO		
(45) NUMBER OF MAIN SPANS: 2 (46) NUMBER OF APPROACH SPANS: 0 (107) TYPE OF DECK: CONCRETE CAST-IN-PLACE (108) TYPE OF WEARING SURFACE AND DECK PROTECTION: (59) SUPERSTRUCTURE: (108) TYPE OF SURFACE: MONOLITHIC CONCRETE B) TYPE MEMBRANE: NONE C) TYPE PROTECTION: EPOXY COATED REINFORCING AGE AND SERVICE NONE (27) YEAR THE BRIDGE WAS BUILT: 2003 (106) YEAR THE BRIDGE WAS BUILT: 2003 (242) SERVICE ON BRIDGE: HIGHWAY (423) SERVICE ON BRIDGE: WEIGHT POSTING (3 OR MORE AXLES): (424) SERVICE ON BRIDGE: 0 (43) MAXIMUM SPAN LENGTH: 16.1 FT (44) MAXIMUM SPAN LENGTH: 16.1 FT (49) TOTAL BRIDGE LENGTH: 34.4 FT (500) RICHT SIDEWALK WIDTH: 0.0 FT (500) RICHT SIDEWALK WIDTH: 0.0 FT (510) BRIDGE CURB TO CURB WOTH: 25.6 FT (52) MIN GRIDGE LENGTH: 31.5 FT (52) MIN GRIDGE CURB TO CURB WOTH: 25.6 FT (53) BRIDGE FLARE: NO RELARE (33) BRIDGE MEDAN: NO RELARE (34) BRIDGE KEWAY: 0 DEGR		
(14) NUMBER OF MAIN STANS: 2 (14) NUMBER OF APROACH SPANS: 0 (16) NUMBER OF APROACH SPANS: 0 (10) TYPE OF DECK: CONCRETE CAST-IN-PLACE (10) TYPE OF SURFACE: MONOLITHIC CONCRETE (10) TYPE OF SURFACE: MONOLITHIC CONCRETE (10) TYPE OF SURFACE: NONE (27) YEAR THE BRIDGE WAS BUILT: 2003 (10) YEAR THE BRIDGE WAS BUILT: 2003 (10) YEAR THE BRIDGE WAS BUILT: 2004 (22) SERVICE MIDGE: WATERWAY (23) NUMBER OF LANES CARRIED BY BRIDGE: 0 (242) SERVICE DATA (61) STRUCTURAL EVALUATION: (28b) NUMBER OF LANES UNDER THE BRIDGE: 0 (28b) NUMBER OF LANES UNDERTH: 16.1 FT		
(10) TOMOLE OF JECK: CONCRETE CAST-IN-PLACE (10) TYPE OF DECK: CONCRETE CAST-IN-PLACE (10) TYPE OF WEARING SURFACE AND DECK PROTECTION: (69) SUPERSTRUCTURE: A) TYPE OF SURFACE: MONOLITHIC CONCRETE (10) TYPE OF SURFACE: MONOLITHIC CONCRETE (11) TYPE OF SURFACE: MONOLITHIC CONCRETE (12) TYPE OF SURFACE: MONOLITHIC CONCRETE (11) TYPE OF SURFACE: MONOLITHIC CONCRETE (11) TYPE OF SURFACE: MONOLITHIC CONCRETE (12) TYPE OF SURFACE MAREMANE: (12) TYPE OF SURFACE: MONOLITHIC CONCRETE (14) WIP SURFACE: MATEMANE: (14) WIP SURFACE: MATEMANE: (14) WIP SURFACE: MATEMANE: (14) MUPER BRIDGE: MATEMANE: (14) MUP SURFACE: MATEMANE:		
(10) (10)		
(100) THE OF WERKACE: MONOLITHIC CONCRETE (101) THE OF SURFACE: MONOLITHIC CONCRETE (101) THE OF SURFACE: NONE (101) THE OF MEMBRANE: NONE (101) TYPE PROTECTION: EPOXY COATED REINFORCING (27) YEAR THE BRIDGE WAS BUILT: 2003 (106) YEAR THE BRIDGE WAS BUILT: 2003 (106) YEAR THE BRIDGE WAS REHABILITATED: N/A (122) UNDER ON BRIDGE: HIGHWAY (123) DESIGN LOAD NBRIDGE: HIGHWAY (124) SERVICE ON BRIDGE: WATERWAY (128) NUMBER OF LANES UNDER THE BRIDGE: 0 (13) DESIGN LOAD NAD WEIGHT POSTING (2 AXLE VEHICLES): ALL LEGAL LOAD (120) NUEBER OF LANES UNDER THE BRIDGE: 2 (28b) NUMBER OF LANES UNDER THE BRIDGE: 0 (143) MAXIMUM SPAN LENGTH: 16.1 FT (144) MAXIMUM SPAN LENGTH: 16.1 FT (145) SERUE CARRIED BY BRIDGE: 0 (146) DECK GEOMETRY: (61) DECK GEOMETRY: (147) MIN TS DEWALK WIDTH: 0.0 FT (150) BRIDGE CURB TO CURB WIDTH: 25.6 FT (52) BRIDGE CURB TO CURB WIDTH: 25.6 FT (52) APPROACH ROADWAY (W/ SHLDS) WIDTH: 25.6 FT <th></th> <th></th>		
(A) THE OF JOINTIDE CONCELTE NONE (B) TYPE MEMBRANE: NONE (C) TYPE PROTECTION: EPOXY COATED REINFORCING (AGE AND SERVICE (C) (27) YEAR THE BRIDGE WAS BUILT: 2003 (27) YEAR THE BRIDGE WAS REHABILITATED: NUA (16) YEAR THE BRIDGE: WATERWAY (28a) NUMBER OF LANES CARRIED BY BRIDGE: 2 (28b) NUMBER OF LANES UNDER THE BRIDCE: 0 (28b) NUMBER OF LANES UNDER THE BRIDCE: 0 (69) UDET SIDEWALK WIDTH: 16.1 FT (70) BRIDGE LENGTH: 34.4 FT (71) WATERWAY ADEQUACY: (71) WATERWAY ADEQUACY: (74) MIN DER DO CURB WIDTH: 34.4 FT (50a) LEFT SIDEWALK WIDTH: 0.0 FT (50b) RIGHT SIDEWALK WIDTH: 0.0 FT (52) BRIDGE CUTTO OUT WIDTH: 31.5 FT (52) BRIDGE CUTTO OUT WIDTH: 31.5 FT (33) BRIDGE MEDIAN: NO MEDIANI (34) BRIDGE SKEW: 0 DEGREES (52) BRIDGE CLARANCE ON ROADWAY: 25.6 FT (53) BRIDGE FLARE: NOT A HIGHWAY OR RAILROAD (54) VERT UNDERCLR: NOT A HIGHWAY OR RAILROAD (54) VERT UNDERCLR: NOT A HIG		
Design LOAD AND Weight POSTING OPEND OF THE BRIDGE WAS BUILT: Design LOAD AND Weight POSTING (2 AXLE VEHICLES): ALL LEGAL LOAD (27) YEAR THE BRIDGE WAS BUILT: 2003 Weight POSTING (2 AXLE VEHICLES): ALL LEGAL LOAD (20) VEAR THE BRIDGE WAS BUILT: 2003 Weight POSTING (3 OR MORE AXLES): ALL LEGAL LOAD (242) SERVICE ON BRIDGE: HIGHWAY Weight POSTING CODE: (41) WT POSTING STAUS: OPEN (28b) NUMBER OF LANES CARRIED BY BRIDGE: 0 (41) WT POSTING STAUS: OPEN (28b) NUMBER OF LANES CARRIED BY BRIDGE: 0 (67) STRUCTURAL EVALUATION: (68) DECK GEOMETRY: (48) MAXIMUM SPAN LENGTH: 16.1 FT (71) WATERWAY ADEQUACY: (72) APPROACH ROADWAY WIDTH: 0.0 FT (50) BRIGE SUMEX WIDTH: 0.0 FT (30) TAFFIC SAFETY FEATURES: 000 (51) BRIDGE CURB TO CURB WIDTH: 25.6 FT (75) TYPE OF WORK: NO APPLICABLE (32) APPROACH ROADWAY (WI SHLDS) WIDTH: 25.6 FT (51) BRIDGE IMPROVEMENT COST: (53) BRIDGE MEDAUX: NO BERGE (33) BRIDGE MEDAIX: NO FLARE NO FLARE (94) BRIDGE IMPROVEMENT COST: (95) ROADWAY IMPROVEMENT COST: (95) ROADWAY IMPROVEMENT COST: (96) TOTAL PROQUECT COST: (97) YEAR OF IMPROV		
AGE AND SERVICE (31) DESIGN LOADING: HS-20-4 (27) YEAR THE BRIDGE WAS BUILT: 2003 (31) DESIGN LOADING: ALL LEGAL LOAD (166) YEAR THE BRIDGE WAS REHABILITATED: N/A (70) BRIDGE POSTING (3 OR MORE AXLES): ALL LEGAL LOAD (42a) SERVICE ON BRIDGE: HIGHWAY (70) BRIDGE POSTING CODE: (41) WT POSTING STATUS: OPEN (28b) NUMBER OF LANES UNDER THE BRIDGE: 0 (67) STRUCTURAL EVALUATION: (68) DECK GEOMETRY: (69) UNDERCLEARANCE RATING: (71) WATERWAY ADECUACY: (72) APPROACH ROADWAY ALIGNMENT: (72) APPROACH ROADWAY ALIGNMENT: (72) APPROACH ROADWAY ALIGNMENT: (73) APPROACH ROADWAY ALIGNMENT: (74) PROACH ROADWAY ALIGNMENT: (75) TYPE OF WORK: NOT APPLICABLE (52) BRIDGE CURB TO CURB WIDTH: 25.9 FT (75) TYPE OF WORK: NOT APPLICABLE (75) TYPE OF WORK: NOT APPLICABLE (33) BRIDGE FLARE: NO FLARE NO FLARE (94) BRIDGE IMPROVEMENT COST: (95) ROADWAY MIRROVEMENT COST: (96) DATE OF LAST REGULAR INSPECTION DATES (540) MIN VERTICAL CLEARANCE: NOT APPLICABLE (93) DATE OF LAST REGULAR INSPECTION: 1/9/202 (55) MIN HORZ UNDERCLR ON RIGHT: NOT APPLICABLE (93) DATE OF LAST REGULAR INSPECTION: 1/9/202 (540) MIN VERTICAL CLEARANCE: </th <th></th> <th></th>		
AGE AND SERVICE WEIGHT POSTING (2 AXLE VEHICLES): ALL LEGAL LOAD WEIGHT POSTING (2 AXLE VEHICLES): ALL LEGAL LOAD (106) YEAR THE BRIDGE WAS REHABILITATED: N/A (42a) SERVICE ON BRIDGE: HIGHWAY (42b) UNDER BRIDGE: HIGHWAY (42b) UNDER OF LANES CARRIED BY BRIDGE: 0 (52b) NUMBER OF LANES UNDER THE BRIDGE: 0 (48) MAXIMUM SPAN LENGTH: 16.1 FT (49) TOTAL BRIDGE LENGTH: 34.4 FT (50a) LEFT SIDEWALK WIDTH: 0.0 FT (50b) RIGHT SIDEWALK WIDTH: 0.0 FT (52) BRIDGE CURB TO CURB WIDTH: 25.6 FT (33) BRIDGE MEDIAN: NO MEDIAN (34) BRIDGE SKEW: 0 DEGREES (35) BRIDGE FLARE: NO FLARE (520) MIN VERTICAL CLEARANCE OVER RD: NOR ARALIROAD NOT A HIGHWAY OR RAILROAD (54) VERT UNDERCLR: NOT A HIGHWAY OR RAILROAD (55b) MIN HORZ UNDERCLR: NOT APPLICABLE (38) NAV CONTROL: NOT APPLICABLE (39) NAVIGATION VERTICAL CLEARANCE: NOT APPLICABLE (39) NAV CONTROL: NOT APPLICABLE (30) MIN VERTICAL CLEARANCE: NOT APPLICABLE (34) BRIDGE FLARE:	C) TYPE PROTECTION: EPOXY COATED REINFORCING	
(27) YEAR THE BRIDGE WAS BOLLT: 2003 (106) YEAR THE BRIDGE WAS REHABILITATED: NA (42a) SERVICE ON BRIDGE: WIGHT POSTING (3 OR MORE AXLES): ALL LEGAL LOAD (42b) SERVICE ON BRIDGE: WATERWAY (42b) NUMBER OF LANES CARRIED BY BRIDGE: 2 (67) STRUCTURAL EVALUATION: (68) DECK GEOMETRY: (48) MAXIMUM SPAN LENGTH: 16.1 FT (49) TOTAL BRIDGE LENGTH: 34.4 FT (50b) RIGHT SIDEWALK WIDTH: 0.0 FT (50b) RIGHT SIDEWALK WIDTH: 0.0 FT (51) BRIDGE CURB TO CURB WIDTH: 25.6 FT (52) APPROACH ROADWAY (W SHLDS) WIDTH: 25.9 FT (53) BRIDGE FLARE: NO FLARE (520) MIN VERTICAL CLEARANCE ON ROADWAY: 25.6 FT (520) MIN VERTICAL CLEARANCE OVER RD: NO FLARE (520) MIN VERTICAL CLEARANCE ON ROADWAY: 25.6 FT (540) WIN VERTICAL CLEARANCE ON ROADWAY: 25.6 FT (520) MIN VERTICAL CLEARANCE ON ROADWAY: 25.6 FT (520) MIN VERTICAL CLEARANCE ON ROADWAY: 25.6 FT (541) WIN VERTICAL CLEARANCE ON ROADWAY: 25.6 FT (542) MIN VERTICAL UNDERCLR: NOT A HIGHWAY OR RAILROAD (544) VERT UNDERCLR: NOT A H	AGE AND SERVICE	
(106) YEAR THE BRIDGE WAS REHABILITATED: N/A (42a) SERVICE ON BRIDGE: HIGHWAY (42b) UNDER BRIDGE: WATERWAY (28b) NUMBER OF LANES CARRIED BY BRIDGE: 0 (28b) NUMBER OF LANES CARRIED BY BRIDGE: 0 (48) MAXIMUM SPAN LENGTH: 16.1 FT (49) TOTAL BRIDGE LENGTH: 16.1 FT (50a) LEFT SIDEWALK WIDTH: 0.0 FT (50b) RIGHT SIDEWALK WIDTH: 0.0 FT (51) BRIDGE OUT TO OUT WIDTH: 25.6 FT (52) BRIDGE FLARE: NO AESTRUCTION (34) BRIDGE FLARE: NO A HIGHWAY OR RAILROAD (52) WIN VERTICAL CLEARANCE ON ROADWAY: 25.6 FT (54b) MIN VERTICAL CLEARANCE: NOT A HIGHWAY OR RAILROAD (55b) MIN VERTICAL UNDERCLR: NOT A HIGHWAY OR RAILROAD (55b) MIN VERTICAL CLEARANCE: NOT APPLICABLE (38) NAVIGATION VERTICAL CLEARANCE: NOT APPLICABLE (39) NAVIGATION VERTICAL CLEARANCE: NOT APPLICABLE (39) NAVIGATION VERTICAL CLEARANCE: NOT APPLICABLE (30) NAVIGATION VERTICAL CLEARANCE: NOT APPLICABLE (30) NAVIGATION VERTICAL CLEARANCE: NOT APPLICABLE (30) NAVIGATION VERTICAL CLEARANCE: NOT APPLICABLE	(27) YEAR THE BRIDGE WAS BUILT: 2003	, ,
(42a) SERVICE ON BRIDGE: HIGHWAY (42b) UNDER BRIDGE: WATERWAY (42b) UNDER DATA (41) WT POSTING STATUS: (42b) UNDER DOF LANES CARRIED BY BRIDGE: 2 (28a) NUMBER OF LANES UNDER THE BRIDGE: 0 (43) MAXIMUM SPAN LENGTH: 16.1 FT (44) MAXIMUM SPAN LENGTH: 16.1 FT (49) TOTAL BRIDGE LENGTH: 34.4 FT (50b) RIGHT SIDEWALK WIDTH: 0.0 FT (50b) RIGHT SIDEWALK WIDTH: 0.0 FT (51) BRIDGE CURB TO CURB WIDTH: 25.6 FT (52) APPROACH ROADWAY (W/ SHLDS) WIDTH: 25.9 FT (75) TYPE OF WORK: NOT APPLICABLE (76) LENGTH OF BRIDGE IMPROVEMENTS (76) LENGTH OF BRIDGE IMPROVEMENT: (33) BRIDGE FLARE: NO MEDIAN (47) MIN HORIZONTAL CLEARANCE OVER RD: NO RESTRICTION (47) MIN HORIZONTAL CLEARANCE ON ROADWAY: 25.6 FT (54a) VERT UNDERCLAR INCE: NOT A HIGHWAY OR RAILROAD (55b) MIN HORZ UNDERCLR: NOT APPLICABLE (54b) MIN VERTICAL UNDERCLEARANCE: NOT APPLICABLE (56b) MIN HORZ UNDERCLR: NOT APPLICABLE (56b) MIN HORZ UNDERCLR: NOT APPLICABLE (56b) MIN HORZ UNDERCLR:	(106) YEAR THE BRIDGE WAS REHABILITATED: N/A	, ,
(42b) UNUBER BRIDGE: WATERWAY (28a) NUMBER OF LANES CARRIED BY BRIDGE: 2 (28b) NUMBER OF LANES UNDER THE BRIDGE: 0 (28b) NUMBER OF LANES UNDER THE BRIDGE: 0 (48) MAXIMUM SPAN LENGTH: 16.1 FT (49) TOTAL BRIDGE LENGTH: 34.4 FT (50a) LEFT SIDEWALK WIDTH: 0.0 FT (50b) RIGHT SIDEWALK WIDTH: 0.0 FT (51) BRIDGE CURB TO CURB WIDTH: 25.6 FT (52) BRIDGE FLARE: NO MEDIAN (33) BRIDGE FLARE: NO FLARE (34) BRIDGE SKEW: 0 DEGREES (35) BRIDGE FLARE: NO FLARE (520) MIN VERTICAL CLEARANCE OVER RD: NO RESTRICTION (47) MIN HORIZONTAL CLEARANCE OVER RD: NO A FLARE (54b) MIN VERTICAL UNDERCLERANCE: NOT A PHICABLE (55b) MIN HORZ UNDERCLR: NOT APHICABLE (54b) MIN VERTICAL UNDERCLERANCE: NOT APHICABLE (38) NAV CONTROL: NOT APHICABLE (38) NAV CONTROL: NOT APHICABLE (39) NAVIGATION VERTICAL CLEARANCE: NOT APHICABLE (64) MIN HORZ UNDERCLERANCE: NOT APHICABLE (65b) MIN HORZ UNDERCLERANCE: NOT APHICABLE ((42a) SERVICE ON BRIDGE: HIGHWAY	
(283) NUMBER OF LANES CARRIED BY BRIDGE: 2 (28b) NUMBER OF LANES UNDER THE BRIDGE: 0 (28b) NUMBER OF LANES UNDER THE BRIDGE: 0 (48) MAXIMUM SPAN LENGTH: 16.1 FT (49) TOTAL BRIDGE LENGTH: 34.4 FT (50a) LEFT SIDEWALK WIDTH: 0.0 FT (50b) RIGHT SIDEWALK WIDTH: 0.0 FT (51) BRIDGE CURB TO CURB WIDTH: 25.6 FT (32) APPROACH ROADWAY (W/ SHLDS) WIDTH: 25.6 FT (520) MIN VERTICAL CLEARANCE OVER RD: NO REJAR (541) WINTICAL CLEARANCE OVER RD: NO FLIARE: (542) VERTICAL CLEARANCE OVER RD: NO RESTRICTION (543) VERT UNDERCLR: NOT A HIGHWAY OR RAILROAD (544) VERT UNDERCLR: NOT A HIGHWAY OR RAILROAD (545) MIN VERTICAL CUDERCLR: NOT A HIGHWAY OR RAILROAD (546) MIN HORZ UNDERCLR: NOT A HIGHWAY OR RAILROAD (543) NAV CONTROL: NOT A APPLICABLE (543) NAV CONTROL: NO AVIGATION CONTROL (38) NAV CONTROL: NOT A APPLICABLE (39) NAVIGATION VERTICAL CLEARANCE: NOT APPLICABLE (30) NAVIGATION VERTICAL CLEARANCE: NOT APPLICABLE (31) REQULAR INSPECTION DATA (93b) DATE OF LAST REGULENCY (MONTHS	(42b) UNDER BRIDGE: WATERWAY	
(48) MAXIMUM SPAN LENGTH: 16.1 FT (48) MAXIMUM SPAN LENGTH: 16.1 FT (49) TOTAL BRIDGE LENGTH: 34.4 FT (50a) LEFT SIDEWALK WIDTH: 0.0 FT (50b) RIGHT SIDEWALK WIDTH: 0.0 FT (51) BRIDGE CURB TO CURB WIDTH: 25.6 FT (32) APPROACH ROADWAY (W/ SHLDS) WIDTH: 25.9 FT (33) BRIDGE MEDIAN: NO MEDIAN (34) BRIDGE FLARE: NO MEDIAN (35) BRIDGE FLARE: NO FLARE (542) VERT UNDERCLR: NOT A HIGHWAY OR RAILROAD (543) VERT UNDERCLR: NOT A HIGHWAY OR RAILROAD (544) VERT UNDERCLR: NOT A HIGHWAY OR RAILROAD (556) MIN HORZ UNDERCLR: NOT A HIGHWAY OR RAILROAD (543) NAV CONTROL: NOT APPLICABLE (38) NAV CONTROL: NOT APPLICABLE (38) NAV CONTROL: NOT APPLICABLE (39) NAVIGATION VERTICAL CLEARANCE:: NOT APPLICABLE (39) NAVIGATION VERTICAL CLEARANCE: NOT APPLICABLE (30) NAVIGATION VERTICAL CLEARANCE: NOT APPLICABLE (31) REGULAR INSPECTION FREQUENCY (MONTHS): 2 (34) NAV CONTROL: NOT APPLICABLE (35) MIN HORZ UNDERCLR ON RIGHT: NOT APPLICABLE <th>(28a) NUMBER OF LANES CARRIED BY BRIDGE: 2</th> <th></th>	(28a) NUMBER OF LANES CARRIED BY BRIDGE: 2	
Geome TRIC DATA 16.1 FT (48) MAXIMUM SPAN LENGTH: 16.1 FT (49) TOTAL BRIDGE LENGTH: 34.4 FT (49) TOTAL BRIDGE LENGTH: 34.4 FT (50a) LEFT SIDEWALK WIDTH: 0.0 FT (50b) RIGHT SIDEWALK WIDTH: 0.0 FT (50c) RIGHT SIDEWALK WIDTH: 25.6 FT (52) BRIDGE OUT TO OUT WIDTH: 31.5 FT (52) BRIDGE MEDIAN: NO MEDIAN (33) BRIDGE MEDIAN: NO MEDIAN (34) BRIDGE SKEW: 0 DEGREES (550) MIN VERTICAL CLEARANCE ON ROADWAY: 25.6 FT (540) WIN VERTICAL CLEARANCE ON ROADWAY: 25.6 FT (541) MIN VERTICAL UNDERCLER: NOT A HIGHWAY OR RAILROAD (542) MIN VERTICAL UNDERCLER: NOT A HIGHWAY OR RAILROAD (543) MIN HORZ UNDERCLR: NOT APPLICABLE (544) MIN VERTICAL UNDERCLR: NOT APPLICABLE (56) MIN HORZ UNDERCLR ON RIGHT: NOT APPLICABLE (38) RAV CONTROL: NOT APPLICABLE (39) NAVIGATION VERTICAL CLEARANCE: NOT APPLICABLE (39) NAVIGATION VERTICAL CLEARANCE: NOT APPLICABLE (30) NAVIGATION VERTICAL CLEARANCE: NOT APPLICABLE (310) NAVIGATION VERTICAL CLEARANCE:	(28b) NUMBER OF LANES UNDER THE BRIDGE: 0	
(48) MAXIMUM SPAN LENGTH: 16.1 FT (49) TOTAL BRIDGE LENGTH: 34.4 FT (49) TOTAL BRIDGE LENGTH: 0.0 FT (50a) LEFT SIDEWALK WIDTH: 0.0 FT (51) BRIDGE CURB TO CURB WIDTH: 25.6 FT (32) APPROACH ROADWAY (W/ SHLDS) WIDTH: 25.9 FT (32) APPROACH ROADWAY (W/ SHLDS) WIDTH: 25.9 FT (33) BRIDGE MEDIAN: NO MEDIAN (34) BRIDGE SKEW: 0 DEGREES (35) BRIDGE FLARE: NO FLARE (520) MIN VERTICAL CLEARANCE OVER RD: NO RESTRICTION (47) MIN HORIZONTAL CLEARANCE OVER RD: NO RESTRICTION (54b) MIN VERTICAL UNDERCLER: NOT A HIGHWAY OR RAILROAD (54b) MIN VERTICAL UNDERCLER: NOT A HIGHWAY OR RAILROAD (54b) MIN VERTICAL UNDERCLER NOT A HIGHWAY OR RAILROAD (90) DATE OF LAST REGULAR INSPECTION TARES (54b) MIN VERTICAL UNDERCLER NOT A HIGHWAY OR RAILROAD (91) REGULAR INSPECTION FREQUENCY (MONTHS): (55b) MIN HORZ UNDERCLR ON LEFT: NOT APPLICABLE (56b) MIN HORZ UNDERCLR ON LEFT: NOT APPLICABLE (38) NAV CONTROL: NOT APPLICABLE (39) NAVIGATION VERTICAL CLEARANCE: NOT APPLICABLE (39) NAVIGATION VERTICAL CLEARANCE: NOT APPLICABLE	GEOMETRIC DATA	
(49) TOTAL BRIDGE LENGTH: 34.4 FT (50a) LEFT SIDEWALK WIDTH: 0.0 FT (50b) RIGHT SIDEWALK WIDTH: 0.0 FT (51) BRIDGE CURB TO CURB WIDTH: 25.6 FT (32) APPROACH ROADWAY (W/ SHLDS) WIDTH: 25.9 FT (33) BRIDGE MEDIAN: 0 DEGREES (34) BRIDGE SKEW: 0 DEGREES (35) BRIDGE FLARE: NO FLARE (520) MIN VERTICAL CLEARANCE OVER RD: NO RESTRICTION (47) MIN HORIZONTAL CLEARANCE ON ROADWAY: 25.6 FT (540) MIN VERTICAL UNDERCLR: NOT A HIGHWAY OR RAILROAD (540) MIN VERTICAL UNDERCLR: NOT A HIGHWAY OR RAILROAD (55b) MIN HORZ UNDERCLR: NOT A HIGHWAY OR RAILROAD (56b) MIN HORZ UNDERCLR: NOT APPLICABLE (56b) MIN HORZ UNDERCLR: NOT APPLICABLE (56b) MIN HORZ UNDERCLR ON LEFT: NOT APPLICABLE (38) NAV CONTROL: NOT APPLICABLE (39) NAVIGATION VERTICAL CLEARANCE: NOT APPLICABLE (39) NAVIGATION VERTICAL CLEARANCE: NOT APPLICABLE (30) NAVIGATION VERTICAL CLEARANCE: NOT APPLICABLE (30) NAVIGATION VERTICAL CLEARANCE: NOT APPLICABLE (31) NAVIGATION VERTICAL CLEARANCE: NA	(48) MAXIMUM SPAN LENGTH: 16.1 FT	
(50a) LEFT SIDEWALK WIDTH: 0.0 FT (50b) RIGHT SIDEWALK WIDTH: 0.0 FT (50b) RIGHT SIDEWALK WIDTH: 25.6 FT (52) BRIDGE OUT TO OUT WIDTH: 25.6 FT (32) APPROACH ROADWAY (W/ SHLDS) WIDTH: 25.9 FT (33) BRIDGE MEDIAN: NO MEDIAN (34) BRIDGE SKEW: 0 DEGREES (35) BRIDGE FLARE: NO RESTRICTION (47) MIN HORIZONTAL CLEARANCE OVER RD: NO RESTRICTION (54a) VERT UNDERCLR: NOT A HIGHWAY OR RAILROAD (54b) MIN VERTICAL UNDERCLEARANCE: NOT APPLICABLE (55b) MIN HORZ UNDERCLR: NOT A HIGHWAY OR RAILROAD (56b) MIN HORZ UNDERCLR: NOT A HIGHWAY OR RAILROAD (56b) MIN HORZ UNDERCLR: NOT APPLICABLE (38) NAV CONTROL: NO NAVIGATION CONTROL (38) NAV CONTROL: NO NAVIGATION CONTROL (39) NAVIGATION VERTICAL CLEARANCE: N/A (116) LIFT BRIDGE VERT CLEARANCE: N/A (117) WOROTION UPATACICAL CLEARANCE: <td< th=""><th></th><th></th></td<>		
(50b) RIGHT SIDEWALK WIDTH: 0.0 FT (51) BRIDGE CURB TO CURB WIDTH: 25.6 FT (52) BRIDGE OUT TO OUT WIDTH: 31.5 FT (32) APPROACH ROADWAY (W/ SHLDS) WIDTH: 25.9 FT (33) BRIDGE MEDIAN: NO MEDIAN (34) BRIDGE SKEW: 0 DEGREES (35) BRIDGE FLARE: NO FLARE (520) MIN VERTICAL CLEARANCE OVER RD: NO RESTRICTION (47) MIN HORIZONTAL CLEARANCE ON ROADWAY: 25.6 FT (54a) VERT UNDERCLR: NOT A HIGHWAY OR RAILROAD (55b) MIN VERTICAL UNDERCLER: NOT A HIGHWAY OR RAILROAD (55b) MIN HORZ UNDERCLR ON RIGHT: NOT APPLICABLE (56) MIN HORZ UNDERCLR ON RIGHT: NOT APPLICABLE (38) NAV CONTROL: NO NAVIGATION DATA (39) NAVIGATION VERTICAL CLEARANCE: NOT APPLICABLE (30) NAVIGATION VERTICAL CLEARANCE: N/A (110) LIFT BRIDGE VERT CLEARANCE: N/A (111) SUPPORTICAL CLEARANCE: N/A (111) VERTICAL CLEARANCE: N/A (111)	(50a) LEFT SIDEWALK WIDTH: 0.0 FT	
(51) BRIDGE CURB TO CURB WIDTH: 25.6 FT (52) BRIDGE OUT TO OUT WIDTH: 31.5 FT (32) APPROACH ROADWAY (W/ SHLDS) WIDTH: 25.9 FT (33) BRIDGE MEDIAN: NO MEDIAN (34) BRIDGE SKEW: 0 DEGREES (35) BRIDGE FLARE: NO FLARE (520) MIN VERTICAL CLEARANCE OVER RD: NO RESTRICTION (47) MIN HORIZONTAL CLEARANCE ON ROADWAY: 25.6 FT (54a) VERT UNDERCLR: NOT A HIGHWAY OR RAILROAD (54b) MIN VERTICAL UNDERCLRARANCE: NOT A PHILCABLE (55b) MIN HORZ UNDERCLR ON RIGHT: NOT APPLICABLE (56) MIN HORZ UNDERCLR ON RIGHT: NOT APPLICABLE (58) NAV CONTROL: NO NAVIGATION DATA (38) NAV CONTROL: NO NAVIGATION CONTROL (39) NAVIGATION VERTICAL CLEARANCE:: N/A (116) LIFT BRIDGE VERT CLEARANCE:: N/A	(50b) RIGHT SIDEWALK WIDTH: 0.0 FT	
(32) BRIDGE OUT TO OUT WIDTH. 31.5 FT (32) APPROACH ROADWAY (W/ SHLDS) WIDTH: 25.9 FT (33) BRIDGE MEDIAN: NO MEDIAN (34) BRIDGE SKEW: 0 DEGREES (35) BRIDGE FLARE: NO FLARE (520) MIN VERTICAL CLEARANCE OVER RD: NO RESTRICTION (47) MIN HORIZONTAL CLEARANCE ON ROADWAY: 25.6 FT (54a) VERT UNDERCLR: NOT A HIGHWAY OR RAILROAD (54b) MIN VERTICAL UNDERCLEARANCE: NOT A APPLICABLE (55b) MIN HORZ UNDERCLR: NOT A HIGHWAY OR RAILROAD (55b) MIN HORZ UNDERCLR ON RIGHT: NOT APPLICABLE (56b) MIN HORZ UNDERCLR ON LEFT: NOT APPLICABLE (56b) MIN HORZ UNDERCLR ON LEFT: NOT APPLICABLE (58) NAV CONTROL: NO NAVIGATION CONTROL (38) NAV CONTROL: NO NAVIGATION CONTROL (39) NAVIGATION VERTICAL CLEARANCE: N/A (116) LIFT BRIDGE VERT CLEARANCE: N/A PRODUCED PURSUANT TO (140) NAVIGATION VERTICAL CLEARANCE: N/A	(51) BRIDGE CURB TO CURB WIDTH: 25.6 FT	
(32) APPROACTINOADWAT (W. SHEDS) WIDTL. 23.5 PT (33) BRIDGE MEDIAN: NO MEDIAN (34) BRIDGE SKEW: 0 DEGREES (35) BRIDGE FLARE: NO FLARE (36) DMIN VERTICAL CLEARANCE OVER RD: NO RESTRICTION (47) MIN HORIZONTAL CLEARANCE ON ROADWAY: 25.6 FT (54b) MIN VERTICAL UNDERCLR: NOT A HIGHWAY OR RAILROAD (54b) MIN VERTICAL UNDERCLR: NOT A HIGHWAY OR RAILROAD (55b) MIN HORZ UNDERCLR: NOT A HIGHWAY OR RAILROAD (55b) MIN HORZ UNDERCLR: NOT A PHILCABLE (56) MIN HORZ UNDERCLR ON RIGHT: NOT APPLICABLE (56) MIN HORZ UNDERCLR ON LEFT: NOT APPLICABLE (38) NAV CONTROL: NO NAVIGATION CONTROL (39) NAVIGATION VERTICAL CLEARANCE: N/A (116) LIFT BRIDGE VERT CLEARANCE: N/A	(52) BRIDGE OUT TO OUT WIDTH: 31.5 FT	RECOMMENDED IMPROVEMENTS
(33) BRIDGE MEDIAN. 0 DEGREES (34) BRIDGE SKEW: 0 DEGREES (35) BRIDGE FLARE: NO FLARE (520) MIN VERTICAL CLEARANCE OVER RD: NO RESTRICTION (47) MIN HORIZONTAL CLEARANCE ON ROADWAY: 25.6 FT (54) VERT UNDERCLR: NOT A HIGHWAY OR RAILROAD (54b) MIN VERTICAL UNDERCLR: NOT A HIGHWAY OR RAILROAD (55a) HORZ UNDERCLR: NOT A HIGHWAY OR RAILROAD (55b) MIN HORZ UNDERCLR ON RIGHT: NOT APPLICABLE (56) MIN HORZ UNDERCLR ON RIGHT: NOT APPLICABLE (56) MIN HORZ UNDERCLR ON LEFT: NOT APPLICABLE (56) MIN HORZ UNDERCLR ON LEFT: NOT APPLICABLE (93b) DATE OF LAST UNDERWATER INSP (MO/YR): N/ (38) NAV CONTROL: NO NAVIGATION CONTROL (39) NAVIGATION VERTICAL CLEARANCE: N/A (116) LIFT BRIDGE VERT CLEARANCE: N/A (116) LIFT BRIDGE VERT CLEARANCE: N/A (140) NAVIGATION UODERCE N/A	(32) APPROACH ROADWAY (W/ SHLDS) WIDTH: 25.9 FT	(75) TYPE OF WORK: NOT APPLICABLE
 (34) BRIDGE SREW. (35) BRIDGE FLARE: (35) BRIDGE FLARE: (36) MIN VERTICAL CLEARANCE OVER RD: (47) MIN HORIZONTAL CLEARANCE ON ROADWAY: (54a) VERT UNDERCLR: (54a) VERT UNDERCLR: (55a) HORZ UNDERCLR: (55b) MIN HORZ UNDERCLR ON RIGHT: (56b) MIN HORZ UNDERCLR ON LEFT: (57b) MIN HORZ UNDERCLR ON LEFT: (56b) MIN HORZ UNDERCLR ON LEFT: (57c) MAVIGATION DATA (38) NAV CONTROL: (38) NAV CONTROL: (39) NAVIGATION VERTICAL CLEARANCE: (30) NAVIGATION VERTICAL CLEARANCE: (31) NAVIGATION VERTICAL CLEARANCE: (32) NAVIGATION VERTICAL CLEARANCE: (33) NAV CONTROL: (34) NAVICATION LIOPZ OLEARANCE: (35) NAVICATION HORZ OLEARANCE: (36) NAVICATION HORZ OLEARANCE: (37) YEAR OF IMPROVEMENT COST: (38) NAV CONTROL: (39) NAVIGATION VERTICAL CLEARANCE: (30) NAVIGATION VERTICAL CLEARANCE: (316) LIFT BRIDGE VERT CLEARANCE: (32) NAVICATION HORZ OLEARANCE: (33) NAVICATION HORZ OLEARANCE: (34) NAVICATION HORZ OLEARANCE: (35) NAVICATION HORZ OLEARANCE: (36) NAVICATION HORZ OLEARANCE: (37) NAVIGATION VERTICAL CLEARANCE: (38) NAV CONTROL: (39) NAVIGATION VERTICAL CLEARANCE: (31) NAVIGATION VERTICAL CLEARANCE: (32) NAVIGATION VERTICAL CLEARANCE: (33) NAVIGATION VERTICAL CLEARANCE: (34) NAVICATION HORZ OLEARANCE: (35) NAVICATION HORZ OLEARANCE: (36) NAVIGATION VERTICAL CLEARANCE: (37) NAVIGATION VERTICAL CLEARANCE: (38) NAV CONTROL: (39) NAVIGATION VERTICAL CLEARANCE: (31) NAVIGATION VERTICAL CLEARANCE: (32) NAVIGATION VERTICAL CLEARANCE: (33) NAVIGATION VERTICAL CLEARANCE: (34) NAVIGATION VERT	(33) BRIDGE MEDIAN: NO MEDIAN	
 (35) BINDGETEARE. (35) BINDGETEARE. (36) BINDGETEARE. (37) MIN VERTICAL CLEARANCE OVER RD: NO RESTRICTION (47) MIN HORIZONTAL CLEARANCE ON ROADWAY: 25.6 FT (54a) VERT UNDERCLR: NOT A HIGHWAY OR RAILROAD (54b) MIN VERTICAL UNDERCLEARANCE: NOT APPLICABLE (55a) HORZ UNDERCLR: NOT A HIGHWAY OR RAILROAD (55b) MIN HORZ UNDERCLR ON RIGHT: NOT APPLICABLE (56) MIN HORZ UNDERCLR ON LEFT: NOT APPLICABLE (56) MIN HORZ UNDERCLR ON LEFT: NOT APPLICABLE (56) MIN HORZ UNDERCLR ON LEFT: NOT APPLICABLE (57) MAVIGATION DATA (38) NAV CONTROL: NO NAVIGATION CONTROL (39) NAVIGATION VERTICAL CLEARANCE: N/A (116) LIFT BRIDGE VERT CLEARANCE: N/A (116) LIFT BRIDGE VERT CLEARANCE: N/A 	(34) BRIDGE SKEW: 0 DEGREES	
 (320) MIN VERTICAL CLEARANCE OVER RD. NO RESTRICTION (47) MIN HORIZONTAL CLEARANCE OVER RD. NO RESTRICTION (47) MIN HORIZONTAL CLEARANCE OVER RD. NO RESTRICTION (47) MIN HORIZONTAL CLEARANCE ON ROADWAY: 25.6 FT (54a) VERT UNDERCLR: NOT A HIGHWAY OR RAILROAD (55a) HORZ UNDERCLR ON RIGHT: NOT APPLICABLE (55b) MIN HORZ UNDERCLR ON RIGHT: NOT APPLICABLE (56) MIN HORZ UNDERCLR ON LEFT: NOT APPLICABLE (56) MIN HORZ UNDERCLR ON LEFT: NOT APPLICABLE (56) MIN HORZ UNDERCLR ON LEFT: NOT APPLICABLE (57) YEAR OF IMPROVEMENT COST ESTIMATE: (97) YEAR OF IMPROVEMENT COST ESTIMATE: (90) DATE OF LAST REGULAR INSPECTION: 1/9/202 (91) REGULAR INSPECTION FREQUENCY (MONTHS): (92b) UNDERWATER INSP FREQUENCY (MONTHS): (92c) SPECIAL INSP FREQUENCY (MONTHS): 	(35) BRIDGE FLARE: NO FLARE	
(47) MINTIONZONTAL OLLANANCE ON ROADWALL 23.0 PT (54a) VERT UNDERCLR: NOT A HIGHWAY OR RAILROAD (54b) MIN VERTICAL UNDERCLEARANCE: NOT APPLICABLE (55a) HORZ UNDERCLR: NOT A HIGHWAY OR RAILROAD (55b) MIN HORZ UNDERCLR ON RIGHT: NOT APPLICABLE (56) MIN HORZ UNDERCLR ON LEFT: NOT APPLICABLE (56) MIN HORZ UNDERCLR ON LEFT: NOT APPLICABLE (57) NAVIGATION DATA (92b) UNDERWATER INSP FREQUENCY (MONTHS): (38) NAV CONTROL: NO NAVIGATION CONTROL (39) NAVIGATION VERTICAL CLEARANCE: N/A (116) LIFT BRIDGE VERT CLEARANCE: N/A (40) NAVIGATION WORT CLEARANCE: N/A	(520) MIN VERTICAL CLEARANCE OVER RD: NO RESTRICTION	
(54b) MIN VERTICAL UNDERCLEARANCE: NOT APPLICABLE (90) DATE OF LAST REGULAR INSPECTION: 1/9/202 (55a) HORZ UNDERCLR: NOT A HIGHWAY OR RAILROAD (91) REGULAR INSPECTION FREQUENCY (MONTHS): 2 (55b) MIN HORZ UNDERCLR ON RIGHT: NOT APPLICABLE (93b) DATE OF LAST REGULAR INSPECTION FREQUENCY (MONTHS): 2 (56) MIN HORZ UNDERCLR ON LEFT: NOT APPLICABLE (93b) DATE OF LAST UNDERWATER INSP (MO/YR): N/ (38) NAV CONTROL: NO NAVIGATION CONTROL (93c) DATE OF SPECIAL INSPECTION (MO/YR): N/ (38) NAV CONTROL: NO NAVIGATION CONTROL (92c) SPECIAL INSP FREQUENCY (MONTHS): N/ (39) NAVIGATION VERTICAL CLEARANCE: N/A PRODUCED PURSUANT TO PUBLIC RECORDS REQUEST	(47) MIN HORIZONTAL CLEARANCE ON ROADWAY: 25.6 FT	(97) YEAR OF IMPROVEMENT COST ESTIMATE:
(55a) HORZ UNDERCLR: NOT A HIGHWAY OR RAILROAD (91) REGULAR INSPECTION FREQUENCY (MONTHS): 2 (55b) MIN HORZ UNDERCLR ON RIGHT: NOT APPLICABLE (93b) DATE OF LAST UNDERWATER INSP (MO/YR): N/ (56) MIN HORZ UNDERCLR ON LEFT: NOT APPLICABLE (92b) UNDERWATER INSP FREQUENCY (MONTHS): N/ (38) NAV CONTROL: NO NAVIGATION CONTROL (92c) SPECIAL INSP FREQUENCY (MONTHS): N/ (39) NAVIGATION VERTICAL CLEARANCE: N/A (92c) SPECIAL INSP FREQUENCY (MONTHS): N/ (116) LIFT BRIDGE VERT CLEARANCE: N/A N/A PRODUCED PURSUANT TO PUBLIC RECORDS REQUEST	(54a) VERT UNDERCLR: NOT A HIGHWAY OR RAILROAD	INSPECTION DATES
(55b) MIN HORZ UNDERCLR ON RIGHT: NOT APPLICABLE (93b) DATE OF LAST UNDERWATER INSP (MO/YR): N/ (56) MIN HORZ UNDERCLR ON LEFT: NOT APPLICABLE (93b) DATE OF LAST UNDERWATER INSP (MO/YR): N/ (38) NAV CONTROL: NO NAVIGATION CONTROL (93c) DATE OF SPECIAL INSP FREQUENCY (MONTHS): N/ (39) NAVIGATION VERTICAL CLEARANCE: N/A (116) LIFT BRIDGE VERT CLEARANCE: N/A (40) NAVIGATION WORZ OF FADANCE: N/A N/A	(54b) MIN VERTICAL UNDERCLEARANCE: NOT APPLICABLE	(90) DATE OF LAST REGULAR INSPECTION: 1/9/2020
(56) MIN HORZ UNDERCLR ON LEFT: NOT APPLICABLE (92b) UNDERWATER INSP FREQUENCY (MONTHS): (38) NAV CONTROL: NO NAVIGATION CONTROL (92c) DATE OF SPECIAL INSPECTION (MO/YR): N/ (39) NAVIGATION VERTICAL CLEARANCE: N/A (116) LIFT BRIDGE VERT CLEARANCE: N/A (40) NAVIGATION UODZ CLEADANCE: N/A PRODUCED PURSUANT TO PUBLIC RECORDS REQUEST	(55a) HORZ UNDERCLR: NOT A HIGHWAY OR RAILROAD	(91) REGULAR INSPECTION FREQUENCY (MONTHS): 24
NAVIGATION DATA (93c) DATE OF SPECIAL INSPECTION (MO/YR): N/ (38) NAV CONTROL: NO NAVIGATION CONTROL (93c) DATE OF SPECIAL INSPECTION (MO/YR): N/ (39) NAVIGATION VERTICAL CLEARANCE: N/A (116) LIFT BRIDGE VERT CLEARANCE: N/A (116) LIFT BRIDGE VERT CLEARANCE: N/A PRODUCED PURSUANT TO PUBLIC RECORDS REQUEST	(55b) MIN HORZ UNDERCLR ON RIGHT: NOT APPLICABLE	(93b) DATE OF LAST UNDERWATER INSP (MO/YR): N/A
(38) NAV CONTROL: NO NAVIGATION CONTROL (92c) SPECIAL INSP FREQUENCY (MONTHS): (39) NAVIGATION VERTICAL CLEARANCE: N/A (116) LIFT BRIDGE VERT CLEARANCE: N/A (40) NAVIGATION UODZ CLEADANCE: N/A	(56) MIN HORZ UNDERCLR ON LEFT: NOT APPLICABLE	(92b) UNDERWATER INSP FREQUENCY (MONTHS): N
(39) NAVIGATION VERTICAL CLEARANCE: N/A (116) LIFT BRIDGE VERT CLEARANCE: N/A PRODUCED PURSUANT TO PUBLIC RECORDS REQUEST	NAVIGATION DATA	(93c) DATE OF SPECIAL INSPECTION (MO/YR): N/A
(116) LIFT BRIDGE VERT CLEARANCE: N/A PRODUCED PURSUANT TO (110) NAMICATION HORZ OF FARANCE: N/A PUBLIC RECORDS REQUEST	(38) NAV CONTROL: NO NAVIGATION CONTROL	(92c) SPECIAL INSP FREQUENCY (MONTHS): N
(116) LIFT BRIDGE VERT CLEARANCE: N/A PUBLIC RECORDS REQUEST	(39) NAVIGATION VERTICAL CLEARANCE: N/A	
	(116) LIFT BRIDGE VERT CLEARANCE: N/A	
	(40) NAVIGATION HORZ CLEARANCE: N/A	
PUBLICATION DATE and its production pursuant to a public		

This document is covered by 23 USC §40 and its production pursuant to a public document records request does not waive the provisions of §409

NATIONAL BRIDGE INVENTOR TENNESSEE INVENTORY AND APPRAIS	TNN
BRIDGE ID NUMBER: 490A1510003	COUNTY: LAUDERDALE
BRIDGE OWNER: LAUDERDALE COUNTY	ROUTE: 0A151
FIPS CODE: 00000	SPECIAL CASE: 0
ROAD NAME: CHAMBERS CREEK RD.	COUNTY SEQUENCE: 1
CROSSING: CHAMBERS BRANCH	LOG MILE: 0.64
LOCATION: 1 MI. W. OF SR3	SUFFICIENCY RATING: 96.0
IDENTIFICATION	CLASSIFICATION
(16a,b) LATITUDE: N 35.93447 DEGREES	(112) MEETS NBIS BRIDGE LENGTH: YES
(17a,b) LONGITUDE: W 89.42769 DEGREES	(104) NATIONAL HIGHWAY SYSTEM: NOT A NHS ROUTE
(98a) BORDER BRIDGE STATE CODE: N/A	(26) FUNCTIONAL CLASS: LOCAL RURAL ROAD
(98b) PERCENT SHARE: N/A	(101) PARALLEL BRIDGE: NO PARALLEL BRIDGE
(99) BORDER BRIDGE NUMBER: NOT APPLICABLE	(102) TRAFFIC DIR: 2-WAY TRAFFIC
	(103) TEMPORARY BRIDGE: NOT APPLICABLE
BRIDGE TYPE AND MATERIAL	(110) NATIONAL TRUCK ROUTE: NOT ON TRUCK NETWORK
(43a) MAIN SPAN MATERIAL: CONCRETE CONTINUOUS (44a) APPR SPAN MATERIAL: NOT APPLICABLE	(37) HISTORICAL CLASS: HISTORICAL SIGNIFICANCE HAS NOT BEEN DETERMINED
(45) NUMBER OF MAIN SPANS: 3	CONDITION RATINGS
(46) NUMBER OF APPROACH SPANS: 0	(58) DECK: N
(107) TYPE OF DECK: CONCRETE CAST-IN-PLACE	(59) SUPERSTRUCTURE: N
(108) TYPE OF WEARING SURFACE AND DECK PROTECTION:	(60) SUBSTRUCTURE: N
A) TYPE OF SURFACE: MONOLITHIC CONCRETE	(61) STREAM CHANNEL AND CHANNEL PROTECTION: 5
B) TYPE MEMBRANE: NONE	(62) CULVERT CONDITION (IF APPLICABLE): 6
C) TYPE PROTECTION: EPOXY COATED REINFORCING	DESIGN LOAD AND WEIGHT POSTING
,	(31) DESIGN LOADING: HS-20-44
	WEIGHT POSTING (2 AXLE VEHICLES): ALL LEGAL LOADS
(27) YEAR THE BRIDGE WAS BUILT: 1992	WEIGHT POSTING (3 OR MORE AXLES): ALL LEGAL LOADS
(106) YEAR THE BRIDGE WAS REHABILITATED: N/A	(70) BRIDGE POSTING CODE: 5
(42a) SERVICE ON BRIDGE: HIGHWAY	(41) WT POSTING STATUS: OPEN
(42b) UNDER BRIDGE: WATERWAY	APPRAISAL
(28a) NUMBER OF LANES CARRIED BY BRIDGE: 2 (28b) NUMBER OF LANES UNDER THE BRIDGE: 0	(67) STRUCTURAL EVALUATION: 6
	(68) DECK GEOMETRY: 5
GEOMETRIC DATA	(69) UNDERCLEARANCE RATING: N
(48) MAXIMUM SPAN LENGTH: 18.0 FT	(71) WATERWAY ADEQUACY: 6
(49) TOTAL BRIDGE LENGTH: 66.9 FT	(72) APPROACH ROADWAY ALIGNMENT: 6
(50a) LEFT SIDEWALK WIDTH: 0.0 FT	(36) TRAFFIC SAFETY FEATURES: 0000
(50b) RIGHT SIDEWALK WIDTH: 0.0 FT	(113) SCOUR CONDITION RATING: 8
(51) BRIDGE CURB TO CURB WIDTH: 21.7 FT	RECOMMENDED IMPROVEMENTS
(52) BRIDGE OUT TO OUT WIDTH: 26.9 FT	(75) TYPE OF WORK: NOT APPLICABLE
(32) APPROACH ROADWAY (W/ SHLDS) WIDTH: 27.9 FT	(76) LENGTH OF BRIDGE IMPROVEMENT: N/A
(33) BRIDGE MEDIAN: NO MEDIAN	(94) BRIDGE IMPROVEMENT COST:
(34) BRIDGE SKEW: 30 DEGREES	(95) ROADWAY IMPROVEMENT COST:
(35) BRIDGE FLARE: NO FLARE	(96) TOTAL PROJECT COST:
(520) MIN VERTICAL CLEARANCE OVER RD: NO RESTRICTION	(96) YEAR OF IMPROVEMENT COST ESTIMATE:
(47) MIN HORIZONTAL CLEARANCE ON ROADWAY: 21.7 FT	
(54a) VERT UNDERCLR: NOT A HIGHWAY OR RAILROAD	
(54b) MIN VERTICAL UNDERCLEARANCE: NOT APPLICABLE	(90) DATE OF LAST REGULAR INSPECTION: 1/9/2020
(55a) HORZ UNDERCLR: NOT A HIGHWAY OR RAILROAD	(91) REGULAR INSPECTION FREQUENCY (MONTHS): 24
(55b) MIN HORZ UNDERCLR ON RIGHT: NOT APPLICABLE	(93b) DATE OF LAST UNDERWATER INSP (MO/YR): N/A
(56) MIN HORZ UNDERCLR ON LEFT: NOT APPLICABLE	(92b) UNDERWATER INSP FREQUENCY (MONTHS): N
(38) NAV CONTROL: NO NAVIGATION CONTROL	(93c) DATE OF SPECIAL INSPECTION (MO/YR): N/A (92c) SPECIAL INSP FREQUENCY (MONTHS): N
(38) NAV CONTROL: NO NAVIGATION CONTROL (39) NAVIGATION VERTICAL CLEARANCE: N/A	(92c) SPECIAL INSP_FREQUENCY (MONTHS):
(13) NAVIGATION VERTICAL CLEARANCE: N/A (116) LIFT BRIDGE VERT CLEARANCE: N/A	PRODUCED PURSUANT TO
(110) LIFT BRIDGE VERT CLEARANCE: N/A (40) NAVIGATION HORZ CLEARANCE: N/A	PUBLIC RECORDS REQUEST
	This document is covered by 23 USC §409
PUBLICATION DATE	and its production pursuant to a public document records request does not



19-Mar-20



INSPECTION DATES -

(90) DATE OF LAST REGULAR INSPECTION:	1/9/2020
(91) REGULAR INSPECTION FREQUENCY (MONTHS):	24
(93b) DATE OF LAST UNDERWATER INSP (MO/YR):	N/A
(92b) UNDERWATER INSP FREQUENCY (MONTHS):	Ν
(93c) DATE OF SPECIAL INSPECTION (MO/YR):	N/A
(92c) SPECIAL INSP FREQUENCY (MONTHS):	Ν

PRODUCED PURSUANT TO PUBLIC RECORDS REQUEST This document is covered by 23 USC §409 and its production pursuant to a public document records request does not waive the provisions of §409

N/A

N/A

N/A

BRIDGE ID NUMBER: 490A1550001 BRIDGE OWNER: LAUDERDALE COUNTY FIPS CODE: 00000 ROAD NAME: POPLAR GROVE RD. CROSSING: MILL CREEK LOCATION: 2 MI. N. OF HALLS IDENTIFICATION (16a,b) LATITUDE: Ν 35.91511 DEGREES (17a,b) LONGITUDE: w 89.39811 DEGREES (98a) BORDER BRIDGE STATE CODE: (98b) PERCENT SHARE:

(99) BORDER BRIDGE NUMBER: NOT APPLICABLE BRIDGE TYPE AND MATERIAL (43a) MAIN SPAN MATERIAL: PRESTRESSED CONCRETE CONTINUOUS (44a) APPR SPAN MATERIAL: NOT APPLICABLE (45) NUMBER OF MAIN SPANS: 3 (46) NUMBER OF APPROACH SPANS: 0 (107) TYPE OF DECK: CONCRETE PRECAST PANELS (108) TYPE OF WEARING SURFACE AND DECK PROTECTION: **MONOLITHIC CONCRETE** A) TYPE OF SURFACE: **B) TYPE MEMBRANE:** NONE **EPOXY COATED REINFORCING C) TYPE PROTECTION:** AGE AND SERVICE -(27) YEAR THE BRIDGE WAS BUILT: 1989 (106) YEAR THE BRIDGE WAS REHABILITATED: N/A (42a) SERVICE ON BRIDGE: HIGHWAY WATERWAY (42b) UNDER BRIDGE: (28a) NUMBER OF LANES CARRIED BY BRIDGE: 2 (28b) NUMBER OF LANES UNDER THE BRIDGE: 0 GEOMETRIC DATA -(48) MAXIMUM SPAN LENGTH: 40.0 FT (49) TOTAL BRIDGE LENGTH: 117.1 FT (50a) LEFT SIDEWALK WIDTH: 0.0 FT (50b) RIGHT SIDEWALK WIDTH: 00 FT

(51) BRIDGE CURB TO CURB WIDTH: 22 FT (52) BRIDGE OUT TO OUT WIDTH: 24.3 FT (32) APPROACH ROADWAY (W/ SHLDS) WIDTH: 25.9 FT (33) BRIDGE MEDIAN: NO MEDIAN (34) BRIDGE SKEW: 0 DEGREES (35) BRIDGE FLARE: **NO FLARE** (520) MIN VERTICAL CLEARANCE OVER RD: NO RESTRICTION (47) MIN HORIZONTAL CLEARANCE ON ROADWAY: 22.0 FT (54a) VERT UNDERCLR: NOT A HIGHWAY OR RAILROAD (54b) MIN VERTICAL UNDERCLEARANCE: NOT APPLICABLE (55a) HORZ UNDERCLR: NOT A HIGHWAY OR RAILROAD (55b) MIN HORZ UNDERCLR ON RIGHT: NOT APPLICABLE (56) MIN HORZ UNDERCLR ON LEFT: NOT APPLICABLE NAVIGATION DATA (38) NAV CONTROL: NO NAVIGATION CONTROL (39) NAVIGATION VERTICAL CLEARANCE: N/A (116) LIFT BRIDGE VERT CLEARANCE: N/A



COUNTY: LAUDERDALE

ROUTE: 0A155

SPECIAL CASE: 0

COUNTY SEQUENCE: 1

LOG MILE: 0.65 SUFFICIENCY RATING: 79.8

CLASSIFICATION -

(26)FUNCTIONAL CLASS:LOCAL R(101)PARALLEL BRIDGE:NO PARALI(102)TRAFFIC DIR:2-W(103)TEMPORARY BRIDGE:NOT A(110)NATIONAL TRUCK ROUTE:NOT ON TRUCH(37)HISTORICAL CLASS:HISTORICAL SIGNIFICANC NOT BEEN DETERMINED	_	
CONDITION RATINGS		
	7	
	7	
(60) SUBSTRUCTURE:	7	
(61) STREAM CHANNEL AND CHANNEL PROTECTION: (62) CULVERT CONDITION (IF APPLICABLE):	6 N	
DESIGN LOAD AND WEIGHT POSTING		
(31) DESIGN LOADING:	HS-20-44	
	GAL LOADS GAL LOADS	
WEIGHT POSTING (3 OR MORE AXLES): ALL LE (70) BRIDGE POSTING CODE: ALL LE	GAL LUADS	
(41) WT POSTING STATUS: OPEN	5	
APPRAISAL		
	-	
(67) STRUCTURAL EVALUATION: (68) DECK GEOMETRY:	7	
(69) UNDERCLEARANCE RATING:	4 N	
(71) WATERWAY ADEQUACY:	7	
(72) APPROACH ROADWAY ALIGNMENT:	8	
(36) TRAFFIC SAFETY FEATURES:	0000	
(113) SCOUR CONDITION RATING:	8	
RECOMMENDED IMPROVEMENTS		
(75) TYPE OF WORK: BRIDGE REHABILITATION		
(76) LENGTH OF BRIDGE IMPROVEMENT:	117.1 FT	
(94) BRIDGE IMPROVEMENT COST:	\$518,000.00	
(95) ROADWAY IMPROVEMENT COST:	\$52,000.00	
(96) TOTAL PROJECT COST:	\$778,000.00	
(97) YEAR OF IMPROVEMENT COST ESTIMATE:	2020	
INSPECTION DATES		
(90) DATE OF LAST REGULAR INSPECTION:	1/27/2020	
(91) REGULAR INSPECTION FREQUENCY (MONTHS):	24	
(93b) DATE OF LAST UNDERWATER INSP (MO/YR):	N/A	
(92b) UNDERWATER INSP FREQUENCY (MONTHS):	N	
(93c) DATE OF SPECIAL INSPECTION (MO/YR):	N/A	
(92c) SPECIAL INSP FREQUENCY (MONTHS):	Ν	

PRODUCED PURSUANT TO PUBLIC RECORDS REQUEST This document is covered by 23 USC §409 and its production pursuant to a public document records request does not waive the provisions of §409

PUBLICATION DATE 19-Mar-20

(40) NAVIGATION HORZ CLEARANCE:

BRIDGE ID NUMBER: 490A1950003 BRIDGE OWNER: LAUDERDALE COUNTY FIPS CODE: 00000 ROAD NAME: GUMFLAT RD. CROSSING: BRANCH LOCATION: 1 MI EAST OF SR 210 IDENTIFICATION (16a,b) LATITUDE: Ν 35.89625 DEGREES (17a,b) LONGITUDE: w 89.37828 DEGREES (98a) BORDER BRIDGE STATE CODE: N/A (98b) PERCENT SHARE: N/A (99) BORDER BRIDGE NUMBER: NOT APPLICABLE BRIDGE TYPE AND MATERIAL (43a) MAIN SPAN MATERIAL: STEEL (44a) APPR SPAN MATERIAL: NOT APPLICABLE (45) NUMBER OF MAIN SPANS: 1 (46) NUMBER OF APPROACH SPANS: 0 WOOD OR TIMBER (107) TYPE OF DECK: (108) TYPE OF WEARING SURFACE AND DECK PROTECTION: A) TYPE OF SURFACE: ASPHALT **B) TYPE MEMBRANE:** NONE NONE C) TYPE PROTECTION: — AGE AND SERVICE (27) YEAR THE BRIDGE WAS BUILT: 1975 (106) YEAR THE BRIDGE WAS REHABILITATED: N/A (42a) SERVICE ON BRIDGE: HIGHWAY WATERWAY (42b) UNDER BRIDGE: (28a) NUMBER OF LANES CARRIED BY BRIDGE: 2 (28b) NUMBER OF LANES UNDER THE BRIDGE: 0 GEOMETRIC DATA -(48) MAXIMUM SPAN LENGTH: 30.8 FT (49) TOTAL BRIDGE LENGTH: 30.8 FT (50a) LEFT SIDEWALK WIDTH: 0.0 FT (50b) RIGHT SIDEWALK WIDTH: 00 FT (51) BRIDGE CURB TO CURB WIDTH: 24.9 FT (52) BRIDGE OUT TO OUT WIDTH: 25.9 FT (32) APPROACH ROADWAY (W/ SHLDS) WIDTH: 25.9 FT (33) BRIDGE MEDIAN: NO MEDIAN (34) BRIDGE SKEW: 13 DEGREES (35) BRIDGE FLARE: **NO FLARE** (520) MIN VERTICAL CLEARANCE OVER RD: NO RESTRICTION (47) MIN HORIZONTAL CLEARANCE ON ROADWAY: 24.6 FT (54a) VERT UNDERCLR: NOT A HIGHWAY OR RAILROAD (54b) MIN VERTICAL UNDERCLEARANCE: NOT APPLICABLE (55a) HORZ UNDERCLR: NOT A HIGHWAY OR RAILROAD (55b) MIN HORZ UNDERCLR ON RIGHT: NOT APPLICABLE (56) MIN HORZ UNDERCLR ON LEFT: NOT APPLICABLE NAVIGATION DATA (38) NAV CONTROL: **NO NAVIGATION CONTROL** (39) NAVIGATION VERTICAL CLEARANCE: N/A (116) LIFT BRIDGE VERT CLEARANCE: N/A (40) NAVIGATION HORZ CLEARANCE: N/A **PUBLICATION DATE**

19-Mar-20



COUNTY: LAUDERDALE ROUTE: 0A195

- SPECIAL CASE: 0
- COUNTY SEQUENCE: 1
 - LOG MILE: 0.89
- SUFFICIENCY RATING: 54.3

CLASSIFICATION .

(112) MEETS NBIS BRIDGE LENGTH:YES(104) NATIONAL HIGHWAY SYSTEM:NOT A NHS ROUTE(26) FUNCTIONAL CLASS:LOCAL RURAL ROAD(101) PARALLEL BRIDGE:NO PARALLEL BRIDGE(102) TRAFFIC DIR:2-WAY TRAFFIC(103) TEMPORARY BRIDGE:NOT A PPLICABLE(110) NATIONAL TRUCK ROUTE:NOT ON TRUCK NETWORK(37) HISTORICAL CLASS:HISTORICAL SIGNIFICANCE HAS NOT BEEN DETERMINED		
	6	
	6 5	
(60) SUBSTRUCTURE:	5 7	
(61) STREAM CHANNEL AND CHANNEL PROTECTION: (62) CULVERT CONDITION (IF APPLICABLE):	/ N	
DESIGN LOAD AND WEIGHT POSTING		
(31) DESIGN LOADING: OTHER OR WEIGHT POSTING (2 AXLE VEHICLES):	UNKNOWN 7 TONS	
WEIGHT POSTING (2 AXLE VEHICLES). WEIGHT POSTING (3 OR MORE AXLES):	13 TONS	
(70) BRIDGE POSTING CODE:	3	
(41) WT POSTING STATUS: WEIGHT POSTED	5	
(67) STRUCTURAL EVALUATION:	4	
(68) DECK GEOMETRY:	4	
(69) UNDERCLEARANCE RATING:	N N	
(71) WATERWAY ADEQUACY:	6	
(72) APPROACH ROADWAY ALIGNMENT:	6	
(36) TRAFFIC SAFETY FEATURES:	0000	
(113) SCOUR CONDITION RATING:	5	
RECOMMENDED IMPROVEMENTS		
(75) TYPE OF WORK: BRIDGE REHABILITATION		
(76) LENGTH OF BRIDGE IMPROVEMENT:	30.8 FT	
(94) BRIDGE IMPROVEMENT COST:	\$141,000.00	
(95) ROADWAY IMPROVEMENT COST:	\$15,000.00	
(96) TOTAL PROJECT COST:	\$212,000.00	
(97) YEAR OF IMPROVEMENT COST ESTIMATE:	2020	
INSPECTION DATES		
(90) DATE OF LAST REGULAR INSPECTION:	1/14/2020	
(91) REGULAR INSPECTION FREQUENCY (MONTHS):	24	
(93b) DATE OF LAST UNDERWATER INSP (MO/YR):	N/A	
(92b) UNDERWATER INSP FREQUENCY (MONTHS):	Ν	
(93c) DATE OF SPECIAL INSPECTION (MO/YR):	N/A	
(92c) SPECIAL INSP FREQUENCY (MONTHS):	Ν	

PRODUCED PURSUANT TO PUBLIC RECORDS REQUEST This document is covered by 23 USC §409 and its production pursuant to a public document records request does not waive the provisions of §409

NATIONAL BRIDGE INVENTOR TENNESSEE INVENTORY AND APPRAIS	TN
BRIDGE ID NUMBER: 490A1960001	COUNTY: LAUDERDALE
BRIDGE OWNER: LAUDERDALE COUNTY	ROUTE: 0A196
FIPS CODE: 00000	SPECIAL CASE: 0
ROAD NAME: SHOTGUN RD.	COUNTY SEQUENCE: 1
CROSSING: BRANCH	LOG MILE: 0.01
LOCATION: 1 MI. E. OF HALLS	SUFFICIENCY RATING: 97.0
	(112) MEETS NBIS BRIDGE LENGTH: YES
N 35.89481 DEGREES (17a,b) LONGITUDE: W 89.38431 DEGREES	(104) NATIONAL HIGHWAY SYSTEM: NOT A NHS ROUTE
(98a) BORDER BRIDGE STATE CODE: N/A	(26) FUNCTIONAL CLASS: LOCAL RURAL ROAD
(96a) BORDER BRIDGE STATE CODE. N/A	
(99) BORDER BRIDGE NUMBER: NOT APPLICABLE	(101) PARALLEL BRIDGE: NO PARALLEL BRIDGE (102) TRAFFIC DIR: 2-WAY TRAFFIC
(99) BORDER BRIDGE NOMBER. NOT AFFLICABLE	(102) TRAFFIC DIR. 2-WAT TRAFFIC (103) TEMPORARY BRIDGE: NOT APPLICABLE
BRIDGE TYPE AND MATERIAL	(103) TEMPORART BRIDGE. NOT AFFLICABLE (110) NATIONAL TRUCK ROUTE: NOT ON TRUCK NETWORK
(43a) MAIN SPAN MATERIAL: CONCRETE CONTINUOUS	
(44a) APPR SPAN MATERIAL: NOT APPLICABLE (37) HISTORICAL CLASS: HISTORICAL SIGNIFICANCE HAS NOT BEEN DETERMINED	
(45) NUMBER OF MAIN SPANS: 2 (46) NUMBER OF APPROACH SPANS: 0	(58) DECK: N
(107) TYPE OF DECK: CONCRETE CAST-IN-PLACE	(59) SUPERSTRUCTURE: N
(108) TYPE OF WEARING SURFACE AND DECK PROTECTION:	(60) SUBSTRUCTURE: N
A) TYPE OF SURFACE: GRAVEL	(61) STREAM CHANNEL AND CHANNEL PROTECTION: 6
B) TYPE MEMBRANE: NONE	(62) CULVERT CONDITION (IF APPLICABLE): 6
C) TYPE PROTECTION: NONE	DESIGN LOAD AND WEIGHT POSTING
,	(31) DESIGN LOADING: HS-20-44
AGE AND SERVICE	WEIGHT POSTING (2 AXLE VEHICLES): ALL LEGAL LOADS
(27) YEAR THE BRIDGE WAS BUILT: 1984	WEIGHT POSTING (2 ARE VEHICLES): ALL LEGAL LOADS
(106) YEAR THE BRIDGE WAS REHABILITATED: N/A	(70) BRIDGE POSTING CODE: 5
(42a) SERVICE ON BRIDGE: HIGHWAY	(41) WT POSTING STATUS: OPEN
(42b) UNDER BRIDGE: WATERWAY	
(28a) NUMBER OF LANES CARRIED BY BRIDGE: 2	(67) STRUCTURAL EVALUATION: 6
(28b) NUMBER OF LANES UNDER THE BRIDGE: 0	(68) DECK GEOMETRY: 6
GEOMETRIC DATA	(69) UNDERCLEARANCE RATING: N
(48) MAXIMUM SPAN LENGTH: 9.8 FT	(71) WATERWAY ADEQUACY: 6
(49) TOTAL BRIDGE LENGTH: 22.0 FT	(72) APPROACH ROADWAY ALIGNMENT: 6
(50a) LEFT SIDEWALK WIDTH: 0.0 FT	(36) TRAFFIC SAFETY FEATURES: 0000
(50b) RIGHT SIDEWALK WIDTH: 0.0 FT	(113) SCOUR CONDITION RATING: 8
(51) BRIDGE CURB TO CURB WIDTH: 26.9 FT	RECOMMENDED IMPROVEMENTS
(52) BRIDGE OUT TO OUT WIDTH: 30.5 FT	(75) TYPE OF WORK: NOT APPLICABLE
(32) APPROACH ROADWAY (W/ SHLDS) WIDTH: 25.9 FT	(76) LENGTH OF BRIDGE IMPROVEMENT: N/A
(33) BRIDGE MEDIAN: NO MEDIAN	(94) BRIDGE IMPROVEMENT COST:
(34) BRIDGE SKEW: 0 DEGREES	(95) ROADWAY IMPROVEMENT COST:
(35) BRIDGE FLARE: NO FLARE (520) MIN VERTICAL CLEARANCE OVER RD: NO RESTRICTION	(96) TOTAL PROJECT COST:
(520) MIN VERTICAL CLEARANCE OVER RD: NO RESTRICTION (47) MIN HORIZONTAL CLEARANCE ON ROADWAY: 26.9 FT	(97) YEAR OF IMPROVEMENT COST ESTIMATE:
(54a) VERT UNDERCLR: NOT A HIGHWAY OR RAILROAD	INSPECTION DATES
(54b) MIN VERTICAL UNDERCLEARANCE: NOT APPLICABLE	(90) DATE OF LAST REGULAR INSPECTION: 1/14/2020
(55a) HORZ UNDERCLR: NOT A HIGHWAY OR RAILROAD	(91) REGULAR INSPECTION FREQUENCY (MONTHS): 24
(55b) MIN HORZ UNDERCLR ON RIGHT: NOT APPLICABLE	(93b) DATE OF LAST UNDERWATER INSP (MO/YR): N/A
(56) MIN HORZ UNDERCLR ON LEFT: NOT APPLICABLE	(92b) UNDERWATER INSP FREQUENCY (MONTHS):
	(93c) DATE OF SPECIAL INSPECTION (MO/YR): N/A
(38) NAV CONTROL: NO NAVIGATION CONTROL	(92c) SPECIAL INSP FREQUENCY (MONTHS):
(39) NAVIGATION VERTICAL CLEARANCE: N/A	
(116) LET BRIDGE VERT CLEARANCE N/A PRODUCED PURSUANT TO	
(40) NAVIGATION HORZ CLEARANCE: N/A PUBLIC RECORDS REQUEST This document is covered by 23 USC §409	
and its production pursuant to a public	
PUBLICATION DATE	and to production pursuant to a public

This document is covered by 23 USC §40 and its production pursuant to a public document records request does not waive the provisions of §409

NATIONAL BRIDGE INVENTORY TDOT **TENNESSEE INVENTORY AND APPRAISAL REPORT** DEPARTMENT OF TRANSPORTATION BRIDGE ID NUMBER: 490A1970001 COUNTY: LAUDERDALE BRIDGE OWNER: CITY OF HALLS ROUTE: 0A197 FIPS CODE: 31810 SPECIAL CASE: 0 ROAD NAME: KELTNER ST. COUNTY SEQUENCE: 1 CROSSING: BRANCH LOG MILE: 0.54 SUFFICIENCY RATING: 91.5 LOCATION: IN HALLS IDENTIFICATION - CLASSIFICATION -(16a,b) LATITUDE: (112) MEETS NBIS BRIDGE LENGTH: YES Ν 35.88133 DEGREES 89.39319 DEGREES (17a,b) LONGITUDE: (104) NATIONAL HIGHWAY SYSTEM: w NOT A NHS ROUTE (98a) BORDER BRIDGE STATE CODE: N/A (26) FUNCTIONAL CLASS: LOCAL RURAL ROAD (98b) PERCENT SHARE: N/A (101) PARALLEL BRIDGE: **NO PARALLEL BRIDGE** (99) BORDER BRIDGE NUMBER: NOT APPLICABLE (102) TRAFFIC DIR: 2-WAY TRAFFIC (103) TEMPORARY BRIDGE: NOT APPLICABLE BRIDGE TYPE AND MATERIAL (110) NATIONAL TRUCK ROUTE: NOT ON TRUCK NETWORK (43a) MAIN SPAN MATERIAL: CONCRETE CONTINUOUS HISTORICAL SIGNIFICANCE HAS (37) HISTORICAL CLASS: (44a) APPR SPAN MATERIAL: NOT APPLICABLE NOT BEEN DETERMINED CONDITION RATINGS • (45) NUMBER OF MAIN SPANS: 2 (58) DECK: Ν (46) NUMBER OF APPROACH SPANS: 0 (59) SUPERSTRUCTURE: Ν (107) TYPE OF DECK: CONCRETE CAST-IN-PLACE (60) SUBSTRUCTURE: Ν (108) TYPE OF WEARING SURFACE AND DECK PROTECTION: (61) STREAM CHANNEL AND CHANNEL PROTECTION: 7 ASPHALT A) TYPE OF SURFACE: (62) CULVERT CONDITION (IF APPLICABLE): 7 **B) TYPE MEMBRANE:** NONE DESIGN LOAD AND WEIGHT POSTING NONE C) TYPE PROTECTION: (31) DESIGN LOADING: HS-20-44 — AGE AND SERVICE ALL LEGAL LOADS WEIGHT POSTING (2 AXLE VEHICLES): (27) YEAR THE BRIDGE WAS BUILT: 1984 WEIGHT POSTING (3 OR MORE AXLES): ALL LEGAL LOADS (106) YEAR THE BRIDGE WAS REHABILITATED: N/A (70) BRIDGE POSTING CODE: 5 (42a) SERVICE ON BRIDGE: HIGHWAY (41) WT POSTING STATUS: OPEN WATERWAY (42b) UNDER BRIDGE: APPRAISAL (28a) NUMBER OF LANES CARRIED BY BRIDGE: 2 (67) STRUCTURAL EVALUATION: 7 (28b) NUMBER OF LANES UNDER THE BRIDGE: 0 (68) DECK GEOMETRY: 5 GEOMETRIC DATA (69) UNDERCLEARANCE RATING: Ν (48) MAXIMUM SPAN LENGTH: 14.1 FT (71) WATERWAY ADEQUACY: 6 (49) TOTAL BRIDGE LENGTH: 29.9 FT (72) APPROACH ROADWAY ALIGNMENT: 8 0.0 FT (50a) LEFT SIDEWALK WIDTH: (36) TRAFFIC SAFETY FEATURES: 0000 (50b) RIGHT SIDEWALK WIDTH: 0.0 FT (113) SCOUR CONDITION RATING: 8 (51) BRIDGE CURB TO CURB WIDTH: 24.3 FT RECOMMENDED IMPROVEMENTS 28.5 FT (52) BRIDGE OUT TO OUT WIDTH: (75) TYPE OF WORK: NOT APPLICABLE (32) APPROACH ROADWAY (W/ SHLDS) WIDTH: 25.9 FT (76) LENGTH OF BRIDGE IMPROVEMENT: N/A NO MEDIAN (33) BRIDGE MEDIAN: (94) BRIDGE IMPROVEMENT COST: (34) BRIDGE SKEW: **30 DEGREES** ROADWAY IMPROVEMENT COST: (95)(35) BRIDGE FLARE: **NO FLARE** (96) TOTAL PROJECT COST: (520) MIN VERTICAL CLEARANCE OVER RD: NO RESTRICTION (97) YEAR OF IMPROVEMENT COST ESTIMATE: (47) MIN HORIZONTAL CLEARANCE ON ROADWAY: 24.3 FT INSPECTION DATES (54a) VERT UNDERCLR: NOT A HIGHWAY OR RAILROAD (54b) MIN VERTICAL UNDERCLEARANCE: NOT APPLICABLE (90) DATE OF LAST REGULAR INSPECTION: 1/22/2020 (55a) HORZ UNDERCLR: NOT A HIGHWAY OR RAILROAD (91) REGULAR INSPECTION FREQUENCY (MONTHS): 24 (55b) MIN HORZ UNDERCLR ON RIGHT: NOT APPLICABLE (93b) DATE OF LAST UNDERWATER INSP (MO/YR): N/A (56) MIN HORZ UNDERCLR ON LEFT: NOT APPLICABLE (92b) UNDERWATER INSP FREQUENCY (MONTHS): Ν (93c) DATE OF SPECIAL INSPECTION (MO/YR): N/A NAVIGATION DATA (38) NAV CONTROL: NO NAVIGATION CONTROL (92c) SPECIAL INSP FREQUENCY (MONTHS): Ν (39) NAVIGATION VERTICAL CLEARANCE: N/A **PRODUCED PURSUANT TO** (116) LIFT BRIDGE VERT CLEARANCE: N/A PUBLIC RECORDS REQUEST (40) NAVIGATION HORZ CLEARANCE: N/A This document is covered by 23 USC §409

PUBLICATION DATE 19-Mar-20

PUBLIC RECORDS REQUEST This document is covered by 23 USC \$409 and its production pursuant to a public document records request does not waive the provisions of \$409

NATIONAL BRIDGE INVENTOR TENNESSEE INVENTORY AND APPRAIS	TN
BRIDGE ID NUMBER: 490A2300001	COUNTY: LAUDERDALE
BRIDGE OWNER: LAUDERDALE COUNTY	ROUTE: 0A230
FIPS CODE: 00000	SPECIAL CASE: 0
ROAD NAME: CHARLIE LEE RD.	COUNTY SEQUENCE: 1
CROSSING: SUMROW CREEK	LOG MILE: 0.40
LOCATION: 1 MI. W. OF HALLS	SUFFICIENCY RATING: 97.0
IDENTIFICATION	CLASSIFICATION
(16a,b) LATITUDE: N 35.86608 DEGREES	(112) MEETS NBIS BRIDGE LENGTH: YES
(17a,b) LONGITUDE: W 89.41558 DEGREES	(104) NATIONAL HIGHWAY SYSTEM: NOT A NHS ROUTE
(98a) BORDER BRIDGE STATE CODE: N/A	(26) FUNCTIONAL CLASS: LOCAL RURAL ROAD
(98b) PERCENT SHARE: N/A	(101) PARALLEL BRIDGE: NO PARALLEL BRIDGE
(99) BORDER BRIDGE NUMBER: NOT APPLICABLE	(102) TRAFFIC DIR: 2-WAY TRAFFIC
BRIDGE TYPE AND MATERIAL	(103) TEMPORARY BRIDGE: NOT APPLICABLE
(43a) MAIN SPAN MATERIAL: PRESTRESSED CONCRETE	 (110) NATIONAL TRUCK ROUTE: NOT ON TRUCK NETWORK (37) HISTORICAL CLASS: BRIDGE IS NOT ELIGIBLE FOR THE
(44a) APPR SPAN MATERIAL: NOT APPLICABLE	(37) HISTORICAL CLASS. BRIDGE IS NOT ELIGIBLE FOR THE NATIONAL REGISTER
(45) NUMBER OF MAIN SPANS: 1	CONDITION RATINGS
(46) NUMBER OF APPROACH SPANS: 0	(58) DECK: 6
(107) TYPE OF DECK: CONCRETE PRECAST PANELS	(59) SUPERSTRUCTURE: 6
(108) TYPE OF WEARING SURFACE AND DECK PROTECTION:	(60) SUBSTRUCTURE: 7
A) TYPE OF SURFACE: MONOLITHIC CONCRETE	(61) STREAM CHANNEL AND CHANNEL PROTECTION: 5
B) TYPE MEMBRANE: NONE	(62) CULVERT CONDITION (IF APPLICABLE):
C) TYPE PROTECTION: EPOXY COATED REINFORCING	DESIGN LOAD AND WEIGHT POSTING
AGE AND SERVICE	(31) DESIGN LOADING: HS-20-44
(27) YEAR THE BRIDGE WAS BUILT: 1995	WEIGHT POSTING (2 AXLE VEHICLES): ALL LEGAL LOADS
(106) YEAR THE BRIDGE WAS REHABILITATED: N/A	WEIGHT POSTING (3 OR MORE AXLES): ALL LEGAL LOADS
(42a) SERVICE ON BRIDGE: HIGHWAY	(70) BRIDGE POSTING CODE: 5
(42b) UNDER BRIDGE: WATERWAY	(41) WT POSTING STATUS: OPEN
(28a) NUMBER OF LANES CARRIED BY BRIDGE: 2	APPRAISAL
(28b) NUMBER OF LANES UNDER THE BRIDGE: 0	(67) STRUCTURAL EVALUATION: 6
GEOMETRIC DATA	(68) DECK GEOMETRY: 6 (69) UNDERCLEARANCE RATING: N
(48) MAXIMUM SPAN LENGTH: 89.9 FT	(69) UNDERCLEARANCE RATING:N(71) WATERWAY ADEQUACY:7
(49) TOTAL BRIDGE LENGTH: 89.9 FT	(71) WATERWAT ADEQUACT: 7 (72) APPROACH ROADWAY ALIGNMENT: 8
(50a) LEFT SIDEWALK WIDTH: 0.0 FT	(36) TRAFFIC SAFETY FEATURES: 0000
(50b) RIGHT SIDEWALK WIDTH: 0.0 FT	(113) SCOUR CONDITION RATING: 8
(51) BRIDGE CURB TO CURB WIDTH: 24 FT	RECOMMENDED IMPROVEMENTS
(52) BRIDGE OUT TO OUT WIDTH: 26.2 FT	(75) TYPE OF WORK: NOT APPLICABLE
(32) APPROACH ROADWAY (W/ SHLDS) WIDTH: 24.0 FT	(76) LENGTH OF BRIDGE IMPROVEMENT: N/A
(33) BRIDGE MEDIAN: NO MEDIAN	(94) BRIDGE IMPROVEMENT COST:
(34) BRIDGE SKEW: 20 DEGREES	(95) ROADWAY IMPROVEMENT COST:
(35) BRIDGE FLARE:NO FLARE(520) MIN VERTICAL CLEARANCE OVER RD:NO RESTRICTION	(96) TOTAL PROJECT COST:
(47) MIN HORIZONTAL CLEARANCE OVER RD. NO RESTRICTION (47) MIN HORIZONTAL CLEARANCE ON ROADWAY: 24.0 FT	(97) YEAR OF IMPROVEMENT COST ESTIMATE:
(54a) VERT UNDERCLR: NOT A HIGHWAY OR RAILROAD	INSPECTION DATES
(54b) MIN VERTICAL UNDERCLEARANCE: NOT APPLICABLE	(90) DATE OF LAST REGULAR INSPECTION: 1/14/2020
(55a) HORZ UNDERCLR: NOT A HIGHWAY OR RAILROAD	(91) REGULAR INSPECTION FREQUENCY (MONTHS): 24
(55b) MIN HORZ UNDERCLR ON RIGHT: NOT APPLICABLE	(93b) DATE OF LAST UNDERWATER INSP (MO/YR): N/A
(56) MIN HORZ UNDERCLR ON LEFT: NOT APPLICABLE	(92b) UNDERWATER INSP FREQUENCY (MONTHS):
NAVIGATION DATA	(93c) DATE OF SPECIAL INSPECTION (MO/YR): N/A
(38) NAV CONTROL: NO NAVIGATION CONTROL	(92c) SPECIAL INSP FREQUENCY (MONTHS): N
(39) NAVIGATION VERTICAL CLEARANCE: N/A	DDADUCED DUDSUANT TA
(116) LIFT BRIDGE VERT CLEARANCE: N/A	PRODUCED PURSUANT TO PUBLIC RECORDS REQUEST
(40) NAVIGATION HORZ CLEARANCE: N/A	This document is covered by 23 USC \$409
PUBLICATION DATE	and its production pursuant to a public
	document records request does not

19-Mar-20

document records request does not waive the provisions of §409

NATIONAL BRIDGE INVENTOR TENNESSEE INVENTORY AND APPRAIS	TX
BRIDGE ID NUMBER: 490A2310001	COUNTY: LAUDERDALE
BRIDGE OWNER: LAUDERDALE COUNTY	ROUTE: 0A231
FIPS CODE: 00000	SPECIAL CASE: 0
ROAD NAME: W. C. VIAR RD.	COUNTY SEQUENCE: 1
CROSSING: SUMROW CREEK	LOG MILE: 1.19
LOCATION: .2 MI. E. OF SR3	SUFFICIENCY RATING: 90.5
	CLASSIFICATION
(16a,b) LATITUDE: N 35.86508 DEGREES	(112) MEETS NBIS BRIDGE LENGTH: YES
(17a,b) LONGITUDE: W 89.42811 DEGREES	(104) NATIONAL HIGHWAY SYSTEM: NOT A NHS ROUTE
(174,5) EONGTODE. W 69.42011 DEGREES (98a) BORDER BRIDGE STATE CODE: N/A	(26) FUNCTIONAL CLASS: LOCAL RURAL ROAD
(98b) PERCENT SHARE: N/A	(101) PARALLEL BRIDGE: NO PARALLEL BRIDGE
(99) BORDER BRIDGE NUMBER: NOT APPLICABLE	(102) TRAFFIC DIR: 2-WAY TRAFFIC
	(102) TEMPORARY BRIDGE: NOT APPLICABLE
BRIDGE TYPE AND MATERIAL	(110) NATIONAL TRUCK ROUTE: NOT ON TRUCK NETWORK
(43a) MAIN SPAN MATERIAL: PRESTRESSED CONCRETE CONTINUOUS	(37) HISTORICAL CLASS: HISTORICAL SIGNIFICANCE HAS NOT BEEN DETERMINED
(44a) APPR SPAN MATERIAL: NOT APPLICABLE	CONDITION RATINGS
(45) NUMBER OF MAIN SPANS: 3 (46) NUMBER OF APPROACH SPANS: 0	(58) DECK: 7
	(59) SUPERSTRUCTURE: 8
	(60) SUBSTRUCTURE: 7
(108) TYPE OF WEARING SURFACE AND DECK PROTECTION: A) TYPE OF SURFACE: MONOLITHIC CONCRETE	(61) STREAM CHANNEL AND CHANNEL PROTECTION: 6
A) TYPE OF SURFACE: MONOLITHIC CONCRETE B) TYPE MEMBRANE: NONE	(62) CULVERT CONDITION (IF APPLICABLE):
C) TYPE PROTECTION: NONE	DESIGN LOAD AND WEIGHT POSTING
,	(31) DESIGN LOADING: HS-20-44
AGE AND SERVICE	WEIGHT POSTING (2 AXLE VEHICLES): ALL LEGAL LOADS
(27) YEAR THE BRIDGE WAS BUILT: 1987	WEIGHT POSTING (3 OR MORE AXLES): ALL LEGAL LOADS
(106) YEAR THE BRIDGE WAS REHABILITATED: N/A	(70) BRIDGE POSTING CODE: 5
(42a) SERVICE ON BRIDGE: HIGHWAY	(41) WT POSTING STATUS: OPEN
(42b) UNDER BRIDGE: WATERWAY	APPRAISAL
(28a) NUMBER OF LANES CARRIED BY BRIDGE: 2	(67) STRUCTURAL EVALUATION: 6
(28b) NUMBER OF LANES UNDER THE BRIDGE: 0	(68) DECK GEOMETRY: 6
GEOMETRIC DATA	(69) UNDERCLEARANCE RATING: N
(48) MAXIMUM SPAN LENGTH: 28.9 FT	(71) WATERWAY ADEQUACY: 6
(49) TOTAL BRIDGE LENGTH: 85.0 FT	(72) APPROACH ROADWAY ALIGNMENT: 8
(50a) LEFT SIDEWALK WIDTH: 0.0 FT	(36) TRAFFIC SAFETY FEATURES: 1000
(50b) RIGHT SIDEWALK WIDTH: 0.0 FT	(113) SCOUR CONDITION RATING: 8
(51) BRIDGE CURB TO CURB WIDTH: 24.6 FT	RECOMMENDED IMPROVEMENTS
(52) BRIDGE OUT TO OUT WIDTH: 26.2 FT	(75) TYPE OF WORK: NOT APPLICABLE
(32) APPROACH ROADWAY (W/ SHLDS) WIDTH: 24.0 FT	(76) LENGTH OF BRIDGE IMPROVEMENT: N/A
(33) BRIDGE MEDIAN: NO MEDIAN	(94) BRIDGE IMPROVEMENT COST:
(34) BRIDGE SKEW: 15 DEGREES	(95) ROADWAY IMPROVEMENT COST:
(35) BRIDGE FLARE: NO FLARE	(96) TOTAL PROJECT COST:
(520) MIN VERTICAL CLEARANCE OVER RD: NO RESTRICTION	(97) YEAR OF IMPROVEMENT COST ESTIMATE:
(47) MIN HORIZONTAL CLEARANCE ON ROADWAY: 24.3 FT	
(54a) VERT UNDERCLR:NOT A HIGHWAY OR RAILROAD(54b) MIN VERTICAL UNDERCLEARANCE:NOT APPLICABLE	
(54b) MIN VERTICAL UNDERCLEARANCE: NOT APPLICABLE (55a) HORZ UNDERCLR: NOT A HIGHWAY OR RAILROAD	(90) DATE OF LAST REGULAR INSPECTION:1/14/2020(91) REGULAR INSPECTION FREQUENCY (MONTHS):24
(55b) MIN HORZ UNDERCLR ON RIGHT: NOT A HIGHWAT OR RAILROAD	(91) REGULAR INSPECTION FREQUENCY (MONTHS): 24 (93b) DATE OF LAST UNDERWATER INSP (MO/YR): N/A
(56) MIN HORZ UNDERCLR ON KIGHT. NOT APPLICABLE	(92b) UNDERWATER INSP FREQUENCY (MONTHS):
	(93c) DATE OF SPECIAL INSPECTION (MO/YR): N/A
(38) NAV CONTROL: NO NAVIGATION CONTROL	(92c) SPECIAL INSP_FREQUENCY (MONTHS):
(39) NAVIGATION VERTICAL CLEARANCE: N/A	
(116) LIFT BRIDGE VERT CLEARANCE: N/A	PRODUCED PURSUANT TO
(40) NAVIGATION HORZ CLEARANCE: N/A	PUBLIC RECORDS REQUEST
	This document is covered by 23 USC §409 and its production pursuant to a public
PUBLICATION DATE	and its production pursuant to a public document records request does not

19-Mar-20

document records request does not waive the provisions of §409

BRIDGE ID NUMBER: 490A2310003 BRIDGE OWNER: LAUDERDALE COUNTY FIPS CODE: 00000 ROAD NAME: BEECH BLUFF CEMETERY RD. CROSSING: BEECH BLUFF CREEK LOCATION: 3 MI. W. OF HALLS IDENTIFICATION (16a,b) LATITUDE: Ν 35.85119 DEGREES 89.43797 DEGREES (17a,b) LONGITUDE: w (98a) BORDER BRIDGE STATE CODE: N/A (98b) PERCENT SHARE: N/A (101) PARALLEL BRIDGE: (99) BORDER BRIDGE NUMBER: NOT APPLICABLE BRIDGE TYPE AND MATERIAL (43a) MAIN SPAN MATERIAL: CONCRETE CONTINUOUS (44a) APPR SPAN MATERIAL: NOT APPLICABLE (45) NUMBER OF MAIN SPANS: 3 (46) NUMBER OF APPROACH SPANS: 0 (107) TYPE OF DECK: CONCRETE CAST-IN-PLACE (108) TYPE OF WEARING SURFACE AND DECK PROTECTION: **MONOLITHIC CONCRETE** A) TYPE OF SURFACE: **B) TYPE MEMBRANE:** NONE NONE C) TYPE PROTECTION: — AGE AND SERVICE -(27) YEAR THE BRIDGE WAS BUILT: 1987 (106) YEAR THE BRIDGE WAS REHABILITATED: N/A (42a) SERVICE ON BRIDGE: HIGHWAY WATERWAY (42b) UNDER BRIDGE: (28a) NUMBER OF LANES CARRIED BY BRIDGE: 2 (28b) NUMBER OF LANES UNDER THE BRIDGE: 0 GEOMETRIC DATA (48) MAXIMUM SPAN LENGTH: 21.0 FT (49) TOTAL BRIDGE LENGTH: 67.9 FT (50a) LEFT SIDEWALK WIDTH: 0.0 FT (50b) RIGHT SIDEWALK WIDTH: 0.0 FT (51) BRIDGE CURB TO CURB WIDTH: 27.9 FT 32.2 FT (52) BRIDGE OUT TO OUT WIDTH: (32) APPROACH ROADWAY (W/ SHLDS) WIDTH: 29.9 FT NO MEDIAN (33) BRIDGE MEDIAN: (34) BRIDGE SKEW: **30 DEGREES** (35) BRIDGE FLARE: **NO FLARE** (520) MIN VERTICAL CLEARANCE OVER RD: NO RESTRICTION (47) MIN HORIZONTAL CLEARANCE ON ROADWAY: 27.6 FT (54a) VERT UNDERCLR: NOT A HIGHWAY OR RAILROAD (54b) MIN VERTICAL UNDERCLEARANCE: NOT APPLICABLE (55a) HORZ UNDERCLR: NOT A HIGHWAY OR RAILROAD (55b) MIN HORZ UNDERCLR ON RIGHT: NOT APPLICABLE (56) MIN HORZ UNDERCLR ON LEFT: NOT APPLICABLE NAVIGATION DATA (38) NAV CONTROL: NO NAVIGATION CONTROL (39) NAVIGATION VERTICAL CLEARANCE: N/A (116) LIFT BRIDGE VERT CLEARANCE: N/A (40) NAVIGATION HORZ CLEARANCE: N/A **PUBLICATION DATE**

19-Mar-20



SPECIAL CASE: 0 COUNTY SEQUENCE: 1 LOG MILE: 2.45 SUFFICIENCY RATING: 97.0 CLASSIFICATION (112) MEETS NBIS BRIDGE LENGTH: YES (104) NATIONAL HIGHWAY SYSTEM: NOT A NHS ROUTE (26) FUNCTIONAL CLASS: LOCAL RURAL ROAD (101) PARALLEL BRIDGE: NO PARALLEL BRIDGE (102) TRAFFIC DIR: 2-WAY TRAFFIC

(102) TRAFFIC DIR: (103) TEMPORARY BRIDGE: NOT APPLICABLE (110) NATIONAL TRUCK ROUTE: NOT ON TRUCK NETWORK HISTORICAL SIGNIFICANCE HAS (37) HISTORICAL CLASS: NOT BEEN DETERMINED CONDITION RATINGS • (58) DECK: Ν (59) SUPERSTRUCTURE: Ν (60) SUBSTRUCTURE: Ν (61) STREAM CHANNEL AND CHANNEL PROTECTION: 6 (62) CULVERT CONDITION (IF APPLICABLE): 6 DESIGN LOAD AND WEIGHT POSTING (31) DESIGN LOADING: HS-20-44 ALL LEGAL LOADS WEIGHT POSTING (2 AXLE VEHICLES): WEIGHT POSTING (3 OR MORE AXLES): ALL LEGAL LOADS (70) BRIDGE POSTING CODE: 5 (41) WT POSTING STATUS: OPEN APPRAISAL (67) STRUCTURAL EVALUATION: 6 (68) DECK GEOMETRY: 7 (69) UNDERCLEARANCE RATING: Ν (71) WATERWAY ADEQUACY: 6 (72) APPROACH ROADWAY ALIGNMENT: 8 (36) TRAFFIC SAFETY FEATURES: 0000 (113) SCOUR CONDITION RATING: 8 RECOMMENDED IMPROVEMENTS (75) TYPE OF WORK: NOT APPLICABLE (76) LENGTH OF BRIDGE IMPROVEMENT: N/A (94) BRIDGE IMPROVEMENT COST: (95) ROADWAY IMPROVEMENT COST: (96) TOTAL PROJECT COST: (97) YEAR OF IMPROVEMENT COST ESTIMATE: INSPECTION DATES (90) DATE OF LAST REGULAR INSPECTION: 1/14/2020 (91) REGULAR INSPECTION FREQUENCY (MONTHS):

(91) REGULAR INSPECTION FREQUENCY (MONTHS):24(93b) DATE OF LAST UNDERWATER INSP (MO/YR):N/A(92b) UNDERWATER INSP FREQUENCY (MONTHS):N(93c) DATE OF SPECIAL INSPECTION (MO/YR):N/A(92c) SPECIAL INSP FREQUENCY (MONTHS):N

PRODUCED PURSUANT TO PUBLIC RECORDS REQUEST This document is covered by 23 USC §409 and its production pursuant to a public document records request does not waive the provisions of §409

N/A

N/A

3

0

NONE

BRIDGE ID NUMBER: 490A2320001 BRIDGE OWNER: LAUDERDALE COUNTY FIPS CODE: 00000 ROAD NAME: BEECH BLUFF CEMETERY RD. CROSSING: BEECH BLUFF CREEK LOCATION: 1 MI. W. OF HALLS IDENTIFICATION (16a,b) LATITUDE: Ν 35.88244 DEGREES (17a,b) LONGITUDE: w 89.39322 DEGREES (98a) BORDER BRIDGE STATE CODE: (98b) PERCENT SHARE: (99) BORDER BRIDGE NUMBER: NOT APPLICABLE BRIDGE TYPE AND MATERIAL (43a) MAIN SPAN MATERIAL: PRESTRESSED CONCRETE CONTINUOUS (44a) APPR SPAN MATERIAL: NOT APPLICABLE (45) NUMBER OF MAIN SPANS: (46) NUMBER OF APPROACH SPANS: (107) TYPE OF DECK: CONCRETE PRECAST PANELS (108) TYPE OF WEARING SURFACE AND DECK PROTECTION: **MONOLITHIC CONCRETE** A) TYPE OF SURFACE: **B) TYPE MEMBRANE:** C) TYPE PROTECTION:

NONE — AGE AND SERVICE -(27) YEAR THE BRIDGE WAS BUILT: 1993 (106) YEAR THE BRIDGE WAS REHABILITATED: N/A (42a) SERVICE ON BRIDGE: HIGHWAY WATERWAY (42b) UNDER BRIDGE: (28a) NUMBER OF LANES CARRIED BY BRIDGE: 2 (28b) NUMBER OF LANES UNDER THE BRIDGE: 0 GEOMETRIC DATA -(48) MAXIMUM SPAN LENGTH: 49.9 FT (49) TOTAL BRIDGE LENGTH: 120.1 FT (50a) LEFT SIDEWALK WIDTH: 0.0 FT (50b) RIGHT SIDEWALK WIDTH: 00 FT (51) BRIDGE CURB TO CURB WIDTH: 24 FT (52) BRIDGE OUT TO OUT WIDTH: 26.2 FT (32) APPROACH ROADWAY (W/ SHLDS) WIDTH: 27.9 FT (33) BRIDGE MEDIAN: NO MEDIAN (34) BRIDGE SKEW: **30 DEGREES** (35) BRIDGE FLARE: **NO FLARE** (520) MIN VERTICAL CLEARANCE OVER RD: NO RESTRICTION (47) MIN HORIZONTAL CLEARANCE ON ROADWAY: 24.0 FT (54a) VERT UNDERCLR: NOT A HIGHWAY OR RAILROAD (54b) MIN VERTICAL UNDERCLEARANCE: NOT APPLICABLE (55a) HORZ UNDERCLR: NOT A HIGHWAY OR RAILROAD (55b) MIN HORZ UNDERCLR ON RIGHT: NOT APPLICABLE (56) MIN HORZ UNDERCLR ON LEFT: NOT APPLICABLE NAVIGATION DATA (38) NAV CONTROL: **NO NAVIGATION CONTROL** (39) NAVIGATION VERTICAL CLEARANCE: N/A (116) LIFT BRIDGE VERT CLEARANCE: N/A (40) NAVIGATION HORZ CLEARANCE: N/A **PUBLICATION DATE**

19-Mar-20



COUNTY: LAUDERDALE

ROUTE: 0A232

SPECIAL CASE: 0

COUNTY SEQUENCE: 1

LOG MILE: 0.97

SUFFICIENCY RATING: 74.1

CLASSIFICATION .

(26)FUNCTIONAL CLASS:LOCAL RI(101)PARALLEL BRIDGE:NO PARALLI(102)TRAFFIC DIR:2-W(103)TEMPORARY BRIDGE:NOT A(110)NATIONAL TRUCK ROUTE:NOT ON TRUCH(37)HISTORICAL CLASS:BRIDGE IS NOT ELIGIBLE NATIONAL REGISTER	-
	_
	7
(59) SUPERSTRUCTURE:	8
(60) SUBSTRUCTURE: (61) STREAM CHANNEL AND CHANNEL PROTECTION:	8 5
(62) CULVERT CONDITION (IF APPLICABLE):	J N
DESIGN LOAD AND WEIGHT POSTIN	
(31) DESIGN LOADING:	HS-20-44
	GAL LOADS
	GAL LOADS
(70) BRIDGE POSTING CODE:	5
(41) WT POSTING STATUS: OPEN	· ·
APPRAISAL	
(67) STRUCTURAL EVALUATION:	6
(68) DECK GEOMETRY:	5
(69) UNDERCLEARANCE RATING:	N
(71) WATERWAY ADEQUACY:	8
(72) APPROACH ROADWAY ALIGNMENT:	6
(36) TRAFFIC SAFETY FEATURES:	0000
(113) SCOUR CONDITION RATING:	8
RECOMMENDED IMPROVEMENTS	
(75) TYPE OF WORK: BRIDGE REHABILITATION	
(76) LENGTH OF BRIDGE IMPROVEMENT:	120.1 FT
(94) BRIDGE IMPROVEMENT COST:	\$542,000.00
(95) ROADWAY IMPROVEMENT COST:	\$55,000.00
(96) TOTAL PROJECT COST:	\$814,000.00
(97) YEAR OF IMPROVEMENT COST ESTIMATE:	2020
INSPECTION DATES	
(90) DATE OF LAST REGULAR INSPECTION:	1/14/2020
(91) REGULAR INSPECTION FREQUENCY (MONTHS):	24
(93b) DATE OF LAST UNDERWATER INSP (MO/YR):	N/A
(92b) UNDERWATER INSP FREQUENCY (MONTHS):	N
(93c) DATE OF SPECIAL INSPECTION (MO/YR):	N/A
(92c) SPECIAL INSP FREQUENCY (MONTHS):	N

PRODUCED PURSUANT TO PUBLIC RECORDS REQUEST This document is covered by 23 USC §409 and its production pursuant to a public document records request does not waive the provisions of §409

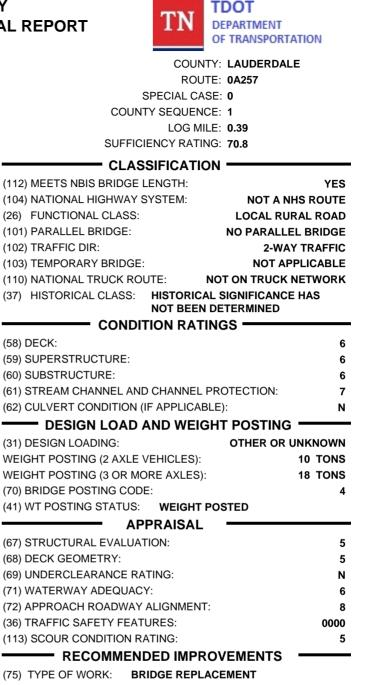
NATIONAL BRIDGE INVENTOR TENNESSEE INVENTORY AND APPRAIS	TN
BRIDGE ID NUMBER: 490A2570001	COUNTY: LAUDERDALE
BRIDGE OWNER: LAUDERDALE COUNTY	ROUTE: 0A257
FIPS CODE: 00000	SPECIAL CASE: 0
ROAD NAME: COON DANCE RD.	COUNTY SEQUENCE: 1
CROSSING: TISDALE CREEK	LOG MILE: 0.33
LOCATION: 1 MI. E. OF HALLS	SUFFICIENCY RATING: 90.7
(16a,b) LATITUDE: N 35.84767 DEGREES	(112) MEETS NBIS BRIDGE LENGTH: YES
(17a,b) LONGITUDE: W 89.39522 DEGREES	(104) NATIONAL HIGHWAY SYSTEM: NOT A NHS ROUTE
(98a) BORDER BRIDGE STATE CODE: N/A	(26) FUNCTIONAL CLASS: LOCAL RURAL ROAD
(98b) PERCENT SHARE: N/A	(101) PARALLEL BRIDGE: NO PARALLEL BRIDGE
(99) BORDER BRIDGE NUMBER: NOT APPLICABLE	(102) TRAFFIC DIR: 2-WAY TRAFFIC
	(103) TEMPORARY BRIDGE: NOT APPLICABLE
	(110) NATIONAL TRUCK ROUTE: NOT ON TRUCK NETWORK
(43a) MAIN SPAN MATERIAL: PRESTRESSED CONCRETE CONTINUOUS	(37) HISTORICAL CLASS: BRIDGE IS NOT ELIGIBLE FOR THE
(44a) APPR SPAN MATERIAL: NOT APPLICABLE	NATIONAL REGISTER CONDITION RATINGS
(45) NUMBER OF MAIN SPANS: 3	
(46) NUMBER OF APPROACH SPANS: 0	(58) DECK: 7
(107) TYPE OF DECK: CONCRETE CAST-IN-PLACE	(59) SUPERSTRUCTURE: 8
(108) TYPE OF WEARING SURFACE AND DECK PROTECTION:	(60) SUBSTRUCTURE: 7
A) TYPE OF SURFACE: MONOLITHIC CONCRETE	(61) STREAM CHANNEL AND CHANNEL PROTECTION: 5
B) TYPE MEMBRANE: NONE	(62) CULVERT CONDITION (IF APPLICABLE): N
C) TYPE PROTECTION: EPOXY COATED REINFORCING	DESIGN LOAD AND WEIGHT POSTING
AGE AND SERVICE	(31) DESIGN LOADING: HS-20-44
(27) YEAR THE BRIDGE WAS BUILT: 1996	WEIGHT POSTING (2 AXLE VEHICLES): ALL LEGAL LOADS
(106) YEAR THE BRIDGE WAS REHABILITATED: N/A	WEIGHT POSTING (3 OR MORE AXLES): ALL LEGAL LOADS
(42a) SERVICE ON BRIDGE: HIGHWAY	(70) BRIDGE POSTING CODE: 5
(42b) UNDER BRIDGE: WATERWAY	(41) WT POSTING STATUS: OPEN
(28a) NUMBER OF LANES CARRIED BY BRIDGE: 2	APPRAISAL
(28b) NUMBER OF LANES UNDER THE BRIDGE: 0	(67) STRUCTURAL EVALUATION: 7
GEOMETRIC DATA	(68) DECK GEOMETRY: 5
(48) MAXIMUM SPAN LENGTH: 44.9 FT	(69) UNDERCLEARANCE RATING: N
(49) TOTAL BRIDGE LENGTH: 115.2 FT	(71) WATERWAY ADEQUACY: 7
(50a) LEFT SIDEWALK WIDTH: 0.0 FT	(72) APPROACH ROADWAY ALIGNMENT: 8
(50b) RIGHT SIDEWALK WIDTH: 0.0 FT	(36) TRAFFIC SAFETY FEATURES: 0000
(51) BRIDGE CURB TO CURB WIDTH: 24 FT	(113) SCOUR CONDITION RATING: 8
(52) BRIDGE OUT TO OUT WIDTH: 26.2 FT	RECOMMENDED IMPROVEMENTS
(32) APPROACH ROADWAY (W/ SHLDS) WIDTH: 22.0 FT	(75) TYPE OF WORK: NOT APPLICABLE
(33) BRIDGE MEDIAN: NO MEDIAN	(76) LENGTH OF BRIDGE IMPROVEMENT: N/A
(34) BRIDGE SKEW: 15 DEGREES	(94) BRIDGE IMPROVEMENT COST:
(35) BRIDGE FLARE: NO FLARE	(95) ROADWAY IMPROVEMENT COST:
(520) MIN VERTICAL CLEARANCE OVER RD: NO RESTRICTION	(96) TOTAL PROJECT COST:
(47) MIN HORIZONTAL CLEARANCE ON ROADWAY: 24.0 FT	(97) YEAR OF IMPROVEMENT COST ESTIMATE:
(54a) VERT UNDERCLR: NOT A HIGHWAY OR RAILROAD	INSPECTION DATES
(54b) MIN VERTICAL UNDERCLEARANCE: NOT APPLICABLE	(90) DATE OF LAST REGULAR INSPECTION: 1/14/2020
(55a) HORZ UNDERCLR: NOT A HIGHWAY OR RAILROAD	(91) REGULAR INSPECTION FREQUENCY (MONTHS): 24
(55b) MIN HORZ UNDERCLR ON RIGHT: NOT APPLICABLE	(93b) DATE OF LAST UNDERWATER INSP (MO/YR): N/A
(56) MIN HORZ UNDERCLR ON LEFT: NOT APPLICABLE	(92b) UNDERWATER INSP FREQUENCY (MONTHS): N
NAVIGATION DATA	(93c) DATE OF SPECIAL INSPECTION (MO/YR): N/A
(38) NAV CONTROL: NO NAVIGATION CONTROL	(92c) SPECIAL INSP FREQUENCY (MONTHS): N
(39) NAVIGATION VERTICAL CLEARANCE: N/A	ΒΡΩΝΙζΈΝ Βυραιιαντ το
(116) LIFT BRIDGE VERT CLEARANCE: N/A	PRODUCED PURSUANT TO PUBLIC RECORDS REQUEST
(40) NAVIGATION HORZ CLEARANCE: N/A	This document is covered by 23 USC \$409
PUBLICATION DATE	and its production pursuant to a public

This document is covered by 23 USC §40 and its production pursuant to a public document records request does not waive the provisions of §409

NATIONAL BRIDGE INVENTORY
TENNESSEE INVENTORY AND APPRAISAL REPORT

BRIDGE ID NUMBER: 490A2570003 BRIDGE OWNER: LAUDERDALE COUNTY FIPS CODE: 00000 ROAD NAME: COON DANCE RD. CROSSING: BRANCH LOCATION: 1 MI. E. OF HALLS IDENTIFICATION (16a,b) LATITUDE: 35.84711 DEGREES Ν (17a,b) LONGITUDE: w 89.39428 DEGREES (98a) BORDER BRIDGE STATE CODE: N/A (98b) PERCENT SHARE: N/A (99) BORDER BRIDGE NUMBER: NOT APPLICABLE BRIDGE TYPE AND MATERIAL (43a) MAIN SPAN MATERIAL: STEEL (44a) APPR SPAN MATERIAL: NOT APPLICABLE (45) NUMBER OF MAIN SPANS: 1 (46) NUMBER OF APPROACH SPANS: 0 (107) TYPE OF DECK: WOOD OR TIMBER (108) TYPE OF WEARING SURFACE AND DECK PROTECTION: A) TYPE OF SURFACE: **ASPHALT B) TYPE MEMBRANE:** NONE NONE C) TYPE PROTECTION: — AGE AND SERVICE -(27) YEAR THE BRIDGE WAS BUILT: 1984 (106) YEAR THE BRIDGE WAS REHABILITATED: N/A (42a) SERVICE ON BRIDGE: HIGHWAY WATERWAY (42b) UNDER BRIDGE: (28a) NUMBER OF LANES CARRIED BY BRIDGE: 2 (28b) NUMBER OF LANES UNDER THE BRIDGE: 0 GEOMETRIC DATA -(48) MAXIMUM SPAN LENGTH: 21.0 FT (49) TOTAL BRIDGE LENGTH: 21.0 FT (50a) LEFT SIDEWALK WIDTH: 0.0 FT (50b) RIGHT SIDEWALK WIDTH: 0.0 FT (51) BRIDGE CURB TO CURB WIDTH: 24.9 FT (52) BRIDGE OUT TO OUT WIDTH: 25.9 FT (32) APPROACH ROADWAY (W/ SHLDS) WIDTH: 23.0 FT **NO MEDIAN** (33) BRIDGE MEDIAN: (34) BRIDGE SKEW: 0 DEGREES (35) BRIDGE FLARE: NO FLARE (520) MIN VERTICAL CLEARANCE OVER RD: NO RESTRICTION (47) MIN HORIZONTAL CLEARANCE ON ROADWAY: 24.9 FT (54a) VERT UNDERCLR: NOT A HIGHWAY OR RAILROAD (54b) MIN VERTICAL UNDERCLEARANCE: NOT APPLICABLE (55a) HORZ UNDERCLR: NOT A HIGHWAY OR RAILROAD (55b) MIN HORZ UNDERCLR ON RIGHT: NOT APPLICABLE (56) MIN HORZ UNDERCLR ON LEFT: NOT APPLICABLE - NAVIGATION DATA (38) NAV CONTROL: NO NAVIGATION CONTROL (39) NAVIGATION VERTICAL CLEARANCE: N/A (116) LIFT BRIDGE VERT CLEARANCE: N/A (40) NAVIGATION HORZ CLEARANCE: N/A **PUBLICATION DATE**

19-Mar-20



(58) DECK:

(76) LENGTH OF BRIDGE IMPROVEMENT: 41.3 FT (94) BRIDGE IMPROVEMENT COST: \$263,000.00 (95) ROADWAY IMPROVEMENT COST: \$27,000.00 (96) TOTAL PROJECT COST: \$395,000.00 (97) YEAR OF IMPROVEMENT COST ESTIMATE: 2020 INSPECTION DATES (90) DATE OF LAST REGULAR INSPECTION: 1/14/2020 (91) REGULAR INSPECTION FREQUENCY (MONTHS): 24

(93b) DATE OF LAST UNDERWATER INSP (MO/YR): N/A (92b) UNDERWATER INSP FREQUENCY (MONTHS): Ν (93c) DATE OF SPECIAL INSPECTION (MO/YR): N/A (92c) SPECIAL INSP FREQUENCY (MONTHS): Ν

> **PRODUCED PURSUANT TO** PUBLIC RECORDS REQUEST This document is covered by 23 USC §409 and its production pursuant to a public document records request does not waive the provisions of §409

NATIONAL BRIDGE INVENTORY	
TENNESSEE INVENTORY AND APPRAISAL REPORT	

BRIDGE ID NUMBER: 490A2570005 BRIDGE OWNER: LAUDERDALE COUNTY FIPS CODE: 00000 ROAD NAME: COON DANCE RD. CROSSING: BRANCH LOCATION: 0.5 MI E OF GATES IDENTIFICATION (16a,b) LATITUDE: Ν 35.84668 DEGREES (17a,b) LONGITUDE: w 89.39372 DEGREES (98a) BORDER BRIDGE STATE CODE: N/A (98b) PERCENT SHARE: N/A (99) BORDER BRIDGE NUMBER: NOT APPLICABLE BRIDGE TYPE AND MATERIAL (43a) MAIN SPAN MATERIAL: STEEL (44a) APPR SPAN MATERIAL: NOT APPLICABLE (45) NUMBER OF MAIN SPANS: 1 (46) NUMBER OF APPROACH SPANS: 0 (107) TYPE OF DECK: WOOD OR TIMBER (108) TYPE OF WEARING SURFACE AND DECK PROTECTION: A) TYPE OF SURFACE: **ASPHALT B) TYPE MEMBRANE:** NONE NONE C) TYPE PROTECTION: — AGE AND SERVICE (27) YEAR THE BRIDGE WAS BUILT: 1975 (106) YEAR THE BRIDGE WAS REHABILITATED: N/A (42a) SERVICE ON BRIDGE: HIGHWAY WATERWAY (42b) UNDER BRIDGE: (28a) NUMBER OF LANES CARRIED BY BRIDGE: 2 (28b) NUMBER OF LANES UNDER THE BRIDGE: 0 GEOMETRIC DATA -(48) MAXIMUM SPAN LENGTH: 25.9 FT (49) TOTAL BRIDGE LENGTH: 25.9 FT (50a) LEFT SIDEWALK WIDTH: 0.0 FT (50b) RIGHT SIDEWALK WIDTH: 0.0 FT (51) BRIDGE CURB TO CURB WIDTH: 24.9 FT (52) BRIDGE OUT TO OUT WIDTH: 26.2 FT (32) APPROACH ROADWAY (W/ SHLDS) WIDTH: 22.0 FT **NO MEDIAN** (33) BRIDGE MEDIAN: (34) BRIDGE SKEW: 0 DEGREES (35) BRIDGE FLARE: NO FLARE (520) MIN VERTICAL CLEARANCE OVER RD: NO RESTRICTION (47) MIN HORIZONTAL CLEARANCE ON ROADWAY: 24.9 FT (54a) VERT UNDERCLR: NOT A HIGHWAY OR RAILROAD (54b) MIN VERTICAL UNDERCLEARANCE: NOT APPLICABLE (55a) HORZ UNDERCLR: NOT A HIGHWAY OR RAILROAD (55b) MIN HORZ UNDERCLR ON RIGHT: NOT APPLICABLE (56) MIN HORZ UNDERCLR ON LEFT: NOT APPLICABLE - NAVIGATION DATA (38) NAV CONTROL: NO NAVIGATION CONTROL (39) NAVIGATION VERTICAL CLEARANCE: N/A (116) LIFT BRIDGE VERT CLEARANCE: N/A (40) NAVIGATION HORZ CLEARANCE: N/A **PUBLICATION DATE**

19-Mar-20



SPECIAL CASE: 0

LOG MILE: 0.44

COUNTY SEQUENCE: 1

SUFFICIENCY RATING: 70.8

- CLASSIFICATION -(112) MEETS NBIS BRIDGE LENGTH: YES (104) NATIONAL HIGHWAY SYSTEM: NOT A NHS ROUTE (26) FUNCTIONAL CLASS: LOCAL RURAL ROAD (101) PARALLEL BRIDGE: **NO PARALLEL BRIDGE** (102) TRAFFIC DIR: 2-WAY TRAFFIC (103) TEMPORARY BRIDGE: NOT APPLICABLE (110) NATIONAL TRUCK ROUTE: NOT ON TRUCK NETWORK HISTORICAL SIGNIFICANCE HAS (37) HISTORICAL CLASS: NOT BEEN DETERMINED CONDITION RATINGS -(58) DECK: 6 (59) SUPERSTRUCTURE: 6 (60) SUBSTRUCTURE: 6 (61) STREAM CHANNEL AND CHANNEL PROTECTION: 6 (62) CULVERT CONDITION (IF APPLICABLE): Ν DESIGN LOAD AND WEIGHT POSTING (31) DESIGN LOADING: OTHER OR UNKNOWN WEIGHT POSTING (2 AXLE VEHICLES): **10 TONS** WEIGHT POSTING (3 OR MORE AXLES): **18 TONS** (70) BRIDGE POSTING CODE: 4 (41) WT POSTING STATUS: WEIGHT POSTED APPRAISAL (67) STRUCTURAL EVALUATION: 5 (68) DECK GEOMETRY: 5 (69) UNDERCLEARANCE RATING: Ν (71) WATERWAY ADEQUACY: 6 (72) APPROACH ROADWAY ALIGNMENT: 8 (36) TRAFFIC SAFETY FEATURES: 0000 (113) SCOUR CONDITION RATING: 5 RECOMMENDED IMPROVEMENTS (75) TYPE OF WORK: BRIDGE REPLACEMENT (76) LENGTH OF BRIDGE IMPROVEMENT: 47.2 FT (94) BRIDGE IMPROVEMENT COST: \$298,000.00 (95) ROADWAY IMPROVEMENT COST: \$30,000.00 (96) TOTAL PROJECT COST: \$448,000.00 (97) YEAR OF IMPROVEMENT COST ESTIMATE: 2020 INSPECTION DATES (90) DATE OF LAST REGULAR INSPECTION: 1/14/2020 (91) REGULAR INSPECTION FREQUENCY (MONTHS): 24 (93b) DATE OF LAST UNDERWATER INSP (MO/YR): N/A (92b) UNDERWATER INSP FREQUENCY (MONTHS): Ν (93c) DATE OF SPECIAL INSPECTION (MO/YR): N/A (92c) SPECIAL INSP FREQUENCY (MONTHS): Ν

> PRODUCED PURSUANT TO PUBLIC RECORDS REQUEST This document is covered by 23 USC §409 and its production pursuant to a public document records request does not waive the provisions of §409

NATIONAL BRIDGE INVENTOR TENNESSEE INVENTORY AND APPRAIS	TN
BRIDGE ID NUMBER: 490A2600001	COUNTY: LAUDERDALE
BRIDGE OWNER: LAUDERDALE COUNTY	ROUTE: 0A260
FIPS CODE: 00000	SPECIAL CASE: 0
ROAD NAME: WILKES RD.	COUNTY SEQUENCE: 1
CROSSING: TISDALE CREEK	LOG MILE: 0.12
LOCATION: 0.5 MI. S. OF HALLS	SUFFICIENCY RATING: 88.1
(16a,b) LATITUDE: N 35.82919 DEGREES	(112) MEETS NBIS BRIDGE LENGTH: YES
(17a,b) LONGITUDE: W 89.41556 DEGREES	(104) NATIONAL HIGHWAY SYSTEM: NOT A NHS ROUTE
(98a) BORDER BRIDGE STATE CODE: N/A	(26) FUNCTIONAL CLASS: LOCAL RURAL ROAD
(98b) PERCENT SHARE: N/A	(101) PARALLEL BRIDGE: NO PARALLEL BRIDGE
(99) BORDER BRIDGE NUMBER: NOT APPLICABLE	(102) TRAFFIC DIR: 2-WAY TRAFFIC
BRIDGE TYPE AND MATERIAL	(103) TEMPORARY BRIDGE: NOT APPLICABLE
(43a) MAIN SPAN MATERIAL: PRESTRESSED CONCRETE	(110) NATIONAL TRUCK ROUTE: NOT ON TRUCK NETWORK
(44a) APPR SPAN MATERIAL: NOT APPLICABLE	(37) HISTORICAL CLASS: BRIDGE IS NOT ELIGIBLE FOR THE NATIONAL REGISTER
(45) NUMBER OF MAIN SPANS: 1	CONDITION RATINGS
(46) NUMBER OF APPROACH SPANS: 0	(58) DECK: 6
(107) TYPE OF DECK: CONCRETE PRECAST PANELS	(59) SUPERSTRUCTURE: 7
(108) TYPE OF WEARING SURFACE AND DECK PROTECTION:	(60) SUBSTRUCTURE: 7
A) TYPE OF SURFACE: MONOLITHIC CONCRETE	(61) STREAM CHANNEL AND CHANNEL PROTECTION: 6
B) TYPE MEMBRANE: NONE	(62) CULVERT CONDITION (IF APPLICABLE): N
C) TYPE PROTECTION: EPOXY COATED REINFORCING	DESIGN LOAD AND WEIGHT POSTING
AGE AND SERVICE	(31) DESIGN LOADING: HS-20-44
(27) YEAR THE BRIDGE WAS BUILT: 2000	WEIGHT POSTING (2 AXLE VEHICLES): ALL LEGAL LOADS
(106) YEAR THE BRIDGE WAS REHABILITATED: N/A	WEIGHT POSTING (3 OR MORE AXLES): ALL LEGAL LOADS
(42a) SERVICE ON BRIDGE: HIGHWAY	(70) BRIDGE POSTING CODE: 5
(42b) UNDER BRIDGE: WATERWAY	(41) WT POSTING STATUS: OPEN
(28a) NUMBER OF LANES CARRIED BY BRIDGE: 2	APPRAISAL
(28b) NUMBER OF LANES UNDER THE BRIDGE: 0	(67) STRUCTURAL EVALUATION: 7
GEOMETRIC DATA	(68) DECK GEOMETRY: 5
(48) MAXIMUM SPAN LENGTH: 95.1 FT	(69) UNDERCLEARANCE RATING: N
(49) TOTAL BRIDGE LENGTH: 95.1 FT	(71) WATERWAY ADEQUACY: 7 (72) APPROACH ROADWAY ALIGNMENT: 8
(50a) LEFT SIDEWALK WIDTH: 0.0 FT	(72) APPROACH ROADWAY ALIGNMENT:8(36) TRAFFIC SAFETY FEATURES:0110
(50b) RIGHT SIDEWALK WIDTH: 0.0 FT	(113) SCOUR CONDITION RATING: 8
(51) BRIDGE CURB TO CURB WIDTH: 24 FT	
(52) BRIDGE OUT TO OUT WIDTH: 25.9 FT	
(32) APPROACH ROADWAY (W/ SHLDS) WIDTH: 24.0 FT	(75) TYPE OF WORK: NOT APPLICABLE (76) LENGTH OF BRIDGE IMPROVEMENT: N/A
(33) BRIDGE MEDIAN: NO MEDIAN	(76) LENGTH OF BRIDGE IMPROVEMENT: N/A (94) BRIDGE IMPROVEMENT COST:
(34) BRIDGE SKEW: 0 DEGREES	(95) ROADWAY IMPROVEMENT COST:
(35) BRIDGE FLARE: NO FLARE	(96) TOTAL PROJECT COST:
(520) MIN VERTICAL CLEARANCE OVER RD: NO RESTRICTION (47) MIN HORIZONTAL CLEARANCE ON ROADWAY: 24.0 FT	(97) YEAR OF IMPROVEMENT COST ESTIMATE:
(47) MIN HORIZONTAL CLEARANCE ON ROADWAY: 24.0 FT (54a) VERT UNDERCLR: NOT A HIGHWAY OR RAILROAD	INSPECTION DATES
(54b) MIN VERTICAL UNDERCLEARANCE: NOT APPLICABLE	(90) DATE OF LAST REGULAR INSPECTION: 1/14/2020
(55a) HORZ UNDERCLR: NOT A HIGHWAY OR RAILROAD	(91) REGULAR INSPECTION FREQUENCY (MONTHS): 24
(55b) MIN HORZ UNDERCLR ON RIGHT: NOT APPLICABLE	(93b) DATE OF LAST UNDERWATER INSP (MO/YR): N/A
(56) MIN HORZ UNDERCLR ON LEFT: NOT APPLICABLE	(92b) UNDERWATER INSP FREQUENCY (MONTHS):
NAVIGATION DATA	(93c) DATE OF SPECIAL INSPECTION (MO/YR):
(38) NAV CONTROL: NO NAVIGATION CONTROL	(92c) SPECIAL INSP FREQUENCY (MONTHS): N
(39) NAVIGATION VERTICAL CLEARANCE: N/A	
(116) LIFT BRIDGE VERT CLEARANCE: N/A	PRODUCED PURSUANT TO PUBLIC RECORDS REQUEST
(40) NAVIGATION HORZ CLEARANCE: N/A	This document is covered by 23 USC \$409
PUBLICATION DATE	and its production pursuant to a public
	document records request does not

19-Mar-20

document records request does not waive the provisions of §409

NATIONAL BRIDGE INVENTOR TENNESSEE INVENTORY AND APPRAIS	
BRIDGE ID NUMBER: 490A2610001	COUNTY: LAUDERDALE
BRIDGE OWNER: LAUDERDALE COUNTY	ROUTE: 0A261
FIPS CODE: 00000	SPECIAL CASE: 0
ROAD NAME: HEATHCOTT RD.	COUNTY SEQUENCE: 1
CROSSING: TISDALE CREEK	LOG MILE: 1.08
LOCATION: 1.5 MI. S. OF HALLS	SUFFICIENCY RATING: 98.2
IDENTIFICATION	CLASSIFICATION
(16a,b) LATITUDE: N 35.82344 DEGREES	(112) MEETS NBIS BRIDGE LENGTH: YES
(17a,b) LONGITUDE: W 89.42436 DEGREES	(104) NATIONAL HIGHWAY SYSTEM: NOT A NHS ROUTE
(98a) BORDER BRIDGE STATE CODE: N/A	(26) FUNCTIONAL CLASS: LOCAL RURAL ROAD
(98b) PERCENT SHARE: N/A	(101) PARALLEL BRIDGE: NO PARALLEL BRIDGE
(99) BORDER BRIDGE NUMBER: NOT APPLICABLE	(102) TRAFFIC DIR: 2-WAY TRAFFIC
BRIDGE TYPE AND MATERIAL	(103) TEMPORARY BRIDGE: NOT APPLICABLE
(43a) MAIN SPAN MATERIAL: PRESTRESSED CONCRETE CONTINUOUS	(110) NATIONAL TRUCK ROUTE: NOT ON TRUCK NETWORK (37) HISTORICAL CLASS: BRIDGE IS NOT ELIGIBLE FOR THE NATIONAL REGISTER
(44a) APPR SPAN MATERIAL: NOT APPLICABLE	
(45) NUMBER OF MAIN SPANS: 3	(58) DECK: 8
(46) NUMBER OF APPROACH SPANS: 0	(59) SUPERSTRUCTURE: 8
(107) TYPE OF DECK: CONCRETE CAST-IN-PLACE	(60) SUBSTRUCTURE: 7
(108) TYPE OF WEARING SURFACE AND DECK PROTECTION:	
A) TYPE OF SURFACE: MONOLITHIC CONCRETE	
B) TYPE MEMBRANE: NONE	(62) CULVERT CONDITION (IF APPLICABLE): N
C) TYPE PROTECTION: EPOXY COATED REINFORCING	DESIGN LOAD AND WEIGHT POSTING
AGE AND SERVICE	(31) DESIGN LOADING: HS-20-44
(27) YEAR THE BRIDGE WAS BUILT: 2003	WEIGHT POSTING (2 AXLE VEHICLES): ALL LEGAL LOADS
(106) YEAR THE BRIDGE WAS REHABILITATED: N/A	WEIGHT POSTING (3 OR MORE AXLES): ALL LEGAL LOADS
(42a) SERVICE ON BRIDGE: HIGHWAY	(70) BRIDGE POSTING CODE: 5
(42b) UNDER BRIDGE: WATERWAY	(41) WT POSTING STATUS: OPEN
(28a) NUMBER OF LANES CARRIED BY BRIDGE: 2	APPRAISAL
(28b) NUMBER OF LANES UNDER THE BRIDGE: 0	(67) STRUCTURAL EVALUATION: 7
GEOMETRIC DATA	(68) DECK GEOMETRY: 5
(48) MAXIMUM SPAN LENGTH: 58.4 FT	(69) UNDERCLEARANCE RATING: N
(49) TOTAL BRIDGE LENGTH: 179.8 FT	(71) WATERWAY ADEQUACY: 8
(50a) LEFT SIDEWALK WIDTH: 0.0 FT	(72) APPROACH ROADWAY ALIGNMENT: 8
(50b) RIGHT SIDEWALK WIDTH: 0.0 FT	(36) TRAFFIC SAFETY FEATURES: 1111
(51) BRIDGE CURB TO CURB WIDTH: 22 FT	(113) SCOUR CONDITION RATING: 8
(52) BRIDGE OUT TO OUT WIDTH: 24.3 FT	RECOMMENDED IMPROVEMENTS
(32) APPROACH ROADWAY (W/ SHLDS) WIDTH: 24.0 FT	(75) TYPE OF WORK: NOT APPLICABLE
(33) BRIDGE MEDIAN: NO MEDIAN	(76) LENGTH OF BRIDGE IMPROVEMENT: N/A
(34) BRIDGE SKEW: 45 DEGREES	(94) BRIDGE IMPROVEMENT COST:
(35) BRIDGE FLARE: NO FLARE	(95) ROADWAY IMPROVEMENT COST:
(520) MIN VERTICAL CLEARANCE OVER RD: NO RESTRICTION	(96) TOTAL PROJECT COST:
(47) MIN HORIZONTAL CLEARANCE ON ROADWAY: 22.0 FT	(97) YEAR OF IMPROVEMENT COST ESTIMATE:
(54a) VERT UNDERCLR: NOT A HIGHWAY OR RAILROAD	INSPECTION DATES
(54b) MIN VERTICAL UNDERCLEARANCE: NOT APPLICABLE	(90) DATE OF LAST REGULAR INSPECTION: 1/15/2020
(55a) HORZ UNDERCLR: NOT A HIGHWAY OR RAILROAD	(91) REGULAR INSPECTION FREQUENCY (MONTHS): 24
(55b) MIN HORZ UNDERCLR ON RIGHT: NOT A PLICABLE	(93b) DATE OF LAST UNDERWATER INSP (MO/YR): N/A
(56) MIN HORZ UNDERCLR ON LEFT: NOT APPLICABLE	(92b) UNDERWATER INSP FREQUENCY (MONTHS): N
	(93c) DATE OF SPECIAL INSPECTION (MO/YR): N/A
(38) NAV CONTROL: NO NAVIGATION CONTROL	(92c) SPECIAL INSP_FREQUENCY (MONTHS):
(39) NAVIGATION VERTICAL CLEARANCE: N/A	
(116) LIFT BRIDGE VERT CLEARANCE: N/A	PRODUCED PURSUANT TO
(40) NAVIGATION HORZ CLEARANCE: N/A	PUBLIC RECORDS REQUEST
	This document is covered by 23 USC §409 and its production pursuant to a public
PUBLICATION DATE	and its production pursuant to a public document records request does not

19-Mar-20

document records request does not waive the provisions of §409

BRIDGE ID NUMBER: 490A2630001 BRIDGE OWNER: LAUDERDALE COUNTY FIPS CODE: 00000 ROAD NAME: DR. PARKS RD. CROSSING: BRANCH LOCATION: 2 MI. S.W. OF HALLS IDENTIFICATION (16a,b) LATITUDE: Ν 35.83560 DEGREES (17a,b) LONGITUDE: w 89.43178 DEGREES (98a) BORDER BRIDGE STATE CODE: N/A (98b) PERCENT SHARE: N/A (99) BORDER BRIDGE NUMBER: NOT APPLICABLE BRIDGE TYPE AND MATERIAL (43a) MAIN SPAN MATERIAL: STEEL (44a) APPR SPAN MATERIAL: NOT APPLICABLE (45) NUMBER OF MAIN SPANS: 1 (46) NUMBER OF APPROACH SPANS: 0 WOOD OR TIMBER (107) TYPE OF DECK: (108) TYPE OF WEARING SURFACE AND DECK PROTECTION: A) TYPE OF SURFACE: ASPHALT **B) TYPE MEMBRANE:** NONE NONE C) TYPE PROTECTION: — AGE AND SERVICE (27) YEAR THE BRIDGE WAS BUILT: 1975 (106) YEAR THE BRIDGE WAS REHABILITATED: N/A (42a) SERVICE ON BRIDGE: HIGHWAY WATERWAY (42b) UNDER BRIDGE: (28a) NUMBER OF LANES CARRIED BY BRIDGE: 2 (28b) NUMBER OF LANES UNDER THE BRIDGE: 0 GEOMETRIC DATA -(48) MAXIMUM SPAN LENGTH: 29.9 FT (49) TOTAL BRIDGE LENGTH: 29.9 FT (50a) LEFT SIDEWALK WIDTH: 0.0 FT (50b) RIGHT SIDEWALK WIDTH: 00 FT (51) BRIDGE CURB TO CURB WIDTH: 22.6 FT (52) BRIDGE OUT TO OUT WIDTH: 24 FT (32) APPROACH ROADWAY (W/ SHLDS) WIDTH: 24.0 FT (33) BRIDGE MEDIAN: NO MEDIAN (34) BRIDGE SKEW: 0 DEGREES (35) BRIDGE FLARE: **NO FLARE** (520) MIN VERTICAL CLEARANCE OVER RD: NO RESTRICTION (47) MIN HORIZONTAL CLEARANCE ON ROADWAY: 22.6 FT (54a) VERT UNDERCLR: NOT A HIGHWAY OR RAILROAD (54b) MIN VERTICAL UNDERCLEARANCE: NOT APPLICABLE (55a) HORZ UNDERCLR: NOT A HIGHWAY OR RAILROAD (55b) MIN HORZ UNDERCLR ON RIGHT: NOT APPLICABLE (56) MIN HORZ UNDERCLR ON LEFT: NOT APPLICABLE - NAVIGATION DATA (38) NAV CONTROL: **NO NAVIGATION CONTROL** (39) NAVIGATION VERTICAL CLEARANCE: N/A (116) LIFT BRIDGE VERT CLEARANCE: N/A (40) NAVIGATION HORZ CLEARANCE: N/A



COUNTY: LAUDERDALE ROUTE: 0A263

SPECIAL CASE: 0

COUNTY SEQUENCE: 1

LOG MILE: 0.26

SUFFICIENCY RATING: 39.9

CLASSIFICATION .

(26)FUNCTIONAL CLASS:LOCAL R(101)PARALLEL BRIDGE:NO PARALL(102)TRAFFIC DIR:2-W	-
	c
(58) DECK: (59) SUPERSTRUCTURE:	6 6
(60) SUBSTRUCTURE:	5
(61) STREAM CHANNEL AND CHANNEL PROTECTION:	7
(62) CULVERT CONDITION (IF APPLICABLE):	, N
DESIGN LOAD AND WEIGHT POSTIN	
WEIGHT POSTING (2 AXLE VEHICLES):	5 TONS
WEIGHT POSTING (3 OR MORE AXLES):	5 TONS
(70) BRIDGE POSTING CODE:	3
(41) WT POSTING STATUS: WEIGHT POSTED	•
APPRAISAL	
(67) STRUCTURAL EVALUATION	3
(67) STRUCTURAL EVALUATION: (68) DECK GEOMETRY:	3 5
(67) STRUCTURAL EVALUATION:(68) DECK GEOMETRY:(69) UNDERCLEARANCE RATING:	3 5 N
(68) DECK GEOMETRY:	5
(68) DECK GEOMETRY: (69) UNDERCLEARANCE RATING:	5 N
(68) DECK GEOMETRY: (69) UNDERCLEARANCE RATING: (71) WATERWAY ADEQUACY:	5 N 6
(68) DECK GEOMETRY:(69) UNDERCLEARANCE RATING:(71) WATERWAY ADEQUACY:(72) APPROACH ROADWAY ALIGNMENT:	5 N 6 8
 (68) DECK GEOMETRY: (69) UNDERCLEARANCE RATING: (71) WATERWAY ADEQUACY: (72) APPROACH ROADWAY ALIGNMENT: (36) TRAFFIC SAFETY FEATURES: 	5 N 6 8 0000
 (68) DECK GEOMETRY: (69) UNDERCLEARANCE RATING: (71) WATERWAY ADEQUACY: (72) APPROACH ROADWAY ALIGNMENT: (36) TRAFFIC SAFETY FEATURES: (113) SCOUR CONDITION RATING: 	5 N 6 8 0000
 (68) DECK GEOMETRY: (69) UNDERCLEARANCE RATING: (71) WATERWAY ADEQUACY: (72) APPROACH ROADWAY ALIGNMENT: (36) TRAFFIC SAFETY FEATURES: (113) SCOUR CONDITION RATING: RECOMMENDED IMPROVEMENTS	5 N 6 8 0000
 (68) DECK GEOMETRY: (69) UNDERCLEARANCE RATING: (71) WATERWAY ADEQUACY: (72) APPROACH ROADWAY ALIGNMENT: (36) TRAFFIC SAFETY FEATURES: (113) SCOUR CONDITION RATING: RECOMMENDED IMPROVEMENTS (75) TYPE OF WORK: BRIDGE REHABILITATION	5 N 6 8 0000 5
 (68) DECK GEOMETRY: (69) UNDERCLEARANCE RATING: (71) WATERWAY ADEQUACY: (72) APPROACH ROADWAY ALIGNMENT: (36) TRAFFIC SAFETY FEATURES: (113) SCOUR CONDITION RATING: RECOMMENDED IMPROVEMENTS (75) TYPE OF WORK: BRIDGE REHABILITATION (76) LENGTH OF BRIDGE IMPROVEMENT:	5 N 6 8 0000 5 29.9 FT
 (68) DECK GEOMETRY: (69) UNDERCLEARANCE RATING: (71) WATERWAY ADEQUACY: (72) APPROACH ROADWAY ALIGNMENT: (36) TRAFFIC SAFETY FEATURES: (113) SCOUR CONDITION RATING: RECOMMENDED IMPROVEMENTS (75) TYPE OF WORK: BRIDGE REHABILITATION (76) LENGTH OF BRIDGE IMPROVEMENT: (94) BRIDGE IMPROVEMENT COST: (95) ROADWAY IMPROVEMENT COST: (96) TOTAL PROJECT COST:	5 N 6 8 0000 5 29.9 FT \$137,000.00
 (68) DECK GEOMETRY: (69) UNDERCLEARANCE RATING: (71) WATERWAY ADEQUACY: (72) APPROACH ROADWAY ALIGNMENT: (36) TRAFFIC SAFETY FEATURES: (113) SCOUR CONDITION RATING: RECOMMENDED IMPROVEMENTS (75) TYPE OF WORK: BRIDGE REHABILITATION (76) LENGTH OF BRIDGE IMPROVEMENT: (94) BRIDGE IMPROVEMENT COST: (95) ROADWAY IMPROVEMENT COST:	5 N 6 8 0000 5 29.9 FT \$137,000.00 \$14,000.00
 (68) DECK GEOMETRY: (69) UNDERCLEARANCE RATING: (71) WATERWAY ADEQUACY: (72) APPROACH ROADWAY ALIGNMENT: (36) TRAFFIC SAFETY FEATURES: (113) SCOUR CONDITION RATING: RECOMMENDED IMPROVEMENTS (75) TYPE OF WORK: BRIDGE REHABILITATION (76) LENGTH OF BRIDGE IMPROVEMENT: (94) BRIDGE IMPROVEMENT COST: (95) ROADWAY IMPROVEMENT COST: (96) TOTAL PROJECT COST:	5 N 6 8 0000 5 29.9 FT \$137,000.00 \$14,000.00 \$206,000.00
 (68) DECK GEOMETRY: (69) UNDERCLEARANCE RATING: (71) WATERWAY ADEQUACY: (72) APPROACH ROADWAY ALIGNMENT: (36) TRAFFIC SAFETY FEATURES: (113) SCOUR CONDITION RATING: RECOMMENDED IMPROVEMENTS (75) TYPE OF WORK: BRIDGE REHABILITATION (76) LENGTH OF BRIDGE IMPROVEMENT: (94) BRIDGE IMPROVEMENT COST: (95) ROADWAY IMPROVEMENT COST: (96) TOTAL PROJECT COST: (97) YEAR OF IMPROVEMENT COST ESTIMATE:	5 N 6 8 0000 5 29.9 FT \$137,000.00 \$14,000.00 \$206,000.00
 (68) DECK GEOMETRY: (69) UNDERCLEARANCE RATING: (71) WATERWAY ADEQUACY: (72) APPROACH ROADWAY ALIGNMENT: (36) TRAFFIC SAFETY FEATURES: (113) SCOUR CONDITION RATING: RECOMMENDED IMPROVEMENTS (75) TYPE OF WORK: BRIDGE REHABILITATION (76) LENGTH OF BRIDGE IMPROVEMENT: (94) BRIDGE IMPROVEMENT COST: (95) ROADWAY IMPROVEMENT COST: (96) TOTAL PROJECT COST: (97) YEAR OF IMPROVEMENT COST ESTIMATE: INSPECTION DATES	5 N 6 8 0000 5 29.9 FT \$137,000.00 \$14,000.00 \$206,000.00 2020
 (68) DECK GEOMETRY: (69) UNDERCLEARANCE RATING: (71) WATERWAY ADEQUACY: (72) APPROACH ROADWAY ALIGNMENT: (36) TRAFFIC SAFETY FEATURES: (113) SCOUR CONDITION RATING: RECOMMENDED IMPROVEMENTS (75) TYPE OF WORK: BRIDGE REHABILITATION (76) LENGTH OF BRIDGE IMPROVEMENT: (94) BRIDGE IMPROVEMENT COST: (95) ROADWAY IMPROVEMENT COST: (96) TOTAL PROJECT COST: (97) YEAR OF IMPROVEMENT COST ESTIMATE: INSPECTION DATES (90) DATE OF LAST REGULAR INSPECTION:	5 N 6 8 0000 5 29.9 FT \$137,000.00 \$14,000.00 \$206,000.00 2020 1/9/2020
 (68) DECK GEOMETRY: (69) UNDERCLEARANCE RATING: (71) WATERWAY ADEQUACY: (72) APPROACH ROADWAY ALIGNMENT: (36) TRAFFIC SAFETY FEATURES: (113) SCOUR CONDITION RATING: RECOMMENDED IMPROVEMENTS (75) TYPE OF WORK: BRIDGE REHABILITATION (76) LENGTH OF BRIDGE IMPROVEMENT: (94) BRIDGE IMPROVEMENT COST: (95) ROADWAY IMPROVEMENT COST: (96) TOTAL PROJECT COST: (97) YEAR OF IMPROVEMENT COST ESTIMATE: INSPECTION DATES (90) DATE OF LAST REGULAR INSPECTION: (91) REGULAR INSPECTION FREQUENCY (MONTHS): (93b) DATE OF LAST UNDERWATER INSP (MO/YR): (92b) UNDERWATER INSP FREQUENCY (MONTHS):	5 N 6 8 0000 5 29.9 FT \$137,000.00 \$14,000.00 \$206,000.00 2020 1/9/2020 24
 (68) DECK GEOMETRY: (69) UNDERCLEARANCE RATING: (71) WATERWAY ADEQUACY: (72) APPROACH ROADWAY ALIGNMENT: (36) TRAFFIC SAFETY FEATURES: (113) SCOUR CONDITION RATING: RECOMMENDED IMPROVEMENTS (75) TYPE OF WORK: BRIDGE REHABILITATION (76) LENGTH OF BRIDGE IMPROVEMENT: (94) BRIDGE IMPROVEMENT COST: (95) ROADWAY IMPROVEMENT COST: (96) TOTAL PROJECT COST: (97) YEAR OF IMPROVEMENT COST ESTIMATE: INSPECTION DATES (90) DATE OF LAST REGULAR INSPECTION: (93b) DATE OF LAST UNDERWATER INSP (MO/YR):	5 N 6 8 0000 5 29.9 FT \$137,000.00 \$14,000.00 \$206,000.00 2020 1/9/2020 24 N/A

PRODUCED PURSUANT TO PUBLIC RECORDS REQUEST This document is covered by 23 USC §409 and its production pursuant to a public document records request does not waive the provisions of §409

NATIONAL BRIDGE INVENTOR TENNESSEE INVENTORY AND APPRAIS	TN
BRIDGE ID NUMBER: 490A2630003 BRIDGE OWNER: LAUDERDALE COUNTY	COUNTY: LAUDERDALE ROUTE: 0A263
FIPS CODE: 00000	SPECIAL CASE: 0
ROAD NAME: DR. PARKS RD.	COUNTY SEQUENCE: 1
CROSSING: BRANCH	LOG MILE: 1.07
LOCATION: 1.5 MI. E OF SR3	SUFFICIENCY RATING: 93.7
(16a,b) LATITUDE: N 35.82682 DEGREES	(112) MEETS NBIS BRIDGE LENGTH: YES
(17a,b) LONGITUDE: W 89.44045 DEGREES	(104) NATIONAL HIGHWAY SYSTEM: NOT A NHS ROUTE
(98a) BORDER BRIDGE STATE CODE: N/A	(26) FUNCTIONAL CLASS: LOCAL RURAL ROAD
(98b) PERCENT SHARE: N/A	(101) PARALLEL BRIDGE: NO PARALLEL BRIDGE
(99) BORDER BRIDGE NUMBER: NOT APPLICABLE	(102) TRAFFIC DIR: 2-WAY TRAFFIC
BRIDGE TYPE AND MATERIAL	(103) TEMPORARY BRIDGE: NOT APPLICABLE
	(110) NATIONAL TRUCK ROUTE: NOT ON TRUCK NETWORK
(43a) MAIN SPAN MATERIAL: PRESTRESSED CONCRETE (44a) APPR SPAN MATERIAL: NOT APPLICABLE	(37) HISTORICAL CLASS: HISTORICAL SIGNIFICANCE HAS
(45) NUMBER OF MAIN SPANS: 1	(58) DECK: 7
(46) NUMBER OF APPROACH SPANS: 0	(59) SUPERSTRUCTURE: 7
(107) TYPE OF DECK: CONCRETE CAST-IN-PLACE	(60) SUBSTRUCTURE: 7
	(61) STREAM CHANNEL AND CHANNEL PROTECTION: 6
A) TYPE OF SURFACE: MONOLITHIC CONCRETE	(62) CULVERT CONDITION (IF APPLICABLE):
B) TYPE MEMBRANE: NONE C) TYPE PROTECTION: NONE	DESIGN LOAD AND WEIGHT POSTING
,	(31) DESIGN LOADING: OTHER OR UNKNOWN
AGE AND SERVICE	WEIGHT POSTING (2 AXLE VEHICLES): ALL LEGAL LOADS
(27) YEAR THE BRIDGE WAS BUILT: 2009	WEIGHT POSTING (3 OR MORE AXLES): ALL LEGAL LOADS
(106) YEAR THE BRIDGE WAS REHABILITATED: N/A	(70) BRIDGE POSTING CODE: 5
(42a) SERVICE ON BRIDGE: HIGHWAY	(41) WT POSTING STATUS: OPEN
(42b) UNDER BRIDGE: WATERWAY	APPRAISAL
(28a) NUMBER OF LANES CARRIED BY BRIDGE:2(28b) NUMBER OF LANES UNDER THE BRIDGE:0	(67) STRUCTURAL EVALUATION: 6
	(68) DECK GEOMETRY: 6
	(69) UNDERCLEARANCE RATING: N
(48) MAXIMUM SPAN LENGTH: 70.0 FT	(71) WATERWAY ADEQUACY: 8
(49) TOTAL BRIDGE LENGTH: 70.0 FT (50a) LEFT SIDEWALK WIDTH: 0.0 FT	(72) APPROACH ROADWAY ALIGNMENT: 8
(50a) LEFT SIDEWALK WIDTH: 0.0 FT (50b) RIGHT SIDEWALK WIDTH: 0.0 FT	(36) TRAFFIC SAFETY FEATURES: 1111
(51) BRIDGE CURB TO CURB WIDTH: 24 FT	(113) SCOUR CONDITION RATING: 5
(52) BRIDGE OUT TO OUT WIDTH: 25.9 FT	RECOMMENDED IMPROVEMENTS
(32) APPROACH ROADWAY (W/ SHLDS) WIDTH: 24.0 FT	(75) TYPE OF WORK: NOT APPLICABLE
(33) BRIDGE MEDIAN: NO MEDIAN	(76) LENGTH OF BRIDGE IMPROVEMENT: N/A
(34) BRIDGE SKEW: 0 DEGREES	(94) BRIDGE IMPROVEMENT COST:
(35) BRIDGE FLARE: NO FLARE	(95) ROADWAY IMPROVEMENT COST:
(520) MIN VERTICAL CLEARANCE OVER RD: NO RESTRICTION	(96) TOTAL PROJECT COST:
(47) MIN HORIZONTAL CLEARANCE ON ROADWAY: 24.0 FT	(97) YEAR OF IMPROVEMENT COST ESTIMATE:
(54a) VERT UNDERCLR: NOT A HIGHWAY OR RAILROAD	INSPECTION DATES
(54b) MIN VERTICAL UNDERCLEARANCE: NOT APPLICABLE	(90) DATE OF LAST REGULAR INSPECTION: 1/13/2020
(55a) HORZ UNDERCLR: NOT A HIGHWAY OR RAILROAD	(91) REGULAR INSPECTION FREQUENCY (MONTHS): 24
(55b) MIN HORZ UNDERCLR ON RIGHT: NOT APPLICABLE	(93b) DATE OF LAST UNDERWATER INSP (MO/YR): N/A
(56) MIN HORZ UNDERCLR ON LEFT: NOT APPLICABLE	(92b) UNDERWATER INSP FREQUENCY (MONTHS): N
	(93c) DATE OF SPECIAL INSPECTION (MO/YR):
(38) NAV CONTROL: NO NAVIGATION CONTROL	(92c) SPECIAL INSP_FREQUENCY (MONTHS):
(39) NAVIGATION VERTICAL CLEARANCE: N/A	PRODUCED PURSUANT TO
(116) LIFT BRIDGE VERT CLEARANCE: N/A (40) NAVIGATION HORZ CLEARANCE: N/A	PUBLIC RECORDS REQUEST
	This document is covered by 23 USC §409
PUBLICATION DATE 19-Mar-20	and its production pursuant to a public document records request does not waive the provisions of \$409

waive the provisions of §409

ROAD NAME: DR. PARKS RD. CROSSING: TISDALE CREEK LOCATION: 1.9 MI. E. OF SR3 IDENTIFICATION	COUNTY SEQUENCE: 1 LOG MILE: 1.93 SUFFICIENCY RATING: 96.0 CLASSIFICATION
(16a,b) LATITUDE:N35.81742DEGREES(17a,b) LONGITUDE:W89.44939DEGREES(98a) BORDER BRIDGE STATE CODE:N/A(98b) PERCENT SHARE:N/A(99) BORDER BRIDGE NUMBER:NOT APPLICABLEBRIDGE TYPE AND MATERIAL(43a) MAIN SPAN MATERIAL:CONCRETE CONTINUOUS(44a) APPR SPAN MATERIAL:NOT APPLICABLE	(112) MEETS NBIS BRIDGE LENGTH:YES(104) NATIONAL HIGHWAY SYSTEM:NOT A NHS ROUTE(26) FUNCTIONAL CLASS:LOCAL RURAL ROAD(101) PARALLEL BRIDGE:NO PARALLEL BRIDGE(102) TRAFFIC DIR:2-WAY TRAFFIC(103) TEMPORARY BRIDGE:NOT APPLICABLE(110) NATIONAL TRUCK ROUTE:NOT ON TRUCK NETWORK(37) HISTORICAL CLASS:HISTORICAL SIGNIFICANCE HAS NOT BEEN DETERMINED
(45) NUMBER OF MAIN SPANS:2(46) NUMBER OF APPROACH SPANS:0(107) TYPE OF DECK:CONCRETE CAST-IN-PLACE(108) TYPE OF WEARING SURFACE AND DECK PROTECTION:A) TYPE OF SURFACE:A) TYPE OF SURFACE:ASPHALTB) TYPE MEMBRANE:NONEC) TYPE PROTECTION:NONEAGE AND SERVICE(27) YEAR THE BRIDGE WAS BUILT:(106) YEAR THE BRIDGE WAS REHABILITATED:N/A(42a) SERVICE ON BRIDGE:HIGHWAY(42b) UNDER BRIDGE:WATERWAY(28a) NUMBER OF LANES CARRIED BY BRIDGE:2(28b) NUMBER OF LANES UNDER THE BRIDGE:0GEOMETRIC DATA(48) MAXIMUM SPAN LENGTH:9.8 FT(49) TOTAL BRIDGE LENGTH:23.0 FT(50a) LEFT SIDEWALK WIDTH:0.0 FT(50b) RIGHT SIDEWALK WIDTH:0.0 FT(51) BRIDGE CURB TO CURB WIDTH:26.2 FT(52) BRIDGE OUT TO OUT WIDTH:30.5 FT(33) BRIDGE MEDIAN:NO MEDIAN(34) BRIDGE SKEW:15 DEGREES(35) BRIDGE FLARE:NO FLARE(520) MIN VERTICAL CLEARANCE OVER RD:NO RESTRICTION	CONDITION RATINGS (58) DECK: N (59) SUPERSTRUCTURE: N (60) SUBSTRUCTURE: N (61) STREAM CHANNEL AND CHANNEL PROTECTION: 6 (62) CULVERT CONDITION (IF APPLICABLE): 6 (51) DESIGN LOAD AND WEIGHT POSTING 6 (52) CULVERT CONDITION (IF APPLICABLE): 6 (53) DESIGN LOAD AND WEIGHT POSTING 6 (31) DESIGN LOADING: HS-20-44 WEIGHT POSTING (2 AXLE VEHICLES): ALL LEGAL LOADS WEIGHT POSTING (3 OR MORE AXLES): ALL LEGAL LOADS (70) BRIDGE POSTING CODE: 5 (41) WT POSTING STATUS: OPEN (67) STRUCTURAL EVALUATION: 6 (68) DECK GEOMETRY: 5 (69) UNDERCLEARANCE RATING: N (71) WATERWAY ADEQUACY: 6 (72) APPROACH ROADWAY ALIGNMENT: 6 (36) TRAFFIC SAFETY FEATURES: 0000 (113) SCOUR CONDITION RATING: 8 C75) TYPE OF WORK: NOT APPLICABLE (75) TYPE OF WORK: NOT APPLICABLE (76) LENGTH OF BRIDGE IMPROVEMENT: N/A (94) BRIDGE IMPROVEMENT COST: (94) BRIDGE IMPROVEMENT
(47) MIN HORIZONTAL CLEARANCE ON ROADWAY: 25.9 FT (54a) VERT UNDERCLR: NOT A HIGHWAY OR RAILROAD (54b) MIN VERTICAL UNDERCLEARANCE: NOT APPLICABLE (55a) HORZ UNDERCLR: NOT A HIGHWAY OR RAILROAD (55b) MIN HORZ UNDERCLR ON RIGHT: NOT APPLICABLE (56) MIN HORZ UNDERCLR ON LEFT: NOT APPLICABLE (56) MIN HORZ UNDERCLR ON LEFT: NOT APPLICABLE (38) NAV CONTROL: NO NAVIGATION CONTROL (39) NAVIGATION VERTICAL CLEARANCE: N/A	(97) YEAR OF IMPROVEMENT COST ESTIMATE:INSPECTION DATES(90) DATE OF LAST REGULAR INSPECTION:1/13/2020(91) REGULAR INSPECTION FREQUENCY (MONTHS):24(93b) DATE OF LAST UNDERWATER INSP (MO/YR):N/A(92b) UNDERWATER INSP FREQUENCY (MONTHS):N(93c) DATE OF SPECIAL INSP FREQUENCY (MONTHS):N/A(92c) SPECIAL INSP FREQUENCY (MONTHS):N
(39) NAVIGATION VERTICAL CLEARANCE: N/A (116) LIFT BRIDGE VERT CLEARANCE: N/A (40) NAVIGATION HORZ CLEARANCE: N/A PUBLICATION DATE	PRODUCED PURSUANT TO PUBLIC RECORDS REQUEST This document is covered by 23 USC §409 and its production pursuant to a public document records request does not

19-Mar-20

1ar-20

document records request does not waive the provisions of §409

NATIONAL BRIDGE INVENTORY
TENNESSEE INVENTORY AND APPRAISAL REPORT

BRIDGE ID NUMBER: 490A2630007 BRIDGE OWNER: LAUDERDALE COUNTY FIPS CODE: 00000 ROAD NAME: DR. PARKS RD. CROSSING: BRANCH LOCATION: 2.6 MI. E. OF SR3 IDENTIFICATION (16a,b) LATITUDE: Ν 35.80917 DEGREES (17a,b) LONGITUDE: w 89.45553 DEGREES (98a) BORDER BRIDGE STATE CODE: N/A (98b) PERCENT SHARE: N/A (99) BORDER BRIDGE NUMBER: NOT APPLICABLE BRIDGE TYPE AND MATERIAL (43a) MAIN SPAN MATERIAL: STEEL (44a) APPR SPAN MATERIAL: NOT APPLICABLE (45) NUMBER OF MAIN SPANS: 1 (46) NUMBER OF APPROACH SPANS: 0 (107) TYPE OF DECK: WOOD OR TIMBER (108) TYPE OF WEARING SURFACE AND DECK PROTECTION: A) TYPE OF SURFACE: ASPHALT **B) TYPE MEMBRANE:** NONE NONE C) TYPE PROTECTION: — AGE AND SERVICE (27) YEAR THE BRIDGE WAS BUILT: 2004 (106) YEAR THE BRIDGE WAS REHABILITATED: N/A (42a) SERVICE ON BRIDGE: HIGHWAY WATERWAY (42b) UNDER BRIDGE: (28a) NUMBER OF LANES CARRIED BY BRIDGE: 2 (28b) NUMBER OF LANES UNDER THE BRIDGE: 0 GEOMETRIC DATA -(48) MAXIMUM SPAN LENGTH: 30.8 FT (49) TOTAL BRIDGE LENGTH: 30.8 FT (50a) LEFT SIDEWALK WIDTH: 0.0 FT (50b) RIGHT SIDEWALK WIDTH: 00 FT (51) BRIDGE CURB TO CURB WIDTH: 22.3 FT (52) BRIDGE OUT TO OUT WIDTH: 24 FT (32) APPROACH ROADWAY (W/ SHLDS) WIDTH: 22.0 FT (33) BRIDGE MEDIAN: NO MEDIAN (34) BRIDGE SKEW: 0 DEGREES (35) BRIDGE FLARE: **NO FLARE** (520) MIN VERTICAL CLEARANCE OVER RD: NO RESTRICTION (47) MIN HORIZONTAL CLEARANCE ON ROADWAY: 22.3 FT (54a) VERT UNDERCLR: NOT A HIGHWAY OR RAILROAD (54b) MIN VERTICAL UNDERCLEARANCE: NOT APPLICABLE (55a) HORZ UNDERCLR: NOT A HIGHWAY OR RAILROAD (55b) MIN HORZ UNDERCLR ON RIGHT: NOT APPLICABLE (56) MIN HORZ UNDERCLR ON LEFT: NOT APPLICABLE NAVIGATION DATA (38) NAV CONTROL: **NO NAVIGATION CONTROL** (39) NAVIGATION VERTICAL CLEARANCE: N/A (116) LIFT BRIDGE VERT CLEARANCE: N/A (40) NAVIGATION HORZ CLEARANCE: N/A



ROUTE: 0A263

- SPECIAL CASE: 0
- COUNTY SEQUENCE: 1
 - LOG MILE: 2.66
- SUFFICIENCY RATING: 68.8

- CLASSIFICATION

(58) DECK: 6	
	,
(59) SUPERSTRUCTURE: 6	,
(60) SUBSTRUCTURE: 6	,
(61) STREAM CHANNEL AND CHANNEL PROTECTION: 6	,
(62) CULVERT CONDITION (IF APPLICABLE):	i
DESIGN LOAD AND WEIGHT POSTING	-
(31) DESIGN LOADING: OTHER OR UNKNOWN	I
WEIGHT POSTING (2 AXLE VEHICLES): 12 TONS	;
WEIGHT POSTING (3 OR MORE AXLES): 21 TONS	;
(70) BRIDGE POSTING CODE: 4	ł
(41) WT POSTING STATUS: WEIGHT POSTED	
APPRAISAL	-
(67) STRUCTURAL EVALUATION: 5	5
(68) DECK GEOMETRY: 4	ł
(69) UNDERCLEARANCE RATING: N	I
(71) WATERWAY ADEQUACY: 6	;
(72) APPROACH ROADWAY ALIGNMENT: 8	3
(36) TRAFFIC SAFETY FEATURES: 0000)
(113) SCOUR CONDITION RATING: 5	;
RECOMMENDED IMPROVEMENTS	-
(75) TYPE OF WORK: BRIDGE REHABILITATION	
(76) LENGTH OF BRIDGE IMPROVEMENT: 30.8 F	т
(94) BRIDGE IMPROVEMENT COST: \$157,000.00	D
(95) ROADWAY IMPROVEMENT COST: \$16,000.00	D
(96) TOTAL PROJECT COST: \$236,000.00	D
(97) YEAR OF IMPROVEMENT COST ESTIMATE: 202	0
INSPECTION DATES	
(90) DATE OF LAST REGULAR INSPECTION: 1/13/2020	,
(91) REGULAR INSPECTION FREQUENCY (MONTHS): 24	
(93b) DATE OF LAST UNDERWATER INSP (MO/YR): N/A	
(92b) UNDERWATER INSP FREQUENCY (MONTHS):	
(93c) DATE OF SPECIAL INSPECTION (MO/YR): N/A	
(92c) SPECIAL INSP FREQUENCY (MONTHS):	J

PRODUCED PURSUANT TO PUBLIC RECORDS REQUEST This document is covered by 23 USC §409 and its production pursuant to a public document records request does not waive the provisions of §409

NATIONAL BRIDGE INVENTOR TENNESSEE INVENTORY AND APPRAIS	TN		
BRIDGE ID NUMBER: 490A2660003	COUNTY: LAUDERDALE		
BRIDGE ID NOMBER: 4304200003 BRIDGE OWNER: LAUDERDALE COUNTY	ROUTE: 0A266		
FIPS CODE: 00000	SPECIAL CASE: 0		
ROAD NAME: WILSON RD.	COUNTY SEQUENCE: 1		
CROSSING: TISDALE CREEK	LOG MILE: 0.49		
LOCATION: .3 MI EAST OF SR 3	SUFFICIENCY RATING: 68.8		
(16a,b) LATITUDE: N 35.81889 DEGREES	(112) MEETS NBIS BRIDGE LENGTH: YES		
(17a,b) LONGITUDE: W 89.46061 DEGREES	(104) NATIONAL HIGHWAY SYSTEM: NOT A NHS ROUTE		
(98a) BORDER BRIDGE STATE CODE: N/A	(26) FUNCTIONAL CLASS: LOCAL RURAL ROAD		
(98b) PERCENT SHARE: N/A	(101) PARALLEL BRIDGE: NO PARALLEL BRIDGE		
(99) BORDER BRIDGE NUMBER: NOT APPLICABLE	(102) TRAFFIC DIR: 2-WAY TRAFFIC		
	(103) TEMPORARY BRIDGE: NOT APPLICABLE		
BRIDGE TYPE AND MATERIAL	(110) NATIONAL TRUCK ROUTE: NOT ON TRUCK NETWORK		
(43a) MAIN SPAN MATERIAL: STEEL CONTINUOUS (44a) APPR SPAN MATERIAL: NOT APPLICABLE	(37) HISTORICAL CLASS: HISTORICAL SIGNIFICANCE HAS		
()			
(45) NUMBER OF MAIN SPANS: 2			
(46) NUMBER OF APPROACH SPANS: 0	(58) DECK: 6		
(107) TYPE OF DECK: WOOD OR TIMBER	(59) SUPERSTRUCTURE: 6		
(108) TYPE OF WEARING SURFACE AND DECK PROTECTION:	(60) SUBSTRUCTURE: 6		
A) TYPE OF SURFACE: ASPHALT	(61) STREAM CHANNEL AND CHANNEL PROTECTION: 6		
B) TYPE MEMBRANE: NONE	(62) CULVERT CONDITION (IF APPLICABLE):		
C) TYPE PROTECTION: NONE	DESIGN LOAD AND WEIGHT POSTING		
AGE AND SERVICE	(31) DESIGN LOADING: OTHER OR UNKNOWN		
(27) YEAR THE BRIDGE WAS BUILT: 1975	WEIGHT POSTING (2 AXLE VEHICLES): 10 TONS		
(106) YEAR THE BRIDGE WAS REHABILITATED: N/A	WEIGHT POSTING (3 OR MORE AXLES): 18 TONS		
(42a) SERVICE ON BRIDGE: HIGHWAY	(70) BRIDGE POSTING CODE: 4		
(42b) UNDER BRIDGE: WATERWAY	(41) WT POSTING STATUS: WEIGHT POSTED		
(28a) NUMBER OF LANES CARRIED BY BRIDGE: 2	APPRAISAL		
(28b) NUMBER OF LANES UNDER THE BRIDGE: 0	(67) STRUCTURAL EVALUATION: 5		
GEOMETRIC DATA	(68) DECK GEOMETRY: 5		
(48) MAXIMUM SPAN LENGTH: 15.1 FT	(69) UNDERCLEARANCE RATING: N		
(48) TOTAL BRIDGE LENGTH: 29.9 FT	(71) WATERWAY ADEQUACY: 6		
(49) TOTAL BRIDGE LENGTH. 29.9 FT (50a) LEFT SIDEWALK WIDTH: 0.0 FT	(72) APPROACH ROADWAY ALIGNMENT: 6		
	(36) TRAFFIC SAFETY FEATURES: 0000		
	(113) SCOUR CONDITION RATING: 5		
(51) BRIDGE CURB TO CURB WIDTH: 23.6 FT (52) BRIDGE OUT TO OUT WIDTH: 24.6 FT	RECOMMENDED IMPROVEMENTS		
(32) APPROACH ROADWAY (W/ SHLDS) WIDTH: 25.9 FT	(75) TYPE OF WORK: BRIDGE REPLACEMENT		
(32) AFROACT (CADWAT (W. SHEDS) WIDTH. 23.3 TT	(76) LENGTH OF BRIDGE IMPROVEMENT: 51.8 FT		
(34) BRIDGE SKEW: 15 DEGREES	(94) BRIDGE IMPROVEMENT COST: \$280,000.00		
(35) BRIDGE FLARE: NO FLARE	(95) ROADWAY IMPROVEMENT COST: \$29,000.00		
(520) MIN VERTICAL CLEARANCE OVER RD: NO RESTRICTION	(96) TOTAL PROJECT COST: \$421,000.00		
(47) MIN HORIZONTAL CLEARANCE ON ROADWAY: 23.3 FT	(97) YEAR OF IMPROVEMENT COST ESTIMATE: 2020		
(54a) VERT UNDERCLR: NOT A HIGHWAY OR RAILROAD	INSPECTION DATES		
(54b) MIN VERTICAL UNDERCLEARANCE: NOT APPLICABLE	(90) DATE OF LAST REGULAR INSPECTION: 1/9/2020		
(55a) HORZ UNDERCLR: NOT A HIGHWAY OR RAILROAD	(91) REGULAR INSPECTION FREQUENCY (MONTHS): 24		
(55b) MIN HORZ UNDERCLR ON RIGHT: NOT APPLICABLE	(93b) DATE OF LAST UNDERWATER INSP (MO/YR): N/A		
(56) MIN HORZ UNDERCLR ON LEFT: NOT APPLICABLE	(92b) UNDERWATER INSP FREQUENCY (MONTHS): N		
	(93c) DATE OF SPECIAL INSPECTION (MO/YR): N/A		
(38) NAV CONTROL: NO NAVIGATION CONTROL	(92c) SPECIAL INSP_FREQUENCY (MONTHS):		
(39) NAVIGATION VERTICAL CLEARANCE: N/A			
(116) LIFT BRIDGE VERT CLEARANCE: N/A	PRODUCED PURSUANT TO		
(40) NAVIGATION HORZ CLEARANCE: N/A	PUBLIC RECORDS REQUEST		
	This document is covered by 23 USC §409 and its production pursuant to a public		
PUBLICATION DATE	and its production pursuant to a public		

This document is covered by 23 USC §40 and its production pursuant to a public document records request does not waive the provisions of §409

NATIONAL BRIDGE INVENTO TENNESSEE INVENTORY AND APPRAIS	TN		
BRIDGE ID NUMBER: 490A2660005	COUNTY: LAUDERDALE		
BRIDGE OWNER: LAUDERDALE COUNTY	ROUTE: 0A266		
FIPS CODE: 00000	SPECIAL CASE: 0		
ROAD NAME: WILSON RD.	COUNTY SEQUENCE: 1		
CROSSING: BRANCH	LOG MILE: 1.42		
LOCATION: 1.4 MI WEST OF SR 3	SUFFICIENCY RATING: 97.0		
(16a,b) LATITUDE: N 35.83161 DEGREES	(112) MEETS NBIS BRIDGE LENGTH: YES		
(17a,b) LONGITUDE: W 89.45722 DEGREES	(104) NATIONAL HIGHWAY SYSTEM: NOT A NHS ROUTE		
(98a) BORDER BRIDGE STATE CODE: N/A	(26) FUNCTIONAL CLASS: LOCAL RURAL ROAD		
(98b) PERCENT SHARE: N/A	(101) PARALLEL BRIDGE: NO PARALLEL BRIDGE		
(99) BORDER BRIDGE NUMBER: NOT APPLICABLE	(102) TRAFFIC DIR: 2-WAY TRAFFIC		
	(103) TEMPORARY BRIDGE: NOT APPLICABLE		
BRIDGE TYPE AND MATERIAL	(110) NATIONAL TRUCK ROUTE: NOT ON TRUCK NETWORK		
(43a) MAIN SPAN MATERIAL: CONCRETE CONTINUOUS	(37) HISTORICAL CLASS: HISTORICAL SIGNIFICANCE HAS		
(44a) APPR SPAN MATERIAL: NOT APPLICABLE	NOT BEEN DETERMINED		
(45) NUMBER OF MAIN SPANS: 2	CONDITION RATINGS		
(46) NUMBER OF APPROACH SPANS: 0	(58) DECK: N		
(107) TYPE OF DECK: CONCRETE CAST-IN-PLACE	(59) SUPERSTRUCTURE: N		
(108) TYPE OF WEARING SURFACE AND DECK PROTECTION:	(60) SUBSTRUCTURE: N		
A) TYPE OF SURFACE: ASPHALT	(61) STREAM CHANNEL AND CHANNEL PROTECTION: 6		
B) TYPE MEMBRANE: NONE	(62) CULVERT CONDITION (IF APPLICABLE): 7		
C) TYPE PROTECTION: NONE	DESIGN LOAD AND WEIGHT POSTING		
,	(31) DESIGN LOADING: HS-20-44		
AGE AND SERVICE	WEIGHT POSTING (2 AXLE VEHICLES): ALL LEGAL LOADS		
(27) YEAR THE BRIDGE WAS BUILT: 1983	WEIGHT POSTING (3 OR MORE AXLES): ALL LEGAL LOADS		
(106) YEAR THE BRIDGE WAS REHABILITATED: N/A	(70) BRIDGE POSTING CODE: 5		
(42a) SERVICE ON BRIDGE: HIGHWAY	(41) WT POSTING STATUS: OPEN		
(42b) UNDER BRIDGE: WATERWAY	APPRAISAL		
(28a) NUMBER OF LANES CARRIED BY BRIDGE: 2 (28b) NUMBER OF LANES UNDER THE BRIDGE: 0	(67) STRUCTURAL EVALUATION: 7		
	(68) DECK GEOMETRY: 6		
	(69) UNDERCLEARANCE RATING: N		
(48) MAXIMUM SPAN LENGTH: 12.1 FT	(71) WATERWAY ADEQUACY: 6		
(49) TOTAL BRIDGE LENGTH: 26.9 FT	(72) APPROACH ROADWAY ALIGNMENT: 8		
(50a) LEFT SIDEWALK WIDTH: 0.0 FT	(36) TRAFFIC SAFETY FEATURES: 0000		
(50b) RIGHT SIDEWALK WIDTH: 0.0 FT	(113) SCOUR CONDITION RATING: 8		
(51) BRIDGE CURB TO CURB WIDTH: 26.6 FT	RECOMMENDED IMPROVEMENTS		
(52) BRIDGE OUT TO OUT WIDTH: 31.2 FT	(75) TYPE OF WORK: NOT APPLICABLE		
(32) APPROACH ROADWAY (W/ SHLDS) WIDTH: 25.9 FT	(76) LENGTH OF BRIDGE IMPROVEMENT: N/A		
(33) BRIDGE MEDIAN: NO MEDIAN	(94) BRIDGE IMPROVEMENT COST:		
(34) BRIDGE SKEW: 15 DEGREES	(95) ROADWAY IMPROVEMENT COST:		
(35) BRIDGE FLARE: NO FLARE	(96) TOTAL PROJECT COST:		
(520) MIN VERTICAL CLEARANCE OVER RD: NO RESTRICTION	(97) YEAR OF IMPROVEMENT COST ESTIMATE:		
(47) MIN HORIZONTAL CLEARANCE ON ROADWAY: 26.6 FT (54a) VERT UNDERCLR: NOT A HIGHWAY OR RAILROAD	INSPECTION DATES		
(54b) MIN VERTICAL UNDERCLEARANCE: NOT APPLICABLE	(90) DATE OF LAST REGULAR INSPECTION: 1/13/2020		
(55a) HORZ UNDERCLR: NOT A HIGHWAY OR RAILROAD	(91) REGULAR INSPECTION FREQUENCY (MONTHS): 24		
(55b) MIN HORZ UNDERCLR ON RIGHT: NOT APPLICABLE	(93b) DATE OF LAST UNDERWATER INSP (MO/YR): N/A		
(56) MIN HORZ UNDERCLR ON LEFT: NOT APPLICABLE	(92b) UNDERWATER INSP FREQUENCY (MONTHS):		
	(93c) DATE OF SPECIAL INSPECTION (MO/YR):		
(38) NAV CONTROL: NO NAVIGATION CONTROL	(92c) SPECIAL INSP FREQUENCY (MONTHS):		
(39) NAVIGATION VERTICAL CLEARANCE: N/A			
(116) LIFT BRIDGE VERT CLEARANCE: N/A	PRODUCED PURSUANT TO		
(40) NAVIGATION HORZ CLEARANCE: N/A	PUBLIC RECORDS REQUEST		
	This document is covered by 23 USC §409 and its production pursuant to a public		
PUBLICATION DATE	and its production pursuant to a public		

This document is covered by 23 USC §4 and its production pursuant to a public document records request does not waive the provisions of §409

NATIONAL BRIDGE INVENTO TENNESSEE INVENTORY AND APPRAIS	TN
BRIDGE ID NUMBER: 490A2710001	COUNTY: LAUDERDALE
BRIDGE OWNER: LAUDERDALE COUNTY	ROUTE: 0A271
FIPS CODE: 00000	SPECIAL CASE: 0
ROAD NAME: JOHN WHITE RD.	COUNTY SEQUENCE: 1
CROSSING: BRANCH	LOG MILE: 0.39
LOCATION: 5 MI. E. OF SR3	SUFFICIENCY RATING: 85.9
(16a,b) LATITUDE: N 35.80461 DEGREES	(112) MEETS NBIS BRIDGE LENGTH: YES
(17a,b) LONGITUDE: W 89.44011 DEGREES	(104) NATIONAL HIGHWAY SYSTEM: NOT A NHS ROUTE
(98a) BORDER BRIDGE STATE CODE: N/A	(26) FUNCTIONAL CLASS: LOCAL RURAL ROAD
(98b) PERCENT SHARE: N/A	(101) PARALLEL BRIDGE: NO PARALLEL BRIDGE
(99) BORDER BRIDGE NUMBER: NOT APPLICABLE	(102) TRAFFIC DIR: 2-WAY TRAFFIC
	(103) TEMPORARY BRIDGE: NOT APPLICABLE
BRIDGE TYPE AND MATERIAL	(110) NATIONAL TRUCK ROUTE: NOT ON TRUCK NETWORK
(43a) MAIN SPAN MATERIAL: CONCRETE CONTINUOUS (44a) APPR SPAN MATERIAL: NOT APPLICABLE	(37) HISTORICAL CLASS: HISTORICAL SIGNIFICANCE HAS NOT BEEN DETERMINED
(45) NUMBER OF MAIN SPANS: 2	CONDITION RATINGS
(45) NUMBER OF MAIN SPANS: 2 (46) NUMBER OF APPROACH SPANS: 0	(58) DECK: N
(107) TYPE OF DECK: CONCRETE CAST-IN-PLACE	(59) SUPERSTRUCTURE: N
(108) TYPE OF WEARING SURFACE AND DECK PROTECTION:	(60) SUBSTRUCTURE: N
A) TYPE OF SURFACE: AND DECK PROTECTION.	(61) STREAM CHANNEL AND CHANNEL PROTECTION: 6
B) TYPE MEMBRANE: NONE	(62) CULVERT CONDITION (IF APPLICABLE): 6
C) TYPE PROTECTION: NONE	DESIGN LOAD AND WEIGHT POSTING
	(31) DESIGN LOADING: HS-20-44
AGE AND SERVICE	WEIGHT POSTING (2 AXLE VEHICLES): ALL LEGAL LOADS
(27) YEAR THE BRIDGE WAS BUILT: 1984	WEIGHT POSTING (3 OR MORE AXLES): ALL LEGAL LOADS
(106) YEAR THE BRIDGE WAS REHABILITATED: N/A	(70) BRIDGE POSTING CODE: 5
(42a) SERVICE ON BRIDGE: HIGHWAY	(41) WT POSTING STATUS: OPEN
(42b) UNDER BRIDGE: WATERWAY	
(28a) NUMBER OF LANES CARRIED BY BRIDGE: 2	
(28b) NUMBER OF LANES UNDER THE BRIDGE: 0	(67) STRUCTURAL EVALUATION: 6
GEOMETRIC DATA	(68) DECK GEOMETRY: 4
(48) MAXIMUM SPAN LENGTH: 17.1 FT	(69) UNDERCLEARANCE RATING: N
(49) TOTAL BRIDGE LENGTH: 38.1 FT	(71) WATERWAY ADEQUACY: 8
(50a) LEFT SIDEWALK WIDTH: 0.0 FT	(72) APPROACH ROADWAY ALIGNMENT: 8
(50b) RIGHT SIDEWALK WIDTH: 0.0 FT	(36) TRAFFIC SAFETY FEATURES: 0000
(51) BRIDGE CURB TO CURB WIDTH: 22.3 FT	(113) SCOUR CONDITION RATING: 4
(52) BRIDGE OUT TO OUT WIDTH: 25.9 FT	RECOMMENDED IMPROVEMENTS
(32) APPROACH ROADWAY (W/ SHLDS) WIDTH: 24.0 FT	(75) TYPE OF WORK: NOT APPLICABLE
(33) BRIDGE MEDIAN: NO MEDIAN	(76) LENGTH OF BRIDGE IMPROVEMENT: N/A
(34) BRIDGE SKEW: 30 DEGREES	(94) BRIDGE IMPROVEMENT COST:
(35) BRIDGE FLARE: NO FLARE	(95) ROADWAY IMPROVEMENT COST:
(520) MIN VERTICAL CLEARANCE OVER RD: NO RESTRICTION	(96) TOTAL PROJECT COST:
(47) MIN HORIZONTAL CLEARANCE ON ROADWAY: 22.0 FT	(97) YEAR OF IMPROVEMENT COST ESTIMATE:
(54a) VERT UNDERCLR: NOT A HIGHWAY OR RAILROAD	INSPECTION DATES
(54b) MIN VERTICAL UNDERCLEARANCE: NOT APPLICABLE	(90) DATE OF LAST REGULAR INSPECTION: 1/13/2020
(55a) HORZ UNDERCLR: NOT A HIGHWAY OR RAILROAD	(91) REGULAR INSPECTION FREQUENCY (MONTHS): 24
(55b) MIN HORZ UNDERCLR ON RIGHT: NOT APPLICABLE	(93b) DATE OF LAST UNDERWATER INSP (MO/YR): N/A
(56) MIN HORZ UNDERCLR ON LEFT: NOT APPLICABLE	(92b) UNDERWATER INSP FREQUENCY (MONTHS):
NAVIGATION DATA	(93c) DATE OF SPECIAL INSPECTION (MO/YR): N/A
(38) NAV CONTROL: NO NAVIGATION CONTROL	(92c) SPECIAL INSP FREQUENCY (MONTHS): N
(39) NAVIGATION VERTICAL CLEARANCE: N/A	BRADICED DUDCHANT TO
(116) LIFT BRIDGE VERT CLEARANCE: N/A	PRODUCED PURSUANT TO PUBLIC RECORDS REQUEST
(40) NAVIGATION HORZ CLEARANCE: N/A	This document is covered by 23 USC \$409
	and its production pursuant to a public

and its production pursuant to a public document records request does not waive the provisions of §409

NATIONAL BRIDGE INVENTOR TENNESSEE INVENTORY AND APPRAIS	TN
BRIDGE ID NUMBER: 490A2710003	COUNTY: LAUDERDALE
BRIDGE OWNER: LAUDERDALE COUNTY	ROUTE: 0A271
FIPS CODE: 00000	SPECIAL CASE: 0
ROAD NAME: JOHN WHITE RD.	COUNTY SEQUENCE: 1
CROSSING: BRANCH	LOG MILE: 0.74
LOCATION: 4.5 MI. E. OF SR3	SUFFICIENCY RATING: 74.9
(16a,b) LATITUDE: N 35.80603 DEGREES (17a,b) LONGITUDE: W 89.44514 DEGREES	(112) MEETS NBIS BRIDGE LENGTH: YES
	(104) NATIONAL HIGHWAY SYSTEM: NOT A NHS ROUTE
(98a) BORDER BRIDGE STATE CODE:N/A(98b) PERCENT SHARE:N/A	(26) FUNCTIONAL CLASS: LOCAL RURAL ROAD (101) PARALLEL BRIDGE: NO PARALLEL BRIDGE
(98b) PERCENT SHARE: N/A (99) BORDER BRIDGE NUMBER: NOT APPLICABLE	(101) PARALLEL BRIDGE: NO PARALLEL BRIDGE (102) TRAFFIC DIR: 2-WAY TRAFFIC
	(102) TRAFFIC DIR. 2-WAT TRAFFIC (103) TEMPORARY BRIDGE: NOT APPLICABLE
BRIDGE TYPE AND MATERIAL	(103) TEMPORART BRIDGE. NOT AFFEICABLE (110) NATIONAL TRUCK ROUTE: NOT ON TRUCK NETWORK
(43a) MAIN SPAN MATERIAL: CONCRETE CONTINUOUS (44a) APPR SPAN MATERIAL: NOT APPLICABLE	(37) HISTORICAL CLASS: HISTORICAL SIGNIFICANCE HAS NOT BEEN DETERMINED
(45) NUMBER OF MAIN SPANS: 2	CONDITION RATINGS
(45) NUMBER OF MAIN SPANS: 2 (46) NUMBER OF APPROACH SPANS: 0	(58) DECK: N
(107) TYPE OF DECK: CONCRETE CAST-IN-PLACE	(59) SUPERSTRUCTURE: N
(108) TYPE OF WEARING SURFACE AND DECK PROTECTION:	(60) SUBSTRUCTURE: N
A) TYPE OF SURFACE: ASPHALT	(61) STREAM CHANNEL AND CHANNEL PROTECTION: 6
B) TYPE MEMBRANE: NONE	(62) CULVERT CONDITION (IF APPLICABLE): 5
C) TYPE PROTECTION: NONE	DESIGN LOAD AND WEIGHT POSTING
,	(31) DESIGN LOADING: HS-20-44
AGE AND SERVICE	WEIGHT POSTING (2 AXLE VEHICLES): ALL LEGAL LOADS
(27) YEAR THE BRIDGE WAS BUILT: 1984	WEIGHT POSTING (2 / VLE VEHICLE): ALL LEGAL LOADS
(106) YEAR THE BRIDGE WAS REHABILITATED: N/A	(70) BRIDGE POSTING CODE: 5
(42a) SERVICE ON BRIDGE: HIGHWAY	(41) WT POSTING STATUS: OPEN
(42b) UNDER BRIDGE: WATERWAY	APPRAISAL
(28a) NUMBER OF LANES CARRIED BY BRIDGE: 2	(67) STRUCTURAL EVALUATION: 5
(28b) NUMBER OF LANES UNDER THE BRIDGE: 0	(68) DECK GEOMETRY: 4
GEOMETRIC DATA	(69) UNDERCLEARANCE RATING:
(48) MAXIMUM SPAN LENGTH: 12.1 FT	(71) WATERWAY ADEQUACY: 6
(49) TOTAL BRIDGE LENGTH: 25.9 FT	(72) APPROACH ROADWAY ALIGNMENT: 8
(50a) LEFT SIDEWALK WIDTH: 0.0 FT	(36) TRAFFIC SAFETY FEATURES: 0000
(50b) RIGHT SIDEWALK WIDTH: 0.0 FT	(113) SCOUR CONDITION RATING: 4
(51) BRIDGE CURB TO CURB WIDTH: 22.3 FT	
(52) BRIDGE OUT TO OUT WIDTH: 25.6 FT	
(32) APPROACH ROADWAY (W/ SHLDS) WIDTH: 24.0 FT	(75) TYPE OF WORK: BRIDGE REHABILITATION
(33) BRIDGE MEDIAN: NO MEDIAN	(76) LENGTH OF BRIDGE IMPROVEMENT: 25.9 FT (94) BRIDGE IMPROVEMENT COST: \$130,000.00
(34) BRIDGE SKEW: 0 DEGREES	(94) BRIDGE IMPROVEMENT COST: \$130,000.00 (95) ROADWAY IMPROVEMENT COST: \$14,000.00
(35) BRIDGE FLARE: NO FLARE	(96) TOTAL PROJECT COST: \$196,000.00
(520) MIN VERTICAL CLEARANCE OVER RD: NO RESTRICTION	(97) YEAR OF IMPROVEMENT COST ESTIMATE: 2020
(47) MIN HORIZONTAL CLEARANCE ON ROADWAY: 22.3 FT	INSPECTION DATES
(54a) VERT UNDERCLR: NOT A HIGHWAY OR RAILROAD	
(54b) MIN VERTICAL UNDERCLEARANCE: NOT APPLICABLE	(90) DATE OF LAST REGULAR INSPECTION: 1/13/2020
	(91) REGULAR INSPECTION FREQUENCY (MONTHS): 24
(55b) MIN HORZ UNDERCLR ON RIGHT: NOT APPLICABLE	(93b) DATE OF LAST UNDERWATER INSP (MO/YR): N/A
(56) MIN HORZ UNDERCLR ON LEFT: NOT APPLICABLE	(92b) UNDERWATER INSP FREQUENCY (MONTHS):N(93c) DATE OF SPECIAL INSPECTION (MO/YR):N/A
AVIGATION DATA NO NAVIGATION CONTROL	
(38) NAV CONTROL: NO NAVIGATION CONTROL (39) NAVIGATION VERTICAL CLEARANCE: N/A	(92c) SPECIAL INSP_FREQUENCY (MONTHS):
(39) NAVIGATION VERTICAL CLEARANCE: N/A (116) LIFT BRIDGE VERT CLEARANCE: N/A	PRODUCED PURSUANT TO
(40) NAVIGATION HORZ CLEARANCE: N/A	PUBLIC RECORDS REQUEST
	This document is covered by 23 USC §409
PUBLICATION DATE	and its production pursuant to a public document records request does not

document records request does not waive the provisions of §409

NATIONAL BRIDGE INVENTOR TENNESSEE INVENTORY AND APPRAIS	TNI		
BRIDGE ID NUMBER: 490A2780001	COUNTY: LAUDERDALE		
BRIDGE OWNER: LAUDERDALE COUNTY	ROUTE: 0A278		
FIPS CODE: 00000	SPECIAL CASE: 0		
ROAD NAME: THOMPSON RD.	COUNTY SEQUENCE: 1		
CROSSING: CAMP CREEK	LOG MILE: 1.14		
LOCATION: 1 MI. W. OF HAYWOOD CO.	SUFFICIENCY RATING: 96.0		
IDENTIFICATION	CLASSIFICATION		
(16a,b) LATITUDE: N 35.64842 DEGREES	(112) MEETS NBIS BRIDGE LENGTH: YES		
(17a,b) LONGITUDE: W 89.47383 DEGREES	(104) NATIONAL HIGHWAY SYSTEM: NOT A NHS ROUTE		
(98a) BORDER BRIDGE STATE CODE: N/A	(26) FUNCTIONAL CLASS: LOCAL RURAL ROAD		
(98b) PERCENT SHARE: N/A	(101) PARALLEL BRIDGE: NO PARALLEL BRIDGE		
(99) BORDER BRIDGE NUMBER: NOT APPLICABLE	(102) TRAFFIC DIR: 2-WAY TRAFFIC		
BRIDGE TYPE AND MATERIAL	(103) TEMPORARY BRIDGE: NOT APPLICABLE		
(43a) MAIN SPAN MATERIAL: CONCRETE CONTINUOUS (44a) APPR SPAN MATERIAL: NOT APPLICABLE	 (110) NATIONAL TRUCK ROUTE: NOT ON TRUCK NETWORK (37) HISTORICAL CLASS: HISTORICAL SIGNIFICANCE HAS NOT BEEN DETERMINED 		
(45) NUMBER OF MAIN SPANS: 2	CONDITION RATINGS		
(46) NUMBER OF APPROACH SPANS: 0	(58) DECK: N		
(107) TYPE OF DECK: CONCRETE CAST-IN-PLACE	(59) SUPERSTRUCTURE: N		
(108) TYPE OF WEARING SURFACE AND DECK PROTECTION:	(60) SUBSTRUCTURE: N		
A) TYPE OF SURFACE: GRAVEL	(61) STREAM CHANNEL AND CHANNEL PROTECTION: 6		
B) TYPE MEMBRANE: NONE	(62) CULVERT CONDITION (IF APPLICABLE): 7		
C) TYPE PROTECTION: NONE	DESIGN LOAD AND WEIGHT POSTING		
AGE AND SERVICE	(31) DESIGN LOADING: HS-20-44		
(27) YEAR THE BRIDGE WAS BUILT: 1986	WEIGHT POSTING (2 AXLE VEHICLES): ALL LEGAL LOADS		
(106) YEAR THE BRIDGE WAS REHABILITATED: N/A	WEIGHT POSTING (3 OR MORE AXLES): ALL LEGAL LOADS		
(42a) SERVICE ON BRIDGE: HIGHWAY	(70) BRIDGE POSTING CODE: 5 (41) WT POSTING STATUS: OPEN		
(42b) UNDER BRIDGE: WATERWAY			
(28a) NUMBER OF LANES CARRIED BY BRIDGE: 2			
(28b) NUMBER OF LANES UNDER THE BRIDGE: 0	(67) STRUCTURAL EVALUATION: 7 (68) DECK GEOMETRY: 5		
GEOMETRIC DATA	(69) UNDERCLEARANCE RATING:		
(48) MAXIMUM SPAN LENGTH: 16.1 FT	(71) WATERWAY ADEQUACY: 6		
(49) TOTAL BRIDGE LENGTH: 34.1 FT	(72) APPROACH ROADWAY ALIGNMENT: 6		
(50a) LEFT SIDEWALK WIDTH: 0.0 FT	(36) TRAFFIC SAFETY FEATURES: 0000		
(50b) RIGHT SIDEWALK WIDTH: 0.0 FT	(113) SCOUR CONDITION RATING: 8		
(51) BRIDGE CURB TO CURB WIDTH: 22 FT (52) BRIDGE OUT TO OUT WIDTH: 25.6 FT	RECOMMENDED IMPROVEMENTS		
(32) APPROACH ROADWAY (W/ SHLDS) WIDTH: 25.9 FT	(75) TYPE OF WORK: NOT APPLICABLE		
(32) AFI NOACH NOADWAT (W CHEEC) WIDTH. 22.5 TT	(76) LENGTH OF BRIDGE IMPROVEMENT: N/A		
(34) BRIDGE SKEW: 15 DEGREES	(94) BRIDGE IMPROVEMENT COST:		
(35) BRIDGE FLARE: NO FLARE	(95) ROADWAY IMPROVEMENT COST:		
(520) MIN VERTICAL CLEARANCE OVER RD: NO RESTRICTION	(96) TOTAL PROJECT COST:		
(47) MIN HORIZONTAL CLEARANCE ON ROADWAY: 22.0 FT	(97) YEAR OF IMPROVEMENT COST ESTIMATE:		
(54a) VERT UNDERCLR: NOT A HIGHWAY OR RAILROAD	INSPECTION DATES		
(54b) MIN VERTICAL UNDERCLEARANCE: NOT APPLICABLE	(90) DATE OF LAST REGULAR INSPECTION: 1/15/2020		
(55a) HORZ UNDERCLR: NOT A HIGHWAY OR RAILROAD	(91) REGULAR INSPECTION FREQUENCY (MONTHS): 24		
(55b) MIN HORZ UNDERCLR ON RIGHT: NOT APPLICABLE	(93b) DATE OF LAST UNDERWATER INSP (MO/YR): N/A		
(56) MIN HORZ UNDERCLR ON LEFT: NOT APPLICABLE	(92b) UNDERWATER INSP FREQUENCY (MONTHS): N		
	(93c) DATE OF SPECIAL INSPECTION (MO/YR): N/A		
(38) NAV CONTROL: NO NAVIGATION CONTROL (39) NAVIGATION VERTICAL CLEARANCE: N/A	(92c) SPECIAL INSP_FREQUENCY (MONTHS): N		
(116) LIFT BRIDGE VERT CLEARANCE: N/A	PRODUCED PURSUANT TO		
(40) NAVIGATION HORZ CLEARANCE: N/A	PUBLIC RECORDS REQUEST		
	This document is covered by 23 USC §409 and its production pursuant to a public		
PUBLICATION DATE	document records request does not		

19-Mar-20

and its production pursuant to a public document records request does not waive the provisions of §409

NATIONAL BRIDGE INVENTOR TENNESSEE INVENTORY AND APPRAIS	TN
BRIDGE ID NUMBER: 490A2790001	COUNTY: LAUDERDALE
BRIDGE OWNER: LAUDERDALE COUNTY	ROUTE: 0A279
FIPS CODE: 00000	SPECIAL CASE: 0
ROAD NAME: ROY CRAIN RD.	COUNTY SEQUENCE: 1
CROSSING: IC RAILROAD	LOG MILE: 0.32
LOCATION: 2 MI. SE OF SR3	SUFFICIENCY RATING: 91.2
IDENTIFICATION	
(16a,b) LATITUDE: N 35.78369 DEGREES	(112) MEETS NBIS BRIDGE LENGTH: YES
(17a,b) LONGITUDE: W 89.49269 DEGREES	(104) NATIONAL HIGHWAY SYSTEM: NOT A NHS ROUTE
(98a) BORDER BRIDGE STATE CODE: N/A	(26) FUNCTIONAL CLASS: LOCAL RURAL ROAD
(98b) PERCENT SHARE: N/A	(101) PARALLEL BRIDGE: NO PARALLEL BRIDGE
(99) BORDER BRIDGE NUMBER: NOT APPLICABLE	(102) TRAFFIC DIR: 2-WAY TRAFFIC
BRIDGE TYPE AND MATERIAL	(103) TEMPORARY BRIDGE: NOT APPLICABLE
(43a) MAIN SPAN MATERIAL: PRESTRESSED CONCRETE	(110) NATIONAL TRUCK ROUTE: NOT ON TRUCK NETWORK
CONTINUOUS	(37) HISTORICAL CLASS: BRIDGE IS NOT ELIGIBLE FOR THE NATIONAL REGISTER
(44a) APPR SPAN MATERIAL: NOT APPLICABLE	
(45) NUMBER OF MAIN SPANS: 3	(58) DECK: 7
(46) NUMBER OF APPROACH SPANS: 0	(59) SUPERSTRUCTURE: 7
(107) TYPE OF DECK: CONCRETE PRECAST PANELS	(60) SUBSTRUCTURE: 7
(108) TYPE OF WEARING SURFACE AND DECK PROTECTION:	(61) STREAM CHANNEL AND CHANNEL PROTECTION:
A) TYPE OF SURFACE: MONOLITHIC CONCRETE	(62) CULVERT CONDITION (IF APPLICABLE):
B) TYPE MEMBRANE:NONEC) TYPE PROTECTION:EPOXY COATED REINFORCING	DESIGN LOAD AND WEIGHT POSTING
	(31) DESIGN LOADING: HS-20-44
AGE AND SERVICE	WEIGHT POSTING (2 AXLE VEHICLES): ALL LEGAL LOADS
(27) YEAR THE BRIDGE WAS BUILT: 1997	WEIGHT POSTING (3 OR MORE AXLES): ALL LEGAL LOADS
(106) YEAR THE BRIDGE WAS REHABILITATED: N/A	(70) BRIDGE POSTING CODE: 5
(42a) SERVICE ON BRIDGE: HIGHWAY	(41) WT POSTING STATUS: OPEN
(42b) UNDER BRIDGE: RAILROAD	APPRAISAL
(28a) NUMBER OF LANES CARRIED BY BRIDGE: 2	(67) STRUCTURAL EVALUATION: 7
(28b) NUMBER OF LANES UNDER THE BRIDGE: 0	(68) DECK GEOMETRY: 5
GEOMETRIC DATA	(69) UNDERCLEARANCE RATING: 9
(48) MAXIMUM SPAN LENGTH: 75.1 FT	(71) WATERWAY ADEQUACY: N
(49) TOTAL BRIDGE LENGTH: 174.9 FT	(72) APPROACH ROADWAY ALIGNMENT: 8
(50a) LEFT SIDEWALK WIDTH: 0.0 FT	(36) TRAFFIC SAFETY FEATURES: 1000
(50b) RIGHT SIDEWALK WIDTH: 0.0 FT (51) BRIDGE CURB TO CURB WIDTH: 27.9 FT	(113) SCOUR CONDITION RATING: N
(51) BRIDGE CURB TO CURB WIDTH: 27.9 FT (52) BRIDGE OUT TO OUT WIDTH: 29.9 FT	RECOMMENDED IMPROVEMENTS
(32) APPROACH ROADWAY (W/ SHLDS) WIDTH: 32.2 FT	(75) TYPE OF WORK: BRIDGE REHABILITATION
(33) BRIDGE MEDIAN: NO MEDIAN	(76) LENGTH OF BRIDGE IMPROVEMENT: 174.9 FT
(34) BRIDGE SKEW: 24 DEGREES	(94) BRIDGE IMPROVEMENT COST: \$862,000.00
(35) BRIDGE FLARE: NO FLARE	(95) ROADWAY IMPROVEMENT COST: \$87,000.00
(520) MIN VERTICAL CLEARANCE OVER RD: NO RESTRICTION	(96) TOTAL PROJECT COST: \$1,294,000.00
(47) MIN HORIZONTAL CLEARANCE ON ROADWAY: 27.9 FT	(97) YEAR OF IMPROVEMENT COST ESTIMATE: 2020
(54a) VERT UNDERCLR: RAILROAD BENEATH BRIDGE	INSPECTION DATES
(54b) MIN VERTICAL UNDERCLEARANCE: 23.43 FT	(90) DATE OF LAST REGULAR INSPECTION: 1/9/2020
(55a) HORZ UNDERCLR: RAILROAD BENEATH BRIDGE	(91) REGULAR INSPECTION FREQUENCY (MONTHS): 24
(55b) MIN HORZ UNDERCLR ON RIGHT: 41.01 FT	(93b) DATE OF LAST UNDERWATER INSP (MO/YR): N/A
(56) MIN HORZ UNDERCLR ON LEFT: NOT APPLICABLE	(92b) UNDERWATER INSP FREQUENCY (MONTHS): N
NAVIGATION DATA	(93c) DATE OF SPECIAL INSPECTION (MO/YR): N/A
(38) NAV CONTROL: NOT APPLICABLE	(92c) SPECIAL INSP FREQUENCY (MONTHS): N
(39) NAVIGATION VERTICAL CLEARANCE: N/A	PRODUCED PURSUANT TO
(116) LIFT BRIDGE VERT CLEARANCE: N/A	PUBLIC RECORDS REQUEST
(40) NAVIGATION HORZ CLEARANCE: N/A	This document is covered by 23 USC §409
PUBLICATION DATE	and its production pursuant to a public

This document is covered by 23 USC §40 and its production pursuant to a public document records request does not waive the provisions of §409

NATIONAL BRIDGE INVENTOR TENNESSEE INVENTORY AND APPRAIS	TN		
BRIDGE ID NUMBER: 490A2790003	COUNTY: LAUDERDALE		
BRIDGE OWNER: LAUDERDALE COUNTY	ROUTE: 0A279		
FIPS CODE: 00000	SPECIAL CASE: 0		
ROAD NAME: BUTLER BOTTOM RD.	COUNTY SEQUENCE: 1		
CROSSING: NELSON CREEK	LOG MILE: 0.72		
LOCATION: 1.5 MI S. OF SR 3	SUFFICIENCY RATING: 94.5		
	CLASSIFICATION		
(16a,b) LATITUDE: N 35.78889 DEGREES	(112) MEETS NBIS BRIDGE LENGTH: YES		
(17a,b) LONGITUDE: W 89.49422 DEGREES	(104) NATIONAL HIGHWAY SYSTEM: NOT A NHS ROUTE		
(98a) BORDER BRIDGE STATE CODE: N/A	(26) FUNCTIONAL CLASS: LOCAL RURAL ROAD		
(98b) PERCENT SHARE: N/A	(101) PARALLEL BRIDGE: NO PARALLEL BRIDGE		
(99) BORDER BRIDGE NUMBER: NOT APPLICABLE	(102) TRAFFIC DIR: 2-WAY TRAFFIC		
	(103) TEMPORARY BRIDGE: NOT APPLICABLE		
BRIDGE TYPE AND MATERIAL	(110) NATIONAL TRUCK ROUTE: NOT ON TRUCK NETWORK		
(43a) MAIN SPAN MATERIAL: CONCRETE CONTINUOUS	(37) HISTORICAL CLASS: HISTORICAL SIGNIFICANCE HAS		
(44a) APPR SPAN MATERIAL: NOT APPLICABLE	NOT BEEN DETERMINED		
(45) NUMBER OF MAIN SPANS: 2	CONDITION RATINGS		
(46) NUMBER OF APPROACH SPANS: 0	(58) DECK: N		
(107) TYPE OF DECK: CONCRETE CAST-IN-PLACE	(59) SUPERSTRUCTURE: N		
(108) TYPE OF WEARING SURFACE AND DECK PROTECTION:	(60) SUBSTRUCTURE: N		
A) TYPE OF SURFACE: ASPHALT	(61) STREAM CHANNEL AND CHANNEL PROTECTION: 6		
B) TYPE MEMBRANE: NONE	(62) CULVERT CONDITION (IF APPLICABLE): 8		
C) TYPE PROTECTION: NONE	DESIGN LOAD AND WEIGHT POSTING		
AGE AND SERVICE	(31) DESIGN LOADING: HS-20-44		
(27) YEAR THE BRIDGE WAS BUILT: 2008	WEIGHT POSTING (2 AXLE VEHICLES): ALL LEGAL LOADS		
(106) YEAR THE BRIDGE WAS BOILT. 2006 (106) YEAR THE BRIDGE WAS REHABILITATED: N/A	WEIGHT POSTING (3 OR MORE AXLES): ALL LEGAL LOADS		
(42a) SERVICE ON BRIDGE: HIGHWAY	(70) BRIDGE POSTING CODE: 5		
(42b) UNDER BRIDGE: WATERWAY	(41) WT POSTING STATUS: OPEN		
(28a) NUMBER OF LANES CARRIED BY BRIDGE: 2	APPRAISAL		
(28b) NUMBER OF LANES UNDER THE BRIDGE: 0	(67) STRUCTURAL EVALUATION: 8		
	(68) DECK GEOMETRY: 5		
	(69) UNDERCLEARANCE RATING: N		
(48) MAXIMUM SPAN LENGTH: 22.0 FT	(71) WATERWAY ADEQUACY: 6		
(49) TOTAL BRIDGE LENGTH: 33.0 FT (50a) LEFT SIDEWALK WIDTH: 0.0 FT	(72) APPROACH ROADWAY ALIGNMENT: 6		
(50b) RIGHT SIDEWALK WIDTH: 0.0 FT	(36) TRAFFIC SAFETY FEATURES: 0000		
(51) BRIDGE CURB TO CURB WIDTH: 25.6 FT	(113) SCOUR CONDITION RATING: 8		
(52) BRIDGE OUT TO OUT WIDTH: 43 FT	RECOMMENDED IMPROVEMENTS		
(32) APPROACH ROADWAY (W/ SHLDS) WIDTH: 22.0 FT	(75) TYPE OF WORK: NOT APPLICABLE		
(33) BRIDGE MEDIAN: NO MEDIAN	(76) LENGTH OF BRIDGE IMPROVEMENT: N/A		
(34) BRIDGE SKEW: 0 DEGREES	(94) BRIDGE IMPROVEMENT COST:		
(35) BRIDGE FLARE: NO FLARE	(95) ROADWAY IMPROVEMENT COST:		
(520) MIN VERTICAL CLEARANCE OVER RD: NO RESTRICTION	(96) TOTAL PROJECT COST:		
(47) MIN HORIZONTAL CLEARANCE ON ROADWAY: 25.6 FT	(97) YEAR OF IMPROVEMENT COST ESTIMATE:		
(54a) VERT UNDERCLR: NOT A HIGHWAY OR RAILROAD	INSPECTION DATES		
(54b) MIN VERTICAL UNDERCLEARANCE: NOT APPLICABLE	(90) DATE OF LAST REGULAR INSPECTION: 1/9/2020		
(55a) HORZ UNDERCLR: NOT A HIGHWAY OR RAILROAD	(91) REGULAR INSPECTION FREQUENCY (MONTHS): 24		
(55b) MIN HORZ UNDERCLR ON RIGHT: NOT APPLICABLE	(93b) DATE OF LAST UNDERWATER INSP (MO/YR): N/A		
(56) MIN HORZ UNDERCLR ON LEFT: NOT APPLICABLE	(92b) UNDERWATER INSP FREQUENCY (MONTHS):		
NAVIGATION DATA	(93c) DATE OF SPECIAL INSPECTION (MO/YR): N/A		
(38) NAV CONTROL: NO NAVIGATION CONTROL	(92c) SPECIAL INSP FREQUENCY (MONTHS):		
(39) NAVIGATION VERTICAL CLEARANCE: N/A	BROBHOED BUBGHANERO		
(116) LIFT BRIDGE VERT CLEARANCE: N/A	PRODUCED PURSUANT TO PUBLIC RECORDS REQUEST		
(40) NAVIGATION HORZ CLEARANCE: N/A	This document is covered by 23 USC §409		
	and its production pursuant to a public		

09 and its production pursuant to a public document records request does not waive the provisions of §409

BRIDGE ID NUMBER: 490A2790005 BRIDGE OWNER: LAUDERDALE COUNTY FIPS CODE: 00000 ROAD NAME: BUTLER BOTTOM RD. CROSSING: BRANCH LOCATION: 1 MI. S. OF SR3 IDENTIFICATION (16a,b) LATITUDE: Ν 35.74472 DEGREES (17a,b) LONGITUDE: w 89.46138 DEGREES (98a) BORDER BRIDGE STATE CODE: N/A (98b) PERCENT SHARE: N/A (99) BORDER BRIDGE NUMBER: NOT APPLICABLE BRIDGE TYPE AND MATERIAL (43a) MAIN SPAN MATERIAL: CONCRETE CONTINUOUS (44a) APPR SPAN MATERIAL: NOT APPLICABLE (45) NUMBER OF MAIN SPANS: 2 (46) NUMBER OF APPROACH SPANS: 0 (107) TYPE OF DECK: CONCRETE CAST-IN-PLACE (108) TYPE OF WEARING SURFACE AND DECK PROTECTION: **MONOLITHIC CONCRETE** A) TYPE OF SURFACE: **B) TYPE MEMBRANE:** NONE **EPOXY COATED REINFORCING C) TYPE PROTECTION:** AGE AND SERVICE -(27) YEAR THE BRIDGE WAS BUILT: 2005 (106) YEAR THE BRIDGE WAS REHABILITATED: N/A (42a) SERVICE ON BRIDGE: HIGHWAY WATERWAY (42b) UNDER BRIDGE: (28a) NUMBER OF LANES CARRIED BY BRIDGE: 2 (28b) NUMBER OF LANES UNDER THE BRIDGE: 0 GEOMETRIC DATA -(48) MAXIMUM SPAN LENGTH: 18.4 FT (49) TOTAL BRIDGE LENGTH: 37.1 FT (50a) LEFT SIDEWALK WIDTH: 0.0 FT (50b) RIGHT SIDEWALK WIDTH: 00 FT (51) BRIDGE CURB TO CURB WIDTH: 24 FT (52) BRIDGE OUT TO OUT WIDTH: 30.5 FT (32) APPROACH ROADWAY (W/ SHLDS) WIDTH: 22.0 FT (33) BRIDGE MEDIAN: NO MEDIAN (34) BRIDGE SKEW: **30 DEGREES** (35) BRIDGE FLARE: **NO FLARE** (520) MIN VERTICAL CLEARANCE OVER RD: NO RESTRICTION (47) MIN HORIZONTAL CLEARANCE ON ROADWAY: 24.0 FT (54a) VERT UNDERCLR: NOT A HIGHWAY OR RAILROAD (54b) MIN VERTICAL UNDERCLEARANCE: NOT APPLICABLE (55a) HORZ UNDERCLR: NOT A HIGHWAY OR RAILROAD (55b) MIN HORZ UNDERCLR ON RIGHT: NOT APPLICABLE (56) MIN HORZ UNDERCLR ON LEFT: NOT APPLICABLE NAVIGATION DATA (38) NAV CONTROL: NO NAVIGATION CONTROL (39) NAVIGATION VERTICAL CLEARANCE: N/A (116) LIFT BRIDGE VERT CLEARANCE: N/A (40) NAVIGATION HORZ CLEARANCE: N/A **PUBLICATION DATE**

19-Mar-20



COUNTY: LAUDERDALE

- ROUTE: 0A279
- SPECIAL CASE: 0
- COUNTY SEQUENCE: 1
 - LOG MILE: 1.23
- SUFFICIENCY RATING: 90.7

- CLASSIFICATION -

(103) TEMPORARY BRIDGE: NOT APP (110) NATIONAL TRUCK ROUTE: NOT ON TRUCK N (37) HISTORICAL CLASS: BRIDGE IS NOT ELIGIBLE FOR NATIONAL REGISTER	AL ROAD L BRIDGE TRAFFIC PLICABLE		
CONDITION RATINGS			
	N		
(59) SUPERSTRUCTURE:	N		
(60) SUBSTRUCTURE: (61) STREAM CHANNEL AND CHANNEL PROTECTION:	N 6		
(62) CULVERT CONDITION (IF APPLICABLE):	6 7		
DESIGN LOAD AND WEIGHT POSTING			
	US 20 44		
(31) DESIGN LOADING: WEIGHT POSTING (2 AXLE VEHICLES): ALL LEGA	HS-20-44		
WEIGHT POSTING (2 AXEE VEHICLES). ALL LEGA			
(70) BRIDGE POSTING CODE:	5		
(41) WT POSTING STATUS: OPEN	J		
(67) STRUCTURAL EVALUATION:	7		
(68) DECK GEOMETRY:	, 5		
(69) UNDERCLEARANCE RATING:	Ň		
(71) WATERWAY ADEQUACY:	7		
(72) APPROACH ROADWAY ALIGNMENT:	6		
(36) TRAFFIC SAFETY FEATURES:	0000		
(113) SCOUR CONDITION RATING:	8		
RECOMMENDED IMPROVEMENTS			
(75) TYPE OF WORK: NOT APPLICABLE			
(76) LENGTH OF BRIDGE IMPROVEMENT:	N/A		
(94) BRIDGE IMPROVEMENT COST:			
(95) ROADWAY IMPROVEMENT COST:			
(96) TOTAL PROJECT COST:			
(97) YEAR OF IMPROVEMENT COST ESTIMATE:			
INSPECTION DATES			
(90) DATE OF LAST REGULAR INSPECTION:	1/9/2020		
(91) REGULAR INSPECTION FREQUENCY (MONTHS):	24		
(93b) DATE OF LAST UNDERWATER INSP (MO/YR):	N/A		
(92b) UNDERWATER INSP FREQUENCY (MONTHS):	Ν		
(93c) DATE OF SPECIAL INSPECTION (MO/YR):	N/A		
(92c) SPECIAL INSP FREQUENCY (MONTHS):	Ν		

PRODUCED PURSUANT TO PUBLIC RECORDS REQUEST This document is covered by 23 USC §409 and its production pursuant to a public document records request does not waive the provisions of §409

NATIONAL BRIDGE INVENTOR TENNESSEE INVENTORY AND APPRAIS	TX
BRIDGE ID NUMBER: 490A2800001	COUNTY: LAUDERDALE
BRIDGE OWNER: LAUDERDALE COUNTY	ROUTE: 0A280
FIPS CODE: 00000	SPECIAL CASE: 0
ROAD NAME: BLUEBIRD HILL RD.	COUNTY SEQUENCE: 1
CROSSING: BRANCH	LOG MILE: 0.68
LOCATION: 4 MI. E. OF SR3	SUFFICIENCY RATING: 95.1
IDENTIFICATION	CLASSIFICATION
(16a,b) LATITUDE: N 35.78564 DEGREES	(112) MEETS NBIS BRIDGE LENGTH: YES
(17a,b) LONGITUDE: W 89.47853 DEGREES	(104) NATIONAL HIGHWAY SYSTEM: NOT A NHS ROUTE
(98a) BORDER BRIDGE STATE CODE: N/A	(26) FUNCTIONAL CLASS: LOCAL RURAL ROAD
(98b) PERCENT SHARE: N/A	(101) PARALLEL BRIDGE: NO PARALLEL BRIDGE
(99) BORDER BRIDGE NUMBER: NOT APPLICABLE	(102) TRAFFIC DIR: 2-WAY TRAFFIC
BRIDGE TYPE AND MATERIAL	(103) TEMPORARY BRIDGE: NOT APPLICABLE
	(110) NATIONAL TRUCK ROUTE: NOT ON TRUCK NETWORK
(43a) MAIN SPAN MATERIAL: CONCRETE CONTINUOUS (44a) APPR SPAN MATERIAL: NOT APPLICABLE	(37) HISTORICAL CLASS: HISTORICAL SIGNIFICANCE HAS NOT BEEN DETERMINED
(45) NUMBER OF MAIN SPANS: 2	CONDITION RATINGS
(46) NUMBER OF APPROACH SPANS: 0	(58) DECK: N
(107) TYPE OF DECK: CONCRETE CAST-IN-PLACE	(59) SUPERSTRUCTURE: N
(108) TYPE OF WEARING SURFACE AND DECK PROTECTION:	(60) SUBSTRUCTURE: N
A) TYPE OF SURFACE: ASPHALT	(61) STREAM CHANNEL AND CHANNEL PROTECTION: 6
B) TYPE MEMBRANE: NONE	(62) CULVERT CONDITION (IF APPLICABLE): 7
C) TYPE PROTECTION: NONE	DESIGN LOAD AND WEIGHT POSTING
	(31) DESIGN LOADING: HS-20-44
AGE AND SERVICE	WEIGHT POSTING (2 AXLE VEHICLES): ALL LEGAL LOADS
(27) YEAR THE BRIDGE WAS BUILT: 2008	WEIGHT POSTING (2 / KEE VEI NOLEO). ALL LEGAL LOADS
(106) YEAR THE BRIDGE WAS REHABILITATED: N/A	(70) BRIDGE POSTING CODE: 5
(42a) SERVICE ON BRIDGE: HIGHWAY	(41) WT POSTING STATUS: OPEN
(42b) UNDER BRIDGE: WATERWAY	APPRAISAL
(28a) NUMBER OF LANES CARRIED BY BRIDGE: 2 (28b) NUMBER OF LANES UNDER THE BRIDGE: 0	(67) STRUCTURAL EVALUATION: 7
	(68) DECK GEOMETRY: 5
GEOMETRIC DATA	(69) UNDERCLEARANCE RATING:
(48) MAXIMUM SPAN LENGTH: 23.5 FT	(71) WATERWAY ADEQUACY: 6
(49) TOTAL BRIDGE LENGTH: 56.0 FT	(72) APPROACH ROADWAY ALIGNMENT: 6
(50a) LEFT SIDEWALK WIDTH: 0.0 FT	(36) TRAFFIC SAFETY FEATURES: 0000
(50b) RIGHT SIDEWALK WIDTH: 0.0 FT	(113) SCOUR CONDITION RATING: 8
(51) BRIDGE CURB TO CURB WIDTH: 27.9 FT	RECOMMENDED IMPROVEMENTS
(52) BRIDGE OUT TO OUT WIDTH: 52.8 FT	(75) TYPE OF WORK: NOT APPLICABLE
(32) APPROACH ROADWAY (W/ SHLDS) WIDTH: 19.0 FT	(76) LENGTH OF BRIDGE IMPROVEMENT: N/A
(33) BRIDGE MEDIAN: NO MEDIAN	(94) BRIDGE IMPROVEMENT COST:
(34) BRIDGE SKEW: 20 DEGREES	(95) ROADWAY IMPROVEMENT COST:
(35) BRIDGE FLARE: NO FLARE	(96) TOTAL PROJECT COST:
(520) MIN VERTICAL CLEARANCE OVER RD: NO RESTRICTION	(97) YEAR OF IMPROVEMENT COST ESTIMATE:
(47) MIN HORIZONTAL CLEARANCE ON ROADWAY: 27.9 FT	
(54b) MIN VERTICAL UNDERCLEARANCE: NOT APPLICABLE	(90) DATE OF LAST REGULAR INSPECTION: 1/9/2020

NOT A HIGHWAY OR RAILROAD

NO NAVIGATION CONTROL

NOT APPLICABLE

NOT APPLICABLE

N/A

N/A

N/A

1/9/2020	(90) DATE OF LAST REGULAR INSPECTION:
NTHS): 24	(91) REGULAR INSPECTION FREQUENCY (MONTHS):
'YR): N/A	(93b) DATE OF LAST UNDERWATER INSP (MO/YR):
ΓHS): Ν	(92b) UNDERWATER INSP FREQUENCY (MONTHS):
N/A	(93c) DATE OF SPECIAL INSPECTION (MO/YR):
Ν	(92c) SPECIAL INSP FREQUENCY (MONTHS):

PRODUCED PURSUANT TO PUBLIC RECORDS REQUEST This document is covered by 23 USC §409 and its production pursuant to a public document records request does not waive the provisions of §409

PUBLICATION DATE 19-Mar-20

(55a) HORZ UNDERCLR:

(38) NAV CONTROL:

(55b) MIN HORZ UNDERCLR ON RIGHT:

(56) MIN HORZ UNDERCLR ON LEFT:

(116) LIFT BRIDGE VERT CLEARANCE:

(40) NAVIGATION HORZ CLEARANCE:

(39) NAVIGATION VERTICAL CLEARANCE:

- NAVIGATION DATA

NATIONAL TENNESSEE INVENT		-	-		TN
BRIDGE ID NUMBER: 490A2890001					COU
BRIDGE OWNER: LAUDERDALE C	OUN	ТҮ			RO
FIPS CODE: 00000				:	SPECIAL C
ROAD NAME: COUNTRY CLUE	B RD.			COUN	TY SEQUE
CROSSING: BRANCH					LOG N
LOCATION: 2 MI. E. OF RIPL	EΥ			SUFFIC	IENCY RAT
IDENTIFICATI	ION			CLAS	SIFICAT
(16a,b) LATITUDE:	Ν	35.74675	DEGREES	(112) MEETS NBIS BRIDGE I	LENGTH:
(17a,b) LONGITUDE:	w	89.49242	DEGREES	(104) NATIONAL HIGHWAY S	SYSTEM:
(98a) BORDER BRIDGE STATE CODE:			N/A	(26) FUNCTIONAL CLASS:	
(98b) PERCENT SHARE:			N/A	(101) PARALLEL BRIDGE:	
(99) BORDER BRIDGE NUMBER:		NOT A	PPLICABLE	(102) TRAFFIC DIR:	

BRIDGE TYPE AND MATERIAL

(43a) MAIN SPAN MATERIAL: CONCRETE CONTINUOUS (44a) APPR SPAN MATERIAL: NOT APPLICABLE

(45) NUMBER OF MAIN SPANS:	2	
(46) NUMBER OF APPROACH SPA	NS: 0	
(107) TYPE OF DECK:	CONCRETE PRECAST PANELS	
(108) TYPE OF WEARING SURFACE AND DECK PROTECTION:		
A) TYPE OF SURFACE:	ASPHALT	
B) TYPE MEMBRANE:	NONE	
C) TYPE PROTECTION:	NONE	
AGE AND SERVICE		

 (27) YEAR THE BRIDGE WAS BUILT: (106) YEAR THE BRIDGE WAS REHABILITATED: (42a) SERVICE ON BRIDGE: (42b) UNDER BRIDGE: (28a) NUMBER OF LANES CARRIED BY BRIDGE: (28b) NUMBER OF LANES UNDER THE BRIDGE: 	1988 N/A HIGHWAY WATERWAY 2 0
GEOMETRIC DATA	
(48) MAXIMUM SPAN LENGTH:	12.1 FT
(49) TOTAL BRIDGE LENGTH:	24.9 FT
(50a) LEFT SIDEWALK WIDTH:	0.0 FT
(50b) RIGHT SIDEWALK WIDTH:	0.0 FT
(51) BRIDGE CURB TO CURB WIDTH:	25.9 FT
(52) BRIDGE OUT TO OUT WIDTH:	29.5 FT
(32) APPROACH ROADWAY (W/ SHLDS) WIDTH:	29.9 FT
(33) BRIDGE MEDIAN:	NO MEDIAN
(34) BRIDGE SKEW:	30 DEGREES
(35) BRIDGE FLARE:	NO FLARE
(520) MIN VERTICAL CLEARANCE OVER RD:	
(47) MIN HORIZONTAL CLEARANCE ON ROADW	AY: 25.9 FT
(54a) VERT UNDERCLR: NOT A HIGHW	AY OR RAILROAD
(54b) MIN VERTICAL UNDERCLEARANCE:	NOT APPLICABLE
(55a) HORZ UNDERCLR: NOT A HIGHW	
(55b) MIN HORZ UNDERCLR ON RIGHT:	
(56) MIN HORZ UNDERCLR ON LEFT:	NOT APPLICABLE
NAVIGATION DATA	
	GATION CONTROL
(39) NAVIGATION VERTICAL CLEARANCE:	N/A
(116) LIFT BRIDGE VERT CLEARANCE:	N/A
(40) NAVIGATION HORZ CLEARANCE:	N/A



UNTY: LAUDERDALE OUTE: 0A289

- CASE: 0
- ENCE: 1
 - MILE: 0.45
- TING: 90.6

tion -

(26)FUNCTIONAL CLASS:LOCAL RU(101)PARALLEL BRIDGE:NO PARALLI(102)TRAFFIC DIR:2-WA	Y TRAFFIC PLICABLE NETWORK
(58) DECK:	N
(59) SUPERSTRUCTURE:	N
(60) SUBSTRUCTURE:	N
(61) STREAM CHANNEL AND CHANNEL PROTECTION:	7
(62) CULVERT CONDITION (IF APPLICABLE):	7
DESIGN LOAD AND WEIGHT POSTING	
(31) DESIGN LOADING:	HS-20-44
WEIGHT POSTING (2 AXLE VEHICLES): ALL LEG	AL LOADS
WEIGHT POSTING (3 OR MORE AXLES): ALL LEG	AL LOADS
(70) BRIDGE POSTING CODE:	5
(41) WT POSTING STATUS: OPEN	
APPRAISAL	
(67) STRUCTURAL EVALUATION:	7
(68) DECK GEOMETRY:	5
(69) UNDERCLEARANCE RATING:	Ν
(71) WATERWAY ADEQUACY:	6
(72) APPROACH ROADWAY ALIGNMENT:	8
(36) TRAFFIC SAFETY FEATURES:	0000
(113) SCOUR CONDITION RATING:	8
RECOMMENDED IMPROVEMENTS	
(75) TYPE OF WORK: NOT APPLICABLE	
(76) LENGTH OF BRIDGE IMPROVEMENT:	N/A
(94) BRIDGE IMPROVEMENT COST:	
(95) ROADWAY IMPROVEMENT COST:	
(96) TOTAL PROJECT COST:	
(97) YEAR OF IMPROVEMENT COST ESTIMATE:	
INSPECTION DATES	
(90) DATE OF LAST REGULAR INSPECTION:	1/14/2020
(91) REGULAR INSPECTION FREQUENCY (MONTHS):	24
(93b) DATE OF LAST UNDERWATER INSP (MO/YR):	N/A
(92b) UNDERWATER INSP FREQUENCY (MONTHS):	N N/A
(93c) DATE OF SPECIAL INSPECTION (MO/YR):	N/A
(92c) SPECIAL INSP FREQUENCY (MONTHS):	N

PRODUCED PURSUANT TO PUBLIC RECORDS REQUEST This document is covered by 23 USC §409 and its production pursuant to a public document records request does not waive the provisions of §409

NATIONAL BRIDGE INVENTOR TENNESSEE INVENTORY AND APPRAIS	TN	
BRIDGE ID NUMBER: 490A2890003 BRIDGE OWNER: LAUDERDALE COUNTY	COUNTY: LAUDERDALE ROUTE: 0A289	
FIPS CODE: 00000	SPECIAL CASE: 0	
ROAD NAME: COUNTRY CLUB RD.	COUNTY SEQUENCE: 1	
CROSSING: BRANCH	LOG MILE: 0.67	
LOCATION: 1 MI. E. OF RIPLEY	SUFFICIENCY RATING: 86.0	
(16a,b) LATITUDE: N 35.74686 DEGREES	(112) MEETS NBIS BRIDGE LENGTH: YES	
(17a,b) LONGITUDE: W 89.49625 DEGREES	(104) NATIONAL HIGHWAY SYSTEM: NOT A NHS ROUTE	
(98a) BORDER BRIDGE STATE CODE: N/A	(26) FUNCTIONAL CLASS: LOCAL RURAL ROAD	
(98b) PERCENT SHARE: N/A	(101) PARALLEL BRIDGE: NO PARALLEL BRIDGE	
(99) BORDER BRIDGE NUMBER: NOT APPLICABLE	(102) TRAFFIC DIR: 2-WAY TRAFFIC	
BRIDGE TYPE AND MATERIAL	(103) TEMPORARY BRIDGE: NOT APPLICABLE	
-	(110) NATIONAL TRUCK ROUTE: NOT ON TRUCK NETWORK	
(43a) MAIN SPAN MATERIAL: CONCRETE CONTINUOUS (44a) APPR SPAN MATERIAL: NOT APPLICABLE	CRETE CONTINUOUS (37) HISTORICAL CLASS BRIDGE IS NOT ELIGIBLE FOR THE	
(45) NUMBER OF MAIN SPANS: 3	CONDITION RATINGS	
(46) NUMBER OF APPROACH SPANS: 0	(58) DECK: N	
(107) TYPE OF DECK: CONCRETE CAST-IN-PLACE	(59) SUPERSTRUCTURE: N	
(108) TYPE OF WEARING SURFACE AND DECK PROTECTION:	(60) SUBSTRUCTURE: N	
A) TYPE OF SURFACE: MONOLITHIC CONCRETE	(61) STREAM CHANNEL AND CHANNEL PROTECTION: 7	
B) TYPE MEMBRANE: NONE	(62) CULVERT CONDITION (IF APPLICABLE): 7	
C) TYPE PROTECTION: EPOXY COATED REINFORCING	DESIGN LOAD AND WEIGHT POSTING	
AGE AND SERVICE	(31) DESIGN LOADING: HS-20-44	
(27) YEAR THE BRIDGE WAS BUILT: 2002	WEIGHT POSTING (2 AXLE VEHICLES): ALL LEGAL LOADS	
(106) YEAR THE BRIDGE WAS REHABILITATED: N/A	WEIGHT POSTING (3 OR MORE AXLES): ALL LEGAL LOADS	
(42a) SERVICE ON BRIDGE: HIGHWAY	(70) BRIDGE POSTING CODE: 5	
(42b) UNDER BRIDGE: WATERWAY		
(28a) NUMBER OF LANES CARRIED BY BRIDGE: 2	APPRAISAL	
(28b) NUMBER OF LANES UNDER THE BRIDGE: 0	(67) STRUCTURAL EVALUATION: 7	
GEOMETRIC DATA	(68) DECK GEOMETRY: 4	
(48) MAXIMUM SPAN LENGTH: 17.4 FT	(69) UNDERCLEARANCE RATING: N (71) WATERWAY ADEQUACY: 6	
(49) TOTAL BRIDGE LENGTH: 56.4 FT	(71) WATERWAY ADEQUACY:6(72) APPROACH ROADWAY ALIGNMENT:8	
(50a) LEFT SIDEWALK WIDTH: 0.0 FT	(36) TRAFFIC SAFETY FEATURES: 0010	
(50b) RIGHT SIDEWALK WIDTH: 0.0 FT	(113) SCOUR CONDITION RATING: 8	
(51) BRIDGE CURB TO CURB WIDTH: 24 FT	RECOMMENDED IMPROVEMENTS	
(52) BRIDGE OUT TO OUT WIDTH: 29.9 FT	(75) TYPE OF WORK: NOT APPLICABLE	
(32) APPROACH ROADWAY (W/ SHLDS) WIDTH: 27.9 FT	(76) LENGTH OF BRIDGE IMPROVEMENT: N/A	
(33) BRIDGE MEDIAN: NO MEDIAN	(94) BRIDGE IMPROVEMENT COST:	
(34) BRIDGE SKEW: 30 DEGREES (35) BRIDGE FLARE: NO FLARE	(95) ROADWAY IMPROVEMENT COST:	
(35) BRIDGE FLARE: NO FLARE (520) MIN VERTICAL CLEARANCE OVER RD: NO RESTRICTION	(96) TOTAL PROJECT COST:	
(47) MIN HORIZONTAL CLEARANCE ON ROADWAY: 24.0 FT	(97) YEAR OF IMPROVEMENT COST ESTIMATE:	
(54a) VERT UNDERCLR: NOT A HIGHWAY OR RAILROAD	INSPECTION DATES	
(54b) MIN VERTICAL UNDERCLEARANCE: NOT APPLICABLE	(90) DATE OF LAST REGULAR INSPECTION: 1/14/2020	
(55a) HORZ UNDERCLR: NOT A HIGHWAY OR RAILROAD	(91) REGULAR INSPECTION FREQUENCY (MONTHS): 24	
(55b) MIN HORZ UNDERCLR ON RIGHT: NOT APPLICABLE	(93b) DATE OF LAST UNDERWATER INSP (MO/YR): N/A	
(56) MIN HORZ UNDERCLR ON LEFT: NOT APPLICABLE	(92b) UNDERWATER INSP FREQUENCY (MONTHS): N	
NAVIGATION DATA	(93c) DATE OF SPECIAL INSPECTION (MO/YR): N/A	
(38) NAV CONTROL: NO NAVIGATION CONTROL	(92c) SPECIAL INSP FREQUENCY (MONTHS): N	
(39) NAVIGATION VERTICAL CLEARANCE: N/A	PRODUCED PURSUANT TO	
(116) LIFT BRIDGE VERT CLEARANCE: N/A	PUBLIC RECORDS REQUEST	
(40) NAVIGATION HORZ CLEARANCE: N/A	This document is covered by 23 USC §409	
PUBLICATION DATE	and its production pursuant to a public	

PUBLIC RECORDS REQUEST This document is covered by 23 USC §409 and its production pursuant to a public document records request does not waive the provisions of §409

NATIONAL BRIDGE INVENTOR TENNESSEE INVENTORY AND APPRAIS	TX	
BRIDGE ID NUMBER: 490A2910007	COUNTY: LAUDERDALE	
BRIDGE OWNER: LAUDERDALE COUNTY	ROUTE: 0A291	
FIPS CODE: 00000	SPECIAL CASE: 0	
ROAD NAME: PARCHMAN RD.	COUNTY SEQUENCE: 1	
CROSSING: BRANCH	LOG MILE: 0.63	
LOCATION: 2.5 MI. N.E. OF RIPLEY	SUFFICIENCY RATING: 31.7	
IDENTIFICATION		
(16a,b) LATITUDE: N 35.76622 DEGREES	(112) MEETS NBIS BRIDGE LENGTH: YES	
(17a,b) LONGITUDE: W 89.49561 DEGREES	(104) NATIONAL HIGHWAY SYSTEM: NOT A NHS ROUTE	
(98a) BORDER BRIDGE STATE CODE: N/A	(26) FUNCTIONAL CLASS: LOCAL RURAL ROAD	
(98b) PERCENT SHARE: N/A	(101) PARALLEL BRIDGE: NO PARALLEL BRIDGE	
(99) BORDER BRIDGE NUMBER: NOT APPLICABLE	(102) TRAFFIC DIR: 2-WAY TRAFFIC	
	(103) TEMPORARY BRIDGE: TEMPORARY BRIDGE IN-PLACE	
BRIDGE TYPE AND MATERIAL	(110) NATIONAL TRUCK ROUTE: NOT ON TRUCK NETWORK	
(43a) MAIN SPAN MATERIAL: WOOD OR TIMBER (37) HISTORICAL CLASS: HISTORICAL SIGNIFICANCE HAS		
(44a) APPR SPAN MATERIAL: NOT APPLICABLE NOT BEEN DETERMINED		
(45) NUMBER OF MAIN SPANS: 1	CONDITION RATINGS	
(46) NUMBER OF APPROACH SPANS: 0	(58) DECK: 6	
(107) TYPE OF DECK: WOOD OR TIMBER	(59) SUPERSTRUCTURE: 5	
(108) TYPE OF WEARING SURFACE AND DECK PROTECTION:	(60) SUBSTRUCTURE: 2	
A) TYPE OF SURFACE: ASPHALT	(61) STREAM CHANNEL AND CHANNEL PROTECTION: 6	
B) TYPE MEMBRANE: NONE	(62) CULVERT CONDITION (IF APPLICABLE): N	
C) TYPE PROTECTION: NONE	DESIGN LOAD AND WEIGHT POSTING	
AGE AND SERVICE	(31) DESIGN LOADING: OTHER OR UNKNOWN	
	WEIGHT POSTING (2 AXLE VEHICLES): ALL LEGAL LOADS	
(27) YEAR THE BRIDGE WAS BUILT: 1974	WEIGHT POSTING (3 OR MORE AXLES): ALL LEGAL LOADS	
(106) YEAR THE BRIDGE WAS REHABILITATED: N/A	(70) BRIDGE POSTING CODE: 5	
(42a) SERVICE ON BRIDGE: HIGHWAY	(41) WT POSTING STATUS: OPEN, TEMP STRUCTURE	
(42b) UNDER BRIDGE: WATERWAY (28a) NUMBER OF LANES CARRIED BY BRIDGE: 2	2 APPRAISAL	
(28b) NUMBER OF LANES UNDER THE BRIDGE: 0	(67) STRUCTURAL EVALUATION: 2	
	(68) DECK GEOMETRY: 5	
GEOMETRIC DATA	(69) UNDERCLEARANCE RATING:	
(48) MAXIMUM SPAN LENGTH: 20.0 FT	(71) WATERWAY ADEQUACY: 6	
(49) TOTAL BRIDGE LENGTH: 20.0 FT	(72) APPROACH ROADWAY ALIGNMENT: 8	
(50a) LEFT SIDEWALK WIDTH: 0.0 FT	(36) TRAFFIC SAFETY FEATURES: 0000	
(50b) RIGHT SIDEWALK WIDTH: 0.0 FT	(113) SCOUR CONDITION RATING: 5	
(51) BRIDGE CURB TO CURB WIDTH: 24.9 FT	RECOMMENDED IMPROVEMENTS	
(52) BRIDGE OUT TO OUT WIDTH: 25.9 FT	(75) TYPE OF WORK: BRIDGE REPLACEMENT	
(32) APPROACH ROADWAY (W/ SHLDS) WIDTH: 27.9 FT	(75) LENGTH OF BRIDGE IMPROVEMENT: 40 FT	
(33) BRIDGE MEDIAN: NO MEDIAN	(94) BRIDGE IMPROVEMENT COST: \$255,000.00	
(34) BRIDGE SKEW: 0 DEGREES		
(35) BRIDGE FLARE: NO FLARE	()	
(520) MIN VERTICAL CLEARANCE OVER RD: NO RESTRICTION		
(47) MIN HORIZONTAL CLEARANCE ON ROADWAY: 24.9 FT		
(54a) VERT UNDERCLR: NOT A HIGHWAY OR RAILROAD		
(54b) MIN VERTICAL UNDERCLEARANCE: NOT APPLICABLE	(90) DATE OF LAST REGULAR INSPECTION: 1/14/2020	
(55a) HORZ UNDERCLR: NOT A HIGHWAY OR RAILROAD	(91) REGULAR INSPECTION FREQUENCY (MONTHS): 24	
(55b) MIN HORZ UNDERCLR ON RIGHT: NOT APPLICABLE	(93b) DATE OF LAST UNDERWATER INSP (MO/YR): N/A	
(56) MIN HORZ UNDERCLR ON LEFT: NOT APPLICABLE	(92b) UNDERWATER INSP FREQUENCY (MONTHS): N	
	(93c) DATE OF SPECIAL INSPECTION (MO/YR): N/A	
(38) NAV CONTROL: NO NAVIGATION CONTROL	(92c) SPECIAL INSP_FREQUENCY (MONTHS):	
(39) NAVIGATION VERTICAL CLEARANCE:N/A(116) LIFT BRIDGE VERT CLEARANCE:N/A	PRODUCED PURSUANT TO	
(116) LIFT BRIDGE VERT CLEARANCE:N/A(40) NAVIGATION HORZ CLEARANCE:N/A	PUBLIC RECORDS REQUEST	
	This document is covered by 23 USC §409 and its production pursuant to a public	
	and its production pursuant to a public	

09 and its production pursuant to a public document records request does not waive the provisions of §409

NATIONAL BRIDGE INVENTO TENNESSEE INVENTORY AND APPRAI	SAL REPORT TN DEPARTMENT
	OF TRANSPORTATION
BRIDGE ID NUMBER: 490A2910001	COUNTY: LAUDERDALE
BRIDGE OWNER: LAUDERDALE COUNTY	ROUTE: 0A291
FIPS CODE: 00000	
ROAD NAME: PARCHMAN RD.	
CROSSING: BRANCH	LOG MILE: 1.28
LOCATION: 3 MI. N.E. OF RIPLEY	SUFFICIENCY RATING: 85.2
IDENTIFICATION	
(16a,b) LATITUDE: N 35.77167 DEGREES	(112) MEETS NBIS BRIDGE LENGTH: YES
(17a,b) LONGITUDE: W 89.49019 DEGREES	(104) NATIONAL HIGHWAY SYSTEM: NOT A NHS ROUTE
(98a) BORDER BRIDGE STATE CODE: N/A	(26) FUNCTIONAL CLASS: LOCAL RURAL ROAD
(98b) PERCENT SHARE: N/A	(101) PARALLEL BRIDGE: NO PARALLEL BRIDGE
(99) BORDER BRIDGE NUMBER: NOT APPLICABLE	(102) TRAFFIC DIR: 2-WAY TRAFFIC
BRIDGE TYPE AND MATERIAL	(103) TEMPORARY BRIDGE: NOT APPLICABLE
(43a) MAIN SPAN MATERIAL: CONCRETE CONTINUOUS	(110) NATIONAL TRUCK ROUTE: NOT ON TRUCK NETWORK
44a) APPR SPAN MATERIAL: NOT APPLICABLE (37) HISTORICAL CLASS: HISTORICAL SIGNIFICANCE HAS NOT BEEN DETERMINED	
(45) NUMBER OF MAIN SPANS: 2	CONDITION RATINGS
(46) NUMBER OF APPROACH SPANS: 0	(58) DECK: N
(107) TYPE OF DECK: CONCRETE PRECAST PANELS	(59) SUPERSTRUCTURE: N
(108) TYPE OF WEARING SURFACE AND DECK PROTECTION:	(60) SUBSTRUCTURE: N
A) TYPE OF SURFACE: ASPHALT	(61) STREAM CHANNEL AND CHANNEL PROTECTION: 6
B) TYPE MEMBRANE: NONE	(62) CULVERT CONDITION (IF APPLICABLE): 7
C) TYPE PROTECTION: NONE	DESIGN LOAD AND WEIGHT POSTING
,	(31) DESIGN LOADING: HS-20-44
	WEIGHT POSTING (2 AXLE VEHICLES): ALL LEGAL LOADS
(27) YEAR THE BRIDGE WAS BUILT: 1984	WEIGHT POSTING (3 OR MORE AXLES): ALL LEGAL LOADS
(106) YEAR THE BRIDGE WAS REHABILITATED: N/A	(70) BRIDGE POSTING CODE: 5
(42a) SERVICE ON BRIDGE: HIGHWAY	(41) WT POSTING STATUS: OPEN
(42b) UNDER BRIDGE: WATERWAY (28a) NUMBER OF LANES CARRIED BY BRIDGE: 2	APPRAISAL
(28a) NUMBER OF LANES CARRIED BY BRIDGE: 2 (28b) NUMBER OF LANES UNDER THE BRIDGE: 0	(67) STRUCTURAL EVALUATION: 7
	(68) DECK GEOMETRY: 4
GEOMETRIC DATA	(69) UNDERCLEARANCE RATING: N
(48) MAXIMUM SPAN LENGTH: 12.1 FT	(71) WATERWAY ADEQUACY: 6
(49) TOTAL BRIDGE LENGTH: 26.9 FT	(72) APPROACH ROADWAY ALIGNMENT: 8
(50a) LEFT SIDEWALK WIDTH: 0.0 FT	(36) TRAFFIC SAFETY FEATURES: 0000
(50b) RIGHT SIDEWALK WIDTH: 0.0 FT	(113) SCOUR CONDITION RATING: 8
(51) BRIDGE CURB TO CURB WIDTH: 22 FT	RECOMMENDED IMPROVEMENTS
(52) BRIDGE OUT TO OUT WIDTH: 25.3 FT	(75) TYPE OF WORK: NOT APPLICABLE
(32) APPROACH ROADWAY (W/ SHLDS) WIDTH: 27.9 FT	(76) LENGTH OF BRIDGE IMPROVEMENT: N/A
(33) BRIDGE MEDIAN: NO MEDIAN	(94) BRIDGE IMPROVEMENT COST:
(34) BRIDGE SKEW: 15 DEGREES	(95) ROADWAY IMPROVEMENT COST:
(520) MIN VERTICAL CLEARANCE OVER RD: NO RESTRICTION	(97) YEAR OF IMPROVEMENT COST ESTIMATE:
(47) MIN HORIZONTAL CLEARANCE ON ROADWAY: 22.0 FT	
(54a) VERT UNDERCLR: NOT A HIGHWAY OR RAILROAD	
(54b) MIN VERTICAL UNDERCLEARANCE: NOT A PICLABLE	(90) DATE OF LAST REGULAR INSPECTION:1/14/2020(91) REGULAR INSPECTION FREQUENCY (MONTHS):24
(55a) HORZ UNDERCLR: NOT A HIGHWAY OR RAILROAD (55b) MIN HORZ UNDERCLR ON RIGHT: NOT APPLICABLE	
(55b) MIN HORZ UNDERCLR ON RIGHT: NOT APPLICABLE (56) MIN HORZ UNDERCLR ON LEFT: NOT APPLICABLE	(93b) DATE OF LAST UNDERWATER INSP (MO/YR): N/A (92b) UNDERWATER INSP FREQUENCY (MONTHS): N
	(92c) DATE OF SPECIAL INSPECTION (MO/YR): N/A
(38) NAV CONTROL: NO NAVIGATION CONTROL	(93c) DATE OF SPECIAL INSPECTION (MO/TR).
(39) NAVIGATION VERTICAL CLEARANCE: N/A	
(116) LIFT BRIDGE VERT CLEARANCE: N/A	PRODUCED PURSUANT TO
(40) NAVIGATION HORZ CLEARANCE: N/A	PUBLIC RECORDS REQUEST
	This document is covered by 23 USC §409
PUBLICATION DATE	and its production pursuant to a public

and its production pursuant to a public document records request does not waive the provisions of §409

NATIONAL BRIDGE INVENTOR TENNESSEE INVENTORY AND APPRAIS	TN
BRIDGE ID NUMBER: 490A2980001	COUNTY: LAUDERDALE
BRIDGE OWNER: LAUDERDALE COUNTY	ROUTE: 0A298
FIPS CODE: 00000	SPECIAL CASE: 0
ROAD NAME: HYDE RD.	COUNTY SEQUENCE: 1
CROSSING: HYDE CREEK	LOG MILE: 1.23
LOCATION: 1 MI. E. OF RIPLEY	SUFFICIENCY RATING: 62.8
IDENTIFICATION	CLASSIFICATION
(16a,b) LATITUDE: N 35.71568 DEGREES	(112) MEETS NBIS BRIDGE LENGTH: YES
(17a,b) LONGITUDE: W 89.53064 DEGREES	(104) NATIONAL HIGHWAY SYSTEM: NOT A NHS ROUTE
(98a) BORDER BRIDGE STATE CODE: N/A	(26) FUNCTIONAL CLASS: LOCAL RURAL ROAD
(98b) PERCENT SHARE: N/A	(101) PARALLEL BRIDGE: NO PARALLEL BRIDGE
(99) BORDER BRIDGE NUMBER: NOT APPLICABLE	(102) TRAFFIC DIR:2-WAY TRAFFIC(103) TEMPORARY BRIDGE:NOT APPLICABLE
BRIDGE TYPE AND MATERIAL	(100) NATIONAL TRUCK ROUTE: NOT ON TRUCK NETWORK
(43a) MAIN SPAN MATERIAL: STEEL (44a) APPR SPAN MATERIAL: NOT APPLICABLE	(37) HISTORICAL CLASS: HISTORICAL SIGNIFICANCE HAS NOT BEEN DETERMINED
(45) NUMBER OF MAIN SPANS: 1	CONDITION RATINGS
(46) NUMBER OF APPROACH SPANS: 0	(58) DECK: 6
(107) TYPE OF DECK: WOOD OR TIMBER	(59) SUPERSTRUCTURE: 6
(108) TYPE OF WEARING SURFACE AND DECK PROTECTION:	(60) SUBSTRUCTURE: 6
A) TYPE OF SURFACE: ASPHALT	(61) STREAM CHANNEL AND CHANNEL PROTECTION: 6
B) TYPE MEMBRANE: NONE	(62) CULVERT CONDITION (IF APPLICABLE): N
C) TYPE PROTECTION: NONE	DESIGN LOAD AND WEIGHT POSTING
AGE AND SERVICE	(31) DESIGN LOADING: OTHER OR UNKNOWN
(27) YEAR THE BRIDGE WAS BUILT: 1975	WEIGHT POSTING (2 AXLE VEHICLES):ALL LEGAL LOADSWEIGHT POSTING (3 OR MORE AXLES):ALL LEGAL LOADS
(106) YEAR THE BRIDGE WAS REHABILITATED: 2006	(70) BRIDGE POSTING CODE: 5
(42a) SERVICE ON BRIDGE: HIGHWAY	(41) WT POSTING STATUS: WEIGHT POSTED
(42b) UNDER BRIDGE: WATERWAY	APPRAISAL
(28a) NUMBER OF LANES CARRIED BY BRIDGE:2(28b) NUMBER OF LANES UNDER THE BRIDGE:0	(67) STRUCTURAL EVALUATION: 5
	(68) DECK GEOMETRY: 4
	(69) UNDERCLEARANCE RATING: N
(48) MAXIMUM SPAN LENGTH: 40.4 FT (49) TOTAL BRIDGE LENGTH: 40.4 FT	(71) WATERWAY ADEQUACY: 7
(50a) LEFT SIDEWALK WIDTH: 0.0 FT	(72) APPROACH ROADWAY ALIGNMENT: 8
(50b) RIGHT SIDEWALK WIDTH: 0.0 FT	(36) TRAFFIC SAFETY FEATURES: 0000
(51) BRIDGE CURB TO CURB WIDTH: 22.6 FT	(113) SCOUR CONDITION RATING: 5
(52) BRIDGE OUT TO OUT WIDTH: 24 FT	RECOMMENDED IMPROVEMENTS
(32) APPROACH ROADWAY (W/ SHLDS) WIDTH: 25.9 FT	(75) TYPE OF WORK: BRIDGE WIDENING (NO DECK REPAIRS NEEDED)
(33) BRIDGE MEDIAN: NO MEDIAN	(76) LENGTH OF BRIDGE IMPROVEMENT: 40.4 FT (94) BRIDGE IMPROVEMENT COST: \$83,000.00
(34) BRIDGE SKEW: 0 DEGREES	(94) BRIDGE IMPROVEMENT COST: \$83,000.00 (95) ROADWAY IMPROVEMENT COST: \$9,000.00
(35) BRIDGE FLARE: NO FLARE	(96) TOTAL PROJECT COST: \$125,000.00
(520) MIN VERTICAL CLEARANCE OVER RD: NO RESTRICTION	(97) YEAR OF IMPROVEMENT COST ESTIMATE: 2018
(47) MIN HORIZONTAL CLEARANCE ON ROADWAY: 22.6 FT (54a) VERT UNDERCLR: NOT A HIGHWAY OR RAILROAD	INSPECTION DATES
(54b) MIN VERTICAL UNDERCLEARANCE: NOT APPLICABLE	(90) DATE OF LAST REGULAR INSPECTION: 1/27/2020
(55a) HORZ UNDERCLR: NOT A HIGHWAY OR RAILROAD	(91) REGULAR INSPECTION FREQUENCY (MONTHS): 24
(55b) MIN HORZ UNDERCLR ON RIGHT: NOT APPLICABLE	(93b) DATE OF LAST UNDERWATER INSP (MO/YR): N/A
(56) MIN HORZ UNDERCLR ON LEFT: NOT APPLICABLE	(92b) UNDERWATER INSP FREQUENCY (MONTHS):
	(93c) DATE OF SPECIAL INSPECTION (MO/YR): N/A
(38) NAV CONTROL: NO NAVIGATION CONTROL	(92c) SPECIAL INSP FREQUENCY (MONTHS): N
(39) NAVIGATION VERTICAL CLEARANCE: N/A	PRODUCED PURSUANT TO
(116) LIFT BRIDGE VERT CLEARANCE: N/A	PUBLIC RECORDS REQUEST
(40) NAVIGATION HORZ CLEARANCE: N/A	This document is covered by 23 USC §409
PUBLICATION DATE	and its production pursuant to a public document records request does not

document records request does not waive the provisions of §409

BRIDGE ID NUMBER: 490A3160001 BRIDGE OWNER: LAUDERDALE COUNTY FIPS CODE: 00000 ROAD NAME: BERRY MORROW RD. CROSSING: BRANCH LOCATION: 5 MI. W. OF HAYWOOD CO. IDENTIFICATION (16a,b) LATITUDE: Ν 35.61922 DEGREES (17a,b) LONGITUDE: w 89.53097 DEGREES (98a) BORDER BRIDGE STATE CODE: N/A (98b) PERCENT SHARE: N/A (99) BORDER BRIDGE NUMBER: NOT APPLICABLE BRIDGE TYPE AND MATERIAL (43a) MAIN SPAN MATERIAL: PRESTRESSED CONCRETE CONTINUOUS (44a) APPR SPAN MATERIAL: NOT APPLICABLE (45) NUMBER OF MAIN SPANS: 3 (46) NUMBER OF APPROACH SPANS: 0 (107) TYPE OF DECK: CONCRETE PRECAST PANELS (108) TYPE OF WEARING SURFACE AND DECK PROTECTION: **MONOLITHIC CONCRETE** A) TYPE OF SURFACE: **B) TYPE MEMBRANE:** NONE **EPOXY COATED REINFORCING C) TYPE PROTECTION:** AGE AND SERVICE -(27) YEAR THE BRIDGE WAS BUILT: 1994 (106) YEAR THE BRIDGE WAS REHABILITATED: N/A (42a) SERVICE ON BRIDGE: HIGHWAY (42b) UNDER BRIDGE: WATERWAY (28a) NUMBER OF LANES CARRIED BY BRIDGE: 2 (28b) NUMBER OF LANES UNDER THE BRIDGE: 0 GEOMETRIC DATA -(48) MAXIMUM SPAN LENGTH: 49.9 FT (49) TOTAL BRIDGE LENGTH: 122.0 FT (50a) LEFT SIDEWALK WIDTH: 0.0 FT (50b) RIGHT SIDEWALK WIDTH: 00 FT (51) BRIDGE CURB TO CURB WIDTH: 24 FT (52) BRIDGE OUT TO OUT WIDTH: 26.2 FT (32) APPROACH ROADWAY (W/ SHLDS) WIDTH: 27.9 FT (33) BRIDGE MEDIAN: NO MEDIAN (34) BRIDGE SKEW: **45 DEGREES** (35) BRIDGE FLARE: NO FLARE (520) MIN VERTICAL CLEARANCE OVER RD: NO RESTRICTION (47) MIN HORIZONTAL CLEARANCE ON ROADWAY: 24.0 FT (54a) VERT UNDERCLR: NOT A HIGHWAY OR RAILROAD (54b) MIN VERTICAL UNDERCLEARANCE: NOT APPLICABLE (55a) HORZ UNDERCLR: NOT A HIGHWAY OR RAILROAD (55b) MIN HORZ UNDERCLR ON RIGHT: NOT APPLICABLE (56) MIN HORZ UNDERCLR ON LEFT: NOT APPLICABLE NAVIGATION DATA (38) NAV CONTROL: NO NAVIGATION CONTROL (39) NAVIGATION VERTICAL CLEARANCE: N/A (116) LIFT BRIDGE VERT CLEARANCE: N/A (40) NAVIGATION HORZ CLEARANCE: N/A



COUNTY: LAUDERDALE

- ROUTE: 0A316
- SPECIAL CASE: 0 COUNTY SEQUENCE: 1
 - LOG MILE: 1.21
- SUFFICIENCY RATING: 80.4

CLASSIFICATION

(26)FUNCTIONAL CLASS:LOCAL RU(101)PARALLEL BRIDGE:NO PARALLI(102)TRAFFIC DIR:2-WA(103)TEMPORARY BRIDGE:NOT AF(110)NATIONAL TRUCK ROUTE:NOT ON TRUCK(37)HISTORICAL CLASS:BRIDGE IS NOT ELIGIBLE F NATIONAL REGISTER	Y TRAFFIC PPLICABLE NETWORK
CONDITION RATINGS	
(58) DECK:	7
(59) SUPERSTRUCTURE:	7
(60) SUBSTRUCTURE:	7
(61) STREAM CHANNEL AND CHANNEL PROTECTION:	6
(62) CULVERT CONDITION (IF APPLICABLE):	N
DESIGN LOAD AND WEIGHT POSTING	;
(31) DESIGN LOADING:	HS-20-44
WEIGHT POSTING (2 AXLE VEHICLES): ALL LEG	AL LOADS
	AL LOADS
(70) BRIDGE POSTING CODE:	5
(41) WT POSTING STATUS: OPEN	
APPRAISAL	
(67) STRUCTURAL EVALUATION:	6
(68) DECK GEOMETRY:	6
(69) UNDERCLEARANCE RATING:	Ν
(71) WATERWAY ADEQUACY:	7
(72) APPROACH ROADWAY ALIGNMENT:	6
(36) TRAFFIC SAFETY FEATURES:	0000
(113) SCOUR CONDITION RATING:	5
RECOMMENDED IMPROVEMENTS	
(75) TYPE OF WORK: NOT APPLICABLE	
(76) LENGTH OF BRIDGE IMPROVEMENT:	N/A
(94) BRIDGE IMPROVEMENT COST:	
(95) ROADWAY IMPROVEMENT COST:	
(96) TOTAL PROJECT COST:	
(97) YEAR OF IMPROVEMENT COST ESTIMATE:	
INSPECTION DATES	
(90) DATE OF LAST REGULAR INSPECTION:	1/21/2020
(91) REGULAR INSPECTION FREQUENCY (MONTHS):	24
(93b) DATE OF LAST UNDERWATER INSP (MO/YR):	N/A
(92b) UNDERWATER INSP FREQUENCY (MONTHS):	Ν
(93c) DATE OF SPECIAL INSPECTION (MO/YR):	N/A
(92c) SPECIAL INSP FREQUENCY (MONTHS):	Ν

PRODUCED PURSUANT TO PUBLIC RECORDS REQUEST This document is covered by 23 USC §409 and its production pursuant to a public document records request does not waive the provisions of §409

BRIDGE ID NUMBER: 490A3160003	
BRIDGE OWNER: LAUDERDALE CO	UNTY
FIPS CODE: 00000	
ROAD NAME: BERRY MORROW	RD.
CROSSING: BRANCH OF HATC	HIE RIVER
LOCATION: 5 MI. W. OF HAYW	OOD CO.
IDENTIFICATIO	N
(16a,b) LATITUDE:	N 35.62167 DEGREES (1
(17a,b) LONGITUDE:	N 89.53231 DEGREES (1
(98a) BORDER BRIDGE STATE CODE:	N/A (2
(98b) PERCENT SHARE:	N/A (1
(99) BORDER BRIDGE NUMBER:	NOT APPLICABLE (1
BRIDGE TYPE AND MA	
(43a) MAIN SPAN MATERIAL: STEEL	(1
(44a) APPR SPAN MATERIAL: NOT APPLI	CABLE
(45) NUMBER OF MAIN SPANS:	1
(46) NUMBER OF APPROACH SPANS:	o (5
(107) TYPE OF DECK:	WOOD OR TIMBER
(108) TYPE OF WEARING SURFACE AND E	
A) TYPE OF SURFACE:	GRAVEL (6
B) TYPE MEMBRANE:	NONE
C) TYPE PROTECTION:	NONE
AGE AND SERVI	
(27) YEAR THE BRIDGE WAS BUILT:	1970 ^W
(106) YEAR THE BRIDGE WAS REHABILITA	ATED: N/A (7
(42a) SERVICE ON BRIDGE:	HIGHWAY
(42b) UNDER BRIDGE:	WATERWAY
(28a) NUMBER OF LANES CARRIED BY BR	10
(28b) NUMBER OF LANES UNDER THE BR	16
GEOMETRIC DA	
(48) MAXIMUM SPAN LENGTH:	29.9 FI
(49) TOTAL BRIDGE LENGTH:	30.8 FT 0.0 FT
(50a) LEFT SIDEWALK WIDTH: (50b) RIGHT SIDEWALK WIDTH:	0.0 FT (3
(51) BRIDGE CURB TO CURB WIDTH:	24.3 FT ⁽¹
(52) BRIDGE OUT TO OUT WIDTH:	25.9 FT
(32) APPROACH ROADWAY (W/ SHLDS) W	
(33) BRIDGE MEDIAN:	NO MEDIAN (7
(34) BRIDGE SKEW:	0 DEGREES (S
(35) BRIDGE FLARE:	NO FLARE
(520) MIN VERTICAL CLEARANCE OVER R	
(47) MIN HORIZONTAL CLEARANCE ON RC	DADWAY: 24.3 FT ^{(S}
(54a) VERT UNDERCLR: NOT A H	HIGHWAY OR RAILROAD
(54b) MIN VERTICAL UNDERCLEARANCE:	
	HIGHWAY OR RAILROAD (S
(55b) MIN HORZ UNDERCLR ON RIGHT:	NOT APPLICABLE (S
(56) MIN HORZ UNDERCLR ON LEFT:	NOT APPLICABLE (9
(38) NAV CONTROL: NO	
(38) NAV CONTROL: NO (39) NAVIGATION VERTICAL CLEARANCE	(
(116) LIFT BRIDGE VERT CLEARANCE:	:: N/A N/A
(40) NAVIGATION HORZ CLEARANCE:	N/A N/A
	11/2
PUBLICATION DATE	



COUNTY: LAUDERDALE

- ROUTE: 0A316
- SPECIAL CASE: 0
- COUNTY SEQUENCE: 1
- LOG MILE: 1.41 SUFFICIENCY RATING: 52.3

- CLASSIFICATION -

(112) MEETS NBIS BRIDGE LENGTH:YES(104) NATIONAL HIGHWAY SYSTEM:NOT A NHS ROUTE(26) FUNCTIONAL CLASS:LOCAL RURAL ROAD(101) PARALLEL BRIDGE:NO PARALLEL BRIDGE(102) TRAFFIC DIR:2-WAY TRAFFIC(103) TEMPORARY BRIDGE:NOT A PPLICABLE(110) NATIONAL TRUCK ROUTE:NOT ON TRUCK NETWORK(37) HISTORICAL CLASS:HISTORICAL SIGNIFICANCE HAS	
(58) DECK: (59) SUPERSTRUCTURE:	5 5
(60) SUBSTRUCTURE:	5
(61) STREAM CHANNEL AND CHANNEL PROTECTION:	6
(62) CULVERT CONDITION (IF APPLICABLE):	N
DESIGN LOAD AND WEIGHT POSTIN	G ———
(31) DESIGN LOADING: OTHER OF	RUNKNOWN
WEIGHT POSTING (2 AXLE VEHICLES):	8 TONS
WEIGHT POSTING (3 OR MORE AXLES):	15 TONS
(70) BRIDGE POSTING CODE:	3
(41) WT POSTING STATUS: WEIGHT POSTED	
APPRAISAL	
(67) STRUCTURAL EVALUATION:	4
	6
	N
	6
(72) APPROACH ROADWAY ALIGNMENT:	6
(36) TRAFFIC SAFETY FEATURES:	0000
	5
TYPE OF WORK: BRIDGE REHABILITATION	
(76) LENGTH OF BRIDGE IMPROVEMENT:	30.8 FT
(94) BRIDGE IMPROVEMENT COST:	\$140,000.00
(95) ROADWAY IMPROVEMENT COST:	\$15,000.00
(96) TOTAL PROJECT COST:	\$211,000.00
(97) YEAR OF IMPROVEMENT COST ESTIMATE:	2020
INSPECTION DATES	
(90) DATE OF LAST REGULAR INSPECTION:	1/21/2020
(91) REGULAR INSPECTION FREQUENCY (MONTHS):	24
(93b) DATE OF LAST UNDERWATER INSP (MO/YR):	N/A
(92b) UNDERWATER INSP FREQUENCY (MONTHS):	Ν
(93c) DATE OF SPECIAL INSPECTION (MO/YR):	N/A
(92c) SPECIAL INSP FREQUENCY (MONTHS):	Ν

PRODUCED PURSUANT TO PUBLIC RECORDS REQUEST This document is covered by 23 USC §409 and its production pursuant to a public document records request does not waive the provisions of §409

BRIDGE ID NUMBER: 490A3160005 BRIDGE OWNER: LAUDERDALE COUNTY FIPS CODE: 00000 ROAD NAME: JOHN MOORER RD. CROSSING: BRANCH LOCATION: 5 MI. W. OF HAYWOOD CO. IDENTIFICATION (16a,b) LATITUDE: Ν 35.63486 DEGREES (17a,b) LONGITUDE: w 89.51511 DEGREES (98a) BORDER BRIDGE STATE CODE: N/A (98b) PERCENT SHARE: N/A (99) BORDER BRIDGE NUMBER: NOT APPLICABLE BRIDGE TYPE AND MATERIAL (43a) MAIN SPAN MATERIAL: CONCRETE (44a) APPR SPAN MATERIAL: NOT APPLICABLE (45) NUMBER OF MAIN SPANS: 1 (46) NUMBER OF APPROACH SPANS: 0 (107) TYPE OF DECK: CONCRETE PRECAST PANELS (108) TYPE OF WEARING SURFACE AND DECK PROTECTION: ASPHALT A) TYPE OF SURFACE: **B) TYPE MEMBRANE:** NONE NONE C) TYPE PROTECTION: — AGE AND SERVICE (27) YEAR THE BRIDGE WAS BUILT: 1960 (106) YEAR THE BRIDGE WAS REHABILITATED: N/A (42a) SERVICE ON BRIDGE: HIGHWAY WATERWAY (42b) UNDER BRIDGE: (28a) NUMBER OF LANES CARRIED BY BRIDGE: 2 (28b) NUMBER OF LANES UNDER THE BRIDGE: 0 GEOMETRIC DATA (48) MAXIMUM SPAN LENGTH: 28.9 FT (49) TOTAL BRIDGE LENGTH: 28.9 FT (50a) LEFT SIDEWALK WIDTH: 0.0 FT (50b) RIGHT SIDEWALK WIDTH: 0.0 FT (51) BRIDGE CURB TO CURB WIDTH: 24 FT (52) BRIDGE OUT TO OUT WIDTH: 25.6 FT (32) APPROACH ROADWAY (W/ SHLDS) WIDTH: 27.9 FT **NO MEDIAN** (33) BRIDGE MEDIAN: (34) BRIDGE SKEW: 0 DEGREES (95)(35) BRIDGE FLARE: **NO FLARE** (520) MIN VERTICAL CLEARANCE OVER RD: NO RESTRICTION (47) MIN HORIZONTAL CLEARANCE ON ROADWAY: 24.0 FT (54a) VERT UNDERCLR: NOT A HIGHWAY OR RAILROAD (54b) MIN VERTICAL UNDERCLEARANCE: NOT APPLICABLE (55a) HORZ UNDERCLR: NOT A HIGHWAY OR RAILROAD (55b) MIN HORZ UNDERCLR ON RIGHT: NOT APPLICABLE (56) MIN HORZ UNDERCLR ON LEFT: NOT APPLICABLE NAVIGATION DATA (38) NAV CONTROL: NO NAVIGATION CONTROL (39) NAVIGATION VERTICAL CLEARANCE: N/A (116) LIFT BRIDGE VERT CLEARANCE: N/A (40) NAVIGATION HORZ CLEARANCE: N/A **PUBLICATION DATE**



SUFFICIENCY RATING: 84.5 - CLASSIFICATION -(112) MEETS NBIS BRIDGE LENGTH: YES (104) NATIONAL HIGHWAY SYSTEM: NOT A NHS ROUTE (26) FUNCTIONAL CLASS: LOCAL RURAL ROAD (101) PARALLEL BRIDGE: **NO PARALLEL BRIDGE** (102) TRAFFIC DIR: 2-WAY TRAFFIC (103) TEMPORARY BRIDGE: NOT APPLICABLE (110) NATIONAL TRUCK ROUTE: NOT ON TRUCK NETWORK HISTORICAL SIGNIFICANCE HAS (37) HISTORICAL CLASS: NOT BEEN DETERMINED CONDITION RATINGS • (58) DECK: 6 (59) SUPERSTRUCTURE: 6 (60) SUBSTRUCTURE: 6 (61) STREAM CHANNEL AND CHANNEL PROTECTION: 6 (62) CULVERT CONDITION (IF APPLICABLE): Ν DESIGN LOAD AND WEIGHT POSTING (31) DESIGN LOADING: OTHER OR UNKNOWN WEIGHT POSTING (2 AXLE VEHICLES): ALL LEGAL LOADS WEIGHT POSTING (3 OR MORE AXLES): ALL LEGAL LOADS (70) BRIDGE POSTING CODE: 5 (41) WT POSTING STATUS: OPEN APPRAISAL (67) STRUCTURAL EVALUATION: 6 (68) DECK GEOMETRY: 6 (69) UNDERCLEARANCE RATING: Ν (71) WATERWAY ADEQUACY: 6 (72) APPROACH ROADWAY ALIGNMENT: 8 (36) TRAFFIC SAFETY FEATURES: 0000 (113) SCOUR CONDITION RATING: 5 RECOMMENDED IMPROVEMENTS (75) TYPE OF WORK: NOT APPLICABLE (76) LENGTH OF BRIDGE IMPROVEMENT: N/A (94) BRIDGE IMPROVEMENT COST: ROADWAY IMPROVEMENT COST: (96) TOTAL PROJECT COST: (97) YEAR OF IMPROVEMENT COST ESTIMATE:

INSPECTION DATES

 (90) DATE OF LAST REGULAR INSPECTION:
 1/16/2020

 (91) REGULAR INSPECTION FREQUENCY (MONTHS):
 24

 (93b) DATE OF LAST UNDERWATER INSP (MO/YR):
 N/A

 (92b) UNDERWATER INSP FREQUENCY (MONTHS):
 N

 (93c) DATE OF SPECIAL INSPECTION (MO/YR):
 N/A

 (92c) SPECIAL INSP FREQUENCY (MONTHS):
 N

PRODUCED PURSUANT TO PUBLIC RECORDS REQUEST This document is covered by 23 USC §409 and its production pursuant to a public document records request does not waive the provisions of §409

19-Mar-20

BRIDGE ID NUMBER: 490A3160007 BRIDGE OWNER: LAUDERDALE COUNTY FIPS CODE: 00000 ROAD NAME: JOHN MOORER RD. CROSSING: OVERFLOW LOCATION: 5 MI. W. OF HAYWOOD CO. IDENTIFICATION (16a,b) LATITUDE: 35.63464 DEGREES Ν (17a,b) LONGITUDE: w 89.51358 DEGREES (98a) BORDER BRIDGE STATE CODE: N/A (98b) PERCENT SHARE: N/A (99) BORDER BRIDGE NUMBER: NOT APPLICABLE BRIDGE TYPE AND MATERIAL (43a) MAIN SPAN MATERIAL: WOOD OR TIMBER (44a) APPR SPAN MATERIAL: NOT APPLICABLE (45) NUMBER OF MAIN SPANS: 2 (46) NUMBER OF APPROACH SPANS: 0 (107) TYPE OF DECK: WOOD OR TIMBER (108) TYPE OF WEARING SURFACE AND DECK PROTECTION: ASPHALT A) TYPE OF SURFACE: **B) TYPE MEMBRANE:** NONE NONE C) TYPE PROTECTION: — AGE AND SERVICE 1973 (27) YEAR THE BRIDGE WAS BUILT: (106) YEAR THE BRIDGE WAS REHABILITATED: N/A (42a) SERVICE ON BRIDGE: HIGHWAY WATERWAY (42b) UNDER BRIDGE: (28a) NUMBER OF LANES CARRIED BY BRIDGE: 2 (28b) NUMBER OF LANES UNDER THE BRIDGE: 0 GEOMETRIC DATA (48) MAXIMUM SPAN LENGTH: 18.0 FT (49) TOTAL BRIDGE LENGTH: 29.9 FT 0.0 FT (50a) LEFT SIDEWALK WIDTH: (50b) RIGHT SIDEWALK WIDTH: 0.0 FT (51) BRIDGE CURB TO CURB WIDTH: 25.3 FT (52) BRIDGE OUT TO OUT WIDTH: 26.2 FT (32) APPROACH ROADWAY (W/ SHLDS) WIDTH: 27.9 FT **NO MEDIAN** (33) BRIDGE MEDIAN: (34) BRIDGE SKEW: 0 DEGREES (35) BRIDGE FLARE: **NO FLARE** (520) MIN VERTICAL CLEARANCE OVER RD: NO RESTRICTION (47) MIN HORIZONTAL CLEARANCE ON ROADWAY: 24.9 FT (54a) VERT UNDERCLR: NOT A HIGHWAY OR RAILROAD (54b) MIN VERTICAL UNDERCLEARANCE: NOT APPLICABLE (55a) HORZ UNDERCLR: NOT A HIGHWAY OR RAILROAD (55b) MIN HORZ UNDERCLR ON RIGHT: NOT APPLICABLE (56) MIN HORZ UNDERCLR ON LEFT: NOT APPLICABLE NAVIGATION DATA (38) NAV CONTROL: NO NAVIGATION CONTROL (39) NAVIGATION VERTICAL CLEARANCE: N/A (116) LIFT BRIDGE VERT CLEARANCE: N/A (40) NAVIGATION HORZ CLEARANCE: N/A

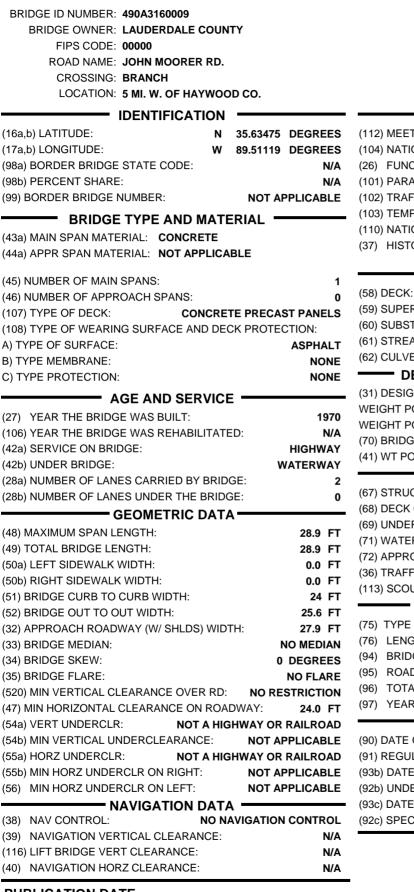



SPECIAL CASE: 0

COUNTY SEQUENCE: 1

LOG MILE: 4.41 SUFFICIENCY RATING: 32.9 - CLASSIFICATION -(112) MEETS NBIS BRIDGE LENGTH: YES (104) NATIONAL HIGHWAY SYSTEM: NOT A NHS ROUTE (26) FUNCTIONAL CLASS: LOCAL RURAL ROAD (101) PARALLEL BRIDGE: **NO PARALLEL BRIDGE** (102) TRAFFIC DIR: 2-WAY TRAFFIC (103) TEMPORARY BRIDGE: **TEMPORARY BRIDGE IN-PLACE** (110) NATIONAL TRUCK ROUTE: NOT ON TRUCK NETWORK HISTORICAL SIGNIFICANCE HAS (37) HISTORICAL CLASS: NOT BEEN DETERMINED CONDITION RATINGS • (58) DECK: 4 (59) SUPERSTRUCTURE: 6 (60) SUBSTRUCTURE: 4 (61) STREAM CHANNEL AND CHANNEL PROTECTION: 6 (62) CULVERT CONDITION (IF APPLICABLE): Ν DESIGN LOAD AND WEIGHT POSTING (31) DESIGN LOADING: OTHER OR UNKNOWN WEIGHT POSTING (2 AXLE VEHICLES): ALL LEGAL LOADS WEIGHT POSTING (3 OR MORE AXLES): ALL LEGAL LOADS (70) BRIDGE POSTING CODE: 5 (41) WT POSTING STATUS: **OPEN. TEMP STRUCTURE** APPRAISAL (67) STRUCTURAL EVALUATION: 3 (68) DECK GEOMETRY: 6 (69) UNDERCLEARANCE RATING: Ν (71) WATERWAY ADEQUACY: 6 (72) APPROACH ROADWAY ALIGNMENT: 8 (36) TRAFFIC SAFETY FEATURES: 0000 (113) SCOUR CONDITION RATING: 3 RECOMMENDED IMPROVEMENTS (75) TYPE OF WORK: BRIDGE REPLACEMENT (76) LENGTH OF BRIDGE IMPROVEMENT: 51.8 FT (94) BRIDGE IMPROVEMENT COST: \$282,000.00 ROADWAY IMPROVEMENT COST: (95)\$29,000.00 (96) TOTAL PROJECT COST: \$424,000.00 (97) YEAR OF IMPROVEMENT COST ESTIMATE: 2020 INSPECTION DATES (90) DATE OF LAST REGULAR INSPECTION: 1/16/2020 (91) REGULAR INSPECTION FREQUENCY (MONTHS): 24 (93b) DATE OF LAST UNDERWATER INSP (MO/YR): N/A (92b) UNDERWATER INSP FREQUENCY (MONTHS): Ν (93c) DATE OF SPECIAL INSPECTION (MO/YR): N/A (92c) SPECIAL INSP FREQUENCY (MONTHS): Ν

> PRODUCED PURSUANT TO PUBLIC RECORDS REQUEST This document is covered by 23 USC §409 and its production pursuant to a public document records request does not waive the provisions of §409





TDOT DEPARTMENT OF TRANSPORTATION

COUNTY: LAUDERDALE

YES

5

5

4

6

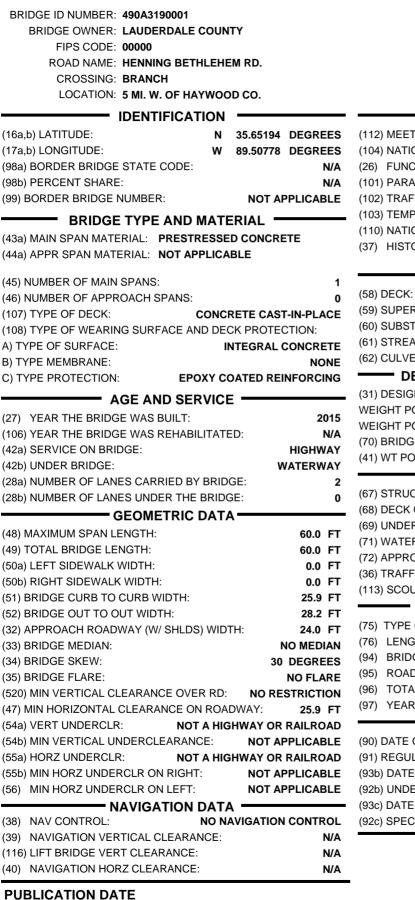
Ν

ROUTE: 0A316

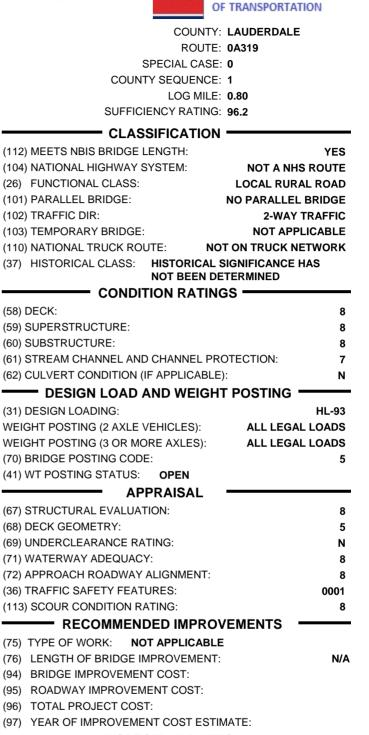
SPECIAL CASE: 0

COUNTY SEQUENCE: 1 LOG MILE: 4.54 SUFFICIENCY RATING: 30.9 - CLASSIFICATION -(112) MEETS NBIS BRIDGE LENGTH: (104) NATIONAL HIGHWAY SYSTEM: NOT A NHS ROUTE (26) FUNCTIONAL CLASS: LOCAL RURAL ROAD (101) PARALLEL BRIDGE: **NO PARALLEL BRIDGE** (102) TRAFFIC DIR: 2-WAY TRAFFIC (103) TEMPORARY BRIDGE: NOT APPLICABLE (110) NATIONAL TRUCK ROUTE: NOT ON TRUCK NETWORK HISTORICAL SIGNIFICANCE HAS (37) HISTORICAL CLASS: NOT BEEN DETERMINED CONDITION RATINGS (59) SUPERSTRUCTURE: (60) SUBSTRUCTURE: (61) STREAM CHANNEL AND CHANNEL PROTECTION: (62) CULVERT CONDITION (IF APPLICABLE): DESIGN LOAD AND WEIGHT POSTING

(31) DESIGN LOADING: WEIGHT POSTING (2 AXLE VEHICLES): WEIGHT POSTING (3 OR MORE AXLES): (70) BRIDGE POSTING CODE:	OTHER OR UNKNOWN 0 TONS 0 TONS 0
(41) WT POSTING STATUS: CLOSED	
	0
(68) DECK GEOMETRY:	0
(69) UNDERCLEARANCE RATING: (71) WATERWAY ADEQUACY:	N 6
(71) WATERWAT ADEQUACT. (72) APPROACH ROADWAY ALIGNMENT:	6
(36) TRAFFIC SAFETY FEATURES:	0000
(113) SCOUR CONDITION RATING:	5
	-
(75) TYPE OF WORK: BRIDGE REHABILI	
(76) LENGTH OF BRIDGE IMPROVEMENT:	28.9 FT
(94) BRIDGE IMPROVEMENT COST:	\$133,000.00
(95) ROADWAY IMPROVEMENT COST:	\$14,000.00
(96) TOTAL PROJECT COST:	\$200,000.00
(97) YEAR OF IMPROVEMENT COST ESTIM	
(90) DATE OF LAST REGULAR INSPECTION:	1/16/2020
(91) REGULAR INSPECTION FREQUENCY (M	
(93b) DATE OF LAST UNDERWATER INSP (M	
(92b) UNDERWATER INSP FREQUENCY (MC	,
(93c) DATE OF SPECIAL INSPECTION (MO/Y	,
(92c) SPECIAL INSP FREQUENCY (MONTHS	,



19-Mar-20



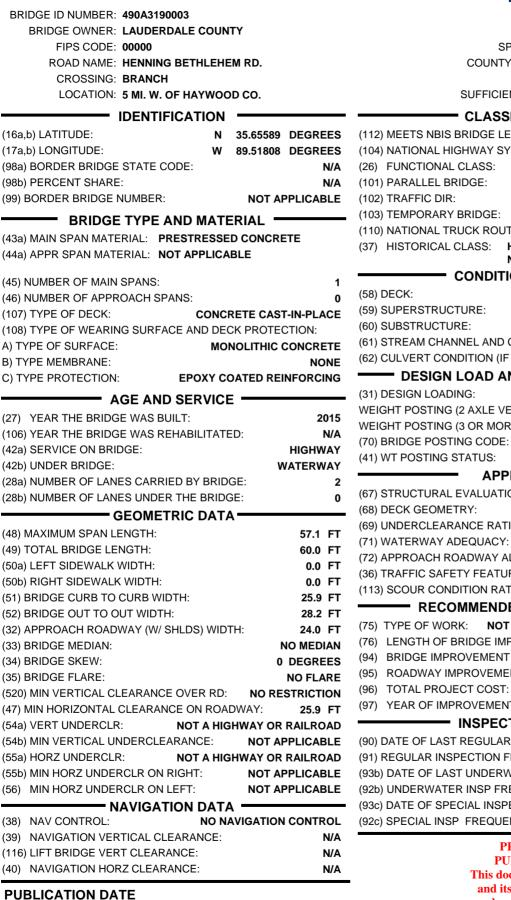
TDOT

DEPARTMENT

INSPECTION DATES -

(90) DATE OF LAST REGULAR INSPECTION:	1/16/2020
(91) REGULAR INSPECTION FREQUENCY (MONTHS):	24
(93b) DATE OF LAST UNDERWATER INSP (MO/YR):	N/A
(92b) UNDERWATER INSP FREQUENCY (MONTHS):	N
(93c) DATE OF SPECIAL INSPECTION (MO/YR):	N/A
(92c) SPECIAL INSP FREQUENCY (MONTHS):	N

PRODUCED PURSUANT TO PUBLIC RECORDS REQUEST This document is covered by 23 USC §409 and its production pursuant to a public document records request does not waive the provisions of §409



TDOT DEPARTMENT OF TRANSPORTATION COUNTY: LAUDERDALE ROUTE: 0A319 SPECIAL CASE: 0 COUNTY SEQUENCE: 1 LOG MILE: 1.45 SUFFICIENCY RATING: 97.2 - CLASSIFICATION -(112) MEETS NBIS BRIDGE LENGTH: YES (104) NATIONAL HIGHWAY SYSTEM: NOT A NHS ROUTE (26) FUNCTIONAL CLASS: LOCAL RURAL ROAD **NO PARALLEL BRIDGE** 2-WAY TRAFFIC (103) TEMPORARY BRIDGE: NOT APPLICABLE (110) NATIONAL TRUCK ROUTE: NOT ON TRUCK NETWORK HISTORICAL SIGNIFICANCE HAS (37) HISTORICAL CLASS: NOT BEEN DETERMINED CONDITION RATINGS 8 8 8 (61) STREAM CHANNEL AND CHANNEL PROTECTION: 6 (62) CULVERT CONDITION (IF APPLICABLE): Ν DESIGN LOAD AND WEIGHT POSTING HL-93 ALL LEGAL LOADS WEIGHT POSTING (2 AXLE VEHICLES): WEIGHT POSTING (3 OR MORE AXLES): ALL LEGAL LOADS 5

APPRAISAL	
(67) STRUCTURAL EVALUATION:	8
(68) DECK GEOMETRY:	5
(69) UNDERCLEARANCE RATING:	Ν
(71) WATERWAY ADEQUACY:	6
(72) APPROACH ROADWAY ALIGNMENT:	8
(36) TRAFFIC SAFETY FEATURES:	0011
(113) SCOUR CONDITION RATING:	8
RECOMMENDED IMPROVEMENTS	
(75) TYPE OF WORK: NOT APPLICABLE	
(76) LENGTH OF BRIDGE IMPROVEMENT:	N/A
(94) BRIDGE IMPROVEMENT COST:	
(95) ROADWAY IMPROVEMENT COST:	
(96) TOTAL PROJECT COST:	
(97) YEAR OF IMPROVEMENT COST ESTIMATE:	
INSPECTION DATES	
(90) DATE OF LAST REGULAR INSPECTION:	1/21/2020
(91) REGULAR INSPECTION FREQUENCY (MONTHS):	24

OPEN

1/21/2020	(90) DATE OF LAST REGULAR INSPECTION:
24	(91) REGULAR INSPECTION FREQUENCY (MONTHS):
N/A	(93b) DATE OF LAST UNDERWATER INSP (MO/YR):
N	(92b) UNDERWATER INSP FREQUENCY (MONTHS):
N/A	(93c) DATE OF SPECIAL INSPECTION (MO/YR):
N	(92c) SPECIAL INSP FREQUENCY (MONTHS):

PRODUCED PURSUANT TO PUBLIC RECORDS REQUEST This document is covered by 23 USC §409 and its production pursuant to a public document records request does not waive the provisions of §409

19-Mar-20

BRIDGE ID NUMBER: 490A3190005	
BRIDGE OWNER: LAUDERDALE COUNTY	
FIPS CODE: 00000	
ROAD NAME: HENNING BETHLEHEM I	RD.
CROSSING: BRANCH	
LOCATION: 5 MI. W. OF HAYWOOD (CO .
IDENTIFICATION -	
(16a,b) LATITUDE: N 35	5.65687 DEGREES
(17a,b) LONGITUDE: W 89	0.52008 DEGREES
(98a) BORDER BRIDGE STATE CODE:	N/A
(98b) PERCENT SHARE:	N/A
(99) BORDER BRIDGE NUMBER:	NOT APPLICABLE
BRIDGE TYPE AND MATER	
(43a) MAIN SPAN MATERIAL: STEEL	_
(44a) APPR SPAN MATERIAL: NOT APPLICABL	E
(45) NUMBER OF MAIN SPANS:	2
(45) NUMBER OF MAIN SPANS. (46) NUMBER OF APPROACH SPANS:	2
(107) TYPE OF DECK. (108) TYPE OF WEARING SURFACE AND DECK	
A) TYPE OF SURFACE:	ASPHALT
B) TYPE MEMBRANE:	NONE
C) TYPE PROTECTION:	NONE
,	NONE
AGE AND SERVICE	
(27) YEAR THE BRIDGE WAS BUILT:	2012
(106) YEAR THE BRIDGE WAS REHABILITATED:	N/A
(42a) SERVICE ON BRIDGE:	HIGHWAY
(42b) UNDER BRIDGE:	WATERWAY
(28a) NUMBER OF LANES CARRIED BY BRIDGE:	2
(28b) NUMBER OF LANES UNDER THE BRIDGE:	0
GEOMETRIC DATA	
(48) MAXIMUM SPAN LENGTH:	17.1 FT
(49) TOTAL BRIDGE LENGTH:	36.1 FT
(50a) LEFT SIDEWALK WIDTH:	0.0 FT
(50b) RIGHT SIDEWALK WIDTH:	0.0 FT
(51) BRIDGE CURB TO CURB WIDTH:	25.3 FT
(52) BRIDGE OUT TO OUT WIDTH:	26.2 FT
(32) APPROACH ROADWAY (W/ SHLDS) WIDTH:	25.9 FT
(33) BRIDGE MEDIAN:	NO MEDIAN
(34) BRIDGE SKEW:	0 DEGREES
(35) BRIDGE FLARE:	NO FLARE
(520) MIN VERTICAL CLEARANCE OVER RD:	NO RESTRICTION
(47) MIN HORIZONTAL CLEARANCE ON ROADW	AY: 25.3 FT
	AY OR RAILROAD
(54b) MIN VERTICAL UNDERCLEARANCE:	NOT APPLICABLE
(55a) HORZ UNDERCLR: NOT A HIGHW	
	NOT APPLICABLE
(56) MIN HORZ UNDERCLR ON LEFT:	
NAVIGATION DATA	
	GATION CONTROL
(39) NAVIGATION VERTICAL CLEARANCE:	N/A
(116) LIFT BRIDGE VERT CLEARANCE:	N/A
(40) NAVIGATION HORZ CLEARANCE:	N/A



SPECIAL CASE: 0 COUNTY SEQUENCE: 1

LOG MILE: 1.58

SUFFICIENCY RATING: 74.9 - CLASSIFICATION -(112) MEETS NBIS BRIDGE LENGTH: YES (104) NATIONAL HIGHWAY SYSTEM: NOT A NHS ROUTE (26) FUNCTIONAL CLASS: LOCAL RURAL ROAD (101) PARALLEL BRIDGE: **NO PARALLEL BRIDGE** (102) TRAFFIC DIR: 2-WAY TRAFFIC (103) TEMPORARY BRIDGE: NOT APPLICABLE (110) NATIONAL TRUCK ROUTE: NOT ON TRUCK NETWORK HISTORICAL SIGNIFICANCE HAS (37) HISTORICAL CLASS: NOT BEEN DETERMINED CONDITION RATINGS -(58) DECK: 7 (59) SUPERSTRUCTURE: 7 (60) SUBSTRUCTURE: 6 (61) STREAM CHANNEL AND CHANNEL PROTECTION: 6 (62) CULVERT CONDITION (IF APPLICABLE): Ν DESIGN LOAD AND WEIGHT POSTING (31) DESIGN LOADING: OTHER OR UNKNOWN 12 TONS WEIGHT POSTING (2 AXLE VEHICLES): WEIGHT POSTING (3 OR MORE AXLES): 20 TONS (70) BRIDGE POSTING CODE: 4 (41) WT POSTING STATUS: WEIGHT POSTED APPRAISAL (67) STRUCTURAL EVALUATION: 5 (68) DECK GEOMETRY: 5 (69) UNDERCLEARANCE RATING: Ν (71) WATERWAY ADEQUACY: 6 (72) APPROACH ROADWAY ALIGNMENT: 8 (36) TRAFFIC SAFETY FEATURES: 0000 (113) SCOUR CONDITION RATING: 8 RECOMMENDED IMPROVEMENTS (75) TYPE OF WORK: **BRIDGE REHABILITATION** (76) LENGTH OF BRIDGE IMPROVEMENT: 36.1 FT (94) BRIDGE IMPROVEMENT COST: \$174,000.00 (95) ROADWAY IMPROVEMENT COST: \$18,000.00 (96) TOTAL PROJECT COST: \$262,000.00 (97) YEAR OF IMPROVEMENT COST ESTIMATE: 2020 INSPECTION DATES (90) DATE OF LAST REGULAR INSPECTION: 1/21/2020 (91) REGULAR INSPECTION FREQUENCY (MONTHS): 24 (93b) DATE OF LAST UNDERWATER INSP (MO/YR): N/A (92b) UNDERWATER INSP FREQUENCY (MONTHS): Ν (93c) DATE OF SPECIAL INSPECTION (MO/YR): N/A (92c) SPECIAL INSP FREQUENCY (MONTHS): Ν

> PRODUCED PURSUANT TO PUBLIC RECORDS REQUEST This document is covered by 23 USC §409 and its production pursuant to a public document records request does not waive the provisions of §409

NATIONAL BRIDGE INVENTOR TENNESSEE INVENTORY AND APPRAIS	TNI
BRIDGE ID NUMBER: 490A3210001 BRIDGE OWNER: LAUDERDALE COUNTY FIPS CODE: 00000 ROAD NAME: QUEEN SPUR RD. CROSSING: BRANCH LOCATION: 5 MI. W. OF HAYWOOD CO.	COUNTY: LAUDERDALE ROUTE: 0A321 SPECIAL CASE: 0 COUNTY SEQUENCE: 1 LOG MILE: 0.56 SUFFICIENCY RATING: 86.0
	CLASSIFICATION
(16a,b) LATITUDE: N 35.64922 DEGREES (17a,b) LONGITUDE: W 89.51869 DEGREES (98a) BORDER BRIDGE STATE CODE: N/A (98b) PERCENT SHARE: N/A (99) BORDER BRIDGE NUMBER: NOT APPLICABLE BRIDGE TYPE AND MATERIAL (43a) MAIN SPAN MATERIAL: CONCRETE CONTINUOUS (44a) APPR SPAN MATERIAL: NOT APPLICABLE	(112) MEETS NBIS BRIDGE LENGTH:YES(104) NATIONAL HIGHWAY SYSTEM:NOT A NHS ROUTE(26) FUNCTIONAL CLASS:LOCAL RURAL ROAD(101) PARALLEL BRIDGE:NO PARALLEL BRIDGE(102) TRAFFIC DIR:2-WAY TRAFFIC(103) TEMPORARY BRIDGE:NOT A PPLICABLE(110) NATIONAL TRUCK ROUTE:NOT ON TRUCK NETWORK(37) HISTORICAL CLASS:HISTORICAL SIGNIFICANCE HAS
	NOT BEEN DETERMINED
(45) NUMBER OF MAIN SPANS:2(46) NUMBER OF APPROACH SPANS:0(107) TYPE OF DECK:CONCRETE CAST-IN-PLACE(108) TYPE OF WEARING SURFACE AND DECK PROTECTION:A) TYPE OF SURFACE:A) TYPE OF SURFACE:ASPHALTB) TYPE MEMBRANE:NONEC) TYPE PROTECTION:NONE	(58) DECK:N(59) SUPERSTRUCTURE:N(60) SUBSTRUCTURE:N(61) STREAM CHANNEL AND CHANNEL PROTECTION:6(62) CULVERT CONDITION (IF APPLICABLE):5DESIGN LOAD AND WEIGHT POSTING
AGE AND SERVICE	(31) DESIGN LOADING: HS-20-44
(27) YEAR THE BRIDGE WAS BUILT:1983(106) YEAR THE BRIDGE WAS REHABILITATED:N/A(42a) SERVICE ON BRIDGE:HIGHWAY(42b) UNDER BRIDGE:WATERWAY	WEIGHT POSTING (2 AXLE VEHICLES): WEIGHT POSTING (3 OR MORE AXLES): (70) BRIDGE POSTING CODE: (41) WT POSTING STATUS: OPEN APPRAISAL
(28a) NUMBER OF LANES CARRIED BY BRIDGE: 2	(67) STRUCTURAL EVALUATION: 5
(28b) NUMBER OF LANES UNDER THE BRIDGE: 0 GEOMETRIC DATA (48) MAXIMUM SPAN LENGTH: 15.1 FT	(68) DECK GEOMETRY:6(69) UNDERCLEARANCE RATING:N
(49) TOTAL BRIDGE LENGTH: 38.1 FT	(71) WATERWAY ADEQUACY:6(72) APPROACH ROADWAY ALIGNMENT:6
(50a) LEFT SIDEWALK WIDTH: 0.0 FT (50b) RIGHT SIDEWALK WIDTH: 0.0 FT (51) BRIDGE CURB TO CURB WIDTH: 24 FT	(36) TRAFFIC SAFETY FEATURES:0000(113) SCOUR CONDITION RATING:8
(52) BRIDGE OUT TO OUT WIDTH: 28.5 FT	(75) TYPE OF WORK: NOT APPLICABLE
(32) APPROACH ROADWAY (W/ SHLDS) WIDTH:24.0 FT(33) BRIDGE MEDIAN:NO MEDIAN(34) BRIDGE SKEW:30 DEGREES(35) BRIDGE FLARE:NO FLARE(520) MIN VERTICAL CLEARANCE OVER RD:NO RESTRICTION(47) MIN HORIZONTAL CLEARANCE ON ROADWAY:24.0 FT	 (75) TYPE OF WORK: NOT APPLICABLE (76) LENGTH OF BRIDGE IMPROVEMENT: N/A (94) BRIDGE IMPROVEMENT COST: (95) ROADWAY IMPROVEMENT COST: (96) TOTAL PROJECT COST: (97) YEAR OF IMPROVEMENT COST ESTIMATE:
(54a) VERT UNDERCLR: NOT A HIGHWAY OR RAILROAD	INSPECTION DATES
(54b) MIN VERTICAL UNDERCLEARANCE: NOT APPLICABLE	(90) DATE OF LAST REGULAR INSPECTION: 1/15/2020

NOT A HIGHWAY OR RAILROAD

NO NAVIGATION CONTROL

NOT APPLICABLE NOT APPLICABLE

N/A

N/A

N/A

(90) DATE OF LAST REGULAR INSPECTION:	1/15/2020
(91) REGULAR INSPECTION FREQUENCY (MONTHS):	24
(93b) DATE OF LAST UNDERWATER INSP (MO/YR):	N/A
(92b) UNDERWATER INSP FREQUENCY (MONTHS):	Ν
(93c) DATE OF SPECIAL INSPECTION (MO/YR):	N/A
(92c) SPECIAL INSP FREQUENCY (MONTHS):	Ν

PRODUCED PURSUANT TO PUBLIC RECORDS REQUEST This document is covered by 23 USC §409 and its production pursuant to a public document records request does not waive the provisions of §409

PUBLICATION DATE 19-Mar-20

(55a) HORZ UNDERCLR:

(38) NAV CONTROL:

(55b) MIN HORZ UNDERCLR ON RIGHT:

(56) MIN HORZ UNDERCLR ON LEFT:

(116) LIFT BRIDGE VERT CLEARANCE:

(40) NAVIGATION HORZ CLEARANCE:

(39) NAVIGATION VERTICAL CLEARANCE:

- NAVIGATION DATA

BRIDGE ID NUMBER: 490A3260001 BRIDGE OWNER: LAUDERDALE COUNTY FIPS CODE: 00000 ROAD NAME: LOVELACE CROSSING RD. CROSSING: BRANCH LOCATION: 2 MI. S.E. OF SR3 IDENTIFICATION (16a,b) LATITUDE: Ν 35.64794 DEGREES (17a,b) LONGITUDE: w 89.58903 DEGREES (98a) BORDER BRIDGE STATE CODE: N/A (98b) PERCENT SHARE: N/A (99) BORDER BRIDGE NUMBER: NOT APPLICABLE BRIDGE TYPE AND MATERIAL (43a) MAIN SPAN MATERIAL: PRESTRESSED CONCRETE (44a) APPR SPAN MATERIAL: NOT APPLICABLE (45) NUMBER OF MAIN SPANS: 1 (46) NUMBER OF APPROACH SPANS: 0 (107) TYPE OF DECK: CONCRETE PRECAST PANELS (108) TYPE OF WEARING SURFACE AND DECK PROTECTION: **MONOLITHIC CONCRETE** A) TYPE OF SURFACE: **B) TYPE MEMBRANE:** NONE **EPOXY COATED REINFORCING C) TYPE PROTECTION:** AGE AND SERVICE -(27) YEAR THE BRIDGE WAS BUILT: 2003 (106) YEAR THE BRIDGE WAS REHABILITATED: N/A (42a) SERVICE ON BRIDGE: HIGHWAY WATERWAY (42b) UNDER BRIDGE: (28a) NUMBER OF LANES CARRIED BY BRIDGE: 2 (28b) NUMBER OF LANES UNDER THE BRIDGE: 0 GEOMETRIC DATA -(48) MAXIMUM SPAN LENGTH: 72.2 FT (49) TOTAL BRIDGE LENGTH: 72.2 FT (50a) LEFT SIDEWALK WIDTH: 0.0 FT (50b) RIGHT SIDEWALK WIDTH: 00 FT (51) BRIDGE CURB TO CURB WIDTH: 25.9 FT 28.2 FT (52) BRIDGE OUT TO OUT WIDTH: (32) APPROACH ROADWAY (W/ SHLDS) WIDTH: 27.9 FT (33) BRIDGE MEDIAN: NO MEDIAN (34) BRIDGE SKEW: **10 DEGREES** (35) BRIDGE FLARE: **NO FLARE** (520) MIN VERTICAL CLEARANCE OVER RD: NO RESTRICTION (47) MIN HORIZONTAL CLEARANCE ON ROADWAY: 25.9 FT (54a) VERT UNDERCLR: NOT A HIGHWAY OR RAILROAD (54b) MIN VERTICAL UNDERCLEARANCE: NOT APPLICABLE (55a) HORZ UNDERCLR: NOT A HIGHWAY OR RAILROAD (55b) MIN HORZ UNDERCLR ON RIGHT: NOT APPLICABLE (56) MIN HORZ UNDERCLR ON LEFT: NOT APPLICABLE NAVIGATION DATA (38) NAV CONTROL: **NO NAVIGATION CONTROL** (39) NAVIGATION VERTICAL CLEARANCE: N/A (116) LIFT BRIDGE VERT CLEARANCE: N/A (40) NAVIGATION HORZ CLEARANCE: N/A **PUBLICATION DATE**

19-Mar-20



COUNTY: LAUDERDALE ROUTE: 0A326

SPECIAL CASE: 0

COUNTY SEQUENCE: 1

LOG MILE: 3.42

SUFFICIENCY RATING: 88.9

- CLASSIFICATION

(112) MEETS NBIS BRIDGE LENGTH:YES(104) NATIONAL HIGHWAY SYSTEM:NOT A NHS ROUTE(26) FUNCTIONAL CLASS:LOCAL RURAL ROAD(101) PARALLEL BRIDGE:NO PARALLEL BRIDGE(102) TRAFFIC DIR:2-WAY TRAFFIC(103) TEMPORARY BRIDGE:NOT AN TRUCK NETWORK(37) HISTORICAL CLASS:BRIDGE IS NOT ELIGIBLE FOR THE NATIONAL REGISTER	
CONDITION RATINGS	
(58) DECK:	7
(59) SUPERSTRUCTURE:	8
(60) SUBSTRUCTURE:	7
(61) STREAM CHANNEL AND CHANNEL PROTECTION:	6
(62) CULVERT CONDITION (IF APPLICABLE):	N
DESIGN LOAD AND WEIGHT POSTING	; <u> </u>
(31) DESIGN LOADING:	HS-20-44
WEIGHT POSTING (2 AXLE VEHICLES): ALL LEG	GAL LOADS
	GAL LOADS
(70) BRIDGE POSTING CODE:	5
(41) WT POSTING STATUS: OPEN	
APPRAISAL	
(67) STRUCTURAL EVALUATION:	6
(68) DECK GEOMETRY:	5
(69) UNDERCLEARANCE RATING:	Ν
(71) WATERWAY ADEQUACY:	6
(72) APPROACH ROADWAY ALIGNMENT:	8
(36) TRAFFIC SAFETY FEATURES:	0000
(113) SCOUR CONDITION RATING:	8
RECOMMENDED IMPROVEMENTS	
(75) TYPE OF WORK: NOT APPLICABLE	
(76) LENGTH OF BRIDGE IMPROVEMENT:	N/A
(94) BRIDGE IMPROVEMENT COST:	
(95) ROADWAY IMPROVEMENT COST:	
(96) TOTAL PROJECT COST:	
(97) YEAR OF IMPROVEMENT COST ESTIMATE:	
INSPECTION DATES	
(90) DATE OF LAST REGULAR INSPECTION:	1/13/2020
(91) REGULAR INSPECTION FREQUENCY (MONTHS):	24
(93b) DATE OF LAST UNDERWATER INSP (MO/YR):	N/A
(92b) UNDERWATER INSP FREQUENCY (MONTHS):	Ν
(93c) DATE OF SPECIAL INSPECTION (MO/YR):	N/A
(92c) SPECIAL INSP FREQUENCY (MONTHS):	Ν

PRODUCED PURSUANT TO PUBLIC RECORDS REQUEST This document is covered by 23 USC §409 and its production pursuant to a public document records request does not waive the provisions of §409

NATIONAL BRIDGE INVENTOR TENNESSEE INVENTORY AND APPRAIS	TNI
BRIDGE ID NUMBER: 490A3510001	COUNTY: LAUDERDALE
BRIDGE OWNER: LAUDERDALE COUNTY	ROUTE: 0A351
FIPS CODE: 00000	SPECIAL CASE: 0
ROAD NAME: TATE RD.	COUNTY SEQUENCE: 1
CROSSING: BRANCH	LOG MILE: 0.91
LOCATION: 3 MI. N. E. OF HENNING	SUFFICIENCY RATING: 97.0
	CLASSIFICATION
(16a,b) LATITUDE: N 35.67958 DEGREES	(112) MEETS NBIS BRIDGE LENGTH: YES
(17a,b) LONGITUDE: W 89.55233 DEGREES	(104) NATIONAL HIGHWAY SYSTEM: NOT A NHS ROUTE
(17a,b) LONGHODE. W 89.55255 DEGREES (98a) BORDER BRIDGE STATE CODE: N/A	
(96a) BORDER BRIDGE STATE CODE. N/A (98b) PERCENT SHARE: N/A	
(90) PERCENT SHARE. N/A (99) BORDER BRIDGE NUMBER: NOT APPLICABLE	(101) PARALLEL BRIDGE:NO PARALLEL BRIDGE(102) TRAFFIC DIR:2-WAY TRAFFIC
	(102) TRAFTIC DIR. 2-WAT TRAFFIC
BRIDGE TYPE AND MATERIAL	
(43a) MAIN SPAN MATERIAL: CONCRETE CONTINUOUS	
(44a) APPR SPAN MATERIAL: NOT APPLICABLE	(37) HISTORICAL CLASS: BRIDGE IS NOT ELIGIBLE FOR THE NATIONAL REGISTER
(45) NUMBER OF MAIN SPANS: 2	CONDITION RATINGS
(46) NUMBER OF APPROACH SPANS: 0	(58) DECK: N
(107) TYPE OF DECK: CONCRETE CAST-IN-PLACE	(59) SUPERSTRUCTURE: N
(108) TYPE OF WEARING SURFACE AND DECK PROTECTION:	(60) SUBSTRUCTURE: N
A) TYPE OF SURFACE: MONOLITHIC CONCRETE	(61) STREAM CHANNEL AND CHANNEL PROTECTION: 5
B) TYPE MEMBRANE: NONE	(62) CULVERT CONDITION (IF APPLICABLE): 6
C) TYPE PROTECTION: EPOXY COATED REINFORCING	DESIGN LOAD AND WEIGHT POSTING
,	(31) DESIGN LOADING: HS-20-44
AGE AND SERVICE	WEIGHT POSTING (2 AXLE VEHICLES): ALL LEGAL LOADS
(27) YEAR THE BRIDGE WAS BUILT: 1997	WEIGHT POSTING (3 OR MORE AXLES): ALL LEGAL LOADS
(106) YEAR THE BRIDGE WAS REHABILITATED: N/A	(70) BRIDGE POSTING CODE: 5
(42a) SERVICE ON BRIDGE: HIGHWAY	(41) WT POSTING STATUS: OPEN
(42b) UNDER BRIDGE: WATERWAY	APPRAISAL
(28a) NUMBER OF LANES CARRIED BY BRIDGE: 2	(67) STRUCTURAL EVALUATION: 6
(28b) NUMBER OF LANES UNDER THE BRIDGE: 0	(68) DECK GEOMETRY: 6
GEOMETRIC DATA	(69) UNDERCLEARANCE RATING: N
(48) MAXIMUM SPAN LENGTH: 12.1 FT	(71) WATERWAY ADEQUACY: 6
(49) TOTAL BRIDGE LENGTH: 26.9 FT	(72) APPROACH ROADWAY ALIGNMENT: 8
(50a) LEFT SIDEWALK WIDTH: 0.0 FT	(36) TRAFFIC SAFETY FEATURES: 0000
(50b) RIGHT SIDEWALK WIDTH: 0.0 FT	(113) SCOUR CONDITION RATING: 8
(51) BRIDGE CURB TO CURB WIDTH: 25.9 FT	RECOMMENDED IMPROVEMENTS
(52) BRIDGE OUT TO OUT WIDTH: 31.5 FT	(75) TYPE OF WORK: NOT APPLICABLE
(32) APPROACH ROADWAY (W/ SHLDS) WIDTH: 27.9 FT	(75) LENGTH OF BRIDGE IMPROVEMENT: N/A
(33) BRIDGE MEDIAN: NO MEDIAN	(94) BRIDGE IMPROVEMENT COST:
(34) BRIDGE SKEW: 15 DEGREES	(95) ROADWAY IMPROVEMENT COST:
(35) BRIDGE FLARE: NO FLARE	(96) TOTAL PROJECT COST:
(520) MIN VERTICAL CLEARANCE OVER RD: NO RESTRICTION	(97) YEAR OF IMPROVEMENT COST ESTIMATE:
(47) MIN HORIZONTAL CLEARANCE ON ROADWAY: 25.9 FT	
(54a) VERT UNDERCLR: NOT A HIGHWAY OR RAILROAD (54b) MIN VERTICAL UNDERCLEARANCE: NOT APPLICABLE	
(54b) MIN VERTICAL UNDERCLEARANCE: NOT APPLICABLE (55a) HORZ UNDERCLR: NOT A HIGHWAY OR RAILROAD	(90) DATE OF LAST REGULAR INSPECTION:1/13/2020(91) REGULAR INSPECTION FREQUENCY (MONTHS):24
(55b) MIN HORZ UNDERCLR ON RIGHT: NOT A HIGHWAT OR RAILROAD	(93b) DATE OF LAST UNDERWATER INSP (MO/YR): N/A
	(93b) UNDERWATER INSP FREQUENCY (MONTHS): N
	(92c) DATE OF SPECIAL INSPECTION (MO/YR): N/A
(38) NAV CONTROL: NO NAVIGATION CONTROL	(93c) DATE OF SPECIAL INSPECTION (MO/YR): N/A (92c) SPECIAL INSP FREQUENCY (MONTHS): N
(39) NAVIGATION VERTICAL CLEARANCE: N/A	
(116) LIFT BRIDGE VERT CLEARANCE: N/A	PRODUCED PURSUANT TO
(40) NAVIGATION HORZ CLEARANCE: N/A	PUBLIC RECORDS REQUEST
	This document is covered by 23 USC §409
PUBLICATION DATE	and its production pursuant to a public

NATIONAL BRIDGE INVENTOR TENNESSEE INVENTORY AND APPRAIS	
BRIDGE ID NUMBER: 490A3540001	COUNTY: LAUDERDALE
BRIDGE OWNER: LAUDERDALE COUNTY	ROUTE: 0A354
FIPS CODE: 00000	SPECIAL CASE: 0
ROAD NAME: TAXPAYER RD.	COUNTY SEQUENCE: 1
CROSSING: BRANCH	LOG MILE: 1.40
LOCATION: 5 MI. W. OF HAYWOOD CO.	SUFFICIENCY RATING: 85.0
IDENTIFICATION	CLASSIFICATION
(16a,b) LATITUDE: N 35.67936 DEGREES	(112) MEETS NBIS BRIDGE LENGTH: YES
(17a,b) LONGITUDE: W 89.50911 DEGREES	(104) NATIONAL HIGHWAY SYSTEM: NOT A NHS ROUTE
(98a) BORDER BRIDGE STATE CODE: N/A	(26) FUNCTIONAL CLASS: LOCAL RURAL ROAD
(98b) PERCENT SHARE: N/A	(101) PARALLEL BRIDGE: NO PARALLEL BRIDGE
(99) BORDER BRIDGE NUMBER: NOT APPLICABLE	(102) TRAFFIC DIR: 2-WAY TRAFFIC
BRIDGE TYPE AND MATERIAL	(103) TEMPORARY BRIDGE: NOT APPLICABLE
	(110) NATIONAL TRUCK ROUTE: NOT ON TRUCK NETWORK
(43a) MAIN SPAN MATERIAL: CONCRETE CONTINUOUS (44a) APPR SPAN MATERIAL: NOT APPLICABLE	(37) HISTORICAL CLASS: HISTORICAL SIGNIFICANCE HAS
(44a) AFFR SFAN MATERIAL. NOT AFFLICABLE	
(45) NUMBER OF MAIN SPANS: 3	CONDITION RATINGS
(46) NUMBER OF APPROACH SPANS: 0	(58) DECK: N
(107) TYPE OF DECK: NOT APPLICABLE	(59) SUPERSTRUCTURE: N
(108) TYPE OF WEARING SURFACE AND DECK PROTECTION:	(60) SUBSTRUCTURE: N
A) TYPE OF SURFACE: NOT APPLICABLE	(61) STREAM CHANNEL AND CHANNEL PROTECTION: 5
B) TYPE MEMBRANE: NOT APPLICABLE	(62) CULVERT CONDITION (IF APPLICABLE): 5
C) TYPE PROTECTION: NOT APPLICABLE	DESIGN LOAD AND WEIGHT POSTING
AGE AND SERVICE	(31) DESIGN LOADING: HS-20-44
(27) YEAR THE BRIDGE WAS BUILT: 1984	WEIGHT POSTING (2 AXLE VEHICLES): ALL LEGAL LOADS
(106) YEAR THE BRIDGE WAS REHABILITATED: N/A	WEIGHT POSTING (3 OR MORE AXLES): ALL LEGAL LOADS
(42a) SERVICE ON BRIDGE: HIGHWAY	(70) BRIDGE POSTING CODE: 5
(42b) UNDER BRIDGE: WATERWAY	(41) WT POSTING STATUS: OPEN
(28a) NUMBER OF LANES CARRIED BY BRIDGE: 2	APPRAISAL
(28b) NUMBER OF LANES UNDER THE BRIDGE: 0	(67) STRUCTURAL EVALUATION: 5
GEOMETRIC DATA	(68) DECK GEOMETRY: 5
(48) MAXIMUM SPAN LENGTH: 9.8 FT	(69) UNDERCLEARANCE RATING: N
(49) TOTAL BRIDGE LENGTH: 33.1 FT	(71) WATERWAY ADEQUACY: 6
(50a) LEFT SIDEWALK WIDTH: 0.0 FT	(72) APPROACH ROADWAY ALIGNMENT: 6
(50b) RIGHT SIDEWALK WIDTH: 0.0 FT	(36) TRAFFIC SAFETY FEATURES: 0000
(51) BRIDGE CURB TO CURB WIDTH: 22 FT	(113) SCOUR CONDITION RATING: 8
(52) BRIDGE OUT TO OUT WIDTH: 25.9 FT	RECOMMENDED IMPROVEMENTS
(32) APPROACH ROADWAY (W/ SHLDS) WIDTH: 24.9 FT	(75) TYPE OF WORK: NOT APPLICABLE
(33) BRIDGE MEDIAN: NO MEDIAN	(76) LENGTH OF BRIDGE IMPROVEMENT: N/A
(34) BRIDGE SKEW: 0 DEGREES	(94) BRIDGE IMPROVEMENT COST:
(35) BRIDGE FLARE: NO FLARE	(95) ROADWAY IMPROVEMENT COST:
(520) MIN VERTICAL CLEARANCE OVER RD: NO RESTRICTION	(96) TOTAL PROJECT COST:
(47) MIN HORIZONTAL CLEARANCE ON ROADWAY: 21.7 FT	(97) YEAR OF IMPROVEMENT COST ESTIMATE:
(54a) VERT UNDERCLR: NOT A HIGHWAY OR RAILROAD	INSPECTION DATES
(54b) MIN VERTICAL UNDERCLEARANCE: NOT APPLICABLE	(90) DATE OF LAST REGULAR INSPECTION: 1/13/2020
(55a) HORZ UNDERCLR: NOT A HIGHWAY OR RAILROAD	(91) REGULAR INSPECTION FREQUENCY (MONTHS): 24
(55b) MIN HORZ UNDERCLR ON RIGHT: NOT APPLICABLE	(93b) DATE OF LAST UNDERWATER INSP (MO/YR): N/A
(56) MIN HORZ UNDERCLR ON LEFT: NOT APPLICABLE	(92b) UNDERWATER INSP FREQUENCY (MONTHS): N
NAVIGATION DATA	(93c) DATE OF SPECIAL INSPECTION (MO/YR): N/A
(38) NAV CONTROL: NO NAVIGATION CONTROL	(92c) SPECIAL INSP_FREQUENCY (MONTHS): N
(39) NAVIGATION VERTICAL CLEARANCE: N/A	PRODUCED PURSUANT TO
(116) LIFT BRIDGE VERT CLEARANCE: N/A	PUBLIC RECORDS REQUEST
(40) NAVIGATION HORZ CLEARANCE: N/A	This document is covered by 23 USC §409
PUBLICATION DATE	and its production pursuant to a public

and its production pursuant to a public document records request does not waive the provisions of §409

NATIONAL BRIDGE INVENTOR TENNESSEE INVENTORY AND APPRAIS	TN
BRIDGE ID NUMBER: 490A3560001	COUNTY: LAUDERDALE
BRIDGE OWNER: LAUDERDALE COUNTY	ROUTE: 0A356
FIPS CODE: 00000	SPECIAL CASE: 0
ROAD NAME: WADSWORTH RD.	COUNTY SEQUENCE: 1
CROSSING: BRANCH	LOG MILE: 0.68
LOCATION: 4 MI. S. OF RIPLEY	SUFFICIENCY RATING: 80.4
(16a,b) LATITUDE: N 35.68017 DEGREES	(112) MEETS NBIS BRIDGE LENGTH: YES
(17a,b) LONGITUDE: W 89.56139 DEGREES	(104) NATIONAL HIGHWAY SYSTEM: NOT A NHS ROUTE
(98a) BORDER BRIDGE STATE CODE: N/A	(26) FUNCTIONAL CLASS: LOCAL RURAL ROAD
(98b) PERCENT SHARE: N/A	(101) PARALLEL BRIDGE: NO PARALLEL BRIDGE
(99) BORDER BRIDGE NUMBER: NOT APPLICABLE	(102) TRAFFIC DIR: 2-WAY TRAFFIC
	(103) TEMPORARY BRIDGE: NOT APPLICABLE
	(110) NATIONAL TRUCK ROUTE: NOT ON TRUCK NETWORK
(43a) MAIN SPAN MATERIAL: CONCRETE CONTINUOUS (44a) APPR SPAN MATERIAL: NOT APPLICABLE	(37) HISTORICAL CLASS: HISTORICAL SIGNIFICANCE HAS NOT BEEN DETERMINED
(45) NUMBER OF MAIN SPANS: 2	CONDITION RATINGS
(46) NUMBER OF APPROACH SPANS: 0	(58) DECK: N
(107) TYPE OF DECK: CONCRETE PRECAST PANELS	(59) SUPERSTRUCTURE: N
(108) TYPE OF WEARING SURFACE AND DECK PROTECTION:	(60) SUBSTRUCTURE: N
A) TYPE OF SURFACE: ASPHALT	(61) STREAM CHANNEL AND CHANNEL PROTECTION: 5
B) TYPE MEMBRANE: NONE	(62) CULVERT CONDITION (IF APPLICABLE): 5
C) TYPE PROTECTION: NONE	DESIGN LOAD AND WEIGHT POSTING
AGE AND SERVICE	(31) DESIGN LOADING: HS-20-44
(27) YEAR THE BRIDGE WAS BUILT: 1984	WEIGHT POSTING (2 AXLE VEHICLES): ALL LEGAL LOADS
(106) YEAR THE BRIDGE WAS BOILT. 1304 (106) YEAR THE BRIDGE WAS REHABILITATED: N/A	WEIGHT POSTING (3 OR MORE AXLES): ALL LEGAL LOADS
(42a) SERVICE ON BRIDGE: HIGHWAY	(70) BRIDGE POSTING CODE: 5
(42b) UNDER BRIDGE: WATERWAY	(41) WT POSTING STATUS: OPEN
(28a) NUMBER OF LANES CARRIED BY BRIDGE: 2	APPRAISAL
(28b) NUMBER OF LANES UNDER THE BRIDGE: 0	(67) STRUCTURAL EVALUATION: 5
GEOMETRIC DATA	(68) DECK GEOMETRY: 5
(48) MAXIMUM SPAN LENGTH: 12.1 FT	(69) UNDERCLEARANCE RATING: N
(49) TOTAL BRIDGE LENGTH: 25.9 FT	(71) WATERWAY ADEQUACY: 6
(50a) LEFT SIDEWALK WIDTH: 0.0 FT	(72) APPROACH ROADWAY ALIGNMENT: 8
(50b) RIGHT SIDEWALK WIDTH: 0.0 FT	(36) TRAFFIC SAFETY FEATURES: 0000
(51) BRIDGE CURB TO CURB WIDTH: 26.2 FT	(113) SCOUR CONDITION RATING: 8
(52) BRIDGE OUT TO OUT WIDTH: 30.5 FT	RECOMMENDED IMPROVEMENTS
(32) APPROACH ROADWAY (W/ SHLDS) WIDTH: 24.0 FT	(75) TYPE OF WORK: NOT APPLICABLE
(33) BRIDGE MEDIAN: NO MEDIAN	(76) LENGTH OF BRIDGE IMPROVEMENT: N/A
(34) BRIDGE SKEW: 0 DEGREES	(94) BRIDGE IMPROVEMENT COST:
(35) BRIDGE FLARE: NO FLARE	(95) ROADWAY IMPROVEMENT COST:
(520) MIN VERTICAL CLEARANCE OVER RD: NO RESTRICTION	(96) TOTAL PROJECT COST:
(47) MIN HORIZONTAL CLEARANCE ON ROADWAY: 25.9 FT	(97) YEAR OF IMPROVEMENT COST ESTIMATE:
(54a) VERT UNDERCLR: NOT A HIGHWAY OR RAILROAD	INSPECTION DATES
(54b) MIN VERTICAL UNDERCLEARANCE: NOT APPLICABLE	(90) DATE OF LAST REGULAR INSPECTION: 1/13/2020
(55a) HORZ UNDERCLR: NOT A HIGHWAY OR RAILROAD	(91) REGULAR INSPECTION FREQUENCY (MONTHS): 24
(55b) MIN HORZ UNDERCLR ON RIGHT: NOT APPLICABLE	(93b) DATE OF LAST UNDERWATER INSP (MO/YR): N/A
(56) MIN HORZ UNDERCLR ON LEFT: NOT APPLICABLE	(92b) UNDERWATER INSP FREQUENCY (MONTHS): N
	(93c) DATE OF SPECIAL INSPECTION (MO/YR): N/A
(38) NAV CONTROL: NO NAVIGATION CONTROL	(92c) SPECIAL INSP FREQUENCY (MONTHS): N
(39) NAVIGATION VERTICAL CLEARANCE: N/A	PRODUCED PURSUANT TO
(116) LIFT BRIDGE VERT CLEARANCE:N/A(40) NAVIGATION HORZ CLEARANCE:N/A	PUBLIC RECORDS REQUEST
(40) NAVIGATION HORZ CLEARANCE: N/A	This document is covered by 23 USC §409
PUBLICATION DATE	and its production pursuant to a public

and its production pursuant to a public document records request does not waive the provisions of §409

NATIONAL BRIDGE INVENTORY	
TENNESSEE INVENTORY AND APPRAISAL REPORT	

BRIDGE ID NUMBER: 490A3560003 BRIDGE OWNER: LAUDERDALE COUNTY FIPS CODE: 00000 ROAD NAME: WILLIE PARIS RD. CROSSING: BRANCH LOCATION: 5 MI. S. OF RIPLEY IDENTIFICATION (16a,b) LATITUDE: Ν 35.67975 DEGREES (17a,b) LONGITUDE: w 89.55089 DEGREES (98a) BORDER BRIDGE STATE CODE: N/A (98b) PERCENT SHARE: N/A (99) BORDER BRIDGE NUMBER: NOT APPLICABLE BRIDGE TYPE AND MATERIAL (43a) MAIN SPAN MATERIAL: STEEL (44a) APPR SPAN MATERIAL: NOT APPLICABLE (45) NUMBER OF MAIN SPANS: 2 (46) NUMBER OF APPROACH SPANS: 0 (107) TYPE OF DECK: WOOD OR TIMBER (108) TYPE OF WEARING SURFACE AND DECK PROTECTION: A) TYPE OF SURFACE: ASPHALT **B) TYPE MEMBRANE:** NONE NONE C) TYPE PROTECTION: — AGE AND SERVICE • (27) YEAR THE BRIDGE WAS BUILT: 1974 (106) YEAR THE BRIDGE WAS REHABILITATED: N/A (42a) SERVICE ON BRIDGE: HIGHWAY WATERWAY (42b) UNDER BRIDGE: (28a) NUMBER OF LANES CARRIED BY BRIDGE: 2 (28b) NUMBER OF LANES UNDER THE BRIDGE: 0 GEOMETRIC DATA -(48) MAXIMUM SPAN LENGTH: 18.0 FT (49) TOTAL BRIDGE LENGTH: 36.1 FT (50a) LEFT SIDEWALK WIDTH: 0.0 FT (50b) RIGHT SIDEWALK WIDTH: 00 FT (51) BRIDGE CURB TO CURB WIDTH: 24.9 FT (52) BRIDGE OUT TO OUT WIDTH: 26.6 FT (32) APPROACH ROADWAY (W/ SHLDS) WIDTH: 25.9 FT (33) BRIDGE MEDIAN: NO MEDIAN (34) BRIDGE SKEW: 0 DEGREES (35) BRIDGE FLARE: **NO FLARE** (520) MIN VERTICAL CLEARANCE OVER RD: NO RESTRICTION (47) MIN HORIZONTAL CLEARANCE ON ROADWAY: 24.9 FT (54a) VERT UNDERCLR: NOT A HIGHWAY OR RAILROAD (54b) MIN VERTICAL UNDERCLEARANCE: NOT APPLICABLE (55a) HORZ UNDERCLR: NOT A HIGHWAY OR RAILROAD (55b) MIN HORZ UNDERCLR ON RIGHT: NOT APPLICABLE (56) MIN HORZ UNDERCLR ON LEFT: NOT APPLICABLE NAVIGATION DATA (38) NAV CONTROL: **NO NAVIGATION CONTROL** (39) NAVIGATION VERTICAL CLEARANCE: N/A (116) LIFT BRIDGE VERT CLEARANCE: N/A (40) NAVIGATION HORZ CLEARANCE: N/A



COUNTY: LAUDERDALE

- ROUTE: 0A356
- SPECIAL CASE: 0
- COUNTY SEQUENCE: 1
 - LOG MILE: 1.27
- SUFFICIENCY RATING: 70.7

CLASSIFICATION

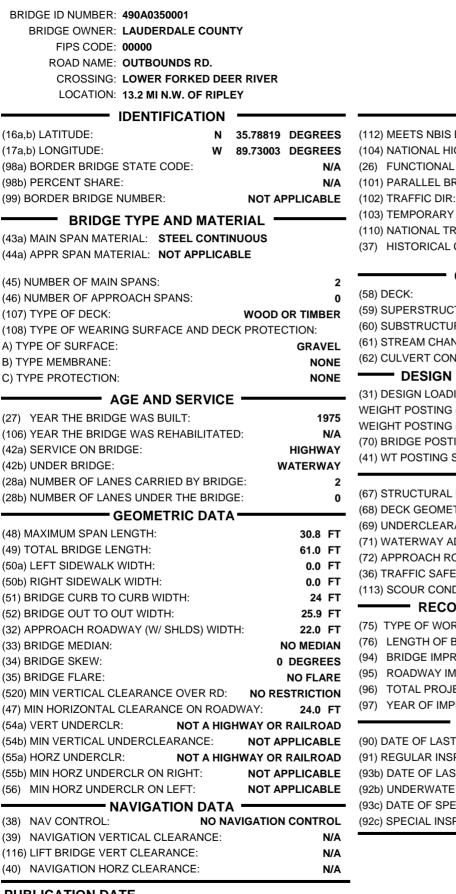
(112) MEETS NBIS BRIDGE LENGTH:	YES
(104) NATIONAL HIGHWAY SYSTEM: NOT A	NHS ROUTE
(26) FUNCTIONAL CLASS: LOCAL R	URAL ROAD
(101) PARALLEL BRIDGE: NO PARALI	EL BRIDGE
(102) TRAFFIC DIR: 2-W	AY TRAFFIC
(103) TEMPORARY BRIDGE: NOT A	PPLICABLE
(110) NATIONAL TRUCK ROUTE: NOT ON TRUCK	NETWORK
(37) HISTORICAL CLASS: HISTORICAL SIGNIFICANO NOT BEEN DETERMINED	CE HAS
CONDITION RATINGS	
(58) DECK:	6
(59) SUPERSTRUCTURE:	6
(60) SUBSTRUCTURE:	6
(61) STREAM CHANNEL AND CHANNEL PROTECTION:	5
(62) CULVERT CONDITION (IF APPLICABLE):	N
DESIGN LOAD AND WEIGHT POSTING	G ———
(31) DESIGN LOADING: OTHER OR	
WEIGHT POSTING (2 AXLE VEHICLES):	10 TONS
WEIGHT POSTING (3 OR MORE AXLES):	18 TONS
(70) BRIDGE POSTING CODE:	4
(41) WT POSTING STATUS: WEIGHT POSTED	
APPRAISAL	
(67) STRUCTURAL EVALUATION:	5
(68) DECK GEOMETRY:	5
(69) UNDERCLEARANCE RATING:	N
(71) WATERWAY ADEQUACY:	6
(72) APPROACH ROADWAY ALIGNMENT:	8
(36) TRAFFIC SAFETY FEATURES:	0000
(113) SCOUR CONDITION RATING:	5
RECOMMENDED IMPROVEMENTS	
(75) TYPE OF WORK: BRIDGE REPLACEMENT	
(76) LENGTH OF BRIDGE IMPROVEMENT:	58.1 FT
(94) BRIDGE IMPROVEMENT COST:	\$350,000.00
(95) ROADWAY IMPROVEMENT COST:	\$36,000.00
(96) TOTAL PROJECT COST:	\$526,000.00
(97) YEAR OF IMPROVEMENT COST ESTIMATE:	2020
INSPECTION DATES	
(90) DATE OF LAST REGULAR INSPECTION:	1/13/2020
(91) REGULAR INSPECTION FREQUENCY (MONTHS):	24
(93b) DATE OF LAST UNDERWATER INSP (MO/YR):	N/A
(92b) UNDERWATER INSP FREQUENCY (MONTHS):	N
(93c) DATE OF SPECIAL INSPECTION (MO/YR):	N/A
(92c) SPECIAL INSP FREQUENCY (MONTHS):	N

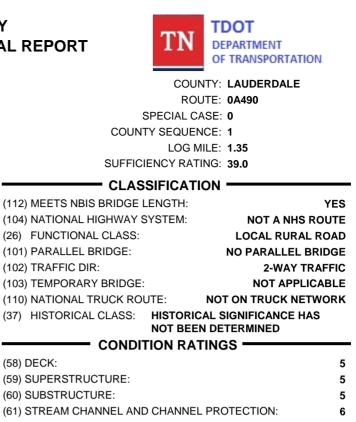
PRODUCED PURSUANT TO PUBLIC RECORDS REQUEST This document is covered by 23 USC §409 and its production pursuant to a public document records request does not waive the provisions of §409

NATIONAL BRIDGE INVENTOR TENNESSEE INVENTORY AND APPRAIS	TIM
BRIDGE ID NUMBER: 490A3570001	COUNTY: LAUDERDALE
BRIDGE OWNER: LAUDERDALE COUNTY	ROUTE: 0A357
FIPS CODE: 00000	SPECIAL CASE: 0
ROAD NAME: BURKS RD.	COUNTY SEQUENCE: 1
CROSSING: BRANCH	LOG MILE: 1.73
LOCATION: 2 MI. S. OF RIPLEY	SUFFICIENCY RATING: 97.0
IDENTIFICATION	CLASSIFICATION
(16a,b) LATITUDE: N 35.70167 DEGREES	(112) MEETS NBIS BRIDGE LENGTH: YES
(17a,b) LONGITUDE: W 89.55194 DEGREES	(104) NATIONAL HIGHWAY SYSTEM: NOT A NHS ROUTE
(98a) BORDER BRIDGE STATE CODE: N/A	(26) FUNCTIONAL CLASS: LOCAL RURAL ROAD
(98b) PERCENT SHARE: N/A	(101) PARALLEL BRIDGE: NO PARALLEL BRIDGE
(99) BORDER BRIDGE NUMBER: NOT APPLICABLE	(102) TRAFFIC DIR: 2-WAY TRAFFIC
BRIDGE TYPE AND MATERIAL	(103) TEMPORARY BRIDGE: NOT APPLICABLE
(43a) MAIN SPAN MATERIAL: CONCRETE CONTINUOUS (44a) APPR SPAN MATERIAL: NOT APPLICABLE	(110) NATIONAL TRUCK ROUTE: NOT ON TRUCK NETWORK (37) HISTORICAL CLASS: HISTORICAL SIGNIFICANCE HAS NOT BEEN DETERMINED
(45) NUMBER OF MAIN SPANS: 2 (46) NUMBER OF APPROACH SPANS: 0	(58) DECK: N
(107) TYPE OF DECK: CONCRETE CAST-IN-PLACE	(59) SUPERSTRUCTURE:
(107) TYPE OF DECK. CONCRETE CAST-IN-PLACE (108) TYPE OF WEARING SURFACE AND DECK PROTECTION:	(60) SUBSTRUCTURE: N
A) TYPE OF SURFACE: AND DECK PROTECTION.	(61) STREAM CHANNEL AND CHANNEL PROTECTION: 7
B) TYPE MEMBRANE: NONE	(62) CULVERT CONDITION (IF APPLICABLE): 7
C) TYPE PROTECTION: NONE	DESIGN LOAD AND WEIGHT POSTING
-,	(31) DESIGN LOADING: HS-20-44
AGE AND SERVICE	WEIGHT POSTING (2 AXLE VEHICLES): ALL LEGAL LOADS
(27) YEAR THE BRIDGE WAS BUILT: 1983	WEIGHT POSTING (3 OR MORE AXLES): ALL LEGAL LOADS
(106) YEAR THE BRIDGE WAS REHABILITATED: N/A	(70) BRIDGE POSTING CODE: 5
(42a) SERVICE ON BRIDGE: HIGHWAY	(41) WT POSTING STATUS: OPEN
(42b) UNDER BRIDGE: WATERWAY	APPRAISAL
(28a) NUMBER OF LANES CARRIED BY BRIDGE: 2	(67) STRUCTURAL EVALUATION: 7
(28b) NUMBER OF LANES UNDER THE BRIDGE: 0	(68) DECK GEOMETRY: 6
GEOMETRIC DATA	(69) UNDERCLEARANCE RATING:
(48) MAXIMUM SPAN LENGTH: 12.1 FT	(71) WATERWAY ADEQUACY: 6
(49) TOTAL BRIDGE LENGTH: 26.9 FT	(72) APPROACH ROADWAY ALIGNMENT: 8
(50a) LEFT SIDEWALK WIDTH: 0.0 FT	(36) TRAFFIC SAFETY FEATURES: 0000
(50b) RIGHT SIDEWALK WIDTH: 0.0 FT	(113) SCOUR CONDITION RATING: 8
(51) BRIDGE CURB TO CURB WIDTH: 24 FT	RECOMMENDED IMPROVEMENTS
(52) BRIDGE OUT TO OUT WIDTH: 28.5 FT	(75) TYPE OF WORK: NOT APPLICABLE
(32) APPROACH ROADWAY (W/ SHLDS) WIDTH:24.0 FT(33) BRIDGE MEDIAN:NO MEDIAN	(76) LENGTH OF BRIDGE IMPROVEMENT: N/A
(34) BRIDGE SKEW: 15 DEGREES	(94) BRIDGE IMPROVEMENT COST:
(35) BRIDGE FLARE: NO FLARE	(95) ROADWAY IMPROVEMENT COST:
(520) MIN VERTICAL CLEARANCE OVER RD: NO RESTRICTION	(96) TOTAL PROJECT COST:
(47) MIN HORIZONTAL CLEARANCE ON ROADWAY: 24.0 FT	(97) YEAR OF IMPROVEMENT COST ESTIMATE:
(54a) VERT UNDERCLR: NOT A HIGHWAY OR RAILROAD	INSPECTION DATES
(54b) MIN VERTICAL UNDERCLEARANCE: NOT APPLICABLE	(90) DATE OF LAST REGULAR INSPECTION: 1/13/2020
(55a) HORZ UNDERCLR: NOT A HIGHWAY OR RAILROAD	(91) REGULAR INSPECTION FREQUENCY (MONTHS): 24
(55b) MIN HORZ UNDERCLR ON RIGHT: NOT APPLICABLE	(93b) DATE OF LAST UNDERWATER INSP (MO/YR): N/A
(56) MIN HORZ UNDERCLR ON LEFT: NOT APPLICABLE	(92b) UNDERWATER INSP FREQUENCY (MONTHS): N
NAVIGATION DATA	(93c) DATE OF SPECIAL INSPECTION (MO/YR): N/A
(38) NAV CONTROL: NO NAVIGATION CONTROL	(92c) SPECIAL INSP FREQUENCY (MONTHS): N
(39) NAVIGATION VERTICAL CLEARANCE: N/A	PRODUCED PURSUANT TO
(116) LIFT BRIDGE VERT CLEARANCE: N/A	PRODUCED PURSUANT TO PUBLIC RECORDS REQUEST
(40) NAVIGATION HORZ CLEARANCE: N/A	This document is covered by 23 USC §409
PUBLICATION DATE	and its production pursuant to a public
	document records request does not

NATIONAL BRIDGE INVENTO TENNESSEE INVENTORY AND APPRAIS	TN
BRIDGE ID NUMBER: 490A4850001	COUNTY: LAUDERDALE
BRIDGE OWNER: LAUDERDALE COUNTY	ROUTE: 0A485
FIPS CODE: 00000	SPECIAL CASE: 0
ROAD NAME: CARMACK RD.	COUNTY SEQUENCE: 1
CROSSING: NELSON CREEK	LOG MILE: 1.63
LOCATION: 0.1 MI. N. OF SR3	SUFFICIENCY RATING: 96.0
IDENTIFICATION	
(16a,b) LATITUDE: N 35.78922 DEGREES	(112) MEETS NBIS BRIDGE LENGTH: YES
(17a,b) LONGITUDE: W 89.48714 DEGREES	(104) NATIONAL HIGHWAY SYSTEM: NOT A NHS ROUTE
(98a) BORDER BRIDGE STATE CODE: N/A	(26) FUNCTIONAL CLASS: LOCAL RURAL ROAD
(98b) PERCENT SHARE: N/A	(101) PARALLEL BRIDGE: NO PARALLEL BRIDGE
(99) BORDER BRIDGE NUMBER: NOT APPLICABLE	(102) TRAFFIC DIR: 2-WAY TRAFFIC
BRIDGE TYPE AND MATERIAL	(103) TEMPORARY BRIDGE: NOT APPLICABLE
(43a) MAIN SPAN MATERIAL: CONCRETE CONTINUOUS (44a) APPR SPAN MATERIAL: NOT APPLICABLE	(110) NATIONAL TRUCK ROUTE: NOT ON TRUCK NETWORK (37) HISTORICAL CLASS: HISTORICAL SIGNIFICANCE HAS NOT BEEN DETERMINED
· · · · · · · · · · · · · · · · · · ·	
(45) NUMBER OF MAIN SPANS: 2 (46) NUMBER OF APPROACH SPANS: 0	(58) DECK: N
(107) TYPE OF DECK: CONCRETE CAST-IN-PLACE	(59) SUPERSTRUCTURE: N
(108) TYPE OF WEARING SURFACE AND DECK PROTECTION:	(60) SUBSTRUCTURE: N
A) TYPE OF SURFACE: ASPHALT	(61) STREAM CHANNEL AND CHANNEL PROTECTION: 6
B) TYPE MEMBRANE: NONE	(62) CULVERT CONDITION (IF APPLICABLE): 7
C) TYPE PROTECTION: NONE	DESIGN LOAD AND WEIGHT POSTING
,	(31) DESIGN LOADING: HS-20-44
	WEIGHT POSTING (2 AXLE VEHICLES): ALL LEGAL LOADS
(27) YEAR THE BRIDGE WAS BUILT: 1984	WEIGHT POSTING (3 OR MORE AXLES): ALL LEGAL LOADS
(106) YEAR THE BRIDGE WAS REHABILITATED: N/A	(70) BRIDGE POSTING CODE: 5
(42a) SERVICE ON BRIDGE: HIGHWAY	(41) WT POSTING STATUS: OPEN
(42b) UNDER BRIDGE: WATERWAY (28a) NUMBER OF LANES CARRIED BY BRIDGE: 2	APPRAISAL
(28a) NUMBER OF LANES CARRIED BY BRIDGE: 2 (28b) NUMBER OF LANES UNDER THE BRIDGE: 0	(67) STRUCTURAL EVALUATION: 7
	(68) DECK GEOMETRY: 5
	(69) UNDERCLEARANCE RATING: N
(48) MAXIMUM SPAN LENGTH: 15.1 FT	(71) WATERWAY ADEQUACY: 8
(49) TOTAL BRIDGE LENGTH: 32.2 FT	(72) APPROACH ROADWAY ALIGNMENT: 8
(50a) LEFT SIDEWALK WIDTH: 0.0 FT (50b) RIGHT SIDEWALK WIDTH: 0.0 FT	(36) TRAFFIC SAFETY FEATURES: 0000
(50) RIGHT SIDE WALK WIDTH: 0.0 FT	(113) SCOUR CONDITION RATING: 8
(52) BRIDGE OUT TO OUT WIDTH: 25.6 FT	RECOMMENDED IMPROVEMENTS
(32) APPROACH ROADWAY (W/ SHLDS) WIDTH: 24.0 FT	(75) TYPE OF WORK: NOT APPLICABLE
(33) BRIDGE MEDIAN: NO MEDIAN	(76) LENGTH OF BRIDGE IMPROVEMENT: N/A
(34) BRIDGE SKEW: 0 DEGREES	(94) BRIDGE IMPROVEMENT COST:
(35) BRIDGE FLARE: NO FLARE	(95) ROADWAY IMPROVEMENT COST:
(520) MIN VERTICAL CLEARANCE OVER RD: NO RESTRICTION	(96) TOTAL PROJECT COST:
(47) MIN HORIZONTAL CLEARANCE ON ROADWAY: 22.0 FT	(97) YEAR OF IMPROVEMENT COST ESTIMATE:
(54a) VERT UNDERCLR: NOT A HIGHWAY OR RAILROAD	INSPECTION DATES
(54b) MIN VERTICAL UNDERCLEARANCE: NOT APPLICABLE	(90) DATE OF LAST REGULAR INSPECTION: 1/9/2020
(55a) HORZ UNDERCLR: NOT A HIGHWAY OR RAILROAD	(91) REGULAR INSPECTION FREQUENCY (MONTHS): 24
(55b) MIN HORZ UNDERCLR ON RIGHT: NOT APPLICABLE	(93b) DATE OF LAST UNDERWATER INSP (MO/YR): N/A
(56) MIN HORZ UNDERCLR ON LEFT: NOT APPLICABLE	(92b) UNDERWATER INSP FREQUENCY (MONTHS): N
NAVIGATION DATA	
(38) NAV CONTROL: NO NAVIGATION CONTROL	(92c) SPECIAL INSP FREQUENCY (MONTHS):
(39) NAVIGATION VERTICAL CLEARANCE: N/A	PRODUCED PURSUANT TO
(116) LIFT BRIDGE VERT CLEARANCE: N/A	PUBLIC RECORDS REQUEST
(40) NAVIGATION HORZ CLEARANCE: N/A	This document is covered by 23 USC §409
PUBLICATION DATE	and its production pursuant to a public document records request does not

NATIONAL BRIDGE INVENTOR TENNESSEE INVENTORY AND APPRAIS	TN
BRIDGE ID NUMBER: 490A0290001	COUNTY: LAUDERDALE
BRIDGE OWNER: LAUDERDALE COUNTY	ROUTE: 0A489
FIPS CODE: 00000	SPECIAL CASE: 0
ROAD NAME: JIM FULLEN RD.	COUNTY SEQUENCE: 1
CROSSING: JONES SLOUGH	LOG MILE: 0.11
LOCATION: N.W. OF FORT PILLOW	SUFFICIENCY RATING: 96.0
IDENTIFICATION	
(16a,b) LATITUDE: N 35.72144 DEGREES	(112) MEETS NBIS BRIDGE LENGTH: YES
(17a,b) LONGITUDE: W 89.77542 DEGREES	(104) NATIONAL HIGHWAY SYSTEM: NOT A NHS ROUTE
(98a) BORDER BRIDGE STATE CODE: N/A	(26) FUNCTIONAL CLASS: LOCAL RURAL ROAD
(98b) PERCENT SHARE: N/A	(101) PARALLEL BRIDGE: NO PARALLEL BRIDGE
(99) BORDER BRIDGE NUMBER: NOT APPLICABLE	(102) TRAFFIC DIR: 2-WAY TRAFFIC
	(102) TRACHO DIR. 2-WAT TRACHO (103) TEMPORARY BRIDGE: NOT APPLICABLE
BRIDGE TYPE AND MATERIAL	(110) NATIONAL TRUCK ROUTE: NOT ON TRUCK NETWORK
(43a) MAIN SPAN MATERIAL: CONCRETE CONTINUOUS (44a) APPR SPAN MATERIAL: NOT APPLICABLE	(37) HISTORICAL CLASS: HISTORICAL SIGNIFICANCE HAS NOT BEEN DETERMINED
(45) NUMBER OF MAIN SPANS: 2	CONDITION RATINGS
(46) NUMBER OF APPROACH SPANS: 0	(58) DECK: N
(107) TYPE OF DECK: CONCRETE CAST-IN-PLACE	(59) SUPERSTRUCTURE: N
(108) TYPE OF WEARING SURFACE AND DECK PROTECTION:	(60) SUBSTRUCTURE: N
A) TYPE OF SURFACE: GRAVEL	(61) STREAM CHANNEL AND CHANNEL PROTECTION: 6
B) TYPE MEMBRANE: NONE	(62) CULVERT CONDITION (IF APPLICABLE): 7
C) TYPE PROTECTION: NONE	DESIGN LOAD AND WEIGHT POSTING
AGE AND SERVICE	(31) DESIGN LOADING: HS-20-44
	WEIGHT POSTING (2 AXLE VEHICLES): ALL LEGAL LOADS
(27) YEAR THE BRIDGE WAS BUILT: 1984	WEIGHT POSTING (3 OR MORE AXLES): ALL LEGAL LOADS
(106) YEAR THE BRIDGE WAS REHABILITATED: N/A	(70) BRIDGE POSTING CODE: 5
(42a) SERVICE ON BRIDGE: HIGHWAY	(41) WT POSTING STATUS: OPEN
(42b) UNDER BRIDGE: WATERWAY	APPRAISAL
(28a) NUMBER OF LANES CARRIED BY BRIDGE: 2 (28b) NUMBER OF LANES UNDER THE BRIDGE: 0	(67) STRUCTURAL EVALUATION: 7
((68) DECK GEOMETRY: 5
	(69) UNDERCLEARANCE RATING: N
(48) MAXIMUM SPAN LENGTH: 15.1 FT	(71) WATERWAY ADEQUACY: 6
(49) TOTAL BRIDGE LENGTH: 32.2 FT	(72) APPROACH ROADWAY ALIGNMENT: 8
(50a) LEFT SIDEWALK WIDTH: 0.0 FT	(36) TRAFFIC SAFETY FEATURES: 0000
(50b) RIGHT SIDEWALK WIDTH: 0.0 FT	(113) SCOUR CONDITION RATING: 8
(51) BRIDGE CURB TO CURB WIDTH: 22 FT	RECOMMENDED IMPROVEMENTS
(52) BRIDGE OUT TO OUT WIDTH: 25.6 FT	(75) TYPE OF WORK: NOT APPLICABLE
(32) APPROACH ROADWAY (W/ SHLDS) WIDTH: 22.0 FT	(76) LENGTH OF BRIDGE IMPROVEMENT: N/A
(33) BRIDGE MEDIAN: NO MEDIAN	(94) BRIDGE IMPROVEMENT COST:
(34) BRIDGE SKEW: 0 DEGREES	(95) ROADWAY IMPROVEMENT COST:
(35) BRIDGE FLARE: NO FLARE	(96) TOTAL PROJECT COST:
(520) MIN VERTICAL CLEARANCE OVER RD: NO RESTRICTION	(97) YEAR OF IMPROVEMENT COST ESTIMATE:
(47) MIN HORIZONTAL CLEARANCE ON ROADWAY: 22.0 FT	
(54a) VERT UNDERCLR: NOT A HIGHWAY OR RAILROAD	
(54b) MIN VERTICAL UNDERCLEARANCE: NOT APPLICABLE	(90) DATE OF LAST REGULAR INSPECTION: 2/6/2020
(55a) HORZ UNDERCLR: NOT A HIGHWAY OR RAILROAD	(91) REGULAR INSPECTION FREQUENCY (MONTHS): 24
(55b) MIN HORZ UNDERCLR ON RIGHT:NOT APPLICABLE(56) MIN HORZ UNDERCLR ON LEFT:NOT APPLICABLE	(93b) DATE OF LAST UNDERWATER INSP (MO/YR): N/A (92b) UNDERWATER INSP FREQUENCY (MONTHS): N
	(93c) DATE OF SPECIAL INSPECTION (MO/YR): N/A
(38) NAV CONTROL: NO NAVIGATION CONTROL (39) NAVIGATION VERTICAL CLEARANCE: N/A	(92c) SPECIAL INSP FREQUENCY (MONTHS): N
(13) NAVIGATION VERTICAL CLEARANCE: N/A (116) LIFT BRIDGE VERT CLEARANCE: N/A	PRODUCED PURSUANT TO
(10) LIFT BRIDGE VERT CLEARANCE: N/A (40) NAVIGATION HORZ CLEARANCE: N/A	PUBLIC RECORDS REQUEST
	This document is covered by 23 USC §409
PUBLICATION DATE	and its production pursuant to a public
10 M 20	document records request does not





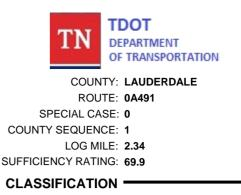
(62) CULVERT CONDITION (IF APPLICABLE): Ν DESIGN LOAD AND WEIGHT POSTING OTHER OR UNKNOWN (31) DESIGN LOADING: 5 TONS WEIGHT POSTING (2 AXLE VEHICLES): WEIGHT POSTING (3 OR MORE AXLES): 5 TONS (70) BRIDGE POSTING CODE: 3 (41) WT POSTING STATUS: WEIGHT POSTED APPRAISAL (67) STRUCTURAL EVALUATION: 3 (68) DECK GEOMETRY: 6 (69) UNDERCLEARANCE RATING: Ν (71) WATERWAY ADEQUACY: 6 (72) APPROACH ROADWAY ALIGNMENT: 8 (36) TRAFFIC SAFETY FEATURES: 0000 (113) SCOUR CONDITION RATING: U RECOMMENDED IMPROVEMENTS (75) TYPE OF WORK: **BRIDGE REHABILITATION** (76) LENGTH OF BRIDGE IMPROVEMENT: 61 FT (94) BRIDGE IMPROVEMENT COST: \$251,000.00 ROADWAY IMPROVEMENT COST: (95)\$26,000.00 (96) TOTAL PROJECT COST: \$377,000.00 (97) YEAR OF IMPROVEMENT COST ESTIMATE: 2019 INSPECTION DATES (90) DATE OF LAST REGULAR INSPECTION: 3/27/2018 (91) REGULAR INSPECTION FREQUENCY (MONTHS): 24 (93b) DATE OF LAST UNDERWATER INSP (MO/YR): N/A (92b) UNDERWATER INSP FREQUENCY (MONTHS): Ν (93c) DATE OF SPECIAL INSPECTION (MO/YR): N/A (92c) SPECIAL INSP FREQUENCY (MONTHS): Ν

PRODUCED PURSUANT TO PUBLIC RECORDS REQUEST This document is covered by 23 USC §409 and its production pursuant to a public document records request does not waive the provisions of §409

NATIONAL BRIDGE INVENTORY
TENNESSEE INVENTORY AND APPRAISAL REPORT

BRIDGE ID NUMBER: 490A0400001 BRIDGE OWNER: LAUDERDALE COUNTY FIPS CODE: 00000 ROAD NAME: LONG HOLE RD. CROSSING: BRANCH LOCATION: 2.3 MI. S. OF SR 19 IDENTIFICATION (16a,b) LATITUDE: Ν 35.74269 DEGREES (17a,b) LONGITUDE: 89.70108 DEGREES w (98a) BORDER BRIDGE STATE CODE: N/A (98b) PERCENT SHARE: N/A (99) BORDER BRIDGE NUMBER: NOT APPLICABLE BRIDGE TYPE AND MATERIAL (43a) MAIN SPAN MATERIAL: STEEL (44a) APPR SPAN MATERIAL: NOT APPLICABLE (45) NUMBER OF MAIN SPANS: 1 (46) NUMBER OF APPROACH SPANS: 0 (107) TYPE OF DECK: WOOD OR TIMBER (108) TYPE OF WEARING SURFACE AND DECK PROTECTION: A) TYPE OF SURFACE: ASPHALT **B) TYPE MEMBRANE:** NONE NONE C) TYPE PROTECTION: — AGE AND SERVICE -(27) YEAR THE BRIDGE WAS BUILT: 1970 (106) YEAR THE BRIDGE WAS REHABILITATED: N/A (42a) SERVICE ON BRIDGE: HIGHWAY (42b) UNDER BRIDGE: WATERWAY (28a) NUMBER OF LANES CARRIED BY BRIDGE: 2 (28b) NUMBER OF LANES UNDER THE BRIDGE: 0 GEOMETRIC DATA -(48) MAXIMUM SPAN LENGTH: 30.8 FT (49) TOTAL BRIDGE LENGTH: 30.8 FT (50a) LEFT SIDEWALK WIDTH: 0.0 FT (50b) RIGHT SIDEWALK WIDTH: 00 FT (51) BRIDGE CURB TO CURB WIDTH: 24.6 FT (52) BRIDGE OUT TO OUT WIDTH: 25.6 FT (32) APPROACH ROADWAY (W/ SHLDS) WIDTH: 22.0 FT (33) BRIDGE MEDIAN: NO MEDIAN (34) BRIDGE SKEW: 27 DEGREES (35) BRIDGE FLARE: **NO FLARE** (520) MIN VERTICAL CLEARANCE OVER RD: NO RESTRICTION (47) MIN HORIZONTAL CLEARANCE ON ROADWAY: 24.3 FT (54a) VERT UNDERCLR: NOT A HIGHWAY OR RAILROAD (54b) MIN VERTICAL UNDERCLEARANCE: NOT APPLICABLE (55a) HORZ UNDERCLR: NOT A HIGHWAY OR RAILROAD (55b) MIN HORZ UNDERCLR ON RIGHT: NOT APPLICABLE (56) MIN HORZ UNDERCLR ON LEFT: NOT APPLICABLE NAVIGATION DATA (38) NAV CONTROL: NO NAVIGATION CONTROL (39) NAVIGATION VERTICAL CLEARANCE: N/A (116) LIFT BRIDGE VERT CLEARANCE: N/A (40) NAVIGATION HORZ CLEARANCE: N/A **PUBLICATION DATE**

19-Mar-20



(112) MEETS NBIS BRIDGE LENGTH:(104) NATIONAL HIGHWAY SYSTEM:(26) FUNCTIONAL CLASS:(101) PARALLEL BRIDGE:(102) TRAFFIC DIR:2-WAY TRA	VEC
(26)FUNCTIONAL CLASS:LOCAL RURAL F(101)PARALLEL BRIDGE:NO PARALLEL BR	YES
(101) PARALLEL BRIDGE: NO PARALLEL BR	DUTE
	-
	IDGE
	FFIC
(103) TEMPORARY BRIDGE: NOT APPLICA	ABLE
(110) NATIONAL TRUCK ROUTE: NOT ON TRUCK NETW	ORK
(37) HISTORICAL CLASS: HISTORICAL SIGNIFICANCE HAS NOT BEEN DETERMINED	
CONDITION RATINGS	
(58) DECK:	6
(59) SUPERSTRUCTURE:	6
(60) SUBSTRUCTURE:	6
(61) STREAM CHANNEL AND CHANNEL PROTECTION:	6
(62) CULVERT CONDITION (IF APPLICABLE):	N
DESIGN LOAD AND WEIGHT POSTING	
(31) DESIGN LOADING: OTHER OR UNKN	
	ONS
	ONS
(70) BRIDGE POSTING CODE:	4
(41) WT POSTING STATUS: WEIGHT POSTED	4
APPRAISAL	
	_
(67) STRUCTURAL EVALUATION:	5
	5
(69) UNDERCLEARANCE RATING:	N
	7
(72) APPROACH ROADWAY ALIGNMENT:	8
	0000
(113) SCOUR CONDITION RATING:	5
RECOMMENDED IMPROVEMENTS	
(75) TYPE OF WORK: BRIDGE REHABILITATION	
(76) LENGTH OF BRIDGE IMPROVEMENT: 30).8 FT
	00.00
(94) BRIDGE IMPROVEMENT COST: \$157,0	
(94) BRIDGE IMPROVEMENT COST: \$157,0	00.00
(94) BRIDGE IMPROVEMENT COST: \$157,0 (95) ROADWAY IMPROVEMENT COST: \$16,0 (96) TOTAL PROJECT COST: \$236,0	00.00
(94) BRIDGE IMPROVEMENT COST: \$157,0 (95) ROADWAY IMPROVEMENT COST: \$16,0	00.00
(94) BRIDGE IMPROVEMENT COST: \$157,0 (95) ROADWAY IMPROVEMENT COST: \$16,0 (96) TOTAL PROJECT COST: \$236,0	00.00 00.00
(94)BRIDGE IMPROVEMENT COST:\$157,0(95)ROADWAY IMPROVEMENT COST:\$16,0(96)TOTAL PROJECT COST:\$236,0(97)YEAR OF IMPROVEMENT COST ESTIMATE:INSPECTION DATES	00.00 00.00
(94)BRIDGE IMPROVEMENT COST:\$157,0(95)ROADWAY IMPROVEMENT COST:\$16,0(96)TOTAL PROJECT COST:\$236,0(97)YEAR OF IMPROVEMENT COST ESTIMATE:INSPECTION DATES	00.00 00.00 2020
(94)BRIDGE IMPROVEMENT COST:\$157,0(95)ROADWAY IMPROVEMENT COST:\$16,0(96)TOTAL PROJECT COST:\$236,0(97)YEAR OF IMPROVEMENT COST ESTIMATE:INSPECTION DATES(90)DATE OF LAST REGULAR INSPECTION:2/6	00.00 00.00 2020 /2020
(94)BRIDGE IMPROVEMENT COST:\$157,0(95)ROADWAY IMPROVEMENT COST:\$16,0(96)TOTAL PROJECT COST:\$236,0(97)YEAR OF IMPROVEMENT COST ESTIMATE:INSPECTION DATES(90)DATE OF LAST REGULAR INSPECTION:2/6(91)REGULAR INSPECTION FREQUENCY (MONTHS):	00.00 00.00 2020 /2020 24
(94) BRIDGE IMPROVEMENT COST: \$157,0 (95) ROADWAY IMPROVEMENT COST: \$16,0 (96) TOTAL PROJECT COST: \$236,0 (97) YEAR OF IMPROVEMENT COST ESTIMATE:	00.00 00.00 2020 /2020 24 N/A

PRODUCED PURSUANT TO PUBLIC RECORDS REQUEST This document is covered by 23 USC §409 and its production pursuant to a public document records request does not waive the provisions of §409

NATIONAL BRIDGE INVENTOR TENNESSEE INVENTORY AND APPRAIS	TN	
BRIDGE ID NUMBER: 490A0400003	COUNTY: LAUDERDALE	
BRIDGE OWNER: LAUDERDALE COUNTY	ROUTE: 0A491	
FIPS CODE: 00000	SPECIAL CASE: 0	
ROAD NAME: LONG HOLE RD.	COUNTY SEQUENCE: 1	
CROSSING: COLD CREEK	LOG MILE: 2.43	
LOCATION: 2.4 MI. S. OF SR 19	SUFFICIENCY RATING: 76.4	
IDENTIFICATION	CLASSIFICATION	
(16a,b) LATITUDE: N 35.74264 DEGREES	(112) MEETS NBIS BRIDGE LENGTH: YES	
(17a,b) LONGITUDE: W 89.69956 DEGREES	(104) NATIONAL HIGHWAY SYSTEM: NOT A NHS ROUTE	
(98a) BORDER BRIDGE STATE CODE: N/A	(26) FUNCTIONAL CLASS: LOCAL RURAL ROAD	
(98b) PERCENT SHARE: N/A	(101) PARALLEL BRIDGE: NO PARALLEL BRIDGE	
(99) BORDER BRIDGE NUMBER: NOT APPLICABLE	(102) TRAFFIC DIR: 2-WAY TRAFFIC	
BRIDGE TYPE AND MATERIAL	(103) TEMPORARY BRIDGE: NOT APPLICABLE	
(43a) MAIN SPAN MATERIAL: PRESTRESSED CONCRETE CONTINUOUS	(110) NATIONAL TRUCK ROUTE: NOT ON TRUCK NETWORK (37) HISTORICAL CLASS: BRIDGE IS NOT ELIGIBLE FOR THE NATIONAL REGISTER	
(44a) APPR SPAN MATERIAL: NOT APPLICABLE		
(45) NUMBER OF MAIN SPANS: 3	(58) DECK: 6	
(46) NUMBER OF APPROACH SPANS: 0	(59) SUPERSTRUCTURE: 7	
(107) TYPE OF DECK: CONCRETE PRECAST PANELS	(60) SUBSTRUCTURE: 6	
	(61) STREAM CHANNEL AND CHANNEL PROTECTION: 6	
A) TYPE OF SURFACE: MONOLITHIC CONCRETE B) TYPE MEMBRANE: NONE	(62) CULVERT CONDITION (IF APPLICABLE):	
C) TYPE PROTECTION: EPOXY COATED REINFORCING	DESIGN LOAD AND WEIGHT POSTING	
-	(31) DESIGN LOADING: OTHER OR UNKNOWN	
AGE AND SERVICE	WEIGHT POSTING (2 AXLE VEHICLES): ALL LEGAL LOADS	
(27) YEAR THE BRIDGE WAS BUILT: 1999	WEIGHT POSTING (3 OR MORE AXLES): ALL LEGAL LOADS	
(106) YEAR THE BRIDGE WAS REHABILITATED: N/A	(70) BRIDGE POSTING CODE: 5	
(42a) SERVICE ON BRIDGE:HIGHWAY(42b) UNDER BRIDGE:WATERWAY	(41) WT POSTING STATUS: OPEN	
(28a) NUMBER OF LANES CARRIED BY BRIDGE: 2	APPRAISAL	
(28b) NUMBER OF LANES UNDER THE BRIDGE: 0	(67) STRUCTURAL EVALUATION: 5	
	(68) DECK GEOMETRY: 4	
(48) MAXIMUM SPAN LENGTH: 56.1 FT	(69) UNDERCLEARANCE RATING: N	
(49) TOTAL BRIDGE LENGTH: 169.9 FT	(71) WATERWAY ADEQUACY: 7	
(50a) LEFT SIDEWALK WIDTH: 0.0 FT	(72) APPROACH ROADWAY ALIGNMENT: 6	
(50b) RIGHT SIDEWALK WIDTH: 0.0 FT	(36) TRAFFIC SAFETY FEATURES: 0000	
(51) BRIDGE CURB TO CURB WIDTH: 23.6 FT	(113) SCOUR CONDITION RATING: 5	
(52) BRIDGE OUT TO OUT WIDTH: 25.9 FT	RECOMMENDED IMPROVEMENTS	
(32) APPROACH ROADWAY (W/ SHLDS) WIDTH: 24.0 FT	(75) TYPE OF WORK: NOT APPLICABLE	
(33) BRIDGE MEDIAN: NO MEDIAN	(76) LENGTH OF BRIDGE IMPROVEMENT: N/A	
(34) BRIDGE SKEW: 0 DEGREES	(94) BRIDGE IMPROVEMENT COST:	
(35) BRIDGE FLARE: NO FLARE	(95) ROADWAY IMPROVEMENT COST:	
(520) MIN VERTICAL CLEARANCE OVER RD: NO RESTRICTION	(96) TOTAL PROJECT COST:	
(47) MIN HORIZONTAL CLEARANCE ON ROADWAY: 23.6 FT	(97) YEAR OF IMPROVEMENT COST ESTIMATE:	
(54a) VERT UNDERCLR: NOT A HIGHWAY OR RAILROAD	INSPECTION DATES	
(54b) MIN VERTICAL UNDERCLEARANCE: NOT APPLICABLE	(90) DATE OF LAST REGULAR INSPECTION: 2/13/2020	
(55a) HORZ UNDERCLR: NOT A HIGHWAY OR RAILROAD	(91) REGULAR INSPECTION FREQUENCY (MONTHS): 24	
(55b) MIN HORZ UNDERCLR ON RIGHT: NOT APPLICABLE	(93b) DATE OF LAST UNDERWATER INSP (MO/YR): 06/2015	
(56) MIN HORZ UNDERCLR ON LEFT: NOT APPLICABLE	(92b) UNDERWATER INSP FREQUENCY (MONTHS):Y60(93c) DATE OF SPECIAL INSPECTION (MO/YR):N/A	
(38) NAV CONTROL: NO NAVIGATION CONTROL	(92c) SPECIAL INSP FREQUENCY (MONTHS): N	
(39) NAVIGATION VERTICAL CLEARANCE: N/A		
(116) LIFT BRIDGE VERT CLEARANCE: N/A	PRODUCED PURSUANT TO	
(40) NAVIGATION HORZ CLEARANCE: N/A	PUBLIC RECORDS REQUEST	
	This document is covered by 23 USC §409 and its production pursuant to a public	
PUBLICATION DATE	document records request does not	

r-20

NATIONAL BRIDGE INVENTOR TENNESSEE INVENTORY AND APPRAIS		
BRIDGE ID NUMBER: 490A4980003	COUNTY: LAUDERDALE	
BRIDGE OWNER: LAUDERDALE COUNTY	ROUTE: 0A498	
FIPS CODE: 00000	SPECIAL CASE: 0	
ROAD NAME: DOCTOR HALL RD.	COUNTY SEQUENCE: 1	
CROSSING: BRANCH	LOG MILE: 2.01	
LOCATION: 1 MI. S. OF DYER CO.	SUFFICIENCY RATING: 96.0	
IDENTIFICATION	CLASSIFICATION	
(16a,b) LATITUDE: N 35.93247 DEGREES	(112) MEETS NBIS BRIDGE LENGTH: YES	
(17a,b) LONGITUDE: W 89.45867 DEGREES	(104) NATIONAL HIGHWAY SYSTEM: NOT A NHS ROUTE	
(98a) BORDER BRIDGE STATE CODE: N/A	(26) FUNCTIONAL CLASS: LOCAL RURAL ROAD	
(98b) PERCENT SHARE: N/A	(101) PARALLEL BRIDGE: NO PARALLEL BRIDGE	
(99) BORDER BRIDGE NUMBER: NOT APPLICABLE	(102) TRAFFIC DIR: 2-WAY TRAFFIC	
	(103) TEMPORARY BRIDGE: NOT APPLICABLE	
BRIDGE TYPE AND MATERIAL	(110) NATIONAL TRUCK ROUTE: NOT ON TRUCK NETWORK	
(43a) MAIN SPAN MATERIAL: CONCRETE CONTINUOUS	(37) HISTORICAL CLASS: HISTORICAL SIGNIFICANCE HAS	
(44a) APPR SPAN MATERIAL: NOT APPLICABLE	NOT BEEN DETERMINED	
(45) NUMBER OF MAIN SPANS: 2	CONDITION RATINGS	
(46) NUMBER OF APPROACH SPANS: 0	(58) DECK: N	
(107) TYPE OF DECK: CONCRETE PRECAST PANELS	(59) SUPERSTRUCTURE: N	
(108) TYPE OF WEARING SURFACE AND DECK PROTECTION:	(60) SUBSTRUCTURE: N	
A) TYPE OF SURFACE: MONOLITHIC CONCRETE	ETE (61) STREAM CHANNEL AND CHANNEL PROTECTION: 7	
B) TYPE MEMBRANE: NONE	(62) CULVERT CONDITION (IF APPLICABLE): 7	
C) TYPE PROTECTION: NONE	DESIGN LOAD AND WEIGHT POSTING	
AGE AND SERVICE	(31) DESIGN LOADING: HS-20-44	
(27) YEAR THE BRIDGE WAS BUILT: 1986	WEIGHT POSTING (2 AXLE VEHICLES): ALL LEGAL LOADS	
(106) YEAR THE BRIDGE WAS BOILT. (106) YEAR THE BRIDGE WAS BOILT. (106) YEAR THE BRIDGE WAS REHABILITATED: N/A	WEIGHT POSTING (3 OR MORE AXLES): ALL LEGAL LOADS	
(42a) SERVICE ON BRIDGE: HIGHWAY	(70) BRIDGE POSTING CODE: 5	
(42b) UNDER BRIDGE: WATERWAY	(41) WT POSTING STATUS: OPEN	
(28a) NUMBER OF LANES CARRIED BY BRIDGE: 2	APPRAISAL	
(28b) NUMBER OF LANES UNDER THE BRIDGE: 0	(67) STRUCTURAL EVALUATION: 7	
GEOMETRIC DATA	(68) DECK GEOMETRY: 5	
(48) MAXIMUM SPAN LENGTH: 12.1 FT	(69) UNDERCLEARANCE RATING: N	
(49) TOTAL BRIDGE LENGTH: 26.9 FT	(71) WATERWAY ADEQUACY: 6	
(50a) LEFT SIDEWALK WIDTH: 0.0 FT	(72) APPROACH ROADWAY ALIGNMENT: 8	
(50b) RIGHT SIDEWALK WIDTH: 0.0 FT	(36) TRAFFIC SAFETY FEATURES: 0000	
(51) BRIDGE CURB TO CURB WIDTH: 22 FT	(113) SCOUR CONDITION RATING: 8	
(52) BRIDGE OUT TO OUT WIDTH: 25.6 FT	RECOMMENDED IMPROVEMENTS	
(32) APPROACH ROADWAY (W/ SHLDS) WIDTH: 25.9 FT	(75) TYPE OF WORK: NOT APPLICABLE	
(33) BRIDGE MEDIAN: NO MEDIAN	(76) LENGTH OF BRIDGE IMPROVEMENT: N/A	
(34) BRIDGE SKEW: 15 DEGREES	(94) BRIDGE IMPROVEMENT COST:	
(35) BRIDGE FLARE: NO FLARE	(95) ROADWAY IMPROVEMENT COST:	
(520) MIN VERTICAL CLEARANCE OVER RD: NO RESTRICTION	(96) TOTAL PROJECT COST:	
(47) MIN HORIZONTAL CLEARANCE ON ROADWAY: 22.0 FT	(97) YEAR OF IMPROVEMENT COST ESTIMATE:	
(54a) VERT UNDERCLR: NOT A HIGHWAY OR RAILROAD	INSPECTION DATES	
(54b) MIN VERTICAL UNDERCLEARANCE: NOT APPLICABLE	(90) DATE OF LAST REGULAR INSPECTION: 1/9/2020	
(55a) HORZ UNDERCLR: NOT A HIGHWAY OR RAILROAD	(91) REGULAR INSPECTION FREQUENCY (MONTHS): 24	
(55b) MIN HORZ UNDERCLR ON RIGHT: NOT APPLICABLE	(93b) DATE OF LAST UNDERWATER INSP (MO/YR): N/A	
(56) MIN HORZ UNDERCLR ON LEFT: NOT APPLICABLE	(92b) UNDERWATER INSP FREQUENCY (MONTHS): N	
NAVIGATION DATA	(93c) DATE OF SPECIAL INSPECTION (MO/YR): N/A	
(38) NAV CONTROL: NO NAVIGATION CONTROL	(92c) SPECIAL INSP FREQUENCY (MONTHS): N	
(39) NAVIGATION VERTICAL CLEARANCE: N/A	PRODUCED PURSUANT TO	
(116) LIFT BRIDGE VERT CLEARANCE: N/A	PUBLIC RECORDS REQUEST	
(40) NAVIGATION HORZ CLEARANCE: N/A	This document is covered by 23 USC §409	
	and its production pursuant to a public	

09 and its production pursuant to a public document records request does not waive the provisions of §409

NATIONAL BRIDGE INVENTOR TENNESSEE INVENTORY AND APPRAIS	TX	
BRIDGE ID NUMBER: 490A1480003	COUNTY: LAUDERDALE	
BRIDGE OWNER: LAUDERDALE COUNTY	ROUTE: 0A499	
FIPS CODE: 00000	SPECIAL CASE: 0	
ROAD NAME: POPLAR GROVE RD.	COUNTY SEQUENCE: 1	
CROSSING: CHAMBERS BRANCH	LOG MILE: 5.08	
LOCATION: 1 MI. W. OF SR3	SUFFICIENCY RATING: 85.3	
IDENTIFICATION		
(16a,b) LATITUDE: N 35.93358 DEGREES	(112) MEETS NBIS BRIDGE LENGTH: YES	
(17a,b) LONGITUDE: W 89.42275 DEGREES	(104) NATIONAL HIGHWAY SYSTEM: NOT A NHS ROUTE	
(98a) BORDER BRIDGE STATE CODE: N/A	(26) FUNCTIONAL CLASS: LOCAL RURAL ROAD	
(98b) PERCENT SHARE: N/A	(101) PARALLEL BRIDGE: NO PARALLEL BRIDGE	
(99) BORDER BRIDGE NUMBER: NOT APPLICABLE	(102) TRAFFIC DIR: 2-WAY TRAFFIC	
BRIDGE TYPE AND MATERIAL	(103) TEMPORARY BRIDGE: NOT APPLICABLE	
(43a) MAIN SPAN MATERIAL: PRESTRESSED CONCRETE	(110) NATIONAL TRUCK ROUTE: NOT ON TRUCK NETWORK	
CONTINUOUS	(37) HISTORICAL CLASS: HISTORICAL SIGNIFICANCE HAS NOT BEEN DETERMINED	
(44a) APPR SPAN MATERIAL: NOT APPLICABLE		
(45) NUMBER OF MAIN SPANS: 3	(58) DECK: 7	
(46) NUMBER OF APPROACH SPANS: 0	(59) SUPERSTRUCTURE: 7	
(107) TYPE OF DECK: CONCRETE PRECAST PANELS	(60) SUBSTRUCTURE: 7	
(108) TYPE OF WEARING SURFACE AND DECK PROTECTION:	(61) STREAM CHANNEL AND CHANNEL PROTECTION: 5	
A) TYPE OF SURFACE: MONOLITHIC CONCRETE	(62) CULVERT CONDITION (IF APPLICABLE):	
B) TYPE MEMBRANE: NONE	— DESIGN LOAD AND WEIGHT POSTING —	
C) TYPE PROTECTION: NONE	(31) DESIGN LOADING: HS-20-44	
AGE AND SERVICE	WEIGHT POSTING (2 AXLE VEHICLES): ALL LEGAL LOADS	
(27) YEAR THE BRIDGE WAS BUILT: 1986	WEIGHT POSTING (2 AXLE VEHICLES): ALL LEGAL LOADS WEIGHT POSTING (3 OR MORE AXLES): ALL LEGAL LOADS	
(106) YEAR THE BRIDGE WAS REHABILITATED: N/A	(70) BRIDGE POSTING CODE: 5	
(42a) SERVICE ON BRIDGE: HIGHWAY	(41) WT POSTING STATUS: OPEN	
(42b) UNDER BRIDGE: WATERWAY		
(28a) NUMBER OF LANES CARRIED BY BRIDGE: 2		
(28b) NUMBER OF LANES UNDER THE BRIDGE: 0	(67) STRUCTURAL EVALUATION:6(68) DECK GEOMETRY:6	
GEOMETRIC DATA	(69) UNDERCLEARANCE RATING: N	
(48) MAXIMUM SPAN LENGTH: 34.1 FT	(71) WATERWAY ADEQUACY: 6	
(49) TOTAL BRIDGE LENGTH: 100.1 FT	(72) APPROACH ROADWAY ALIGNMENT: 8	
(50a) LEFT SIDEWALK WIDTH: 0.0 FT	(36) TRAFFIC SAFETY FEATURES: 1000	
(50b) RIGHT SIDEWALK WIDTH: 0.0 FT	(113) SCOUR CONDITION RATING: 8	
(51) BRIDGE CURB TO CURB WIDTH: 27.9 FT		
(52) BRIDGE OUT TO OUT WIDTH: 30.2 FT	(75) TYPE OF WORK: NOT APPLICABLE	
(32) APPROACH ROADWAY (W/ SHLDS) WIDTH: 30.8 FT	(75) LENGTH OF BRIDGE IMPROVEMENT: N/A	
(33) BRIDGE MEDIAN: NO MEDIAN	(94) BRIDGE IMPROVEMENT COST:	
(34) BRIDGE SKEW: 0 DEGREES	(95) ROADWAY IMPROVEMENT COST:	
(35) BRIDGE FLARE: NO FLARE	(96) TOTAL PROJECT COST:	
(520) MIN VERTICAL CLEARANCE OVER RD: NO RESTRICTION	(97) YEAR OF IMPROVEMENT COST ESTIMATE:	
(47) MIN HORIZONTAL CLEARANCE ON ROADWAY: 27.9 FT		
(54a) VERT UNDERCLR: NOT A HIGHWAY OR RAILROAD (54b) MIN VERTICAL UNDERCLEARANCE: NOT APPLICABLE	(90) DATE OF LAST REGULAR INSPECTION: 1/9/2020	
(55a) HORZ UNDERCLR: NOT A HIGHWAY OR RAILROAD	(91) REGULAR INSPECTION FREQUENCY (MONTHS): 24	
(55b) MIN HORZ UNDERCLR ON RIGHT: NOT A PIPLICABLE	(93b) DATE OF LAST UNDERWATER INSP (MO/YR): N/A	
(56) MIN HORZ UNDERCLR ON LEFT: NOT APPLICABLE	(92b) UNDERWATER INSP FREQUENCY (MONTHS):	
	(93c) DATE OF SPECIAL INSPECTION (MO/YR): N/A	
(38) NAV CONTROL: NO NAVIGATION CONTROL	(92c) SPECIAL INSP_FREQUENCY (MONTHS):	
(39) NAVIGATION VERTICAL CLEARANCE: N/A		
(116) LIFT BRIDGE VERT CLEARANCE: N/A	PRODUCED PURSUANT TO	
(40) NAVIGATION HORZ CLEARANCE: N/A	PUBLIC RECORDS REQUEST This document is covered by 23 USC §409	
PUBLICATION DATE	and its production pursuant to a public	

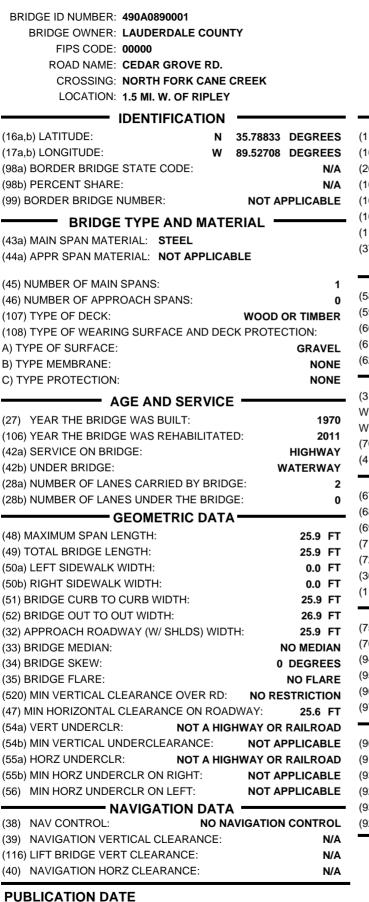
This document is covered by 23 USC §40 and its production pursuant to a public document records request does not waive the provisions of §409

NATIONAL BRIDGE INVENTOR TENNESSEE INVENTORY AND APPRAIS	TN
BRIDGE ID NUMBER: 490A0830003 BRIDGE OWNER: LAUDERDALE COUNTY FIPS CODE: 00000 ROAD NAME: COFFEE SHOP RD. CROSSING: DRAINAGE DITCH LOCATION: NEAR SR209 JCT.	COUNTY: LAUDERDALE ROUTE: 0A510 SPECIAL CASE: 0 COUNTY SEQUENCE: 1 LOG MILE: 0.80 SUFFICIENCY RATING: 86.2
IDENTIFICATION	
N35.77239DEGREES(16a,b) LATITUDE:W89.51508DEGREES(17a,b) LONGITUDE:W89.51508DEGREES(98a) BORDER BRIDGE STATE CODE:N/A(98b) PERCENT SHARE:N/A(99) BORDER BRIDGE NUMBER:NOT APPLICABLEBRIDGE TYPE AND MATERIAL(43a) MAIN SPAN MATERIAL:CONCRETE CONTINUOUS(44a) APPR SPAN MATERIAL:NOT APPLICABLE	(112) MEETS NBIS BRIDGE LENGTH: YES (104) NATIONAL HIGHWAY SYSTEM: NOT A NHS ROUTE (26) FUNCTIONAL CLASS: LOCAL CITY STREET (101) PARALLEL BRIDGE: NO PARALLEL BRIDGE (102) TRAFFIC DIR: 2-WAY TRAFFIC (103) TEMPORARY BRIDGE: NOT A PPLICABLE (110) NATIONAL TRUCK ROUTE: NOT ON TRUCK NETWORK (37) HISTORICAL CLASS: HISTORICAL SIGNIFICANCE HAS NOT BEEN DETERMINED CONDITION RATINGS
(45) NUMBER OF MAIN SPANS: 2	
(46) NUMBER OF APPROACH SPANS: 0 (107) TYPE OF DECK: CONCRETE CAST-IN-PLACE (108) TYPE OF WEARING SURFACE AND DECK PROTECTION: A) TYPE OF SURFACE: A) TYPE OF SURFACE: ASPHALT	(58) DECK:N(59) SUPERSTRUCTURE:N(60) SUBSTRUCTURE:N(61) STREAM CHANNEL AND CHANNEL PROTECTION:6(62) CULVERT CONDITION (IF APPLICABLE):6
B) TYPE MEMBRANE: NONE	DESIGN LOAD AND WEIGHT POSTING
C) TYPE PROTECTION: NONE	
AGE AND SERVICE	(31) DESIGN LOADING: HS-20-44 WEIGHT POSTING (2 AXLE VEHICLES): ALL LEGAL LOADS
(27) YEAR THE BRIDGE WAS BUILT: 1984	WEIGHT POSTING (2 AXEE VEHICLES): ALL LEGAL LOADS WEIGHT POSTING (3 OR MORE AXLES): ALL LEGAL LOADS
(106) YEAR THE BRIDGE WAS REHABILITATED: N/A	(70) BRIDGE POSTING CODE: 5
(42a) SERVICE ON BRIDGE: HIGHWAY	(41) WT POSTING STATUS: OPEN
(42b) UNDER BRIDGE: WATERWAY	APPRAISAL
(28a) NUMBER OF LANES CARRIED BY BRIDGE: 2	(67) STRUCTURAL EVALUATION: 6
(28b) NUMBER OF LANES UNDER THE BRIDGE: 0	(68) DECK GEOMETRY: 5
GEOMETRIC DATA	(69) UNDERCLEARANCE RATING:
(48) MAXIMUM SPAN LENGTH: 9.8 FT	(71) WATERWAY ADEQUACY: 6
(49) TOTAL BRIDGE LENGTH: 22.0 FT	(72) APPROACH ROADWAY ALIGNMENT: 8
(50a) LEFT SIDEWALK WIDTH: 0.0 FT (50b) RIGHT SIDEWALK WIDTH: 0.0 FT	(36) TRAFFIC SAFETY FEATURES: 0000
(51) BRIDGE CURB TO CURB WIDTH: 24 FT	(113) SCOUR CONDITION RATING: 8
(52) BRIDGE OUT TO OUT WIDTH: 27.6 FT	RECOMMENDED IMPROVEMENTS
(32) APPROACH ROADWAY (W/ SHLDS) WIDTH: 24.9 FT	(75) TYPE OF WORK: NOT APPLICABLE
(33) BRIDGE MEDIAN: NO MEDIAN	(76) LENGTH OF BRIDGE IMPROVEMENT: N/A
(34) BRIDGE SKEW: 0 DEGREES	(94) BRIDGE IMPROVEMENT COST:
(35) BRIDGE FLARE: NO FLARE	(95) ROADWAY IMPROVEMENT COST:
(520) MIN VERTICAL CLEARANCE OVER RD: NO RESTRICTION	(96) TOTAL PROJECT COST:
(47) MIN HORIZONTAL CLEARANCE ON ROADWAY: 24.0 FT	
(54a) VERT UNDERCLR: NOT A HIGHWAY OR RAILROAD	
	(90) DATE OF LAST REGULAR INSPECTION: 1/13/2020
(55a) HORZ UNDERCLR: NOT A HIGHWAY OR RAILROAD (55b) MIN HORZ UNDERCLR ON RIGHT: NOT APPLICABLE	(91) REGULAR INSPECTION FREQUENCY (MONTHS): 24 (93b) DATE OF LAST UNDERWATER INSP (MO/YR): N/A
(56) MIN HORZ UNDERCLR ON LEFT: NOT APPLICABLE	(92b) UNDERWATER INSP FREQUENCY (MONTHS):
(38) NAV CONTROL: NO NAVIGATION CONTROL	(92c) SPECIAL INSP_FREQUENCY (MONTHS): N
(39) NAVIGATION VERTICAL CLEARANCE: N/A	
(116) LIFT BRIDGE VERT CLEARANCE: N/A	PRODUCED PURSUANT TO BUBLIC DECORDS DECUEST
(40) NAVIGATION HORZ CLEARANCE: N/A	PUBLIC RECORDS REQUEST This document is covered by 23 USC §409
PUBLICATION DATE	and its production pursuant to a public

and its production pursuant to a publ document records request does not waive the provisions of §409

NATIONAL BRIDGE INVENTO TENNESSEE INVENTORY AND APPRA	TN
BRIDGE ID NUMBER: 490A0830005	COUNTY: LAUDERDALE
BRIDGE OWNER: LAUDERDALE COUNTY	ROUTE: 0A510
FIPS CODE: 00000	SPECIAL CASE: 0
ROAD NAME: COFFEE SHOP RD.	COUNTY SEQUENCE: 1
CROSSING: NELSON CREEK	LOG MILE: 0.97
LOCATION: NEAR SR209 JCT.	SUFFICIENCY RATING: 48.4
(16a,b) LATITUDE: N 35.77106 DEGREES	
(17a,b) LONGITUDE: W 89.51311 DEGREES	
(98a) BORDER BRIDGE STATE CODE: N/A	
(99) BORDER BRIDGE NUMBER: NOT APPLICABLE	
BRIDGE TYPE AND MATERIAL	(103) TEMPORARY BRIDGE: NOT APPLICABLE
(43a) MAIN SPAN MATERIAL: STEEL CONTINUOUS	(110) NATIONAL TRUCK ROUTE: NOT ON TRUCK NETWORK
(44a) APPR SPAN MATERIAL: NOT APPLICABLE	(37) HISTORICAL CLASS: HISTORICAL SIGNIFICANCE HAS NOT BEEN DETERMINED
(45) NUMBER OF MAIN SPANS:	CONDITION RATINGS
(46) NUMBER OF APPROACH SPANS:	(58) DECK: 5
(107) TYPE OF DECK: WOOD OR TIMBER	
(108) TYPE OF WEARING SURFACE AND DECK PROTECTION:	(60) SUBSTRUCTURE: 5
A) TYPE OF SURFACE: ASPHALT	
B) TYPE MEMBRANE: NONE	
C) TYPE PROTECTION: NONE	-
AGE AND SERVICE	(31) DESIGN LOADING: OTHER OR UNKNOWN
(27) YEAR THE BRIDGE WAS BUILT: 1975	WEIGHT POSTING (2 AXLE VEHICLES): 10 TONS
(106) YEAR THE BRIDGE WAS REHABILITATED: N/A	WEIGHT POSTING (3 OR MORE AXLES): 16 TONS
(42a) SERVICE ON BRIDGE: HIGHWAY	(70) BRIDGE POSTING CODE: 4
(42b) UNDER BRIDGE: WATERWAY	(41) WT POSTING STATUS: WEIGHT POSTED
(28a) NUMBER OF LANES CARRIED BY BRIDGE:	2 APPRAISAL
(28b) NUMBER OF LANES UNDER THE BRIDGE:	(67) STRUCTURAL EVALUATION: 4
GEOMETRIC DATA	(68) DECK GEOMETRY: 5
(48) MAXIMUM SPAN LENGTH: 24.9 F1	(69) UNDERCLEARANCE RATING: N
(49) TOTAL BRIDGE LENGTH: 41.0 FT	(71) WATERWAY ADEQUACY: 6
(50a) LEFT SIDEWALK WIDTH: 0.0 FT	(72) APPROACH ROADWAY ALIGNMENT: 8
(50b) RIGHT SIDEWALK WIDTH: 0.0 FT	(36) TRAFFIC SAFETY FEATURES: 0000
(51) BRIDGE CURB TO CURB WIDTH: 24.9 FT	(113) SCOUR CONDITION RATING: 5
(52) BRIDGE OUT TO OUT WIDTH: 26.2 F1	BECOMMENDED IMPROVEMENTS
(32) APPROACH ROADWAY (W/ SHLDS) WIDTH: 27.9 F1	
(33) BRIDGE MEDIAN: NO MEDIAN	
(34) BRIDGE SKEW: 0 DEGREES	
(35) BRIDGE FLARE: NO FLARE	
(520) MIN VERTICAL CLEARANCE OVER RD: NO RESTRICTION	
(47) MIN HORIZONTAL CLEARANCE ON ROADWAY: 24.6 FT	
(54a) VERT UNDERCLR: NOT A HIGHWAY OR RAILROAD	
(54b) MIN VERTICAL UNDERCLEARANCE: NOT A HIGHWAT OR RAILROAL	
(55a) HORZ UNDERCLR: NOT A HIGHWAY OR RAILROAD	
(55b) MIN HORZ UNDERCLR ON RIGHT: NOT A PUBLICABLE	
(56) MIN HORZ UNDERCLR ON LEFT: NOT APPLICABLE	
· · ·	
(38) NAV CONTROL: NO NAVIGATION CONTROL	
(39) NAVIGATION VERTICAL CLEARANCE: N/A	
(116) LIFT BRIDGE VERT CLEARANCE: N/A	PRODUCED PURSUANT TO
(40) NAVIGATION HORZ CLEARANCE: N/A	PUBLIC RECORDS REQUEST
	This document is covered by 25 USC §409
PUBLICATION DATE	and its production pursuant to a public

)9 and its production pursuant to a public document records request does not waive the provisions of §409





COUNTY: LAUDERDALE ROUTE: 0A515

SPECIAL CASE: 0

COUNTY SEQUENCE: 1

LOG MILE: 0.61

SUFFICIENCY RATING: 74.8

- CLASSIFICATION

(112) MEETS NBIS BRIDGE LENGTH:YES(104) NATIONAL HIGHWAY SYSTEM:NOT A NHS ROUTE(26) FUNCTIONAL CLASS:LOCAL RURAL ROAD(101) PARALLEL BRIDGE:NO PARALLEL BRIDGE(102) TRAFFIC DIR:2-WAY TRAFFIC(103) TEMPORARY BRIDGE:NOT A PPLICABLE(110) NATIONAL TRUCK ROUTE:NOT ON TRUCK NETWORK(37) HISTORICAL CLASS:HISTORICAL SIGNIFICANCE HAS NOT BEEN DETERMINED	
	•
	6
(59) SUPERSTRUCTURE:	6
(60) SUBSTRUCTURE:	6
(61) STREAM CHANNEL AND CHANNEL PROTECTION:	6 N
(62) CULVERT CONDITION (IF APPLICABLE):	
DESIGN LOAD AND WEIGHT POSTING	-
	UNKNOWN
WEIGHT POSTING (2 AXLE VEHICLES):	10 TONS
WEIGHT POSTING (3 OR MORE AXLES):	18 TONS
(70) BRIDGE POSTING CODE:	4
(41) WT POSTING STATUS: WEIGHT POSTED	
APPRAISAL	
(67) STRUCTURAL EVALUATION:	5
	6
(69) UNDERCLEARANCE RATING:	N
	6
(72) APPROACH ROADWAY ALIGNMENT:	6
(36) TRAFFIC SAFETY FEATURES:	0000
(113) SCOUR CONDITION RATING:	5
RECOMMENDED IMPROVEMENTS	
(75) TYPE OF WORK: BRIDGE REHABILITATION	
(76) LENGTH OF BRIDGE IMPROVEMENT:	25.9 FT
(94) BRIDGE IMPROVEMENT COST:	\$120,000.00
(95) ROADWAY IMPROVEMENT COST:	\$13,000.00
(96) TOTAL PROJECT COST:	\$181,000.00
(97) YEAR OF IMPROVEMENT COST ESTIMATE:	2020
INSPECTION DATES	
(90) DATE OF LAST REGULAR INSPECTION:	1/15/2020
(91) REGULAR INSPECTION FREQUENCY (MONTHS):	24
(93b) DATE OF LAST UNDERWATER INSP (MO/YR):	N/A
(92b) UNDERWATER INSP FREQUENCY (MONTHS):	Ν
(93c) DATE OF SPECIAL INSPECTION (MO/YR):	N/A
(92c) SPECIAL INSP FREQUENCY (MONTHS):	Ν

PRODUCED PURSUANT TO PUBLIC RECORDS REQUEST This document is covered by 23 USC §409 and its production pursuant to a public document records request does not waive the provisions of §409

19-Mar-20

NATIONAL BRIDGE INVENTOR TENNESSEE INVENTORY AND APPRAIS	TN	
BRIDGE ID NUMBER: 49S81280001		
	COUNTY: LAUDERDALE	
BRIDGE OWNER: LAUDERDALE COUNTY FIPS CODE: 00000	ROUTE: 0A521 SPECIAL CASE: 0	
ROAD NAME: ASBURY-GLIMP RD.	COUNTY SEQUENCE: 1	
CROSSING: BRANCH	LOG MILE: 1.69	
LOCATION: 5 MI. W. OF RIPLEY	SUFFICIENCY RATING: 97.4	
	CLASSIFICATION	
(16a,b) LATITUDE: N 35.73497 DEGREES (17a,b) LONGITUDE: W 89.59872 DEGREES	(112) MEETS NBIS BRIDGE LENGTH:YES(104) NATIONAL HIGHWAY SYSTEM:NOT A NHS ROUTE	
(98a) BORDER BRIDGE STATE CODE: N/A	(26) FUNCTIONAL CLASS: LOCAL RURAL ROAD	
(98b) PERCENT SHARE: N/A	(101) PARALLEL BRIDGE: NO PARALLEL BRIDGE	
(99) BORDER BRIDGE NUMBER: NOT APPLICABLE	(102) TRAFFIC DIR: 2-WAY TRAFFIC	
	(103) TEMPORARY BRIDGE: NOT APPLICABLE	
BRIDGE TYPE AND MATERIAL	(110) NATIONAL TRUCK ROUTE: NOT ON TRUCK NETWORK	
(43a) MAIN SPAN MATERIAL: CONCRETE CONTINUOUS (44a) APPR SPAN MATERIAL: NOT APPLICABLE	IN MATERIAL: CONCRETE CONTINUOUS	
(45) NUMBER OF MAIN SPANS: 2 (46) NUMBER OF APPROACH SPANS: 0	(58) DECK: N	
(107) TYPE OF DECK: NOT APPLICABLE	(59) SUPERSTRUCTURE: N	
(108) TYPE OF WEARING SURFACE AND DECK PROTECTION:	(60) SUBSTRUCTURE: N	
A) TYPE OF SURFACE: NOT APPLICABLE	(61) STREAM CHANNEL AND CHANNEL PROTECTION: 6	
B) TYPE MEMBRANE: NOT APPLICABLE	(62) CULVERT CONDITION (IF APPLICABLE): 6	
C) TYPE PROTECTION: NOT APPLICABLE	DESIGN LOAD AND WEIGHT POSTING	
,	(31) DESIGN LOADING: OTHER OR UNKNOWN	
	WEIGHT POSTING (2 AXLE VEHICLES): ALL LEGAL LOADS	
(27) YEAR THE BRIDGE WAS BUILT: 1960	WEIGHT POSTING (3 OR MORE AXLES): ALL LEGAL LOADS	
(106) YEAR THE BRIDGE WAS REHABILITATED: N/A (42a) SERVICE ON BRIDGE: HIGHWAY	(70) BRIDGE POSTING CODE: 5	
(42b) UNDER BRIDGE: WATERWAY	(41) WT POSTING STATUS: OPEN	
(28a) NUMBER OF LANES CARRIED BY BRIDGE: 2	APPRAISAL	
(28b) NUMBER OF LANES UNDER THE BRIDGE: 0	(67) STRUCTURAL EVALUATION: 6	
	(68) DECK GEOMETRY: N	
(48) MAXIMUM SPAN LENGTH: 12.1 FT	(69) UNDERCLEARANCE RATING: N	
(49) TOTAL BRIDGE LENGTH: 26.9 FT	(71) WATERWAY ADEQUACY: 6	
(50a) LEFT SIDEWALK WIDTH: 0.0 FT	(72) APPROACH ROADWAY ALIGNMENT: 8	
(50b) RIGHT SIDEWALK WIDTH: 0.0 FT	(36) TRAFFIC SAFETY FEATURES: 1011	
(51) BRIDGE CURB TO CURB WIDTH: UNDER FILL	(113) SCOUR CONDITION RATING: 8	
(52) BRIDGE OUT TO OUT WIDTH: UNDER FILL	RECOMMENDED IMPROVEMENTS	
(32) APPROACH ROADWAY (W/ SHLDS) WIDTH: 25.9 FT	(75) TYPE OF WORK: NOT APPLICABLE	
(33) BRIDGE MEDIAN: NO MEDIAN	(76) LENGTH OF BRIDGE IMPROVEMENT: N/A	
(34) BRIDGE SKEW: 0 DEGREES	(94) BRIDGE IMPROVEMENT COST:	
(35) BRIDGE FLARE: NO FLARE	(95) ROADWAY IMPROVEMENT COST:	
(520) MIN VERTICAL CLEARANCE OVER RD: NO RESTRICTION	(96) TOTAL PROJECT COST:	
(47) MIN HORIZONTAL CLEARANCE ON ROADWAY: 25.9 FT	(97) YEAR OF IMPROVEMENT COST ESTIMATE:	
(54a) VERT UNDERCLR: NOT A HIGHWAY OR RAILROAD	INSPECTION DATES	
(54b) MIN VERTICAL UNDERCLEARANCE: NOT APPLICABLE	(90) DATE OF LAST REGULAR INSPECTION: 1/16/2020	
(55a) HORZ UNDERCLR: NOT A HIGHWAY OR RAILROAD	(91) REGULAR INSPECTION FREQUENCY (MONTHS): 24	
(55b) MIN HORZ UNDERCLR ON RIGHT: NOT APPLICABLE	(93b) DATE OF LAST UNDERWATER INSP (MO/YR): N/A	
(56) MIN HORZ UNDERCLR ON LEFT: NOT APPLICABLE	(92b) UNDERWATER INSP FREQUENCY (MONTHS): N	
	(93c) DATE OF SPECIAL INSPECTION (MO/YR): N/A	
(38) NAV CONTROL: NO NAVIGATION CONTROL (39) NAVIGATION VERTICAL CLEARANCE: N/A	(92c) SPECIAL INSP_FREQUENCY (MONTHS): N	
(39) NAVIGATION VERTICAL CLEARANCE: N/A (116) LIFT BRIDGE VERT CLEARANCE: N/A	PRODUCED PURSUANT TO	
(40) NAVIGATION HORZ CLEARANCE: N/A	PUBLIC RECORDS REQUEST	
	This document is covered by 23 USC §409	

This document is covered by 23 USC §409 and its production pursuant to a public document records request does not waive the provisions of §409

NATIONAL BRIDGE INVENTOR TENNESSEE INVENTORY AND APPRAIS	TN	
BRIDGE ID NUMBER: 49\$81280003	COUNTY: LAUDERDALE	
BRIDGE OWNER: LAUDERDALE COUNTY	ROUTE: 0A521	
FIPS CODE: 00000	SPECIAL CASE: 0	
ROAD NAME: ASBURY-GLIMP RD.	COUNTY SEQUENCE: 1	
CROSSING: HYDE CREEK	LOG MILE: 4.43	
LOCATION: 1 MI. W. OF RIPLEY	SUFFICIENCY RATING: 89.3	
IDENTIFICATION	CLASSIFICATION	
(16a,b) LATITUDE: N 35.74381 DEGREES	(112) MEETS NBIS BRIDGE LENGTH: YES	
(17a,b) LONGITUDE: W 89.55886 DEGREES	(104) NATIONAL HIGHWAY SYSTEM: NOT A NHS ROUTE	
(98a) BORDER BRIDGE STATE CODE: N/A	(26) FUNCTIONAL CLASS: LOCAL RURAL ROAD	
(98b) PERCENT SHARE: N/A	(101) PARALLEL BRIDGE: NO PARALLEL BRIDGE	
(99) BORDER BRIDGE NUMBER: NOT APPLICABLE	(102) TRAFFIC DIR: 2-WAY TRAFFIC	
BRIDGE TYPE AND MATERIAL	(103) TEMPORARY BRIDGE: NOT APPLICABLE	
(43a) MAIN SPAN MATERIAL: PRESTRESSED CONCRETE (44a) APPR SPAN MATERIAL: NOT APPLICABLE	(110) NATIONAL TRUCK ROUTE: NOT ON TRUCK NETWORK (37) HISTORICAL CLASS: BRIDGE IS NOT ELIGIBLE FOR THE NATIONAL REGISTER	
	CONDITION RATINGS	
(45) NUMBER OF MAIN SPANS: 1 (46) NUMBER OF APPROACH SPANS: 0	(58) DECK: 7	
(107) TYPE OF DECK: CONCRETE PRECAST PANELS	(59) SUPERSTRUCTURE: 6	
(107) TYPE OF DECK. CONCRETE PRECAST PANELS (108) TYPE OF WEARING SURFACE AND DECK PROTECTION:	(60) SUBSTRUCTURE: 7	
A) TYPE OF SURFACE: MONOLITHIC CONCRETE	(61) STREAM CHANNEL AND CHANNEL PROTECTION: 6	
B) TYPE MEMBRANE: NONE	(62) CULVERT CONDITION (IF APPLICABLE):	
C) TYPE PROTECTION: EPOXY COATED REINFORCING	DESIGN LOAD AND WEIGHT POSTING	
AGE AND SERVICE	(31) DESIGN LOADING: HS-20-44	
	WEIGHT POSTING (2 AXLE VEHICLES): ALL LEGAL LOADS	
(27) YEAR THE BRIDGE WAS BUILT: 1996	WEIGHT POSTING (3 OR MORE AXLES): ALL LEGAL LOADS	
(106) YEAR THE BRIDGE WAS REHABILITATED: N/A (42a) SERVICE ON BRIDGE: HIGHWAY	(70) BRIDGE POSTING CODE: 5	
(42b) UNDER BRIDGE: WATERWAY	(41) WT POSTING STATUS: OPEN	
(28a) NUMBER OF LANES CARRIED BY BRIDGE: 2	APPRAISAL	
(28b) NUMBER OF LANES UNDER THE BRIDGE: 0	(67) STRUCTURAL EVALUATION: 6	
GEOMETRIC DATA	(68) DECK GEOMETRY: 5	
(48) MAXIMUM SPAN LENGTH: 113.8 FT	(69) UNDERCLEARANCE RATING: N	
(49) TOTAL BRIDGE LENGTH: 113.8 FT	(71) WATERWAY ADEQUACY: 7	
(50a) LEFT SIDEWALK WIDTH: 0.0 FT	(72) APPROACH ROADWAY ALIGNMENT: 8	
(50b) RIGHT SIDEWALK WIDTH: 0.0 FT	(36) TRAFFIC SAFETY FEATURES: 1001	
(51) BRIDGE CURB TO CURB WIDTH: 27.9 FT	(113) SCOUR CONDITION RATING: 8	
(52) BRIDGE OUT TO OUT WIDTH: 29.9 FT		
(32) APPROACH ROADWAY (W/ SHLDS) WIDTH: 27.9 FT	(75) TYPE OF WORK: NOT APPLICABLE	
(33) BRIDGE MEDIAN: NO MEDIAN	(76)LENGTH OF BRIDGE IMPROVEMENT:N/A(94)BRIDGE IMPROVEMENT COST:	
(34) BRIDGE SKEW: 0 DEGREES	(94) BRIDGE IMPROVEMENT COST:	
(35) BRIDGE FLARE: NO FLARE	(96) TOTAL PROJECT COST:	
(520) MIN VERTICAL CLEARANCE OVER RD: NO RESTRICTION (47) MIN HORIZONTAL CLEARANCE ON ROADWAY: 27.9 FT	(97) YEAR OF IMPROVEMENT COST ESTIMATE:	
(47) MIN HORIZONTAL CLEARANCE ON ROADWAY: 27.9 FT (54a) VERT UNDERCLR: NOT A HIGHWAY OR RAILROAD	INSPECTION DATES	
(54b) MIN VERTICAL UNDERCLEARANCE: NOT APPLICABLE	(90) DATE OF LAST REGULAR INSPECTION: 1/16/2020	
(55a) HORZ UNDERCLR: NOT A HIGHWAY OR RAILROAD	(91) REGULAR INSPECTION FREQUENCY (MONTHS): 24	
(55b) MIN HORZ UNDERCLR ON RIGHT: NOT APPLICABLE	(93b) DATE OF LAST UNDERWATER INSP (MO/YR): N/A	
(56) MIN HORZ UNDERCLR ON LEFT: NOT APPLICABLE	(92b) UNDERWATER INSP FREQUENCY (MONTHS):	
NAVIGATION DATA	(93c) DATE OF SPECIAL INSPECTION (MO/YR): N/A	
(38) NAV CONTROL: NO NAVIGATION CONTROL	(92c) SPECIAL INSP FREQUENCY (MONTHS): N	
(39) NAVIGATION VERTICAL CLEARANCE: N/A	PRODUCED PURSUANT TO	
(116) LIFT BRIDGE VERT CLEARANCE: N/A	PUBLIC RECORDS REQUEST	
(40) NAVIGATION HORZ CLEARANCE: N/A	This document is covered by 23 USC §409	
PUBLICATION DATE	and its production pursuant to a public document records request does not	

NATIONAL BRIDGE INVENTOR TENNESSEE INVENTORY AND APPRAIS	TNI
BRIDGE ID NUMBER: 49014860001	COUNTY: LAUDERDALE
BRIDGE OWNER: LAUDERDALE COUNTY	ROUTE: 04522
FIPS CODE: 00000	SPECIAL CASE: 0
ROAD NAME: HURRICANE HILL RD	COUNTY SEQUENCE: 1
CROSSING: CNIC RAILROAD	LOG MILE: 1.04
LOCATION: 1 MI S OF RIPLEY	SUFFICIENCY RATING: 85.0
IDENTIFICATION	CLASSIFICATION
(16a,b) LATITUDE: N 35.70967 DEGREES	(112) MEETS NBIS BRIDGE LENGTH: YES
(17a,b) LONGITUDE: W 89.54964 DEGREES	(104) NATIONAL HIGHWAY SYSTEM: NOT A NHS ROUTE
(98a) BORDER BRIDGE STATE CODE: N/A	(26) FUNCTIONAL CLASS: LOCAL CITY STREET
(98b) PERCENT SHARE: N/A	(101) PARALLEL BRIDGE: NO PARALLEL BRIDGE
(99) BORDER BRIDGE NUMBER: NOT APPLICABLE	(102) TRAFFIC DIR: 2-WAY TRAFFIC
BRIDGE TYPE AND MATERIAL	(103) TEMPORARY BRIDGE: NOT APPLICABLE
(43a) MAIN SPAN MATERIAL: PRESTRESSED CONCRETE	(110) NATIONAL TRUCK ROUTE: NOT ON TRUCK NETWORK
CONTINUOUS	(37) HISTORICAL CLASS: HISTORICAL SIGNIFICANCE HAS NOT BEEN DETERMINED
(44a) APPR SPAN MATERIAL: NOT APPLICABLE	
(45) NUMBER OF MAIN SPANS: 3	
(46) NUMBER OF APPROACH SPANS: 0	(58) DECK: 7 (59) SUPERSTRUCTURE: 5
(107) TYPE OF DECK: CONCRETE PRECAST PANELS	(60) SUBSTRUCTURE: 7
(108) TYPE OF WEARING SURFACE AND DECK PROTECTION:	(61) STREAM CHANNEL AND CHANNEL PROTECTION: N
A) TYPE OF SURFACE: MONOLITHIC CONCRETE	(62) CULVERT CONDITION (IF APPLICABLE):
B) TYPE MEMBRANE: NONE	
C) TYPE PROTECTION: EPOXY COATED REINFORCING	DESIGN LOAD AND WEIGHT POSTING
AGE AND SERVICE	(31) DESIGN LOADING: HS-20-44 WEIGHT POSTING (2 AXLE VEHICLES): ALL LEGAL LOADS
(27) YEAR THE BRIDGE WAS BUILT: 1990	WEIGHT POSTING (2 AXLE VEHICLES):ALL LEGAL LOADSWEIGHT POSTING (3 OR MORE AXLES):ALL LEGAL LOADS
(106) YEAR THE BRIDGE WAS REHABILITATED: N/A	(70) BRIDGE POSTING CODE: 5
(42a) SERVICE ON BRIDGE: HIGHWAY	(41) WT POSTING STATUS: OPEN
(42b) UNDER BRIDGE: RAILROAD	
(28a) NUMBER OF LANES CARRIED BY BRIDGE: 2	
(28b) NUMBER OF LANES UNDER THE BRIDGE: 0	(67) STRUCTURAL EVALUATION: 5
GEOMETRIC DATA	(68) DECK GEOMETRY: 5
(48) MAXIMUM SPAN LENGTH: 67.9 FT	(69) UNDERCLEARANCE RATING: 9
(49) TOTAL BRIDGE LENGTH: 193.9 FT	(71) WATERWAY ADEQUACY: N
(50a) LEFT SIDEWALK WIDTH: 0.0 FT	(72) APPROACH ROADWAY ALIGNMENT:8(36) TRAFFIC SAFETY FEATURES:1000
(50b) RIGHT SIDEWALK WIDTH: 0.0 FT	(36) TRAFFIC SAFETY FEATURES: 1000 (113) SCOUR CONDITION RATING: N
(51) BRIDGE CURB TO CURB WIDTH: 27.9 FT	
(52) BRIDGE OUT TO OUT WIDTH: 29.9 FT	
(32) APPROACH ROADWAY (W/ SHLDS) WIDTH: 27.9 FT	(75) TYPE OF WORK: NOT APPLICABLE
(33) BRIDGE MEDIAN: NO MEDIAN	(76) LENGTH OF BRIDGE IMPROVEMENT: N/A
(34) BRIDGE SKEW: 10 DEGREES	(94) BRIDGE IMPROVEMENT COST:
(35) BRIDGE FLARE: NO FLARE	(95) ROADWAY IMPROVEMENT COST:
(520) MIN VERTICAL CLEARANCE OVER RD: NO RESTRICTION	(96) TOTAL PROJECT COST:
(47) MIN HORIZONTAL CLEARANCE ON ROADWAY: 27.9 FT	
(54a) VERT UNDERCLR: RAILROAD BENEATH BRIDGE	INSPECTION DATES
(54b) MIN VERTICAL UNDERCLEARANCE: 25 FT	(90) DATE OF LAST REGULAR INSPECTION: 1/13/2020
(55a) HORZ UNDERCLR: RAILROAD BENEATH BRIDGE	(91) REGULAR INSPECTION FREQUENCY (MONTHS): 24
(55b) MIN HORZ UNDERCLR ON RIGHT: 24.93 FT	(93b) DATE OF LAST UNDERWATER INSP (MO/YR): N/A
(56) MIN HORZ UNDERCLR ON LEFT: NOT APPLICABLE	(92b) UNDERWATER INSP FREQUENCY (MONTHS): N
	(93c) DATE OF SPECIAL INSPECTION (MO/YR): N/A
(38) NAV CONTROL: NOT APPLICABLE	(92c) SPECIAL INSP_FREQUENCY (MONTHS):
(39) NAVIGATION VERTICAL CLEARANCE: N/A	PRODUCED PURSUANT TO
(116) LIFT BRIDGE VERT CLEARANCE: N/A	PUBLIC RECORDS REQUEST
(40) NAVIGATION HORZ CLEARANCE: N/A	This document is covered by 23 USC §409

Т This document is covered by 23 USC §409 and its production pursuant to a public document records request does not waive the provisions of §409

BRIDGE ID NUMBER: 49014880003 BRIDGE OWNER: CITY OF RIPLEY		
FIPS CODE: 63340		
ROAD NAME: OLD BROWNSV	ILLE RD.	
CROSSING: BRANCH		
LOCATION: EAST SIDE OF R	RIPLEY	
IDENTIFICATI	ION	
(16a,b) LATITUDE:	N 35.73892 DEGREES	
(17a,b) LONGITUDE:	W 89.50578 DEGREES	
(98a) BORDER BRIDGE STATE CODE:	N/A	
(98b) PERCENT SHARE:	N/A	
(99) BORDER BRIDGE NUMBER:		
(43a) MAIN SPAN MATERIAL: CONCRE		
(44a) APPR SPAN MATERIAL: NOT APP		
(45) NUMBER OF MAIN SPANS:	1	
(46) NUMBER OF APPROACH SPANS:	0	
	ICRETE PRECAST PANELS	
(108) TYPE OF WEARING SURFACE AND		
A) TYPE OF SURFACE:	ASFRALI	
B) TYPE MEMBRANE:	NONE	
C) TYPE PROTECTION:		
	VICE	
(27) YEAR THE BRIDGE WAS BUILT:	.ITATED: N/A	
(106) YEAR THE BRIDGE WAS REHABIL (42a) SERVICE ON BRIDGE:	HIGHWAY	
(42b) UNDER BRIDGE:	WATERWAY	
(28a) NUMBER OF LANES CARRIED BY		
(28b) NUMBER OF LANES UNDER THE E	BRIDGE: 0	
GEOMETRIC D		
(48) MAXIMUM SPAN LENGTH:	28.9 FT	
(49) TOTAL BRIDGE LENGTH:	28.9 FT	
(50a) LEFT SIDEWALK WIDTH:	0.0 FT	
(50b) RIGHT SIDEWALK WIDTH:	0.0 FI	
(51) BRIDGE CURB TO CURB WIDTH: (52) BRIDGE OUT TO OUT WIDTH:	24 FT 25.6 FT	
(32) APPROACH ROADWAY (W/ SHLDS)		
(33) BRIDGE MEDIAN:	NO MEDIAN	
(34) BRIDGE SKEW:	30 DEGREES	
(35) BRIDGE FLARE:	NO FLARE	
(520) MIN VERTICAL CLEARANCE OVER	R RD: NO RESTRICTION	
(47) MIN HORIZONTAL CLEARANCE ON		
(54a) VERT UNDERCLR: NOT A	A HIGHWAY OR RAILROAD	
(54b) MIN VERTICAL UNDERCLEARANC		
-	A HIGHWAY OR RAILROAD	
(55b) MIN HORZ UNDERCLR ON RIGHT:		
(56) MIN HORZ UNDERCLR ON LEFT:		
(38) NAV CONTROL:	DATA	
(39) NAVIGATION VERTICAL CLEARAN		
(116) LIFT BRIDGE VERT CLEARANCE:	N/A	
(40) NAVIGATION HORZ CLEARANCE:	N/A	
PUBLICATION DATE		

19-Mar-20

TN DEPARTMENT OF TRANSPORTATION

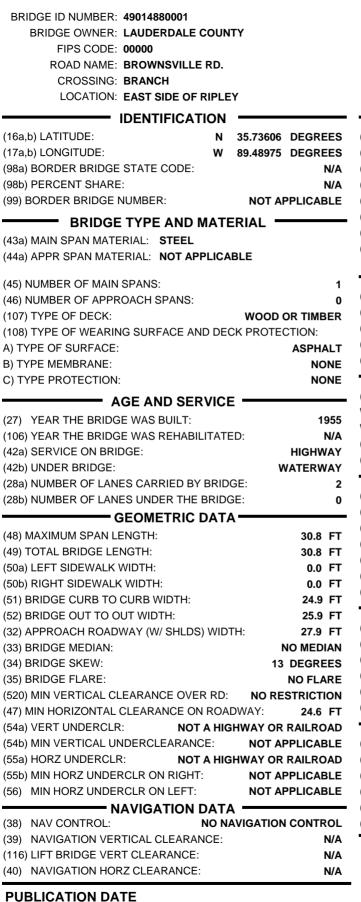
COUNTY: LAUDERDALE ROUTE: 0A523

- ROUTE: UAJZ
- SPECIAL CASE: 0 COUNTY SEQUENCE: 1
 - LOG MILE: 1.42
- SUFFICIENCY RATING: 51.3

- CLASSIFICATION -

(112) MEETS NBIS BRIDGE LENGTH:	YES
(104) NATIONAL HIGHWAY SYSTEM: NOT A	NHS ROUTE
(26) FUNCTIONAL CLASS: LOCAL C	ITY STREET
(101) PARALLEL BRIDGE: NO PARALI	LEL BRIDGE
(102) TRAFFIC DIR: 2-W	AY TRAFFIC
(103) TEMPORARY BRIDGE: NOT A	PPLICABLE
(110) NATIONAL TRUCK ROUTE: NOT ON TRUCH	K NETWORK
(37) HISTORICAL CLASS: HISTORICAL SIGNIFICANO	CE HAS
NOT BEEN DETERMINED	
CONDITION RATINGS	
(58) DECK:	5
(59) SUPERSTRUCTURE:	5
(60) SUBSTRUCTURE:	5
(61) STREAM CHANNEL AND CHANNEL PROTECTION:	6
(62) CULVERT CONDITION (IF APPLICABLE):	Ν
DESIGN LOAD AND WEIGHT POSTIN	G ———
(31) DESIGN LOADING: OTHER OR	
	GAL LOADS
	GAL LOADS
(70) BRIDGE POSTING CODE:	5
(41) WT POSTING STATUS: WEIGHT POSTED	
APPRAISAL	
(67) STRUCTURAL EVALUATION:	5
(68) DECK GEOMETRY:	4
(69) UNDERCLEARANCE RATING:	N
(71) WATERWAY ADEQUACY:	6
(72) APPROACH ROADWAY ALIGNMENT:	8
(36) TRAFFIC SAFETY FEATURES:	0000
(113) SCOUR CONDITION RATING:	5
RECOMMENDED IMPROVEMENTS	
(75) TYPE OF WORK: BRIDGE REPLACEMENT	
(76) LENGTH OF BRIDGE IMPROVEMENT:	50.9 FT
(94) BRIDGE IMPROVEMENT COST:	\$338,000.00
(95) ROADWAY IMPROVEMENT COST:	\$34,000.00
(96) TOTAL PROJECT COST:	\$508,000.00
(97) YEAR OF IMPROVEMENT COST ESTIMATE:	2020
	2020
(90) DATE OF LAST REGULAR INSPECTION:	1/21/2020
(91) REGULAR INSPECTION FREQUENCY (MONTHS):	24
(93b) DATE OF LAST UNDERWATER INSP (MO/YR):	N/A
(92b) UNDERWATER INSP FREQUENCY (MONTHS):	N
(93c) DATE OF SPECIAL INSPECTION (MO/YR):	N/A
(92c) SPECIAL INSP FREQUENCY (MONTHS):	N

PRODUCED PURSUANT TO PUBLIC RECORDS REQUEST This document is covered by 23 USC §409 and its production pursuant to a public document records request does not waive the provisions of §409





(104) NATIONAL HIGHWAY SYSTEM: NOT A NHS ROUTE (26) FUNCTIONAL CLASS: LOCAL CITY STREET (101) PARALLEL BRIDGE: **NO PARALLEL BRIDGE** (102) TRAFFIC DIR: 2-WAY TRAFFIC (103) TEMPORARY BRIDGE: NOT APPLICABLE (110) NATIONAL TRUCK ROUTE: NOT ON TRUCK NETWORK HISTORICAL SIGNIFICANCE HAS (37) HISTORICAL CLASS: NOT BEEN DETERMINED CONDITION RATINGS -(58) DECK: 6 (59) SUPERSTRUCTURE: 6 (60) SUBSTRUCTURE: 6 (61) STREAM CHANNEL AND CHANNEL PROTECTION: 7 (62) CULVERT CONDITION (IF APPLICABLE): Ν DESIGN LOAD AND WEIGHT POSTING OTHER OR UNKNOWN (31) DESIGN LOADING: 4 TONS WEIGHT POSTING (2 AXLE VEHICLES): WEIGHT POSTING (3 OR MORE AXLES): 6 TONS (70) BRIDGE POSTING CODE: 3 (41) WT POSTING STATUS: WEIGHT POSTED APPRAISAL (67) STRUCTURAL EVALUATION: 3 (68) DECK GEOMETRY: 4 (69) UNDERCLEARANCE RATING: Ν (71) WATERWAY ADEQUACY: 6 (72) APPROACH ROADWAY ALIGNMENT: 8 (36) TRAFFIC SAFETY FEATURES: 0000 (113) SCOUR CONDITION RATING: 5 RECOMMENDED IMPROVEMENTS (75) TYPE OF WORK: BRIDGE REPLACEMENT (76) LENGTH OF BRIDGE IMPROVEMENT: 52.8 FT (94) BRIDGE IMPROVEMENT COST: \$351,000.00 (95) ROADWAY IMPROVEMENT COST: \$36,000.00 (96) TOTAL PROJECT COST: \$527,000.00 (97) YEAR OF IMPROVEMENT COST ESTIMATE: 2020 INSPECTION DATES 1/14/2020 (90) DATE OF LAST REGULAR INSPECTION: (91) REGULAR INSPECTION FREQUENCY (MONTHS): 24 (93b) DATE OF LAST UNDERWATER INSP (MO/YR): N/A (92b) UNDERWATER INSP FREQUENCY (MONTHS): Ν (93c) DATE OF SPECIAL INSPECTION (MO/YR): N/A (92c) SPECIAL INSP FREQUENCY (MONTHS): Ν

> PRODUCED PURSUANT TO PUBLIC RECORDS REQUEST This document is covered by 23 USC §409 and its production pursuant to a public document records request does not waive the provisions of §409

19-Mar-20

NATIONAL BRIDGE INVENTOR TENNESSEE INVENTORY AND APPRAIS	TN
BRIDGE ID NUMBER: 490A0200001	COUNTY: LAUDERDALE
BRIDGE OWNER: STATE OF TENNESSEE	ROUTE: 0P020
FIPS CODE: 00000	SPECIAL CASE: 0
ROAD NAME: PARK RD.	COUNTY SEQUENCE: 1
CROSSING: BRANCH (FPSP)	LOG MILE: 1.94
LOCATION: IN FORT PILLOW STATE PK	SUFFICIENCY RATING: 66.4
(16a,b) LATITUDE: N 35.63514 DEGREES	(112) MEETS NBIS BRIDGE LENGTH: YES
(17a,b) LONGITUDE: W 89.84181 DEGREES	(104) NATIONAL HIGHWAY SYSTEM: NOT A NHS ROUTE
(98a) BORDER BRIDGE STATE CODE: N/A	(26) FUNCTIONAL CLASS: LOCAL RURAL ROAD
(98b) PERCENT SHARE: N/A	(101) PARALLEL BRIDGE: NO PARALLEL BRIDGE
(99) BORDER BRIDGE NUMBER: NOT APPLICABLE	(102) TRAFFIC DIR: 2-WAY TRAFFIC
	(102) TRAFTIC DIR. 2-WAT TRAFFIC
BRIDGE TYPE AND MATERIAL	(110) NATIONAL TRUCK ROUTE: NOT ON TRUCK NETWORK
(43a) MAIN SPAN MATERIAL: WOOD OR TIMBER	(37) HISTORICAL CLASS: HISTORICAL SIGNIFICANCE HAS
(44a) APPR SPAN MATERIAL: NOT APPLICABLE	(37) HISTORICAL CLASS. HISTORICAL SIGNIFICANCE HAS NOT BEEN DETERMINED
(45) NUMBER OF MAIN SPANS: 1	CONDITION RATINGS
(46) NUMBER OF APPROACH SPANS: 0	(58) DECK: 7
(107) TYPE OF DECK: WOOD OR TIMBER	(59) SUPERSTRUCTURE: 7
(108) TYPE OF WEARING SURFACE AND DECK PROTECTION:	(60) SUBSTRUCTURE: 6
A) TYPE OF SURFACE: ASPHALT	(61) STREAM CHANNEL AND CHANNEL PROTECTION: 7
B) TYPE MEMBRANE: NONE	(62) CULVERT CONDITION (IF APPLICABLE):
C) TYPE PROTECTION: NONE	DESIGN LOAD AND WEIGHT POSTING
·	(31) DESIGN LOADING: OTHER OR UNKNOWN
AGE AND SERVICE	WEIGHT POSTING (2 AXLE VEHICLES): 11 TONS
(27) YEAR THE BRIDGE WAS BUILT: 1978	WEIGHT POSTING (3 OR MORE AXLES): 20 TONS
(106) YEAR THE BRIDGE WAS REHABILITATED: N/A	(70) BRIDGE POSTING CODE: 4
(42a) SERVICE ON BRIDGE: HIGHWAY	(41) WT POSTING STATUS: WEIGHT POSTED
(42b) UNDER BRIDGE: WATERWAY	APPRAISAL
(28a) NUMBER OF LANES CARRIED BY BRIDGE: 2	(67) STRUCTURAL EVALUATION: 5
(28b) NUMBER OF LANES UNDER THE BRIDGE: 0	(68) DECK GEOMETRY: 5
GEOMETRIC DATA	(69) UNDERCLEARANCE RATING: N
(48) MAXIMUM SPAN LENGTH: 32.2 FT	(71) WATERWAY ADEQUACY: 6
(49) TOTAL BRIDGE LENGTH: 32.2 FT	(72) APPROACH ROADWAY ALIGNMENT: 6
(50a) LEFT SIDEWALK WIDTH: 0.0 FT	(36) TRAFFIC SAFETY FEATURES: 0000
(50b) RIGHT SIDEWALK WIDTH: 0.0 FT	(113) SCOUR CONDITION RATING: 5
(51) BRIDGE CURB TO CURB WIDTH: 20 FT	RECOMMENDED IMPROVEMENTS
(52) BRIDGE OUT TO OUT WIDTH: 22 FT	(75) TYPE OF WORK: BRIDGE REHABILITATION
(32) APPROACH ROADWAY (W/ SHLDS) WIDTH: 23.0 FT	(76) LENGTH OF BRIDGE IMPROVEMENT: 32.2 FT
(33) BRIDGE MEDIAN: NO MEDIAN	(94) BRIDGE IMPROVEMENT COST: \$146,000.00
(34) BRIDGE SKEW: 0 DEGREES	
(35) BRIDGE FLARE: NO FLARE	
(520) MIN VERTICAL CLEARANCE OVER RD: NO RESTRICTION	
(47) MIN HORIZONTAL CLEARANCE ON ROADWAY: 20.0 FT	
(54a) VERT UNDERCLR: NOT A HIGHWAY OR RAILROAD	
(54b) MIN VERTICAL UNDERCLEARANCE: NOT APPLICABLE	(90) DATE OF LAST REGULAR INSPECTION: 12/18/2019
(55a) HORZ UNDERCLR: NOT A HIGHWAY OR RAILROAD	(91) REGULAR INSPECTION FREQUENCY (MONTHS): 24
(55b) MIN HORZ UNDERCLR ON RIGHT: NOT APPLICABLE	(93b) DATE OF LAST UNDERWATER INSP (MO/YR): N/A
(56) MIN HORZ UNDERCLR ON LEFT: NOT APPLICABLE	(92b) UNDERWATER INSP FREQUENCY (MONTHS): N
	(93c) DATE OF SPECIAL INSPECTION (MO/YR): N/A
(38) NAV CONTROL: NO NAVIGATION CONTROL	(92c) SPECIAL INSP FREQUENCY (MONTHS): N
(39) NAVIGATION VERTICAL CLEARANCE: N/A (116) LIFT BRIDGE VERT CLEARANCE: N/A	PRODUCED PURSUANT TO
	PUBLIC RECORDS REQUEST
(40) NAVIGATION HORZ CLEARANCE: N/A	This document is covered by 23 USC §409
PUBLICATION DATE	and its production pursuant to a public

This document is covered by 23 USC §40 and its production pursuant to a public document records request does not waive the provisions of §409

NATIONAL BRIDGE INVENTOR TENNESSEE INVENTORY AND APPRAIS	TN
BRIDGE ID NUMBER: 49SR0030001 BRIDGE OWNER: STATE OF TENNESSEE FIPS CODE: 63340 ROAD NAME: JERE B. FORD HWY. CROSSING: FAU 1258 (LAKE DR) LOCATION: SR-3 / SR-19 JCT.	COUNTY: LAUDERDALE ROUTE: SR003 SPECIAL CASE: 0 COUNTY SEQUENCE: 1 LOG MILE: 8.82 SUFFICIENCY RATING: 90.9
IDENTIFICATION	
(16a,b) LATITUDE: N 35.75450 DEGREES (17a,b) LONGITUDE: W 89.55008 DEGREES (98a) BORDER BRIDGE STATE CODE: N/A (98b) PERCENT SHARE: N/A (99) BORDER BRIDGE NUMBER: NOT APPLICABLE BRIDGE TYPE AND MATERIAL (43a) MAIN SPAN MATERIAL: STEEL CONTINUOUS (44a) APPR SPAN MATERIAL: NOT APPLICABLE	(112) MEETS NBIS BRIDGE LENGTH:YES(104) NATIONAL HIGHWAY SYSTEM:NHS ROUTE(26) FUNCTIONAL CLASS:URBAN PRINCIPAL ARTERIAL(101) PARALLEL BRIDGE:RIGHT LANE BRIDGE(102) TRAFFIC DIR:1-WAY TRAFFIC(103) TEMPORARY BRIDGE:NOT APPLICABLE(110) NATIONAL TRUCK ROUTE:ON TRUCK NETWORK(37) HISTORICAL CLASS:HISTORICAL SIGNIFICANCE HAS NOT BEEN DETERMINED
(45) NUMBER OF MAIN SPANS: 3	CONDITION RATINGS
(46) NUMBER OF APPROACH SPANS:0(107) TYPE OF DECK:CONCRETE CAST-IN-PLACE(108) TYPE OF WEARING SURFACE AND DECK PROTECTION:A) TYPE OF SURFACE:ASPHALTB) TYPE MEMBRANE:PREFORMED FABRIC	(58) DECK:7(59) SUPERSTRUCTURE:7(60) SUBSTRUCTURE:6(61) STREAM CHANNEL AND CHANNEL PROTECTION:N(62) CULVERT CONDITION (IF APPLICABLE):N
C) TYPE PROTECTION: NONE	DESIGN LOAD AND WEIGHT POSTING
AGE AND SERVICE	(31) DESIGN LOADING: HS-20-44
(27) YEAR THE BRIDGE WAS BUILT: 1971	WEIGHT POSTING (2 AXLE VEHICLES): ALL LEGAL LOADS WEIGHT POSTING (3 OR MORE AXLES): ALL LEGAL LOADS
(106) YEAR THE BRIDGE WAS REHABILITATED:N/A(42a) SERVICE ON BRIDGE:HIGHWAY(42b) UNDER BRIDGE:HIGHWAY	WEIGHT POSTING (3 OR MORE AXLES): ALL LEGAL LOADS (70) BRIDGE POSTING CODE: 5 (41) WT POSTING STATUS: OPEN APPRAISAL
(28a) NUMBER OF LANES CARRIED BY BRIDGE: 2	(67) STRUCTURAL EVALUATION: 6
(28b) NUMBER OF LANES UNDER THE BRIDGE: 2	(68) DECK GEOMETRY: 8
GEOMETRIC DATA	(69) UNDERCLEARANCE RATING: 9
(48) MAXIMUM SPAN LENGTH: 119.1 FT (49) TOTAL BRIDGE LENGTH: 211.9 FT	(71) WATERWAY ADEQUACY: N
(49) TOTAL BRIDGE LENGTH: 211.9 FT (50a) LEFT SIDEWALK WIDTH: 0.0 FT	(72) APPROACH ROADWAY ALIGNMENT: 8
(50b) RIGHT SIDEWALK WIDTH: 0.0 FT	(36) TRAFFIC SAFETY FEATURES: 0001
(51) BRIDGE CURB TO CURB WIDTH: 42 FT	(113) SCOUR CONDITION RATING: N
(52) BRIDGE OUT TO OUT WIDTH: 44 FT	(75) TYPE OF WORK: NOT APPLICABLE
(32) APPROACH ROADWAY (W/ SHLDS) WIDTH:78.1 FT(33) BRIDGE MEDIAN:OPEN MEDIAN(34) BRIDGE SKEW:34 DEGREES(35) BRIDGE FLARE:NO FLARE(520) MIN VERTICAL CLEARANCE OVER RD:NO RESTRICTION(47) MIN HORIZONTAL CLEARANCE ON ROADWAY:42.0 FT	 (76) LENGTH OF BRIDGE IMPROVEMENT: N/A (94) BRIDGE IMPROVEMENT COST: (95) ROADWAY IMPROVEMENT COST: (96) TOTAL PROJECT COST: (97) YEAR OF IMPROVEMENT COST ESTIMATE:
(54a) VERT UNDERCLR: HIGHWAY BENEATH BRIDGE	
(54b) MIN VERTICAL UNDERCLEARANCE: 16.5 FT (55a) HORZ UNDERCLR: HIGHWAY BENEATH BRIDGE	(90) DATE OF LAST REGULAR INSPECTION: 12/17/2019 (91) REGULAR INSPECTION FREQUENCY (MONTHS): 24
(55a) HORZ UNDERCLR: HIGHWAY BENEATH BRIDGE (55b) MIN HORZ UNDERCLR ON RIGHT: 31.5 FT	(91) REGULAR INSPECTION FREQUENCY (MONTHS): 24 (93b) DATE OF LAST UNDERWATER INSP (MO/YR): N/A
(56) MIN HORZ UNDERCLR ON LEFT: NOT APPLICABLE	(92b) UNDERWATER INSP FREQUENCY (MONTHS):
NAVIGATION DATA	(93c) DATE OF SPECIAL INSPECTION (MO/YR): N/A
(38) NAV CONTROL: NOT APPLICABLE	(92c) SPECIAL INSP FREQUENCY (MONTHS): N
(39) NAVIGATION VERTICAL CLEARANCE:N/A(116) LIFT BRIDGE VERT CLEARANCE:N/A(40) NAVIGATION HORZ CLEARANCE:N/A	PRODUCED PURSUANT TO PUBLIC RECORDS REQUEST This document is covered by 23 USC §409
	and its production pursuant to a public

PUBLIC RECORDS REQUEST This document is covered by 23 USC §409 and its production pursuant to a public document records request does not waive the provisions of §409

BRIDGE ID NUMBER: 49SR0030002 BRIDGE OWNER: STATE OF TENNESSEE FIPS CODE: 63340 ROAD NAME: JERE B. FORD HWY. CROSSING: SR 19 LOCATION: SR-3 / SR-19 JCT. IDENTIFICATION (16a,b) LATITUDE: Ν 35.75475 DEGREES (17a,b) LONGITUDE: w 89.55031 DEGREES (98a) BORDER BRIDGE STATE CODE: N/A (98b) PERCENT SHARE: N/A (99) BORDER BRIDGE NUMBER: NOT APPLICABLE BRIDGE TYPE AND MATERIAL (43a) MAIN SPAN MATERIAL: STEEL CONTINUOUS (44a) APPR SPAN MATERIAL: NOT APPLICABLE (45) NUMBER OF MAIN SPANS: 3 (46) NUMBER OF APPROACH SPANS: 0 (107) TYPE OF DECK: CONCRETE CAST-IN-PLACE (108) TYPE OF WEARING SURFACE AND DECK PROTECTION: A) TYPE OF SURFACE: ASPHALT **B) TYPE MEMBRANE: PREFORMED FABRIC** NONE **C) TYPE PROTECTION:** — AGE AND SERVICE -(27) YEAR THE BRIDGE WAS BUILT: 1971 (106) YEAR THE BRIDGE WAS REHABILITATED: N/A (42a) SERVICE ON BRIDGE: HIGHWAY (42b) UNDER BRIDGE: HIGHWAY (28a) NUMBER OF LANES CARRIED BY BRIDGE: 2 (28b) NUMBER OF LANES UNDER THE BRIDGE: 2 GEOMETRIC DATA -(48) MAXIMUM SPAN LENGTH: 119.1 FT (49) TOTAL BRIDGE LENGTH: 211.9 FT (50a) LEFT SIDEWALK WIDTH: 0.0 FT (50b) RIGHT SIDEWALK WIDTH: 00 FT (51) BRIDGE CURB TO CURB WIDTH: 42 FT (52) BRIDGE OUT TO OUT WIDTH: 44 FT (32) APPROACH ROADWAY (W/ SHLDS) WIDTH: 78.1 FT (33) BRIDGE MEDIAN: **OPEN MEDIAN** (34) BRIDGE SKEW: 34 DEGREES (35) BRIDGE FLARE: NO FLARE (520) MIN VERTICAL CLEARANCE OVER RD: NO RESTRICTION (47) MIN HORIZONTAL CLEARANCE ON ROADWAY: 42.0 FT (54a) VERT UNDERCLR: **HIGHWAY BENEATH BRIDGE** (54b) MIN VERTICAL UNDERCLEARANCE: 15.85 FT (55a) HORZ UNDERCLR: **HIGHWAY BENEATH BRIDGE** (55b) MIN HORZ UNDERCLR ON RIGHT: 31.5 FT (56) MIN HORZ UNDERCLR ON LEFT: NOT APPLICABLE - NAVIGATION DATA (38) NAV CONTROL: NOT APPLICABLE (39) NAVIGATION VERTICAL CLEARANCE: N/A (116) LIFT BRIDGE VERT CLEARANCE: N/A (40) NAVIGATION HORZ CLEARANCE: N/A

PUBLICATION DATE

19-Mar-20



COUNTY: LAUDERDALE ROUTE: SR003

SPECIAL CASE: 0

COUNTY SEQUENCE: 1

LOG MILE: 8.82


SUFFICIENCY RATING: 90.9

- CLASSIFICATION

(112) MEETS NBIS BRIDGE LENGTH:	YES
(104) NATIONAL HIGHWAY SYSTEM:	NHS ROUTE
(26) FUNCTIONAL CLASS: URBAN PRINCIPAL	ARTERIAL
	NE BRIDGE
	AY TRAFFIC
	PPLICABLE
	NETWORK
(37) HISTORICAL CLASS: HISTORICAL SIGNIFICANC NOT BEEN DETERMINED	E HAS
CONDITION RATINGS	
(58) DECK:	7
(59) SUPERSTRUCTURE:	7
(60) SUBSTRUCTURE:	6
(61) STREAM CHANNEL AND CHANNEL PROTECTION:	Ν
(62) CULVERT CONDITION (IF APPLICABLE):	Ν
DESIGN LOAD AND WEIGHT POSTING	; —— (
(31) DESIGN LOADING:	HS-20-44
WEIGHT POSTING (2 AXLE VEHICLES): ALL LEG	GAL LOADS
WEIGHT POSTING (3 OR MORE AXLES): ALL LEG	GAL LOADS
(70) BRIDGE POSTING CODE:	5
(41) WT POSTING STATUS: OPEN	
APPRAISAL	
(67) STRUCTURAL EVALUATION:	6
(68) DECK GEOMETRY:	8
(69) UNDERCLEARANCE RATING:	7
(71) WATERWAY ADEQUACY:	N
(72) APPROACH ROADWAY ALIGNMENT:	8
(36) TRAFFIC SAFETY FEATURES:	0001
	N
(75) TYPE OF WORK: NOT APPLICABLE	
(76) LENGTH OF BRIDGE IMPROVEMENT:	N/A
(94) BRIDGE IMPROVEMENT COST:	IN/A
(95) ROADWAY IMPROVEMENT COST:	
(96) TOTAL PROJECT COST:	
(97) YEAR OF IMPROVEMENT COST ESTIMATE:	
(90) DATE OF LAST REGULAR INSPECTION:	12/17/2019
(91) REGULAR INSPECTION FREQUENCY (MONTHS):	24
(93b) DATE OF LAST UNDERWATER INSP (MO/YR):	N/A
(92b) UNDERWATER INSP FREQUENCY (MONTHS):	N
(93c) DATE OF SPECIAL INSPECTION (MO/YR):	N/A
(92c) SPECIAL INSP FREQUENCY (MONTHS):	Ν

PRODUCED PURSUANT TO PUBLIC RECORDS REQUEST This document is covered by 23 USC §409 and its production pursuant to a public document records request does not waive the provisions of §409



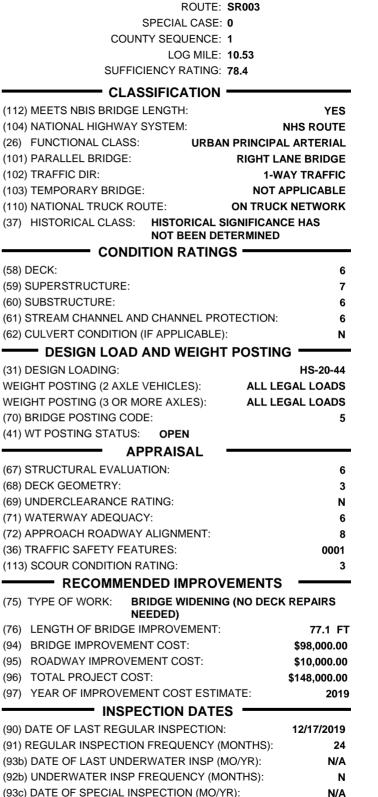


HISTORICAL SIGNIFICANCE HAS NOT BEEN DETERMINED CONDITION RATINGS -(58) DECK: Ν (59) SUPERSTRUCTURE: Ν (60) SUBSTRUCTURE: Ν (61) STREAM CHANNEL AND CHANNEL PROTECTION: 5 (62) CULVERT CONDITION (IF APPLICABLE): 5 DESIGN LOAD AND WEIGHT POSTING (31) DESIGN LOADING: HS-20-44 ALL LEGAL LOADS WEIGHT POSTING (2 AXLE VEHICLES): WEIGHT POSTING (3 OR MORE AXLES): ALL LEGAL LOADS (70) BRIDGE POSTING CODE: 5 (41) WT POSTING STATUS: OPEN APPRAISAL (67) STRUCTURAL EVALUATION: 5 (68) DECK GEOMETRY: Ν (69) UNDERCLEARANCE RATING: Ν (71) WATERWAY ADEQUACY: 8 (72) APPROACH ROADWAY ALIGNMENT: 8 (36) TRAFFIC SAFETY FEATURES: 0001 (113) SCOUR CONDITION RATING: 8 RECOMMENDED IMPROVEMENTS (75) TYPE OF WORK: **BRIDGE REHABILITATION** (76) LENGTH OF BRIDGE IMPROVEMENT: 47.9 FT (94) BRIDGE IMPROVEMENT COST: \$458,000.00 ROADWAY IMPROVEMENT COST: \$46,000.00 (96) TOTAL PROJECT COST: \$688,000.00 (97) YEAR OF IMPROVEMENT COST ESTIMATE: 2020 INSPECTION DATES (90) DATE OF LAST REGULAR INSPECTION: 12/17/2019 (91) REGULAR INSPECTION FREQUENCY (MONTHS): 24 (93b) DATE OF LAST UNDERWATER INSP (MO/YR): N/A (92b) UNDERWATER INSP FREQUENCY (MONTHS): Ν (93c) DATE OF SPECIAL INSPECTION (MO/YR): N/A

PRODUCED PURSUANT TO PUBLIC RECORDS REQUEST This document is covered by 23 USC §409 and its production pursuant to a public document records request does not waive the provisions of §409

Ν





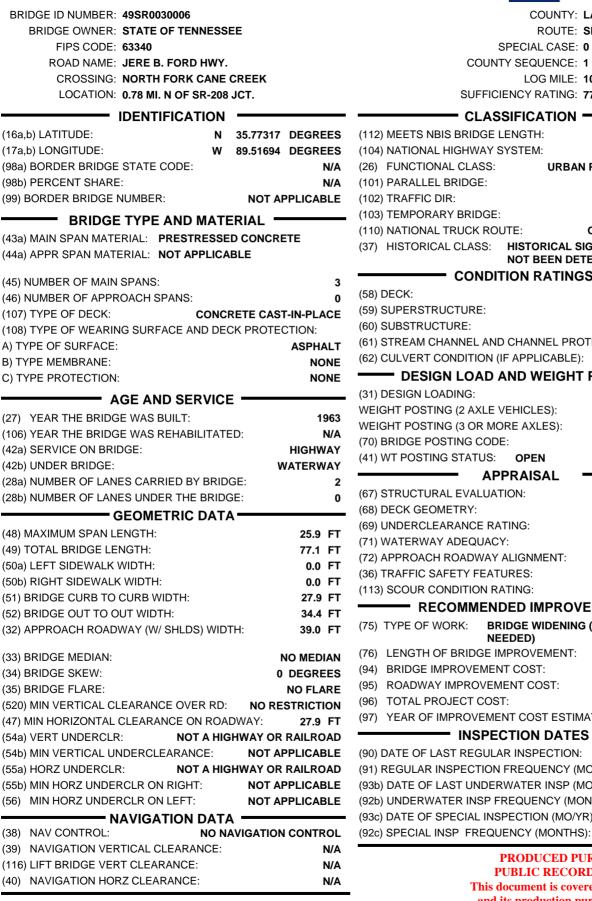
TDOT

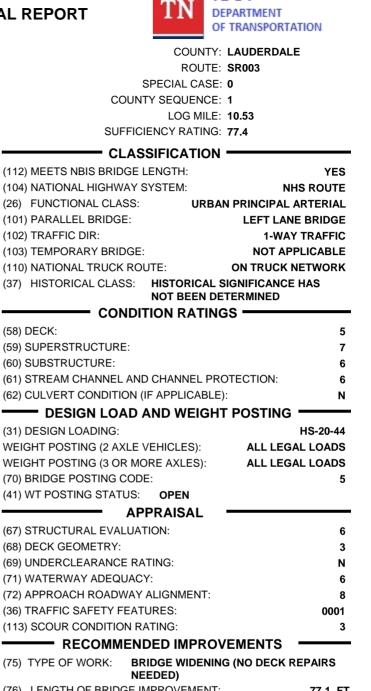
COUNTY: LAUDERDALE

DEPARTMENT OF TRANSPORTATION

PRODUCED PURSUANT TO PUBLIC RECORDS REQUEST This document is covered by 23 USC §409 and its production pursuant to a public document records request does not waive the provisions of §409

Ν



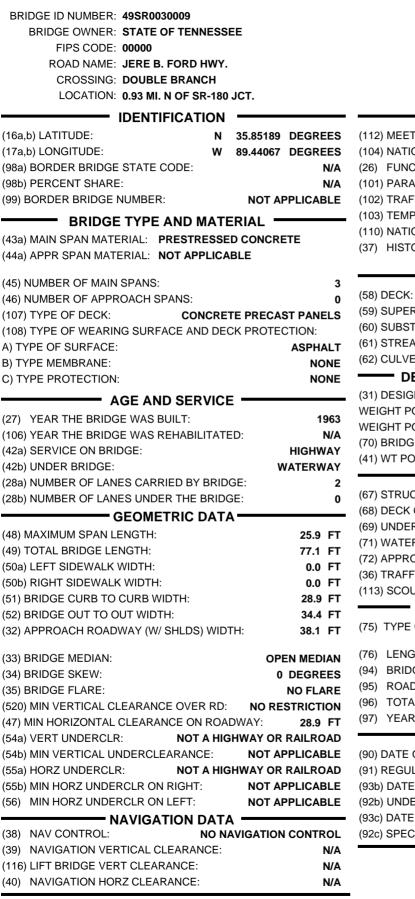


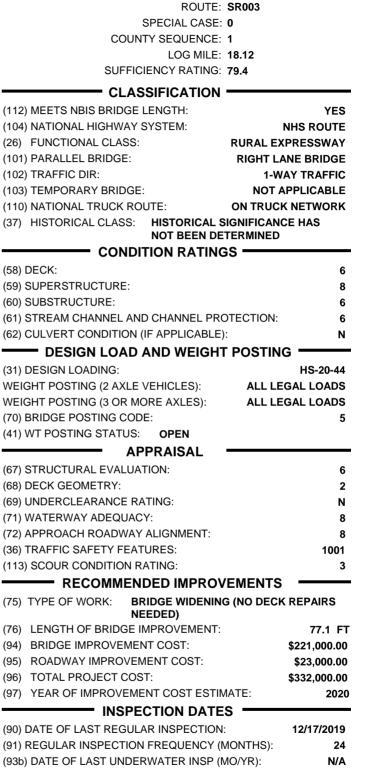
TDOT

(76)	LENGTH OF BRIDGE IMPROVEMENT:	77.1 FT
(94)	BRIDGE IMPROVEMENT COST:	\$98,000.00
(95)	ROADWAY IMPROVEMENT COST:	\$10,000.00
(96)	TOTAL PROJECT COST:	\$148,000.00
(97)	YEAR OF IMPROVEMENT COST ESTIMATE:	2020
INSPECTION DATES		
(90) DATE OF LAST REGULAR INSPECTION: 12/17/2019		
(91) REGULAR INSPECTION FREQUENCY (MONTHS): 24		
(93b) DATE OF LAST UNDERWATER INSP (MO/YR): N/A		
(92b) UNDERWATER INSP FREQUENCY (MONTHS): N		
(93c)	DATE OF SPECIAL INSPECTION (MO/YR):	N/A

PRODUCED PURSUANT TO PUBLIC RECORDS REQUEST This document is covered by 23 USC §409 and its production pursuant to a public document records request does not waive the provisions of §409

Ν





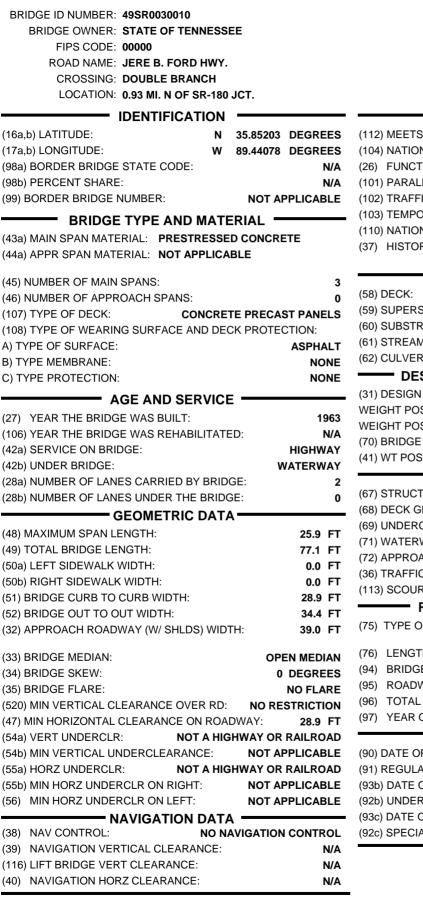
TDOT

COUNTY: LAUDERDALE

DEPARTMENT OF TRANSPORTATION

(91) REGULAR INSPECTION FREQUENCY (MONTHS):24(93b) DATE OF LAST UNDERWATER INSP (MO/YR):N/A(92b) UNDERWATER INSP FREQUENCY (MONTHS):N(93c) DATE OF SPECIAL INSPECTION (MO/YR):N/A(92c) SPECIAL INSP FREQUENCY (MONTHS):N

PRODUCED PURSUANT TO PUBLIC RECORDS REQUEST This document is covered by 23 USC §409 and its production pursuant to a public document records request does not waive the provisions of §409





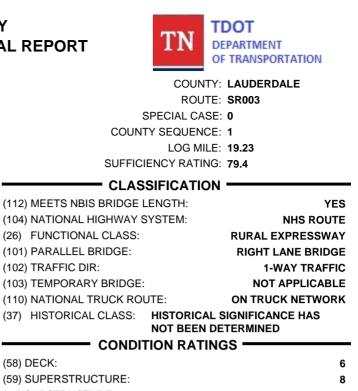
SUFFICIENCY RATING: 79.4

CLASSIFICATION

CLASSII ICATION	
(112) MEETS NBIS BRIDGE LENGTH:	YES
(104) NATIONAL HIGHWAY SYSTEM:	NHS ROUTE
(26) FUNCTIONAL CLASS:	RURAL EXPRESSWAY
(101) PARALLEL BRIDGE:	LEFT LANE BRIDGE
(102) TRAFFIC DIR:	1-WAY TRAFFIC
(103) TEMPORARY BRIDGE:	NOT APPLICABLE
(110) NATIONAL TRUCK ROUTE:	ON TRUCK NETWORK
(-)	GNIFICANCE HAS
NOT BEEN DET	ERMINED
CONDITION RATING	s ———
(58) DECK:	6
(59) SUPERSTRUCTURE:	8
(60) SUBSTRUCTURE:	6
(61) STREAM CHANNEL AND CHANNEL PRO	TECTION: 6
(62) CULVERT CONDITION (IF APPLICABLE):	Ν
DESIGN LOAD AND WEIGHT	
(31) DESIGN LOADING:	HS-20-44
WEIGHT POSTING (2 AXLE VEHICLES):	ALL LEGAL LOADS
WEIGHT POSTING (3 OR MORE AXLES):	ALL LEGAL LOADS
(70) BRIDGE POSTING CODE:	5
(41) WT POSTING STATUS: OPEN	
APPRAISAL	
(67) STRUCTURAL EVALUATION:	6
(68) DECK GEOMETRY:	2
(69) UNDERCLEARANCE RATING:	Z N
(71) WATERWAY ADEQUACY:	8
(72) APPROACH ROADWAY ALIGNMENT:	8
(36) TRAFFIC SAFETY FEATURES:	1001
(113) SCOUR CONDITION RATING:	3
NEEDED)	(NO DECK REPAIRS
(76) LENGTH OF BRIDGE IMPROVEMENT:	77.1 FT
(94) BRIDGE IMPROVEMENT COST:	\$221,000.00
(95) ROADWAY IMPROVEMENT COST:	\$23,000.00
(96) TOTAL PROJECT COST:	\$332,000.00
(97) YEAR OF IMPROVEMENT COST ESTIMA	ATE: 2020
INSPECTION DATES	
(90) DATE OF LAST REGULAR INSPECTION:	12/17/2019
(91) REGULAR INSPECTION FREQUENCY (M	ONTHS): 24
(93b) DATE OF LAST UNDERWATER INSP (M	0/YR): N/A
(92b) UNDERWATER INSP FREQUENCY (MO	NTHS): N
(93c) DATE OF SPECIAL INSPECTION (MO/YF	R): N/A
(92c) SPECIAL INSP FREQUENCY (MONTHS)): N

PRODUCED PURSUANT TO PUBLIC RECORDS REQUEST This document is covered by 23 USC §409 and its production pursuant to a public document records request does not waive the provisions of §409

BRIDGE ID NUMBER: 49SR0030011 BRIDGE OWNER: STATE OF TENNESSEE FIPS CODE: 00000 ROAD NAME: JERE B. FORD HWY. CROSSING: SUMROW CREEK LOCATION: 1.14 MI. S OF SR-88 JCT. IDENTIFICATION (16a,b) LATITUDE: Ν 35.86636 DEGREES (17a,b) LONGITUDE: w 89.39869 DEGREES (98a) BORDER BRIDGE STATE CODE: N/A (98b) PERCENT SHARE: N/A (99) BORDER BRIDGE NUMBER: (102) TRAFFIC DIR: NOT APPLICABLE BRIDGE TYPE AND MATERIAL (43a) MAIN SPAN MATERIAL: PRESTRESSED CONCRETE (44a) APPR SPAN MATERIAL: NOT APPLICABLE (45) NUMBER OF MAIN SPANS: 3 (46) NUMBER OF APPROACH SPANS: 0 (107) TYPE OF DECK: CONCRETE CAST-IN-PLACE (108) TYPE OF WEARING SURFACE AND DECK PROTECTION: A) TYPE OF SURFACE: **ASPHALT B) TYPE MEMBRANE:** NONE NONE C) TYPE PROTECTION: — AGE AND SERVICE -(27) YEAR THE BRIDGE WAS BUILT: 1963 (106) YEAR THE BRIDGE WAS REHABILITATED: N/A (42a) SERVICE ON BRIDGE: HIGHWAY (42b) UNDER BRIDGE: WATERWAY (28a) NUMBER OF LANES CARRIED BY BRIDGE: 2 (28b) NUMBER OF LANES UNDER THE BRIDGE: 0 GEOMETRIC DATA (48) MAXIMUM SPAN LENGTH: 25.9 FT (49) TOTAL BRIDGE LENGTH: 77.1 FT (50a) LEFT SIDEWALK WIDTH: 0.0 FT (50b) RIGHT SIDEWALK WIDTH: 00 FT (51) BRIDGE CURB TO CURB WIDTH: 27.9 FT (52) BRIDGE OUT TO OUT WIDTH: 34.4 FT (32) APPROACH ROADWAY (W/ SHLDS) WIDTH: 38.1 FT (33) BRIDGE MEDIAN: **OPEN MEDIAN** (34) BRIDGE SKEW: 0 DEGREES (35) BRIDGE FLARE: **NO FLARE** (520) MIN VERTICAL CLEARANCE OVER RD: NO RESTRICTION (47) MIN HORIZONTAL CLEARANCE ON ROADWAY: 27.9 FT (54a) VERT UNDERCLR: NOT A HIGHWAY OR RAILROAD (54b) MIN VERTICAL UNDERCLEARANCE: NOT APPLICABLE (55a) HORZ UNDERCLR: NOT A HIGHWAY OR RAILROAD (55b) MIN HORZ UNDERCLR ON RIGHT: NOT APPLICABLE (56) MIN HORZ UNDERCLR ON LEFT: NOT APPLICABLE (93c) DATE OF SPECIAL INSPECTION (MO/YR): NAVIGATION DATA -(38) NAV CONTROL: **NO NAVIGATION CONTROL** (92c) SPECIAL INSP FREQUENCY (MONTHS): (39) NAVIGATION VERTICAL CLEARANCE: N/A (116) LIFT BRIDGE VERT CLEARANCE: N/A (40) NAVIGATION HORZ CLEARANCE: N/A



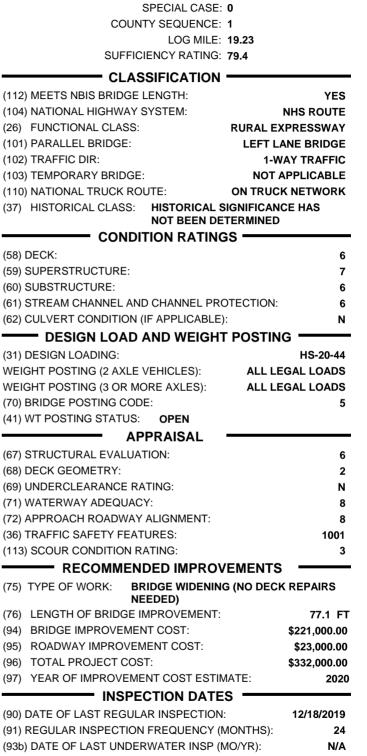
(37) HISTORICAL CLASS: HISTORICAL S NOT BEEN DE	
CONDITION RATING	GS
(58) DECK:	6
(59) SUPERSTRUCTURE:	8
(60) SUBSTRUCTURE:	6
(61) STREAM CHANNEL AND CHANNEL PR	OTECTION: 5
(62) CULVERT CONDITION (IF APPLICABLE): N
DESIGN LOAD AND WEIGH	
(31) DESIGN LOADING:	HS-20-44
WEIGHT POSTING (2 AXLE VEHICLES):	ALL LEGAL LOADS
WEIGHT POSTING (3 OR MORE AXLES):	ALL LEGAL LOADS
(70) BRIDGE POSTING CODE:	5
(41) WT POSTING STATUS: OPEN	
APPRAISAL	
(67) STRUCTURAL EVALUATION:	6
(68) DECK GEOMETRY:	2
(69) UNDERCLEARANCE RATING:	Ν
(71) WATERWAY ADEQUACY:	8
(72) APPROACH ROADWAY ALIGNMENT:	8
(36) TRAFFIC SAFETY FEATURES:	1001
(113) SCOUR CONDITION RATING:	3
RECOMMENDED IMPRO	VEMENTS
(75) TYPE OF WORK: BRIDGE WIDENIN NEEDED)	G (NO DECK REPAIRS
(76) LENGTH OF BRIDGE IMPROVEMENT:	77.1 FT
(94) BRIDGE IMPROVEMENT COST:	\$221,000.00
(95) ROADWAY IMPROVEMENT COST:	\$23,000.00
(96) TOTAL PROJECT COST:	\$332,000.00
(97) YEAR OF IMPROVEMENT COST ESTIN	MATE: 2020
INSPECTION DATE	S
(90) DATE OF LAST REGULAR INSPECTION	l: 12/18/2019
(91) REGULAR INSPECTION FREQUENCY (MONTHS): 24
(93b) DATE OF LAST UNDERWATER INSP (MO/YR): N/A
(92b) UNDERWATER INSP FREQUENCY (M	ONTHS): N
(AA) DATE OF OPEOLAL INOPEOTION (MOA	

PRODUCED PURSUANT TO PUBLIC RECORDS REQUEST This document is covered by 23 USC §409 and its production pursuant to a public document records request does not waive the provisions of §409

N/A

Ν

BRIDGE ID NUMBER: 49SR0030012 BRIDGE OWNER: STATE OF TENNESSEE FIPS CODE: 00000 ROAD NAME: JERE B. FORD HWY. CROSSING: SUMROW CREEK LOCATION: 1.14 MI. S OF SR-88 JCT. - IDENTIFICATION (16a,b) LATITUDE: Ν 35.86653 DEGREES (17a,b) LONGITUDE: w 89.43219 DEGREES (98a) BORDER BRIDGE STATE CODE: N/A (98b) PERCENT SHARE: N/A (99) BORDER BRIDGE NUMBER: NOT APPLICABLE BRIDGE TYPE AND MATERIAL (43a) MAIN SPAN MATERIAL: PRESTRESSED CONCRETE (44a) APPR SPAN MATERIAL: NOT APPLICABLE (45) NUMBER OF MAIN SPANS: 3 (46) NUMBER OF APPROACH SPANS: 0 (107) TYPE OF DECK: CONCRETE CAST-IN-PLACE (108) TYPE OF WEARING SURFACE AND DECK PROTECTION: ASPHALT A) TYPE OF SURFACE: **B) TYPE MEMBRANE:** NONE NONE C) TYPE PROTECTION: — AGE AND SERVICE (27) YEAR THE BRIDGE WAS BUILT: 1963 (106) YEAR THE BRIDGE WAS REHABILITATED: N/A (42a) SERVICE ON BRIDGE: HIGHWAY WATERWAY (42b) UNDER BRIDGE: (28a) NUMBER OF LANES CARRIED BY BRIDGE: 2 (28b) NUMBER OF LANES UNDER THE BRIDGE: 0 GEOMETRIC DATA (48) MAXIMUM SPAN LENGTH: 25.9 FT (49) TOTAL BRIDGE LENGTH: 77.1 FT (50a) LEFT SIDEWALK WIDTH: 0.0 FT (50b) RIGHT SIDEWALK WIDTH: 0.0 FT (51) BRIDGE CURB TO CURB WIDTH: 27.9 FT (52) BRIDGE OUT TO OUT WIDTH: 34.4 FT (32) APPROACH ROADWAY (W/ SHLDS) WIDTH: 38.1 FT (33) BRIDGE MEDIAN: **OPEN MEDIAN** (34) BRIDGE SKEW: 0 DEGREES (35) BRIDGE FLARE: **NO FLARE** (520) MIN VERTICAL CLEARANCE OVER RD: NO RESTRICTION (47) MIN HORIZONTAL CLEARANCE ON ROADWAY: 27.9 FT (54a) VERT UNDERCLR: NOT A HIGHWAY OR RAILROAD (54b) MIN VERTICAL UNDERCLEARANCE: NOT APPLICABLE NOT A HIGHWAY OR RAILROAD (55a) HORZ UNDERCLR: (55b) MIN HORZ UNDERCLR ON RIGHT: NOT APPLICABLE (56) MIN HORZ UNDERCLR ON LEFT: NOT APPLICABLE NAVIGATION DATA -(38) NAV CONTROL: **NO NAVIGATION CONTROL** (39) NAVIGATION VERTICAL CLEARANCE: N/A (116) LIFT BRIDGE VERT CLEARANCE: N/A (40) NAVIGATION HORZ CLEARANCE: N/A



TDOT

COUNTY: LAUDERDALE

ROUTE: SR003

DEPARTMENT OF TRANSPORTATION

(93b) DATE OF LAST UNDERWATER INSP (MO/YR): (92b) UNDERWATER INSP FREQUENCY (MONTHS): Ν (93c) DATE OF SPECIAL INSPECTION (MO/YR): N/A (92c) SPECIAL INSP FREQUENCY (MONTHS): Ν **PRODUCED PURSUANT TO**

(96)

PUBLIC RECORDS REQUEST This document is covered by 23 USC §409 and its production pursuant to a public document records request does not waive the provisions of §409

N/A

N/A

N/A

3 (

0 (

1960

2000

2 (

0 (

BRIDGE ID NUMBER: 49SR0030014 BRIDGE OWNER: STATE OF TENNESSEE FIPS CODE: 00000 ROAD NAME: JERE B. FORD HWY. CROSSING: MILL CREEK LOCATION: 1.56 MI. N OF SR-88 JCT. IDENTIFICATION (16a,b) LATITUDE: Ν 35.90361 DEGREES (17a,b) LONGITUDE: w 89.42003 DEGREES (98a) BORDER BRIDGE STATE CODE: (98b) PERCENT SHARE: (99) BORDER BRIDGE NUMBER: NOT APPLICABLE BRIDGE TYPE AND MATERIAL (43a) MAIN SPAN MATERIAL: PRESTRESSED CONCRETE CONTINUOUS (44a) APPR SPAN MATERIAL: NOT APPLICABLE (45) NUMBER OF MAIN SPANS: (46) NUMBER OF APPROACH SPANS: (107) TYPE OF DECK: CONCRETE PRECAST PANELS (108) TYPE OF WEARING SURFACE AND DECK PROTECTION: A) TYPE OF SURFACE: ASPHALT **B) TYPE MEMBRANE: PREFORMED FABRIC EPOXY COATED REINFORCING C) TYPE PROTECTION:** — AGE AND SERVICE -(27) YEAR THE BRIDGE WAS BUILT: (106) YEAR THE BRIDGE WAS REHABILITATED: (42a) SERVICE ON BRIDGE: HIGHWAY WATERWAY (42b) UNDER BRIDGE: (28a) NUMBER OF LANES CARRIED BY BRIDGE: (28b) NUMBER OF LANES UNDER THE BRIDGE: GEOMETRIC DATA -

(48) MAXIMUM SPAN LENGTH: 43.0 FT (49) TOTAL BRIDGE LENGTH: 128.9 FT (50a) LEFT SIDEWALK WIDTH: 0.0 FT (50b) RIGHT SIDEWALK WIDTH: 00 FT (51) BRIDGE CURB TO CURB WIDTH: 27.9 FT (52) BRIDGE OUT TO OUT WIDTH: 34.4 FT (32) APPROACH ROADWAY (W/ SHLDS) WIDTH: 39.0 FT (33) BRIDGE MEDIAN: **OPEN MEDIAN** (34) BRIDGE SKEW: **15 DEGREES** (35) BRIDGE FLARE: NO FLARE (520) MIN VERTICAL CLEARANCE OVER RD: NO RESTRICTION (47) MIN HORIZONTAL CLEARANCE ON ROADWAY: 27.9 FT (54a) VERT UNDERCLR: NOT A HIGHWAY OR RAILROAD (54b) MIN VERTICAL UNDERCLEARANCE: NOT APPLICABLE (55a) HORZ UNDERCLR: NOT A HIGHWAY OR RAILROAD (55b) MIN HORZ UNDERCLR ON RIGHT: NOT APPLICABLE (56) MIN HORZ UNDERCLR ON LEFT: NOT APPLICABLE NAVIGATION DATA (38) NAV CONTROL: NO NAVIGATION CONTROL (39) NAVIGATION VERTICAL CLEARANCE: N/A (116) LIFT BRIDGE VERT CLEARANCE: N/A



COUNTY: LAUDERDALE ROUTE: SR003

SPECIAL CASE: 0

COUNTY SEQUENCE: 1

LOG MILE: 21.91

SUFFICIENCY RATING: 80.5

CLASSIFICATION .

(101) PARALLEL BRIDGE: LEF (102) TRAFFIC DIR:	YES NHS ROUTE L EXPRESSWAY T LANE BRIDGE 1-WAY TRAFFIC OT APPLICABLE
(37) HISTORICAL CLASS: HISTORICAL SIGNIFIC NOT BEEN DETERMIN	
CONDITION RATINGS	_
	7
	8
(60) SUBSTRUCTURE: (61) STREAM CHANNEL AND CHANNEL PROTECTION	6 ON: 6
(62) CULVERT CONDITION (IF APPLICABLE):	N
DESIGN LOAD AND WEIGHT POS	
	-
(31) DESIGN LOADING: WEIGHT POSTING (2 AXLE VEHICLES): AL	HS-20-44 L LEGAL LOADS
	L LEGAL LOADS
(70) BRIDGE POSTING CODE:	5
(41) WT POSTING STATUS: OPEN	0
APPRAISAL	
(67) STRUCTURAL EVALUATION:	6
(68) DECK GEOMETRY:	2
(69) UNDERCLEARANCE RATING:	- N
(71) WATERWAY ADEQUACY:	8
(72) APPROACH ROADWAY ALIGNMENT:	8
(36) TRAFFIC SAFETY FEATURES:	1101
(113) SCOUR CONDITION RATING:	3
	NTS ———
(75) TYPE OF WORK: NOT APPLICABLE	
(76) LENGTH OF BRIDGE IMPROVEMENT:	N/A
(94) BRIDGE IMPROVEMENT COST:	
(95) ROADWAY IMPROVEMENT COST:	
(96) TOTAL PROJECT COST:	
(97) YEAR OF IMPROVEMENT COST ESTIMATE:	
INSPECTION DATES	
(90) DATE OF LAST REGULAR INSPECTION:	12/18/2019
(91) REGULAR INSPECTION FREQUENCY (MONTH	S): 24
(93b) DATE OF LAST UNDERWATER INSP (MO/YR):	N/A
(92b) UNDERWATER INSP FREQUENCY (MONTHS)	: N
(93c) DATE OF SPECIAL INSPECTION (MO/YR):	N/A
(92c) SPECIAL INSP FREQUENCY (MONTHS):	N

PRODUCED PURSUANT TO PUBLIC RECORDS REQUEST This document is covered by 23 USC §409 and its production pursuant to a public document records request does not waive the provisions of §409

PUBLICATION DATE 19-Mar-20

(40) NAVIGATION HORZ CLEARANCE:

N/A

N/A

3

0

1960

2000

2

0

N/A

BRIDGE ID NUMBER: 49SR0030013 BRIDGE OWNER: STATE OF TENNESSEE FIPS CODE: 00000 ROAD NAME: JERE B. FORD HWY. CROSSING: MILL CREEK LOCATION: 1.56 MI. N OF SR-88 JCT. IDENTIFICATION (16a,b) LATITUDE: Ν 35.90364 DEGREES (17a,b) LONGITUDE: w 89.42006 DEGREES (98a) BORDER BRIDGE STATE CODE: (98b) PERCENT SHARE: (99) BORDER BRIDGE NUMBER: NOT APPLICABLE BRIDGE TYPE AND MATERIAL (43a) MAIN SPAN MATERIAL: PRESTRESSED CONCRETE CONTINUOUS (44a) APPR SPAN MATERIAL: NOT APPLICABLE (45) NUMBER OF MAIN SPANS: (46) NUMBER OF APPROACH SPANS: (107) TYPE OF DECK: CONCRETE PRECAST PANELS (108) TYPE OF WEARING SURFACE AND DECK PROTECTION: A) TYPE OF SURFACE: ASPHALT **B) TYPE MEMBRANE: PREFORMED FABRIC EPOXY COATED REINFORCING C) TYPE PROTECTION:** — AGE AND SERVICE -(27) YEAR THE BRIDGE WAS BUILT: (106) YEAR THE BRIDGE WAS REHABILITATED: (42a) SERVICE ON BRIDGE: HIGHWAY WATERWAY (42b) UNDER BRIDGE: (28a) NUMBER OF LANES CARRIED BY BRIDGE: (28b) NUMBER OF LANES UNDER THE BRIDGE: GEOMETRIC DATA -(48) MAXIMUM SPAN LENGTH: 43.0 FT (49) TOTAL BRIDGE LENGTH:

128.9 FT (50a) LEFT SIDEWALK WIDTH: 0.0 FT (50b) RIGHT SIDEWALK WIDTH: 00 FT (51) BRIDGE CURB TO CURB WIDTH: 31.8 FT (52) BRIDGE OUT TO OUT WIDTH: 34.4 FT (32) APPROACH ROADWAY (W/ SHLDS) WIDTH: 36.7 FT (33) BRIDGE MEDIAN: NO MEDIAN (34) BRIDGE SKEW: **15 DEGREES** (35) BRIDGE FLARE: NO FLARE (520) MIN VERTICAL CLEARANCE OVER RD: NO RESTRICTION (47) MIN HORIZONTAL CLEARANCE ON ROADWAY: 31.8 FT (54a) VERT UNDERCLR: NOT A HIGHWAY OR RAILROAD (54b) MIN VERTICAL UNDERCLEARANCE: NOT APPLICABLE (55a) HORZ UNDERCLR: NOT A HIGHWAY OR RAILROAD (55b) MIN HORZ UNDERCLR ON RIGHT: NOT APPLICABLE (56) MIN HORZ UNDERCLR ON LEFT: NOT APPLICABLE NAVIGATION DATA (38) NAV CONTROL: NO NAVIGATION CONTROL (39) NAVIGATION VERTICAL CLEARANCE: N/A (116) LIFT BRIDGE VERT CLEARANCE: N/A

TDOT DEPARTMENT OF TRANSPORTATION

COUNTY: LAUDERDALE ROUTE: SR003

SPECIAL CASE: 0

COUNTY SEQUENCE: 1

LOG MILE: 21.91

SUFFICIENCY RATING: 88.0

CLASSIFICATION .

 (112) MEETS NBIS BRIDGE LENGTH: (104) NATIONAL HIGHWAY SYSTEM: (26) FUNCTIONAL CLASS: (101) PARALLEL BRIDGE: (102) TRAFFIC DIR: (103) TEMPORARY BRIDGE: (110) NATIONAL TRUCK ROUTE: (37) HISTORICAL CLASS: HISTORICAL S NOT BEEN DET 	
	-
	7
	8
(60) SUBSTRUCTURE:	
(61) STREAM CHANNEL AND CHANNEL PRC(62) CULVERT CONDITION (IF APPLICABLE):	
DESIGN LOAD AND WEIGHT	
(31) DESIGN LOADING:	HS-20-44
WEIGHT POSTING (2 AXLE VEHICLES):	ALL LEGAL LOADS ALL LEGAL LOADS
WEIGHT POSTING (3 OR MORE AXLES): (70) BRIDGE POSTING CODE:	ALL LEGAL LOADS
(41) WT POSTING STATUS: OPEN	5
(67) STRUCTURAL EVALUATION:	6
(68) DECK GEOMETRY:	2
(69) UNDERCLEARANCE RATING: (71) WATERWAY ADEQUACY:	N
(72) APPROACH ROADWAY ALIGNMENT:	8
(36) TRAFFIC SAFETY FEATURES:	8 1101
(113) SCOUR CONDITION RATING:	3
	-
(75) TYPE OF WORK: NOT APPLICABLE(76) LENGTH OF BRIDGE IMPROVEMENT:	N/A
(76) LENGTH OF BRIDGE IMPROVEMENT: (94) BRIDGE IMPROVEMENT COST:	N/A
(94) BRIDGE IMPROVEMENT COST. (95) ROADWAY IMPROVEMENT COST:	
(96) TOTAL PROJECT COST:	
(97) YEAR OF IMPROVEMENT COST ESTIM	ΔΤΕ·
<pre></pre>	_
(90) DATE OF LAST REGULAR INSPECTION:	12/18/2019
(91) REGULAR INSPECTION FREQUENCY (M	,
(93b) DATE OF LAST UNDERWATER INSP (M	
(92b) UNDERWATER INSP FREQUENCY (MC	
(93c) DATE OF SPECIAL INSPECTION (MO/Y (92c) SPECIAL INSP FREQUENCY (MONTHS	
(320) OF LOIAL INGE FREQUENCE (MUNITS	y. N

PRODUCED PURSUANT TO PUBLIC RECORDS REQUEST This document is covered by 23 USC §409 and its production pursuant to a public document records request does not waive the provisions of §409

PUBLICATION DATE 19-Mar-20

(40) NAVIGATION HORZ CLEARANCE:

BRIDGE ID NUMBER: 49SR0030016 BRIDGE OWNER: STATE OF TENNESSEE FIPS CODE: 00000 ROAD NAME: JERE B. FORD HWY. CROSSING: CHAMBERS BRANCH LOCATION: 1.07 MI. FROM DYER CO. LN IDENTIFICATION (16a,b) LATITUDE: Ν 35.93281 DEGREES (17a,b) LONGITUDE: w 89.41633 DEGREES (98a) BORDER BRIDGE STATE CODE: N/A (98b) PERCENT SHARE: N/A (99) BORDER BRIDGE NUMBER: NOT APPLICABLE BRIDGE TYPE AND MATERIAL (43a) MAIN SPAN MATERIAL: CONCRETE (44a) APPR SPAN MATERIAL: NOT APPLICABLE (45) NUMBER OF MAIN SPANS: 3 (46) NUMBER OF APPROACH SPANS: 0 (107) TYPE OF DECK: CONCRETE CAST-IN-PLACE (108) TYPE OF WEARING SURFACE AND DECK PROTECTION: A) TYPE OF SURFACE: ASPHALT **B) TYPE MEMBRANE: PREFORMED FABRIC** NONE **C) TYPE PROTECTION:** — AGE AND SERVICE -(27) YEAR THE BRIDGE WAS BUILT: 1960 (106) YEAR THE BRIDGE WAS REHABILITATED: 2014 (42a) SERVICE ON BRIDGE: HIGHWAY WATERWAY (42b) UNDER BRIDGE: (28a) NUMBER OF LANES CARRIED BY BRIDGE: 2 (28b) NUMBER OF LANES UNDER THE BRIDGE: 0 GEOMETRIC DATA -(48) MAXIMUM SPAN LENGTH: 28.9 FT (49) TOTAL BRIDGE LENGTH: 86.0 FT (50a) LEFT SIDEWALK WIDTH: 0.0 FT (50b) RIGHT SIDEWALK WIDTH: 00 FT (51) BRIDGE CURB TO CURB WIDTH: 27.9 FT (52) BRIDGE OUT TO OUT WIDTH: 34.4 FT (32) APPROACH ROADWAY (W/ SHLDS) WIDTH: 39.0 FT (33) BRIDGE MEDIAN: **OPEN MEDIAN** (34) BRIDGE SKEW: **15 DEGREES** (35) BRIDGE FLARE: NO FLARE (520) MIN VERTICAL CLEARANCE OVER RD: NO RESTRICTION (47) MIN HORIZONTAL CLEARANCE ON ROADWAY: 27.9 FT (54a) VERT UNDERCLR: NOT A HIGHWAY OR RAILROAD (54b) MIN VERTICAL UNDERCLEARANCE: NOT APPLICABLE (55a) HORZ UNDERCLR: NOT A HIGHWAY OR RAILROAD (55b) MIN HORZ UNDERCLR ON RIGHT: NOT APPLICABLE (56) MIN HORZ UNDERCLR ON LEFT: NOT APPLICABLE NAVIGATION DATA (38) NAV CONTROL: NO NAVIGATION CONTROL (39) NAVIGATION VERTICAL CLEARANCE: N/A (116) LIFT BRIDGE VERT CLEARANCE: N/A (40) NAVIGATION HORZ CLEARANCE: N/A **PUBLICATION DATE**

19-Mar-20



COUNTY: LAUDERDALE ROUTE: SR003 SPECIAL CASE: 0 COUNTY SEQUENCE: 1 LOG MILE: 23.94 SUFFICIENCY RATING: 79.7 CLASSIFICATION

CLASSIFICATION	
(112) MEETS NBIS BRIDGE LENGTH:	YES
(104) NATIONAL HIGHWAY SYSTEM:	NHS ROUTE
(26) FUNCTIONAL CLASS:	RURAL EXPRESSWAY
(101) PARALLEL BRIDGE:	LEFT LANE BRIDGE
(102) TRAFFIC DIR:	1-WAY TRAFFIC
(103) TEMPORARY BRIDGE:	NOT APPLICABLE
(110) NATIONAL TRUCK ROUTE:	ON TRUCK NETWORK
(37) HISTORICAL CLASS: HISTORICAL S	IGNIFICANCE HAS
NOT BEEN DE	
CONDITION RATING	S
(58) DECK:	6
(59) SUPERSTRUCTURE:	7
(60) SUBSTRUCTURE:	7
(61) STREAM CHANNEL AND CHANNEL PRO	TECTION: 6
(62) CULVERT CONDITION (IF APPLICABLE):	N
DESIGN LOAD AND WEIGHT	
(31) DESIGN LOADING:	HS-20-44
WEIGHT POSTING (2 AXLE VEHICLES):	ALL LEGAL LOADS
WEIGHT POSTING (3 OR MORE AXLES):	ALL LEGAL LOADS
(70) BRIDGE POSTING CODE:	5
(41) WT POSTING STATUS: OPEN	· ·
APPRAISAL	
(67) STRUCTURAL EVALUATION:	7
(68) DECK GEOMETRY:	2
(69) UNDERCLEARANCE RATING:	N
(71) WATERWAY ADEQUACY:	8
(72) APPROACH ROADWAY ALIGNMENT:	8
(36) TRAFFIC SAFETY FEATURES:	8 1101
(113) SCOUR CONDITION RATING:	8
(75) TYPE OF WORK: BRIDGE REPLACE	
(76) LENGTH OF BRIDGE IMPROVEMENT:	115.8 FT
(94) BRIDGE IMPROVEMENT COST:	\$987,000.00
(95) ROADWAY IMPROVEMENT COST:	\$99,000.00
(96) TOTAL PROJECT COST:(97) YEAR OF IMPROVEMENT COST ESTIM	\$1,481,000.00
INSPECTION DATES	
(90) DATE OF LAST REGULAR INSPECTION:	
(91) REGULAR INSPECTION FREQUENCY (M	,
(93b) DATE OF LAST UNDERWATER INSP (M	,
(92b) UNDERWATER INSP FREQUENCY (MC	
(93c) DATE OF SPECIAL INSPECTION (MO/Y	
(92c) SPECIAL INSP FREQUENCY (MONTHS	s): N

PRODUCED PURSUANT TO PUBLIC RECORDS REQUEST This document is covered by 23 USC §409 and its production pursuant to a public document records request does not waive the provisions of §409

BRIDGE ID NUMBER: 49SR0030015 BRIDGE OWNER: STATE OF TENNESSEE FIPS CODE: 00000 ROAD NAME: JERE B. FORD HWY. CROSSING: CHAMBERS BRANCH LOCATION: 1.07 MI. FROM DYER CO. LN IDENTIFICATION (16a,b) LATITUDE: 35.93281 DEGREES Ν (17a,b) LONGITUDE: w 89.41650 DEGREES (98a) BORDER BRIDGE STATE CODE: N/A (98b) PERCENT SHARE: N/A (99) BORDER BRIDGE NUMBER: NOT APPLICABLE BRIDGE TYPE AND MATERIAL (43a) MAIN SPAN MATERIAL: CONCRETE (44a) APPR SPAN MATERIAL: NOT APPLICABLE (45) NUMBER OF MAIN SPANS: 3 (46) NUMBER OF APPROACH SPANS: 0 (107) TYPE OF DECK: CONCRETE CAST-IN-PLACE (108) TYPE OF WEARING SURFACE AND DECK PROTECTION: A) TYPE OF SURFACE: ASPHALT **B) TYPE MEMBRANE: PREFORMED FABRIC** NONE **C) TYPE PROTECTION:** AGE AND SERVICE -(27) YEAR THE BRIDGE WAS BUILT: 1960 (106) YEAR THE BRIDGE WAS REHABILITATED: N/A (42a) SERVICE ON BRIDGE: HIGHWAY WATERWAY (42b) UNDER BRIDGE: (28a) NUMBER OF LANES CARRIED BY BRIDGE: 2 (28b) NUMBER OF LANES UNDER THE BRIDGE: 0 GEOMETRIC DATA -(48) MAXIMUM SPAN LENGTH: 28.9 FT (49) TOTAL BRIDGE LENGTH: 86.0 FT 0.0 FT (50a) LEFT SIDEWALK WIDTH: (50b) RIGHT SIDEWALK WIDTH: 0.0 FT (51) BRIDGE CURB TO CURB WIDTH: 27.9 FT 34.4 FT (52) BRIDGE OUT TO OUT WIDTH: (32) APPROACH ROADWAY (W/ SHLDS) WIDTH: 39.0 FT **OPEN MEDIAN** (33) BRIDGE MEDIAN: (34) BRIDGE SKEW: 15 DEGREES (35) BRIDGE FLARE: **NO FLARE** (520) MIN VERTICAL CLEARANCE OVER RD: NO RESTRICTION (47) MIN HORIZONTAL CLEARANCE ON ROADWAY: 27.9 FT (54a) VERT UNDERCLR: NOT A HIGHWAY OR RAILROAD (54b) MIN VERTICAL UNDERCLEARANCE: NOT APPLICABLE (55a) HORZ UNDERCLR: NOT A HIGHWAY OR RAILROAD (55b) MIN HORZ UNDERCLR ON RIGHT: NOT APPLICABLE (56) MIN HORZ UNDERCLR ON LEFT: NOT APPLICABLE NAVIGATION DATA (38) NAV CONTROL: NO NAVIGATION CONTROL (39) NAVIGATION VERTICAL CLEARANCE: N/A (116) LIFT BRIDGE VERT CLEARANCE: N/A (40) NAVIGATION HORZ CLEARANCE: N/A **PUBLICATION DATE**

19-Mar-20



COUNTY: LAUDERDALE ROUTE: SR003 SPECIAL CASE: 0 COUNTY SEQUENCE: 1 LOG MILE: 23.94 SUFFICIENCY RATING: 80.5 CLASSIFICATION (112) MEETS NBIS BRIDGE LENGTH: YES (104) NATIONAL HIGHWAY SYSTEM: NHS ROUTE (26) FUNCTIONAL CLASS: RURAL EXPRESSWAY (101) PARALLEL BRIDGE: RIGHT LANE BRIDGE

(101) PARALLEL BRIDGE: **RIGHT LANE BRIDGE** (102) TRAFFIC DIR: **1-WAY TRAFFIC** (103) TEMPORARY BRIDGE: NOT APPLICABLE (110) NATIONAL TRUCK ROUTE: **ON TRUCK NETWORK** HISTORICAL SIGNIFICANCE HAS (37) HISTORICAL CLASS: NOT BEEN DETERMINED CONDITION RATINGS -(58) DECK: 7 (59) SUPERSTRUCTURE: 7 (60) SUBSTRUCTURE: 6 (61) STREAM CHANNEL AND CHANNEL PROTECTION: 5 (62) CULVERT CONDITION (IF APPLICABLE): Ν DESIGN LOAD AND WEIGHT POSTING (31) DESIGN LOADING: HS-20-44 ALL LEGAL LOADS WEIGHT POSTING (2 AXLE VEHICLES): WEIGHT POSTING (3 OR MORE AXLES): ALL LEGAL LOADS (70) BRIDGE POSTING CODE: 5 (41) WT POSTING STATUS: OPEN APPRAISAL (67) STRUCTURAL EVALUATION: 6 (68) DECK GEOMETRY: 2 (69) UNDERCLEARANCE RATING: Ν (71) WATERWAY ADEQUACY: 8 (72) APPROACH ROADWAY ALIGNMENT: 8 (36) TRAFFIC SAFETY FEATURES: 1101 (113) SCOUR CONDITION RATING: 8 RECOMMENDED IMPROVEMENTS (75) TYPE OF WORK: NOT APPLICABLE (76) LENGTH OF BRIDGE IMPROVEMENT: N/A (94) BRIDGE IMPROVEMENT COST: (95) ROADWAY IMPROVEMENT COST: (96) TOTAL PROJECT COST: (97) YEAR OF IMPROVEMENT COST ESTIMATE: INSPECTION DATES (90) DATE OF LAST REGULAR INSPECTION: 12/18/2019 (91) REGULAR INSPECTION FREQUENCY (MONTHS): 24 (93b) DATE OF LAST UNDERWATER INSP (MO/YR): N/A (92b) UNDERWATER INSP FREQUENCY (MONTHS): Ν (93c) DATE OF SPECIAL INSPECTION (MO/YR): N/A

> PRODUCED PURSUANT TO PUBLIC RECORDS REQUEST This document is covered by 23 USC §409 and its production pursuant to a public document records request does not waive the provisions of §409

Ν

(92c) SPECIAL INSP FREQUENCY (MONTHS):

NATIONAL BRIDGE INVENTOR TENNESSEE INVENTORY AND APPRAIS	TN
BRIDGE ID NUMBER: 49SR0190001	COUNTY: LAUDERDALE
BRIDGE OWNER: STATE OF TENNESSEE	ROUTE: SR019
FIPS CODE: 00000	SPECIAL CASE: 0
ROAD NAME: STATE HWY. 19	COUNTY SEQUENCE: 1
CROSSING: OVERFLOW	LOG MILE: 6.15
LOCATION: 0.35 MI. W OF ROSSIGER RD	SUFFICIENCY RATING: 90.0
IDENTIFICATION	CLASSIFICATION
(16a,b) LATITUDE: N 35.76469 DEGREES	(112) MEETS NBIS BRIDGE LENGTH: YES
(17a,b) LONGITUDE: W 89.76750 DEGREES	(104) NATIONAL HIGHWAY SYSTEM: NOT A NHS ROUTE
(98a) BORDER BRIDGE STATE CODE: N/A	(26) FUNCTIONAL CLASS: RURAL MAJOR COLLECTOR
(98b) PERCENT SHARE: N/A	(101) PARALLEL BRIDGE: NO PARALLEL BRIDGE
(99) BORDER BRIDGE NUMBER: NOT APPLICABLE	(102) TRAFFIC DIR: 2-WAY TRAFFIC
BRIDGE TYPE AND MATERIAL	(103) TEMPORARY BRIDGE: NOT APPLICABLE
(43a) MAIN SPAN MATERIAL: CONCRETE CONTINUOUS (44a) APPR SPAN MATERIAL: NOT APPLICABLE	(110) NATIONAL TRUCK ROUTE: NOT ON TRUCK NETWORK (37) HISTORICAL CLASS: HISTORICAL SIGNIFICANCE HAS NOT BEEN DETERMINED
(45) NUMBER OF MAIN SPANS: 5	CONDITION RATINGS
(46) NUMBER OF APPROACH SPANS: 0	(58) DECK: N
(107) TYPE OF DECK: CONCRETE CAST-IN-PLACE	(59) SUPERSTRUCTURE: N
(108) TYPE OF WEARING SURFACE AND DECK PROTECTION:	(60) SUBSTRUCTURE: N
A) TYPE OF SURFACE: ASPHALT	(61) STREAM CHANNEL AND CHANNEL PROTECTION: 7
B) TYPE MEMBRANE: NONE	(62) CULVERT CONDITION (IF APPLICABLE): 6
C) TYPE PROTECTION: EPOXY COATED REINFORCING	DESIGN LOAD AND WEIGHT POSTING
AGE AND SERVICE	(31) DESIGN LOADING: HS-20-44
(27) YEAR THE BRIDGE WAS BUILT: 1988	WEIGHT POSTING (2 AXLE VEHICLES): ALL LEGAL LOADS
(106) YEAR THE BRIDGE WAS REHABILITATED: N/A	WEIGHT POSTING (3 OR MORE AXLES): ALL LEGAL LOADS
(42a) SERVICE ON BRIDGE: HIGHWAY	(70) BRIDGE POSTING CODE: 5
(42b) UNDER BRIDGE: WATERWAY	(41) WT POSTING STATUS: OPEN
(28a) NUMBER OF LANES CARRIED BY BRIDGE: 2	APPRAISAL
(28b) NUMBER OF LANES UNDER THE BRIDGE: 0	(67) STRUCTURAL EVALUATION: 6
GEOMETRIC DATA	(68) DECK GEOMETRY: 7
(48) MAXIMUM SPAN LENGTH: 15.1 FT	(69) UNDERCLEARANCE RATING: N
(49) TOTAL BRIDGE LENGTH: 80.1 FT	(71) WATERWAY ADEQUACY: 8
(50a) LEFT SIDEWALK WIDTH: 0.0 FT	(72) APPROACH ROADWAY ALIGNMENT: 8
(50b) RIGHT SIDEWALK WIDTH: 0.0 FT	(36) TRAFFIC SAFETY FEATURES: 0000
(51) BRIDGE CURB TO CURB WIDTH: 34.1 FT	(113) SCOUR CONDITION RATING: 8
(52) BRIDGE OUT TO OUT WIDTH: 37.7 FT	RECOMMENDED IMPROVEMENTS
(32) APPROACH ROADWAY (W/ SHLDS) WIDTH: 32.2 FT	(75) TYPE OF WORK: NOT APPLICABLE
(33) BRIDGE MEDIAN: NO MEDIAN	(76) LENGTH OF BRIDGE IMPROVEMENT: N/A
(34) BRIDGE SKEW: 0 DEGREES	(94) BRIDGE IMPROVEMENT COST:
(35) BRIDGE FLARE: NO FLARE	(95) ROADWAY IMPROVEMENT COST:(96) TOTAL PROJECT COST:
(520) MIN VERTICAL CLEARANCE OVER RD: NO RESTRICTION	(90) YEAR OF IMPROVEMENT COST ESTIMATE:
(47) MIN HORIZONTAL CLEARANCE ON ROADWAY: 33.8 FT	
(54a) VERT UNDERCLR: NOT A HIGHWAY OR RAILROAD	
(54b) MIN VERTICAL UNDERCLEARANCE: NOT APPLICABLE	(90) DATE OF LAST REGULAR INSPECTION: 12/17/2019
(55a) HORZ UNDERCLR: NOT A HIGHWAY OR RAILROAD (55b) MIN HORZ UNDERCLR ON RIGHT: NOT APPLICABLE	(91) REGULAR INSPECTION FREQUENCY (MONTHS):24(93b) DATE OF LAST UNDERWATER INSP (MO/YR):N/A
(56) MIN HORZ UNDERCLR ON RIGHT. NOT APPLICABLE	(93b) DATE OF LAST UNDERWATER INSP (MO/YR): N/A (92b) UNDERWATER INSP FREQUENCY (MONTHS): N
	(92c) DATE OF SPECIAL INSPECTION (MO/YR): N/A
(38) NAV CONTROL: NO NAVIGATION CONTROL	(92c) SPECIAL INSP FREQUENCY (MONTHS):
(39) NAVIGATION VERTICAL CLEARANCE: N/A	
(116) LIFT BRIDGE VERT CLEARANCE: N/A	PRODUCED PURSUANT TO
(40) NAVIGATION HORZ CLEARANCE: N/A	PUBLIC RECORDS REQUEST This document is covered by 23 USC §409
	and its production pursuant to a public
PUBLICATION DATE	document records request does not

NATIONAL BRIDGE INVENTOR TENNESSEE INVENTORY AND APPRAIS	TN
BRIDGE ID NUMBER: 49SR0190003	COUNTY: LAUDERDALE
BRIDGE OWNER: STATE OF TENNESSEE	ROUTE: SR019
FIPS CODE: 00000	SPECIAL CASE: 0
ROAD NAME: STATE HWY. 19	COUNTY SEQUENCE: 1
CROSSING: JONES SLOUGH	LOG MILE: 6.43
LOCATION: 0.06 MI. W OF ROSSIGER RD	SUFFICIENCY RATING: 87.8
IDENTIFICATION	CLASSIFICATION
(16a,b) LATITUDE: N 35.76494 DEGREES	(112) MEETS NBIS BRIDGE LENGTH: YES
(17a,b) LONGITUDE: W 89.76256 DEGREES	(104) NATIONAL HIGHWAY SYSTEM: NOT A NHS ROUTE
(98a) BORDER BRIDGE STATE CODE: N/A	(26) FUNCTIONAL CLASS: RURAL MAJOR COLLECTOR
(98b) PERCENT SHARE: N/A	(101) PARALLEL BRIDGE: NO PARALLEL BRIDGE
(99) BORDER BRIDGE NUMBER: NOT APPLICABLE	(102) TRAFFIC DIR: 2-WAY TRAFFIC
BRIDGE TYPE AND MATERIAL	(103) TEMPORARY BRIDGE: NOT APPLICABLE
(43a) MAIN SPAN MATERIAL: PRESTRESSED CONCRETE CONTINUOUS	(110) NATIONAL TRUCK ROUTE:NOT ON TRUCK NETWORK(37) HISTORICAL CLASS:HISTORICAL SIGNIFICANCE HAS
(44a) APPR SPAN MATERIAL: NOT APPLICABLE	
(45) NUMBER OF MAIN SPANS: 7	CONDITION RATINGS
(46) NUMBER OF APPROACH SPANS: 0	(58) DECK: 7
(107) TYPE OF DECK: CONCRETE PRECAST PANELS	(59) SUPERSTRUCTURE: 7
(108) TYPE OF WEARING SURFACE AND DECK PROTECTION:	(60) SUBSTRUCTURE: 7
A) TYPE OF SURFACE: MONOLITHIC CONCRETE	(61) STREAM CHANNEL AND CHANNEL PROTECTION: 7
B) TYPE MEMBRANE: NONE	(62) CULVERT CONDITION (IF APPLICABLE): N
C) TYPE PROTECTION: EPOXY COATED REINFORCING	DESIGN LOAD AND WEIGHT POSTING
AGE AND SERVICE	(31) DESIGN LOADING: HS-20-44
(27) YEAR THE BRIDGE WAS BUILT: 1988	WEIGHT POSTING (2 AXLE VEHICLES): ALL LEGAL LOADS
(106) YEAR THE BRIDGE WAS REHABILITATED: N/A	WEIGHT POSTING (3 OR MORE AXLES): ALL LEGAL LOADS
(42a) SERVICE ON BRIDGE: HIGHWAY	(70) BRIDGE POSTING CODE: 5
(42b) UNDER BRIDGE: WATERWAY	
(28a) NUMBER OF LANES CARRIED BY BRIDGE: 2	APPRAISAL
(28b) NUMBER OF LANES UNDER THE BRIDGE: 0	(67) STRUCTURAL EVALUATION: 7
GEOMETRIC DATA	(68) DECK GEOMETRY: 7
(48) MAXIMUM SPAN LENGTH: 45.9 FT	(69) UNDERCLEARANCE RATING: N
(49) TOTAL BRIDGE LENGTH: 317.9 FT	(71) WATERWAY ADEQUACY:8(72) APPROACH ROADWAY ALIGNMENT:8
(50a) LEFT SIDEWALK WIDTH: 0.0 FT	(72) APPROACH ROADWAY ALIGNMENT:8(36) TRAFFIC SAFETY FEATURES:0000
(50b) RIGHT SIDEWALK WIDTH: 0.0 FT	(113) SCOUR CONDITION RATING: 3
(51) BRIDGE CURB TO CURB WIDTH: 34.1 FT	
(52) BRIDGE OUT TO OUT WIDTH: 36.4 FT	
(32) APPROACH ROADWAY (W/ SHLDS) WIDTH: 32.2 FT	(75) TYPE OF WORK: NOT APPLICABLE (76) LENGTH OF BRIDGE IMPROVEMENT: N/A
(33) BRIDGE MEDIAN: NO MEDIAN	(76)LENGTH OF BRIDGE IMPROVEMENT:N/A(94)BRIDGE IMPROVEMENT COST:
(34) BRIDGE SKEW: 0 DEGREES	(95) ROADWAY IMPROVEMENT COST:
(35) BRIDGE FLARE: NO FLARE	(96) TOTAL PROJECT COST:
(520) MIN VERTICAL CLEARANCE OVER RD: NO RESTRICTION	(97) YEAR OF IMPROVEMENT COST ESTIMATE:
(47) MIN HORIZONTAL CLEARANCE ON ROADWAY: 33.8 FT	
(54a) VERT UNDERCLR:NOT A HIGHWAY OR RAILROAD(54b) MIN VERTICAL UNDERCLEARANCE:NOT APPLICABLE	(90) DATE OF LAST REGULAR INSPECTION: 12/17/2019
(55a) HORZ UNDERCLR: NOT A HIGHWAY OR RAILROAD	(91) REGULAR INSPECTION FREQUENCY (MONTHS): 24
(55b) MIN HORZ UNDERCLR ON RIGHT: NOT A PPLICABLE	(93b) DATE OF LAST UNDERWATER INSP (MO/YR): N/A
(56) MIN HORZ UNDERCLR ON LEFT: NOT APPLICABLE	(92b) UNDERWATER INSP FREQUENCY (MONTHS):
	(93c) DATE OF SPECIAL INSPECTION (MO/YR): N/A
(38) NAV CONTROL: NO NAVIGATION CONTROL	(92c) SPECIAL INSP FREQUENCY (MONTHS):
(39) NAVIGATION VERTICAL CLEARANCE: N/A	
(116) LIFT BRIDGE VERT CLEARANCE: N/A	PRODUCED PURSUANT TO DUPLIC DECORDS DEOLIEST
(40) NAVIGATION HORZ CLEARANCE: N/A	PUBLIC RECORDS REQUEST This document is covered by 23 USC §409
	and its production pursuant to a public
PUBLICATION DATE	document records request does not

NATIONAL BRIDGE INVENTOR TENNESSEE INVENTORY AND APPRAIS	TN
BRIDGE ID NUMBER: 49SR0190005	COUNTY: LAUDERDALE
BRIDGE OWNER: STATE OF TENNESSEE	ROUTE: SR019
FIPS CODE: 00000	SPECIAL CASE: 0
ROAD NAME: STATE HWY. 19	COUNTY SEQUENCE: 1
CROSSING: OVERFLOW	LOG MILE: 7.14
LOCATION: IN THE ASHPORT COMMUNITY	SUFFICIENCY RATING: 89.2
IDENTIFICATION	
(16a,b) LATITUDE: N 35.76658 DEGREES	(112) MEETS NBIS BRIDGE LENGTH: YES
(17a,b) LONGITUDE: W 89.75036 DEGREES	(104) NATIONAL HIGHWAY SYSTEM: NOT A NHS ROUTE
(98a) BORDER BRIDGE STATE CODE: N/A	(26) FUNCTIONAL CLASS: RURAL MAJOR COLLECTOR
(98b) PERCENT SHARE: N/A	(101) PARALLEL BRIDGE: NO PARALLEL BRIDGE
(99) BORDER BRIDGE NUMBER: NOT APPLICABLE	(101) FARALLEL BRIDGE. NO FARALLEL BRIDGE (102) TRAFFIC DIR: 2-WAY TRAFFIC
	(102) TRAFTIC DIR. 2-WAT TRAFFIC
BRIDGE TYPE AND MATERIAL	(100) NATIONAL TRUCK ROUTE: NOT ON TRUCK NETWORK
(43a) MAIN SPAN MATERIAL: PRESTRESSED CONCRETE CONTINUOUS	(37) HISTORICAL CLASS: BRIDGE IS NOT ELIGIBLE FOR THE NATIONAL REGISTER
(44a) APPR SPAN MATERIAL: NOT APPLICABLE	
(45) NUMBER OF MAIN SPANS: 3	(58) DECK: 7
(46) NUMBER OF APPROACH SPANS: 0	(59) SUPERSTRUCTURE: 6
(107) TYPE OF DECK: CONCRETE PRECAST PANELS	(60) SUBSTRUCTURE: 7
(108) TYPE OF WEARING SURFACE AND DECK PROTECTION:	(61) STREAM CHANNEL AND CHANNEL PROTECTION: 7
A) TYPE OF SURFACE: MONOLITHIC CONCRETE	
B) TYPE MEMBRANE: NONE	(62) CULVERT CONDITION (IF APPLICABLE):
C) TYPE PROTECTION: EPOXY COATED REINFORCING	DESIGN LOAD AND WEIGHT POSTING
AGE AND SERVICE	(31) DESIGN LOADING: HS-20-44
(27) YEAR THE BRIDGE WAS BUILT: 1986	WEIGHT POSTING (2 AXLE VEHICLES): ALL LEGAL LOADS
(106) YEAR THE BRIDGE WAS REHABILITATED: 1995	WEIGHT POSTING (3 OR MORE AXLES): ALL LEGAL LOADS
(42a) SERVICE ON BRIDGE: HIGHWAY	(70) BRIDGE POSTING CODE: 5
(42b) UNDER BRIDGE: WATERWAY	(41) WT POSTING STATUS: OPEN
(28a) NUMBER OF LANES CARRIED BY BRIDGE: 2	APPRAISAL
(28b) NUMBER OF LANES UNDER THE BRIDGE: 0	(67) STRUCTURAL EVALUATION: 6
GEOMETRIC DATA	(68) DECK GEOMETRY: 7
(48) MAXIMUM SPAN LENGTH: 45.9 FT	(69) UNDERCLEARANCE RATING: N
(49) TOTAL BRIDGE LENGTH: 147.0 FT	(71) WATERWAY ADEQUACY: 7
(50a) LEFT SIDEWALK WIDTH: 0.0 FT	(72) APPROACH ROADWAY ALIGNMENT: 8
(50b) RIGHT SIDEWALK WIDTH: 0.0 FT	(36) TRAFFIC SAFETY FEATURES: 0000
(51) BRIDGE CURB TO CURB WIDTH: 34.1 FT	(113) SCOUR CONDITION RATING: 8
(52) BRIDGE OUT TO OUT WIDTH: 36.4 FT	RECOMMENDED IMPROVEMENTS
(32) APPROACH ROADWAY (W/ SHLDS) WIDTH: 32.2 FT	(75) TYPE OF WORK: NOT APPLICABLE
(33) BRIDGE MEDIAN: NO MEDIAN	(76) LENGTH OF BRIDGE IMPROVEMENT: N/A
(34) BRIDGE SKEW: 0 DEGREES	(94) BRIDGE IMPROVEMENT COST:
(35) BRIDGE FLARE: NO FLARE	(95) ROADWAY IMPROVEMENT COST:
(520) MIN VERTICAL CLEARANCE OVER RD: NO RESTRICTION	(96) TOTAL PROJECT COST:
(47) MIN HORIZONTAL CLEARANCE ON ROADWAY: 33.8 FT	(97) YEAR OF IMPROVEMENT COST ESTIMATE:
(54a) VERT UNDERCLR: NOT A HIGHWAY OR RAILROAD	INSPECTION DATES
(54b) MIN VERTICAL UNDERCLEARANCE: NOT APPLICABLE	(90) DATE OF LAST REGULAR INSPECTION: 12/17/2019
(55a) HORZ UNDERCLR: NOT A HIGHWAY OR RAILROAD	(91) REGULAR INSPECTION FREQUENCY (MONTHS): 24
(55b) MIN HORZ UNDERCLR ON RIGHT: NOT APPLICABLE	(93b) DATE OF LAST UNDERWATER INSP (MO/YR):
(56) MIN HORZ UNDERCLR ON LEFT: NOT APPLICABLE	(92b) UNDERWATER INSP FREQUENCY (MONTHS):
	(92c) DATE OF SPECIAL INSPECTION (MO/YR): N/A
(38) NAV CONTROL: NO NAVIGATION CONTROL	(92c) SPECIAL INSP FREQUENCY (MONTHS): N
(39) NAVIGATION VERTICAL CLEARANCE: N/A	
(116) LIFT BRIDGE VERT CLEARANCE: N/A	PRODUCED PURSUANT TO
(40) NAVIGATION HORZ CLEARANCE: N/A	PUBLIC RECORDS REQUEST
	This document is covered by 23 USC §409
PUBLICATION DATE	and its production pursuant to a public

PUBLICATION DATE 19-Mar-20

and its production pursuant to a public document records request does not waive the provisions of \$409

NATIONAL BRIDGE INVENTOR TENNESSEE INVENTORY AND APPRAIS	TN
BRIDGE ID NUMBER: 49SR0190009	COUNTY: LAUDERDALE
BRIDGE OWNER: STATE OF TENNESSEE	ROUTE: SR019
FIPS CODE: 00000	SPECIAL CASE: 0
ROAD NAME: STATE HWY. 19	COUNTY SEQUENCE: 1
CROSSING: OVERFLOW	LOG MILE: 7.46
LOCATION: 0.53 MI W OF SUNK LAKE RD	SUFFICIENCY RATING: 87.8
IDENTIFICATION	CLASSIFICATION
(16a,b) LATITUDE: N 35.76697 DEGREES	(112) MEETS NBIS BRIDGE LENGTH: YES
(17a,b) LONGITUDE: W 89.74450 DEGREES	(104) NATIONAL HIGHWAY SYSTEM: NOT A NHS ROUTE
(98a) BORDER BRIDGE STATE CODE: N/A	(26) FUNCTIONAL CLASS: RURAL MAJOR COLLECTOR
(98b) PERCENT SHARE: N/A	(101) PARALLEL BRIDGE: NO PARALLEL BRIDGE
(99) BORDER BRIDGE NUMBER: NOT APPLICABLE	(102) TRAFFIC DIR: 2-WAY TRAFFIC
BRIDGE TYPE AND MATERIAL	(103) TEMPORARY BRIDGE: NOT APPLICABLE
(43a) MAIN SPAN MATERIAL: PRESTRESSED CONCRETE	(110) NATIONAL TRUCK ROUTE: NOT ON TRUCK NETWORK
(44a) APPR SPAN MATERIAL: NOT APPLICABLE	(37) HISTORICAL CLASS: HISTORICAL SIGNIFICANCE HAS NOT BEEN DETERMINED
(45) NUMBER OF MAIN SPANS: 6	CONDITION RATINGS
(46) NUMBER OF APPROACH SPANS: 0	(58) DECK: 7
(107) TYPE OF DECK: CONCRETE PRECAST PANELS	(59) SUPERSTRUCTURE: 7
(108) TYPE OF WEARING SURFACE AND DECK PROTECTION:	(60) SUBSTRUCTURE: 7
A) TYPE OF SURFACE: MONOLITHIC CONCRETE	(61) STREAM CHANNEL AND CHANNEL PROTECTION: 7
B) TYPE MEMBRANE: NONE	(62) CULVERT CONDITION (IF APPLICABLE): N
C) TYPE PROTECTION: EPOXY COATED REINFORCING	DESIGN LOAD AND WEIGHT POSTING
AGE AND SERVICE	(31) DESIGN LOADING: HS-20-44
(27) YEAR THE BRIDGE WAS BUILT: 1988	WEIGHT POSTING (2 AXLE VEHICLES): ALL LEGAL LOADS
(106) YEAR THE BRIDGE WAS REHABILITATED: N/A	WEIGHT POSTING (3 OR MORE AXLES): ALL LEGAL LOADS
(42a) SERVICE ON BRIDGE: HIGHWAY	(70) BRIDGE POSTING CODE: 5
(42b) UNDER BRIDGE: WATERWAY	(41) WT POSTING STATUS: OPEN
(28a) NUMBER OF LANES CARRIED BY BRIDGE: 2	APPRAISAL
(28b) NUMBER OF LANES UNDER THE BRIDGE: 0	(67) STRUCTURAL EVALUATION: 7
GEOMETRIC DATA	(68) DECK GEOMETRY: 7
(48) MAXIMUM SPAN LENGTH: 45.9 FT	(69) UNDERCLEARANCE RATING: N
(49) TOTAL BRIDGE LENGTH: 273.0 FT	(71) WATERWAY ADEQUACY: 7
(50a) LEFT SIDEWALK WIDTH: 0.0 FT	(72) APPROACH ROADWAY ALIGNMENT: 8
(50b) RIGHT SIDEWALK WIDTH: 0.0 FT	(36) TRAFFIC SAFETY FEATURES: 0000
(51) BRIDGE CURB TO CURB WIDTH: 34.1 FT	(113) SCOUR CONDITION RATING: 8
(52) BRIDGE OUT TO OUT WIDTH: 36.4 FT	RECOMMENDED IMPROVEMENTS
(32) APPROACH ROADWAY (W/ SHLDS) WIDTH: 32.2 FT	(75) TYPE OF WORK: NOT APPLICABLE
(33) BRIDGE MEDIAN: NO MEDIAN	(76) LENGTH OF BRIDGE IMPROVEMENT: N/A
(34) BRIDGE SKEW: 0 DEGREES	(94) BRIDGE IMPROVEMENT COST:
(35) BRIDGE FLARE: NO FLARE	(95) ROADWAY IMPROVEMENT COST:
(520) MIN VERTICAL CLEARANCE OVER RD: NO RESTRICTION	(96) TOTAL PROJECT COST:
(47) MIN HORIZONTAL CLEARANCE ON ROADWAY: 33.8 FT	(97) YEAR OF IMPROVEMENT COST ESTIMATE:
(54a) VERT UNDERCLR: NOT A HIGHWAY OR RAILROAD	INSPECTION DATES
(54b) MIN VERTICAL UNDERCLEARANCE: NOT APPLICABLE	(90) DATE OF LAST REGULAR INSPECTION: 12/17/2019
(55a) HORZ UNDERCLR: NOT A HIGHWAY OR RAILROAD	(91) REGULAR INSPECTION FREQUENCY (MONTHS): 24
(55b) MIN HORZ UNDERCLR ON RIGHT: NOT APPLICABLE	(93b) DATE OF LAST UNDERWATER INSP (MO/YR): N/A
(56) MIN HORZ UNDERCLR ON LEFT: NOT APPLICABLE	(92b) UNDERWATER INSP FREQUENCY (MONTHS): N
	(93c) DATE OF SPECIAL INSPECTION (MO/YR): N/A
(38) NAV CONTROL: NO NAVIGATION CONTROL	(92c) SPECIAL INSP_FREQUENCY (MONTHS):
(39) NAVIGATION VERTICAL CLEARANCE:N/A(116) LIFT BRIDGE VERT CLEARANCE:N/A	PRODUCED PURSUANT TO
	PUBLIC RECORDS REQUEST
(40) NAVIGATION HORZ CLEARANCE: N/A	This document is covered by 23 USC §409
PUBLICATION DATE	and its production pursuant to a public document records request does not

NATIONAL BRIDGE INVENTOR TENNESSEE INVENTORY AND APPRAIS	TN
BRIDGE ID NUMBER: 49SR0190013	COUNTY: LAUDERDALE
BRIDGE OWNER: STATE OF TENNESSEE	ROUTE: SR019
FIPS CODE: 00000	SPECIAL CASE: 0
ROAD NAME: STATE HWY. 19	COUNTY SEQUENCE: 1
CROSSING: OVERFLOW	LOG MILE: 9.32
LOCATION: 1.33 MI E OF SUNK LAKE RD	SUFFICIENCY RATING: 87.8
IDENTIFICATION	CLASSIFICATION
(16a,b) LATITUDE: N 35.77306 DEGREES	(112) MEETS NBIS BRIDGE LENGTH: YES
(17a,b) LONGITUDE: W 89.71214 DEGREES	(104) NATIONAL HIGHWAY SYSTEM: NOT A NHS ROUTE
(98a) BORDER BRIDGE STATE CODE: N/A	(26) FUNCTIONAL CLASS: RURAL MAJOR COLLECTOR
(98b) PERCENT SHARE: N/A	(101) PARALLEL BRIDGE: NO PARALLEL BRIDGE
(99) BORDER BRIDGE NUMBER: NOT APPLICABLE	(102) TRAFFIC DIR: 2-WAY TRAFFIC
BRIDGE TYPE AND MATERIAL	(103) TEMPORARY BRIDGE:NOT APPLICABLE(110) NATIONAL TRUCK ROUTE:NOT ON TRUCK NETWORK
(43a) MAIN SPAN MATERIAL: PRESTRESSED CONCRETE CONTINUOUS	(37) HISTORICAL CLASS: HISTORICAL SIGNIFICANCE HAS NOT BEEN DETERMINED
(44a) APPR SPAN MATERIAL: NOT APPLICABLE (45) NUMBER OF MAIN SPANS: 9	CONDITION RATINGS
(46) NUMBER OF APPROACH SPANS: 0	(58) DECK: 7
(107) TYPE OF DECK: CONCRETE PRECAST PANELS	(59) SUPERSTRUCTURE: 8
(108) TYPE OF WEARING SURFACE AND DECK PROTECTION:	(60) SUBSTRUCTURE: 7
A) TYPE OF SURFACE: MONOLITHIC CONCRETE	(61) STREAM CHANNEL AND CHANNEL PROTECTION: 7
B) TYPE MEMBRANE: NONE	(62) CULVERT CONDITION (IF APPLICABLE): N
C) TYPE PROTECTION: EPOXY COATED REINFORCING	DESIGN LOAD AND WEIGHT POSTING
AGE AND SERVICE	(31) DESIGN LOADING: HS-20-44
(27) YEAR THE BRIDGE WAS BUILT: 1988	WEIGHT POSTING (2 AXLE VEHICLES): ALL LEGAL LOADS
(106) YEAR THE BRIDGE WAS REHABILITATED: N/A	WEIGHT POSTING (3 OR MORE AXLES): ALL LEGAL LOADS
(42a) SERVICE ON BRIDGE: HIGHWAY	(70) BRIDGE POSTING CODE:5(41) WT POSTING STATUS:OPEN
(42b) UNDER BRIDGE: WATERWAY	
(28a) NUMBER OF LANES CARRIED BY BRIDGE: 2	(67) STRUCTURAL EVALUATION: 7
(28b) NUMBER OF LANES UNDER THE BRIDGE: 0	(68) DECK GEOMETRY: 7
GEOMETRIC DATA	(69) UNDERCLEARANCE RATING: N
(48) MAXIMUM SPAN LENGTH: 44.9 FT	(71) WATERWAY ADEQUACY: 8
(49) TOTAL BRIDGE LENGTH: 409.1 FT	(72) APPROACH ROADWAY ALIGNMENT: 8
(50a) LEFT SIDEWALK WIDTH: 0.0 FT (50b) RIGHT SIDEWALK WIDTH: 0.0 FT	(36) TRAFFIC SAFETY FEATURES: 0000
(51) BRIDGE CURB TO CURB WIDTH: 34.1 FT	(113) SCOUR CONDITION RATING: 8
(52) BRIDGE OUT TO OUT WIDTH: 36.4 FT	RECOMMENDED IMPROVEMENTS
(32) APPROACH ROADWAY (W/ SHLDS) WIDTH: 32.2 FT	(75) TYPE OF WORK: NOT APPLICABLE
(33) BRIDGE MEDIAN: NO MEDIAN	(76) LENGTH OF BRIDGE IMPROVEMENT: N/A
(34) BRIDGE SKEW: 0 DEGREES	(94) BRIDGE IMPROVEMENT COST:
(35) BRIDGE FLARE: NO FLARE	(95) ROADWAY IMPROVEMENT COST:
(520) MIN VERTICAL CLEARANCE OVER RD: NO RESTRICTION	(96) TOTAL PROJECT COST:
(47) MIN HORIZONTAL CLEARANCE ON ROADWAY: 33.8 FT	(97) YEAR OF IMPROVEMENT COST ESTIMATE:
(54a) VERT UNDERCLR: NOT A HIGHWAY OR RAILROAD	
(54b) MIN VERTICAL UNDERCLEARANCE: NOT APPLICABLE	(90) DATE OF LAST REGULAR INSPECTION: 12/17/2019
(55a) HORZ UNDERCLR: NOT A HIGHWAY OR RAILROAD	(91) REGULAR INSPECTION FREQUENCY (MONTHS):24(93b) DATE OF LAST UNDERWATER INSP (MO/YR):N/A
(55b) MIN HORZ UNDERCLR ON RIGHT:NOT APPLICABLE(56) MIN HORZ UNDERCLR ON LEFT:NOT APPLICABLE	(93b) DATE OF LAST UNDERWATER INSP (MO/YR): N/A (92b) UNDERWATER INSP FREQUENCY (MONTHS): N
	(93c) DATE OF SPECIAL INSPECTION (MO/YR): N/A
(38) NAV CONTROL: NO NAVIGATION CONTROL	(92c) SPECIAL INSP_FREQUENCY (MONTHS):
(39) NAVIGATION VERTICAL CLEARANCE: N/A	
(116) LIFT BRIDGE VERT CLEARANCE: N/A	PRODUCED PURSUANT TO PUBLIC RECORDS REQUEST
(40) NAVIGATION HORZ CLEARANCE: N/A	PUBLIC RECORDS REQUEST This document is covered by 23 USC §409
PUBLICATION DATE	and its production pursuant to a public document records request does not

NATIONAL BRIDGE INVENTOR TENNESSEE INVENTORY AND APPRAIS	TN
BRIDGE ID NUMBER: 49SR0190015	COUNTY: LAUDERDALE
BRIDGE OWNER: STATE OF TENNESSEE	ROUTE: SR019
FIPS CODE: 00000	SPECIAL CASE: 0
ROAD NAME: STATE HWY. 19	COUNTY SEQUENCE: 1
CROSSING: OVERFLOW	LOG MILE: 9.61
LOCATION: NEAR CONNER RD JCT.	SUFFICIENCY RATING: 90.0
IDENTIFICATION	CLASSIFICATION
(16a,b) LATITUDE: N 35.77317 DEGREES	(112) MEETS NBIS BRIDGE LENGTH: YES
(17a,b) LONGITUDE: W 89.70706 DEGREES	(104) NATIONAL HIGHWAY SYSTEM: NOT A NHS ROUTE
(98a) BORDER BRIDGE STATE CODE: N/A	(26) FUNCTIONAL CLASS: RURAL MAJOR COLLECTOR
(98b) PERCENT SHARE: N/A	(101) PARALLEL BRIDGE: NO PARALLEL BRIDGE
(99) BORDER BRIDGE NUMBER: NOT APPLICABLE	(102) TRAFFIC DIR: 2-WAY TRAFFIC
BRIDGE TYPE AND MATERIAL	(103) TEMPORARY BRIDGE: NOT APPLICABLE
(43a) MAIN SPAN MATERIAL: PRESTRESSED CONCRETE CONTINUOUS	(110) NATIONAL TRUCK ROUTE: NOT ON TRUCK NETWORK (37) HISTORICAL CLASS: HISTORICAL SIGNIFICANCE HAS NOT BEEN DETERMINED
(44a) APPR SPAN MATERIAL: NOT APPLICABLE	CONDITION RATINGS
(45) NUMBER OF MAIN SPANS: 3	(58) DECK: 7
(46) NUMBER OF APPROACH SPANS: 0	(59) SUPERSTRUCTURE: 7
(107) TYPE OF DECK: CONCRETE PRECAST PANELS	(60) SUBSTRUCTURE: 7
	(61) STREAM CHANNEL AND CHANNEL PROTECTION: 7
A) TYPE OF SURFACE: MONOLITHIC CONCRETE B) TYPE MEMBRANE: NONE	(62) CULVERT CONDITION (IF APPLICABLE):
C) TYPE PROTECTION: EPOXY COATED REINFORCING	DESIGN LOAD AND WEIGHT POSTING
,	(31) DESIGN LOADING: HS-20-44
	WEIGHT POSTING (2 AXLE VEHICLES): ALL LEGAL LOADS
(27) YEAR THE BRIDGE WAS BUILT: 1988	WEIGHT POSTING (3 OR MORE AXLES): ALL LEGAL LOADS
(106) YEAR THE BRIDGE WAS REHABILITATED:N/A(42a) SERVICE ON BRIDGE:HIGHWAY	(70) BRIDGE POSTING CODE: 5
(42a) SERVICE ON BRIDGE. HIGHWAY (42b) UNDER BRIDGE: WATERWAY	(41) WT POSTING STATUS: OPEN
(28a) NUMBER OF LANES CARRIED BY BRIDGE: 2	APPRAISAL
(28b) NUMBER OF LANES UNDER THE BRIDGE: 0	(67) STRUCTURAL EVALUATION: 7
GEOMETRIC DATA	(68) DECK GEOMETRY: 7
(48) MAXIMUM SPAN LENGTH: 45.9 FT	(69) UNDERCLEARANCE RATING: N
(49) TOTAL BRIDGE LENGTH: 137.1 FT	(71) WATERWAY ADEQUACY: 7
(50a) LEFT SIDEWALK WIDTH: 0.0 FT	(72) APPROACH ROADWAY ALIGNMENT: 8
(50b) RIGHT SIDEWALK WIDTH: 0.0 FT	(36) TRAFFIC SAFETY FEATURES: 0000
(51) BRIDGE CURB TO CURB WIDTH: 34.1 FT	(113) SCOUR CONDITION RATING: 8
(52) BRIDGE OUT TO OUT WIDTH: 36.4 FT	RECOMMENDED IMPROVEMENTS
(32) APPROACH ROADWAY (W/ SHLDS) WIDTH: 33.1 FT	(75) TYPE OF WORK: NOT APPLICABLE
(33) BRIDGE MEDIAN: NO MEDIAN	(76) LENGTH OF BRIDGE IMPROVEMENT: N/A
(34) BRIDGE SKEW: 0 DEGREES	(94) BRIDGE IMPROVEMENT COST:
(35) BRIDGE FLARE: NO FLARE	(95) ROADWAY IMPROVEMENT COST:(96) TOTAL PROJECT COST:
(520) MIN VERTICAL CLEARANCE OVER RD: NO RESTRICTION	(90) YEAR OF IMPROVEMENT COST ESTIMATE:
(47) MIN HORIZONTAL CLEARANCE ON ROADWAY: 33.8 FT	
(54a) VERT UNDERCLR: NOT A HIGHWAY OR RAILROAD	
(54b) MIN VERTICAL UNDERCLEARANCE: NOT APPLICABLE (55a) HORZ UNDERCLR: NOT A HIGHWAY OR RAILROAD	(90) DATE OF LAST REGULAR INSPECTION:12/17/2019(91) REGULAR INSPECTION FREQUENCY (MONTHS):24
(55b) MIN HORZ UNDERCLR ON RIGHT: NOT A PLICABLE	(93b) DATE OF LAST UNDERWATER INSP (MO/YR): N/A
(56) MIN HORZ UNDERCLR ON LEFT: NOT APPLICABLE	(92b) UNDERWATER INSP FREQUENCY (MONTHS):
	(93c) DATE OF SPECIAL INSPECTION (MO/YR): N/A
(38) NAV CONTROL: NO NAVIGATION CONTROL	(92c) SPECIAL INSP_FREQUENCY (MONTHS):
(39) NAVIGATION VERTICAL CLEARANCE: N/A	
(116) LIFT BRIDGE VERT CLEARANCE: N/A	PRODUCED PURSUANT TO PUPLIC DECORDS DEQUEST
(40) NAVIGATION HORZ CLEARANCE: N/A	PUBLIC RECORDS REQUEST This document is covered by 23 USC §409
	and its production pursuant to a public
PUBLICATION DATE	document records request does not

NATIONAL BRIDGE INVENTOR TENNESSEE INVENTORY AND APPRAIS	TN
BRIDGE ID NUMBER: 49SR0190017	COUNTY: LAUDERDALE
BRIDGE OWNER: STATE OF TENNESSEE	ROUTE: SR019
FIPS CODE: 00000	SPECIAL CASE: 0
ROAD NAME: STATE HWY. 19	COUNTY SEQUENCE: 1
CROSSING: OVERFLOW	LOG MILE: 10.00
LOCATION: 9 MI WEST OF SR 3	SUFFICIENCY RATING: 90.0
	CLASSIFICATION
(16a,b) LATITUDE: N 35.77378 DEGREES	(112) MEETS NBIS BRIDGE LENGTH: YES
(17a,b) LONGITUDE: W 89.70025 DEGREES	(104) NATIONAL HIGHWAY SYSTEM: NOT A NHS ROUTE
(98a) BORDER BRIDGE STATE CODE: N/A	(26) FUNCTIONAL CLASS: RURAL MAJOR COLLECTOR
(98b) PERCENT SHARE: N/A	(101) PARALLEL BRIDGE: NO PARALLEL BRIDGE
(99) BORDER BRIDGE NUMBER: NOT APPLICABLE	(102) TRAFFIC DIR: 2-WAY TRAFFIC
BRIDGE TYPE AND MATERIAL	(103) TEMPORARY BRIDGE: NOT APPLICABLE
(43a) MAIN SPAN MATERIAL: CONCRETE CONTINUOUS (44a) APPR SPAN MATERIAL: NOT APPLICABLE	(110) NATIONAL TRUCK ROUTE: NOT ON TRUCK NETWORK (37) HISTORICAL CLASS: HISTORICAL SIGNIFICANCE HAS NOT BEEN DETERMINED
(45) NUMBER OF MAIN SPANS: 3	CONDITION RATINGS
(46) NUMBER OF APPROACH SPANS: 0	(58) DECK: N
(107) TYPE OF DECK: CONCRETE CAST-IN-PLACE	(59) SUPERSTRUCTURE: N
(108) TYPE OF WEARING SURFACE AND DECK PROTECTION:	(60) SUBSTRUCTURE: N
A) TYPE OF SURFACE: ASPHALT	(61) STREAM CHANNEL AND CHANNEL PROTECTION: 7
B) TYPE MEMBRANE: NONE	(62) CULVERT CONDITION (IF APPLICABLE): 6
C) TYPE PROTECTION: EPOXY COATED REINFORCING	DESIGN LOAD AND WEIGHT POSTING
AGE AND SERVICE	(31) DESIGN LOADING: HS-20-44
(27) YEAR THE BRIDGE WAS BUILT: 1988	WEIGHT POSTING (2 AXLE VEHICLES): ALL LEGAL LOADS
(106) YEAR THE BRIDGE WAS REHABILITATED: N/A	WEIGHT POSTING (3 OR MORE AXLES): ALL LEGAL LOADS
(42a) SERVICE ON BRIDGE: HIGHWAY	(70) BRIDGE POSTING CODE: 5
(42b) UNDER BRIDGE: WATERWAY	(41) WT POSTING STATUS: OPEN
(28a) NUMBER OF LANES CARRIED BY BRIDGE: 2	APPRAISAL
(28b) NUMBER OF LANES UNDER THE BRIDGE: 0	(67) STRUCTURAL EVALUATION: 6
GEOMETRIC DATA	(68) DECK GEOMETRY: 7
(48) MAXIMUM SPAN LENGTH: 15.1 FT	(69) UNDERCLEARANCE RATING: N
(49) TOTAL BRIDGE LENGTH: 48.9 FT	(71) WATERWAY ADEQUACY: 7
(50a) LEFT SIDEWALK WIDTH: 0.0 FT	(72) APPROACH ROADWAY ALIGNMENT: 8
(50b) RIGHT SIDEWALK WIDTH: 0.0 FT	(36) TRAFFIC SAFETY FEATURES: 0000
(51) BRIDGE CURB TO CURB WIDTH: 34.1 FT	(113) SCOUR CONDITION RATING: 8
(52) BRIDGE OUT TO OUT WIDTH: 37.7 FT	
(32) APPROACH ROADWAY (W/ SHLDS) WIDTH: 33.1 FT	(75) TYPE OF WORK: NOT APPLICABLE
(33) BRIDGE MEDIAN: NO MEDIAN	(76) LENGTH OF BRIDGE IMPROVEMENT: N/A
(34) BRIDGE SKEW: 0 DEGREES	(94) BRIDGE IMPROVEMENT COST:
(35) BRIDGE FLARE: NO FLARE	(95) ROADWAY IMPROVEMENT COST:(96) TOTAL PROJECT COST:
(520) MIN VERTICAL CLEARANCE OVER RD: NO RESTRICTION	(97) YEAR OF IMPROVEMENT COST ESTIMATE:
(47) MIN HORIZONTAL CLEARANCE ON ROADWAY: 33.8 FT	
(54a) VERT UNDERCLR: NOT A HIGHWAY OR RAILROAD	
(54b) MIN VERTICAL UNDERCLEARANCE: NOT APPLICABLE	(90) DATE OF LAST REGULAR INSPECTION: 12/18/2019
(55a) HORZ UNDERCLR: NOT A HIGHWAY OR RAILROAD (55b) MIN HORZ UNDERCLR ON RIGHT: NOT APPLICABLE	(91) REGULAR INSPECTION FREQUENCY (MONTHS):24(93b) DATE OF LAST UNDERWATER INSP (MO/YR):N/A
(56) MIN HORZ UNDERCLR ON RIGHT. NOT APPLICABLE	(93b) DATE OF LAST UNDERWATER INSP (MO/YR): N/A (92b) UNDERWATER INSP FREQUENCY (MONTHS): N
	(93c) DATE OF SPECIAL INSPECTION (MO/YR): N/A
(38) NAV CONTROL: NO NAVIGATION CONTROL	(92c) SPECIAL INSP FREQUENCY (MONTHS): N
(39) NAVIGATION VERTICAL CLEARANCE: N/A	
(116) LIFT BRIDGE VERT CLEARANCE: N/A	PRODUCED PURSUANT TO
(40) NAVIGATION HORZ CLEARANCE: N/A	PUBLIC RECORDS REQUEST This document is governed by 23 USC \$400
	This document is covered by 23 USC §409 and its production pursuant to a public
PUBLICATION DATE	document records request does not

NATIONAL BRIDGE INVENTOR TENNESSEE INVENTORY AND APPRAIS	TN
BRIDGE ID NUMBER: 49SR0190019	COUNTY: LAUDERDALE
BRIDGE OWNER: STATE OF TENNESSEE	ROUTE: SR019
FIPS CODE: 00000	SPECIAL CASE: 0
ROAD NAME: STATE HWY. 19	COUNTY SEQUENCE: 1
CROSSING: COLD CREEK	LOG MILE: 10.20
LOCATION: 9 MI WEST OF SR 3	SUFFICIENCY RATING: 86.9
IDENTIFICATION	CLASSIFICATION
(16a,b) LATITUDE: N 35.77472 DEGREES	(112) MEETS NBIS BRIDGE LENGTH: YES
(17a,b) LONGITUDE: W 89.69686 DEGREES	(104) NATIONAL HIGHWAY SYSTEM: NOT A NHS ROUTE
(98a) BORDER BRIDGE STATE CODE: N/A	(26) FUNCTIONAL CLASS: RURAL MAJOR COLLECTOR
(98b) PERCENT SHARE: N/A	(101) PARALLEL BRIDGE: NO PARALLEL BRIDGE
(99) BORDER BRIDGE NUMBER: NOT APPLICABLE	(102) TRAFFIC DIR: 2-WAY TRAFFIC
BRIDGE TYPE AND MATERIAL	(103) TEMPORARY BRIDGE: NOT APPLICABLE
(43a) MAIN SPAN MATERIAL: PRESTRESSED CONCRETE	(110) NATIONAL TRUCK ROUTE: NOT ON TRUCK NETWORK
	(37) HISTORICAL CLASS: HISTORICAL SIGNIFICANCE HAS NOT BEEN DETERMINED
(44a) APPR SPAN MATERIAL: NOT APPLICABLE (45) NUMBER OF MAIN SPANS: 5	CONDITION RATINGS
(46) NUMBER OF APPROACH SPANS: 0	(58) DECK: 6
(107) TYPE OF DECK: CONCRETE PRECAST PANELS	(59) SUPERSTRUCTURE: 7
(108) TYPE OF WEARING SURFACE AND DECK PROTECTION:	(60) SUBSTRUCTURE: 7
A) TYPE OF SURFACE: MONOLITHIC CONCRETE	(61) STREAM CHANNEL AND CHANNEL PROTECTION: 7
B) TYPE MEMBRANE: NONE	(62) CULVERT CONDITION (IF APPLICABLE): N
C) TYPE PROTECTION: EPOXY COATED REINFORCING	DESIGN LOAD AND WEIGHT POSTING
AGE AND SERVICE	(31) DESIGN LOADING: HS-20-44
(27) YEAR THE BRIDGE WAS BUILT: 1988	WEIGHT POSTING (2 AXLE VEHICLES): ALL LEGAL LOADS
(106) YEAR THE BRIDGE WAS REHABILITATED: N/A	WEIGHT POSTING (3 OR MORE AXLES): ALL LEGAL LOADS
(42a) SERVICE ON BRIDGE: HIGHWAY	(70) BRIDGE POSTING CODE: 5
(42b) UNDER BRIDGE: WATERWAY	(41) WT POSTING STATUS: OPEN
(28a) NUMBER OF LANES CARRIED BY BRIDGE: 2	APPRAISAL
(28b) NUMBER OF LANES UNDER THE BRIDGE: 0	(67) STRUCTURAL EVALUATION: 7
GEOMETRIC DATA	(68) DECK GEOMETRY: 7
(48) MAXIMUM SPAN LENGTH: 45.9 FT	(69) UNDERCLEARANCE RATING: N
(49) TOTAL BRIDGE LENGTH: 228.0 FT	(71) WATERWAY ADEQUACY: 7 (72) APPROACH ROADWAY ALIGNMENT: 8
(50a) LEFT SIDEWALK WIDTH: 0.0 FT	(36) TRAFFIC SAFETY FEATURES: 0000
(50b) RIGHT SIDEWALK WIDTH: 0.0 FT	(113) SCOUR CONDITION RATING: 3
(51) BRIDGE CURB TO CURB WIDTH: 34.1 FT	
(52) BRIDGE OUT TO OUT WIDTH: 36.4 FT	
(32) APPROACH ROADWAY (W/ SHLDS) WIDTH: 33.1 FT	(75) TYPE OF WORK: NOT APPLICABLE (76) LENGTH OF BRIDGE IMPROVEMENT: N/A
(33) BRIDGE MEDIAN: NO MEDIAN	(94) BRIDGE IMPROVEMENT COST:
(34) BRIDGE SKEW: 0 DEGREES	(95) ROADWAY IMPROVEMENT COST:
(35) BRIDGE FLARE: NO FLARE	(96) TOTAL PROJECT COST:
(520) MIN VERTICAL CLEARANCE OVER RD: NO RESTRICTION (47) MIN HORIZONTAL CLEARANCE ON ROADWAY: 33.8 FT	(97) YEAR OF IMPROVEMENT COST ESTIMATE:
(47) MIN HORIZONTAL CLEARANCE ON ROADWAY: 33.8 FT (54a) VERT UNDERCLR: NOT A HIGHWAY OR RAILROAD	INSPECTION DATES
(54b) MIN VERTICAL UNDERCLEARANCE: NOT APPLICABLE	(90) DATE OF LAST REGULAR INSPECTION: 12/18/2019
(55a) HORZ UNDERCLR: NOT A HIGHWAY OR RAILROAD	(91) REGULAR INSPECTION FREQUENCY (MONTHS): 24
(55b) MIN HORZ UNDERCLR ON RIGHT: NOT APPLICABLE	(93b) DATE OF LAST UNDERWATER INSP (MO/YR): N/A
(56) MIN HORZ UNDERCLR ON LEFT: NOT APPLICABLE	(92b) UNDERWATER INSP FREQUENCY (MONTHS):
	(93c) DATE OF SPECIAL INSPECTION (MO/YR): N/A
(38) NAV CONTROL: NO NAVIGATION CONTROL	(92c) SPECIAL INSP_FREQUENCY (MONTHS):
(39) NAVIGATION VERTICAL CLEARANCE: N/A	
(116) LIFT BRIDGE VERT CLEARANCE: N/A	PRODUCED PURSUANT TO PUBLIC DECORDS DEGUEST
(40) NAVIGATION HORZ CLEARANCE: N/A	PUBLIC RECORDS REQUEST This document is covered by 23 USC §409
	and its production pursuant to a public
PUBLICATION DATE	document records request does not

and its production pursuant to a publi document records request does not waive the provisions of §409

NATIONAL BRIDGE INVENTOR TENNESSEE INVENTORY AND APPRAIS	
BRIDGE ID NUMBER: 49SR0190021	COUNTY: LAUDERDALE
BRIDGE OWNER: STATE OF TENNESSEE	ROUTE: SR019
FIPS CODE: 00000	SPECIAL CASE: 0
ROAD NAME: STATE HWY. 19	COUNTY SEQUENCE: 1
CROSSING: OVERFLOW	LOG MILE: 10.83
LOCATION: 8.24 MI. W OF SR-3 JCT.	SUFFICIENCY RATING: 91.0
IDENTIFICATION	CLASSIFICATION
(16a,b) LATITUDE: N 35.77372 DEGREES	(112) MEETS NBIS BRIDGE LENGTH: YES
(17a,b) LONGITUDE: W 89.68583 DEGREES	(104) NATIONAL HIGHWAY SYSTEM: NOT A NHS ROUTE
(98a) BORDER BRIDGE STATE CODE: N/A	(26) FUNCTIONAL CLASS: RURAL MAJOR COLLECTOR
(98b) PERCENT SHARE: N/A	(101) PARALLEL BRIDGE: NO PARALLEL BRIDGE
(99) BORDER BRIDGE NUMBER: NOT APPLICABLE	(102) TRAFFIC DIR: 2-WAY TRAFFIC
BRIDGE TYPE AND MATERIAL	(103) TEMPORARY BRIDGE: NOT APPLICABLE
(43a) MAIN SPAN MATERIAL: PRESTRESSED CONCRETE CONTINUOUS	(110) NATIONAL TRUCK ROUTE:NOT ON TRUCK NETWORK(37) HISTORICAL CLASS:HISTORICAL SIGNIFICANCE HAS
(44a) APPR SPAN MATERIAL: NOT APPLICABLE	
(45) NUMBER OF MAIN SPANS: 5	CONDITION RATINGS
(46) NUMBER OF APPROACH SPANS: 0	(58) DECK: 7
(107) TYPE OF DECK: CONCRETE PRECAST PANELS	(59) SUPERSTRUCTURE: 7
(108) TYPE OF WEARING SURFACE AND DECK PROTECTION:	(60) SUBSTRUCTURE: 7
A) TYPE OF SURFACE: MONOLITHIC CONCRETE	(61) STREAM CHANNEL AND CHANNEL PROTECTION: 7
B) TYPE MEMBRANE: NONE	(62) CULVERT CONDITION (IF APPLICABLE):
C) TYPE PROTECTION: EPOXY COATED REINFORCING	DESIGN LOAD AND WEIGHT POSTING
AGE AND SERVICE	(31) DESIGN LOADING: HS-20-44
(27) YEAR THE BRIDGE WAS BUILT: 1988	WEIGHT POSTING (2 AXLE VEHICLES): ALL LEGAL LOADS
(106) YEAR THE BRIDGE WAS REHABILITATED: N/A	WEIGHT POSTING (3 OR MORE AXLES): ALL LEGAL LOADS
(42a) SERVICE ON BRIDGE: HIGHWAY	(70) BRIDGE POSTING CODE: 5
(42b) UNDER BRIDGE: WATERWAY	(41) WT POSTING STATUS: OPEN
(28a) NUMBER OF LANES CARRIED BY BRIDGE: 2	APPRAISAL
(28b) NUMBER OF LANES UNDER THE BRIDGE: 0	(67) STRUCTURAL EVALUATION: 7
GEOMETRIC DATA	(68) DECK GEOMETRY: 7
(48) MAXIMUM SPAN LENGTH: 44.9 FT	(69) UNDERCLEARANCE RATING: N
(49) TOTAL BRIDGE LENGTH: 228.0 FT	(71) WATERWAY ADEQUACY: 7
(50a) LEFT SIDEWALK WIDTH: 0.0 FT	(72) APPROACH ROADWAY ALIGNMENT:8(36) TRAFFIC SAFETY FEATURES:1000
(50b) RIGHT SIDEWALK WIDTH: 0.0 FT	(36) TRAFFIC SAFETY FEATURES: 1000 (113) SCOUR CONDITION RATING: 7
(51) BRIDGE CURB TO CURB WIDTH: 34.1 FT	
(52) BRIDGE OUT TO OUT WIDTH: 36.4 FT	
(32) APPROACH ROADWAY (W/ SHLDS) WIDTH: 34.1 FT	(75) TYPE OF WORK: NOT APPLICABLE
(33) BRIDGE MEDIAN: NO MEDIAN	(76)LENGTH OF BRIDGE IMPROVEMENT:N/A(94)BRIDGE IMPROVEMENT COST:
(34) BRIDGE SKEW: 0 DEGREES	(95) ROADWAY IMPROVEMENT COST:
(35) BRIDGE FLARE: NO FLARE	(96) TOTAL PROJECT COST:
(520) MIN VERTICAL CLEARANCE OVER RD: NO RESTRICTION	(97) YEAR OF IMPROVEMENT COST ESTIMATE:
(47) MIN HORIZONTAL CLEARANCE ON ROADWAY: 33.8 FT	
(54a) VERT UNDERCLR:NOT A HIGHWAY OR RAILROAD(54b) MIN VERTICAL UNDERCLEARANCE:NOT APPLICABLE	(90) DATE OF LAST REGULAR INSPECTION: 12/18/2019
(55a) HORZ UNDERCLR: NOT A HIGHWAY OR RAILROAD	(91) REGULAR INSPECTION FREQUENCY (MONTHS): 24
(55b) MIN HORZ UNDERCLR ON RIGHT: NOT APPLICABLE	(93b) DATE OF LAST UNDERWATER INSP (MO/YR):
(56) MIN HORZ UNDERCLR ON LEFT: NOT APPLICABLE	(92b) UNDERWATER INSP FREQUENCY (MONTHS):
	(93c) DATE OF SPECIAL INSPECTION (MO/YR): N/A
(38) NAV CONTROL: NO NAVIGATION CONTROL	(92c) SPECIAL INSP FREQUENCY (MONTHS):
(39) NAVIGATION VERTICAL CLEARANCE: N/A	
(116) LIFT BRIDGE VERT CLEARANCE: N/A	PRODUCED PURSUANT TO DUPLIC DECORDS DEOLIEST
(40) NAVIGATION HORZ CLEARANCE: N/A	PUBLIC RECORDS REQUEST This document is covered by 23 USC §409
	and its production pursuant to a public
PUBLICATION DATE	document records request does not

NATIONAL BRIDGE INVENTOR TENNESSEE INVENTORY AND APPRAIS	TN
BRIDGE ID NUMBER: 49SR0190023	COUNTY: LAUDERDALE
BRIDGE OWNER: STATE OF TENNESSEE	ROUTE: SR019
FIPS CODE: 00000	SPECIAL CASE: 0
ROAD NAME: STATE HWY. 19	COUNTY SEQUENCE: 1
CROSSING: OVERFLOW	LOG MILE: 10.93
LOCATION: 8.15 MI. W OF SR-3 JCT.	SUFFICIENCY RATING: 90.2
IDENTIFICATION	CLASSIFICATION
(16a,b) LATITUDE: N 35.77331 DEGREES	(112) MEETS NBIS BRIDGE LENGTH: YES
(17a,b) LONGITUDE: W 89.68411 DEGREES	(104) NATIONAL HIGHWAY SYSTEM: NOT A NHS ROUTE
(98a) BORDER BRIDGE STATE CODE: N/A	(26) FUNCTIONAL CLASS: RURAL MAJOR COLLECTOR
(98b) PERCENT SHARE: N/A	(101) PARALLEL BRIDGE: NO PARALLEL BRIDGE
(99) BORDER BRIDGE NUMBER: NOT APPLICABLE	(102) TRAFFIC DIR: 2-WAY TRAFFIC
BRIDGE TYPE AND MATERIAL	(103) TEMPORARY BRIDGE: NOT APPLICABLE
(43a) MAIN SPAN MATERIAL: PRESTRESSED CONCRETE CONTINUOUS	(110) NATIONAL TRUCK ROUTE: NOT ON TRUCK NETWORK (37) HISTORICAL CLASS: HISTORICAL SIGNIFICANCE HAS
(44a) APPR SPAN MATERIAL: NOT APPLICABLE	NOT BEEN DETERMINED
(45) NUMBER OF MAIN SPANS: 3	CONDITION RATINGS
(46) NUMBER OF APPROACH SPANS: 0	(58) DECK: 7
(107) TYPE OF DECK: CONCRETE PRECAST PANELS	(59) SUPERSTRUCTURE: 7
(108) TYPE OF WEARING SURFACE AND DECK PROTECTION:	(60) SUBSTRUCTURE: 7
A) TYPE OF SURFACE: MONOLITHIC CONCRETE	(61) STREAM CHANNEL AND CHANNEL PROTECTION: 7
B) TYPE MEMBRANE: NONE	(62) CULVERT CONDITION (IF APPLICABLE): N
C) TYPE PROTECTION: EPOXY COATED REINFORCING	DESIGN LOAD AND WEIGHT POSTING
AGE AND SERVICE	(31) DESIGN LOADING: HS-20-44
(27) YEAR THE BRIDGE WAS BUILT: 1988	WEIGHT POSTING (2 AXLE VEHICLES): ALL LEGAL LOADS
(106) YEAR THE BRIDGE WAS REHABILITATED: N/A	WEIGHT POSTING (3 OR MORE AXLES): ALL LEGAL LOADS
(42a) SERVICE ON BRIDGE: HIGHWAY	(70) BRIDGE POSTING CODE: 5
(42b) UNDER BRIDGE: WATERWAY	(41) WT POSTING STATUS: OPEN
(28a) NUMBER OF LANES CARRIED BY BRIDGE: 2	APPRAISAL
(28b) NUMBER OF LANES UNDER THE BRIDGE: 0	(67) STRUCTURAL EVALUATION: 7
GEOMETRIC DATA	(68) DECK GEOMETRY: 7
(48) MAXIMUM SPAN LENGTH: 45.9 FT	(69) UNDERCLEARANCE RATING: N
(49) TOTAL BRIDGE LENGTH: 137.1 FT	(71) WATERWAY ADEQUACY: 7
(50a) LEFT SIDEWALK WIDTH: 0.0 FT	(72) APPROACH ROADWAY ALIGNMENT: 8
(50b) RIGHT SIDEWALK WIDTH: 0.0 FT	(36) TRAFFIC SAFETY FEATURES: 1000
(51) BRIDGE CURB TO CURB WIDTH: 34.1 FT	(113) SCOUR CONDITION RATING: 7
(52) BRIDGE OUT TO OUT WIDTH: 36.4 FT	RECOMMENDED IMPROVEMENTS
(32) APPROACH ROADWAY (W/ SHLDS) WIDTH: 34.1 FT	(75) TYPE OF WORK: NOT APPLICABLE
(33) BRIDGE MEDIAN: NO MEDIAN	(76) LENGTH OF BRIDGE IMPROVEMENT: N/A
(34) BRIDGE SKEW: 0 DEGREES	(94) BRIDGE IMPROVEMENT COST:
(35) BRIDGE FLARE: NO FLARE	(95) ROADWAY IMPROVEMENT COST:(96) TOTAL PROJECT COST:
(520) MIN VERTICAL CLEARANCE OVER RD: NO RESTRICTION	(96) TOTAL PROJECT COST. (97) YEAR OF IMPROVEMENT COST ESTIMATE:
(47) MIN HORIZONTAL CLEARANCE ON ROADWAY: 33.8 FT	
(54a) VERT UNDERCLR: NOT A HIGHWAY OR RAILROAD	
(54b) MIN VERTICAL UNDERCLEARANCE: NOT APPLICABLE	(90) DATE OF LAST REGULAR INSPECTION: 12/18/2019
(55a) HORZ UNDERCLR: NOT A HIGHWAY OR RAILROAD	(91) REGULAR INSPECTION FREQUENCY (MONTHS): 24
(55b) MIN HORZ UNDERCLR ON RIGHT:NOT APPLICABLE(56) MIN HORZ UNDERCLR ON LEFT:NOT APPLICABLE	(93b) DATE OF LAST UNDERWATER INSP (MO/YR):N/A(92b) UNDERWATER INSP FREQUENCY (MONTHS):N
	(92c) DATE OF SPECIAL INSPECTION (MO/YR): N/A
(38) NAV CONTROL: NO NAVIGATION CONTROL	(92c) SPECIAL INSP FREQUENCY (MONTHS):
(39) NAVIGATION VERTICAL CLEARANCE: N/A	
(116) LIFT BRIDGE VERT CLEARANCE: N/A	PRODUCED PURSUANT TO
(40) NAVIGATION HORZ CLEARANCE: N/A	PUBLIC RECORDS REQUEST
	This document is covered by 23 USC §409 and its production pursuant to a public
PUBLICATION DATE	document records request does not

NATIONAL BRIDGE INVENTOR TENNESSEE INVENTORY AND APPRAIS	TN
BRIDGE ID NUMBER: 49SR0190025	COUNTY: LAUDERDALE
BRIDGE OWNER: STATE OF TENNESSEE	ROUTE: SR019
FIPS CODE: 00000	SPECIAL CASE: 0
ROAD NAME: STATE HWY. 19	COUNTY SEQUENCE: 1
CROSSING: OVERFLOW	LOG MILE: 11.57
LOCATION: 7.51 MI. W OF SR-3 JCT.	SUFFICIENCY RATING: 90.0
IDENTIFICATION	
(16a,b) LATITUDE: N 35.77261 DEGREES	(112) MEETS NBIS BRIDGE LENGTH: YES
(17a,b) LONGITUDE: W 89.67289 DEGREES	(104) NATIONAL HIGHWAY SYSTEM: NOT A NHS ROUTE
(98a) BORDER BRIDGE STATE CODE: N/A	(26) FUNCTIONAL CLASS: RURAL MAJOR COLLECTOR
(98b) PERCENT SHARE: N/A	(101) PARALLEL BRIDGE: NO PARALLEL BRIDGE
(99) BORDER BRIDGE NUMBER: NOT APPLICABLE	(102) TRAFFIC DIR: 2-WAY TRAFFIC
BRIDGE TYPE AND MATERIAL	(103) TEMPORARY BRIDGE: NOT APPLICABLE
(43a) MAIN SPAN MATERIAL: PRESTRESSED CONCRETE	(110) NATIONAL TRUCK ROUTE: NOT ON TRUCK NETWORK
(44a) APPR SPAN MATERIAL: NOT APPLICABLE	(37) HISTORICAL CLASS: HISTORICAL SIGNIFICANCE HAS NOT BEEN DETERMINED
(45) NUMBER OF MAIN SPANS: 4	CONDITION RATINGS
(46) NUMBER OF APPROACH SPANS: 0	(58) DECK: 7
(107) TYPE OF DECK: CONCRETE PRECAST PANELS	(59) SUPERSTRUCTURE: 7
(108) TYPE OF WEARING SURFACE AND DECK PROTECTION:	(60) SUBSTRUCTURE: 7
A) TYPE OF SURFACE: MONOLITHIC CONCRETE	(61) STREAM CHANNEL AND CHANNEL PROTECTION: 7
B) TYPE MEMBRANE: NONE	(62) CULVERT CONDITION (IF APPLICABLE): N
C) TYPE PROTECTION: EPOXY COATED REINFORCING	DESIGN LOAD AND WEIGHT POSTING
AGE AND SERVICE	(31) DESIGN LOADING: HS-20-44
(27) YEAR THE BRIDGE WAS BUILT: 1988	WEIGHT POSTING (2 AXLE VEHICLES): ALL LEGAL LOADS
(106) YEAR THE BRIDGE WAS REHABILITATED: N/A	WEIGHT POSTING (3 OR MORE AXLES): ALL LEGAL LOADS (70) BRIDGE POSTING CODE: 5
(42a) SERVICE ON BRIDGE: HIGHWAY	(41) WT POSTING STATUS: OPEN
(42b) UNDER BRIDGE: WATERWAY	
(28a) NUMBER OF LANES CARRIED BY BRIDGE: 2	(67) STRUCTURAL EVALUATION: 7
(28b) NUMBER OF LANES UNDER THE BRIDGE: 0	(68) DECK GEOMETRY: 7
GEOMETRIC DATA	(69) UNDERCLEARANCE RATING:
(48) MAXIMUM SPAN LENGTH: 45.9 FT	(71) WATERWAY ADEQUACY: 7
(49) TOTAL BRIDGE LENGTH: 182.1 FT	(72) APPROACH ROADWAY ALIGNMENT: 6
(50a) LEFT SIDEWALK WIDTH: 0.0 FT	(36) TRAFFIC SAFETY FEATURES: 0000
(50b) RIGHT SIDEWALK WIDTH: 0.0 FT (51) BRIDGE CURB TO CURB WIDTH: 34.1 FT	(113) SCOUR CONDITION RATING: 7
(51) BRIDGE CORB TO CORB WIDTH: 34.1 FT	RECOMMENDED IMPROVEMENTS
(32) APPROACH ROADWAY (W/ SHLDS) WIDTH: 34.1 FT	(75) TYPE OF WORK: NOT APPLICABLE
(33) BRIDGE MEDIAN: NO MEDIAN	(76) LENGTH OF BRIDGE IMPROVEMENT: N/A
(34) BRIDGE SKEW: 0 DEGREES	(94) BRIDGE IMPROVEMENT COST:
(35) BRIDGE FLARE: NO FLARE	(95) ROADWAY IMPROVEMENT COST:
(520) MIN VERTICAL CLEARANCE OVER RD: NO RESTRICTION	(96) TOTAL PROJECT COST:
(47) MIN HORIZONTAL CLEARANCE ON ROADWAY: 33.8 FT	(97) YEAR OF IMPROVEMENT COST ESTIMATE:
(54a) VERT UNDERCLR: NOT A HIGHWAY OR RAILROAD	INSPECTION DATES
(54b) MIN VERTICAL UNDERCLEARANCE: NOT APPLICABLE	(90) DATE OF LAST REGULAR INSPECTION: 12/18/2019
(55a) HORZ UNDERCLR: NOT A HIGHWAY OR RAILROAD	(91) REGULAR INSPECTION FREQUENCY (MONTHS): 24
(55b) MIN HORZ UNDERCLR ON RIGHT: NOT APPLICABLE	(93b) DATE OF LAST UNDERWATER INSP (MO/YR): N/A
(56) MIN HORZ UNDERCLR ON LEFT: NOT APPLICABLE	(92b) UNDERWATER INSP FREQUENCY (MONTHS): N
	(93c) DATE OF SPECIAL INSPECTION (MO/YR): N/A
(38) NAV CONTROL: NO NAVIGATION CONTROL (39) NAVIGATION VERTICAL CLEARANCE: N/A	(92c) SPECIAL INSP_FREQUENCY (MONTHS):
(116) LIFT BRIDGE VERT CLEARANCE: N/A	PRODUCED PURSUANT TO
(40) NAVIGATION HORZ CLEARANCE: N/A	PUBLIC RECORDS REQUEST This document is covered by 23 USC \$400
	This document is covered by 23 USC \$409 and its production pursuant to a public
PUBLICATION DATE 19-Mar-20	document records request does not waive the provisions of \$409

waive the provisions of §409

NATIONAL BRIDGE INVENTOR TENNESSEE INVENTORY AND APPRAIS	TON .
BRIDGE ID NUMBER: 49SR0190027 BRIDGE OWNER: STATE OF TENNESSEE	COUNTY: LAUDERDALE ROUTE: SR019
FIPS CODE: 00000 ROAD NAME: STATE HWY.19	SPECIAL CASE: 0 COUNTY SEQUENCE: 1
CROSSING: BRANCH Location: 4.5 m W of SR3	LOG MILE: 14.52 SUFFICIENCY RATING: 75.1
IDENTIFICATION	CLASSIFICATION
(16a,b) LATITUDE: N 35.77325 DEGREES	(112) MEETS NBIS BRIDGE LENGTH: YES
(17a,b) LONGITUDE: W 89.62419 DEGREES	(104) NATIONAL HIGHWAY SYSTEM: NOT A NHS ROUTE
(98a) BORDER BRIDGE STATE CODE: N/A	(26) FUNCTIONAL CLASS: RURAL MAJOR COLLECTOR
(98b) PERCENT SHARE: N/A	(101) PARALLEL BRIDGE: NO PARALLEL BRIDGE
(99) BORDER BRIDGE NUMBER: NOT APPLICABLE	(102) TRAFFIC DIR: 2-WAY TRAFFIC
BRIDGE TYPE AND MATERIAL	(103) TEMPORARY BRIDGE: NOT APPLICABLE
(43a) MAIN SPAN MATERIAL: CONCRETE CONTINUOUS (44a) APPR SPAN MATERIAL: NOT APPLICABLE	 (110) NATIONAL TRUCK ROUTE: NOT ON TRUCK NETWORK (37) HISTORICAL CLASS: HISTORICAL SIGNIFICANCE HAS NOT BEEN DETERMINED
(45) NUMBER OF MAIN SPANS: 2	CONDITION RATINGS
(46) NUMBER OF APPROACH SPANS: 0	(58) DECK: N
(107) TYPE OF DECK: NOT APPLICABLE	(59) SUPERSTRUCTURE: N
(108) TYPE OF WEARING SURFACE AND DECK PROTECTION:	(60) SUBSTRUCTURE: N
A) TYPE OF SURFACE: NOT APPLICABLE	(61) STREAM CHANNEL AND CHANNEL PROTECTION: 6
B) TYPE MEMBRANE: NOT APPLICABLE	(62) CULVERT CONDITION (IF APPLICABLE): 6
C) TYPE PROTECTION: NOT APPLICABLE	DESIGN LOAD AND WEIGHT POSTING
AGE AND SERVICE	(31) DESIGN LOADING: OTHER OR UNKNOWN
(27) YEAR THE BRIDGE WAS BUILT: 1933	WEIGHT POSTING (2 AXLE VEHICLES): ALL LEGAL LOADS WEIGHT POSTING (3 OR MORE AXLES): ALL LEGAL LOADS
(106) YEAR THE BRIDGE WAS REHABILITATED: N/A	WEIGHT POSTING (3 OR MORE AXLES): ALL LEGAL LOADS (70) BRIDGE POSTING CODE: 5
(42a) SERVICE ON BRIDGE: HIGHWAY	(41) WT POSTING STATUS: OPEN
(42b) UNDER BRIDGE: WATERWAY	APPRAISAL
(28a) NUMBER OF LANES CARRIED BY BRIDGE: 2	(67) STRUCTURAL EVALUATION: 6
(28b) NUMBER OF LANES UNDER THE BRIDGE: 0	(68) DECK GEOMETRY: N
	(69) UNDERCLEARANCE RATING: N
(48) MAXIMUM SPAN LENGTH: 9.8 FT	(71) WATERWAY ADEQUACY: 6
(49) TOTAL BRIDGE LENGTH: 23.0 FT (50a) LEFT SIDEWALK WIDTH: 0.0 FT	(72) APPROACH ROADWAY ALIGNMENT: 8
(50a) LEFT SIDEWALK WIDTH: 0.0 FT (50b) RIGHT SIDEWALK WIDTH: 0.0 FT	(36) TRAFFIC SAFETY FEATURES: 0000
(51) BRIDGE CURB TO CURB WIDTH: UNDER FILL	(113) SCOUR CONDITION RATING: 8
(52) BRIDGE OUT TO OUT WIDTH: UNDER FILL	RECOMMENDED IMPROVEMENTS
(32) APPROACH ROADWAY (W/ SHLDS) WIDTH: 34.1 FT	(75) TYPE OF WORK: BRIDGE WIDENING (NO DECK REPAIRS NEEDED)
(33) BRIDGE MEDIAN: NO MEDIAN	(76) LENGTH OF BRIDGE IMPROVEMENT: 23 FT
(34) BRIDGE SKEW: 25 DEGREES	(94) BRIDGE IMPROVEMENT COST: \$182,000.00
(35) BRIDGE FLARE: NO FLARE	(95) ROADWAY IMPROVEMENT COST: \$19,000.00
(520) MIN VERTICAL CLEARANCE OVER RD: NO RESTRICTION	(96) TOTAL PROJECT COST: \$274,000.00 (97) YEAR OF IMPROVEMENT COST ESTIMATE: 2020
(47) MIN HORIZONTAL CLEARANCE ON ROADWAY: 33.8 FT	INSPECTION DATES
(54a) VERT UNDERCLR: NOT A HIGHWAY OR RAILROAD	
(54b) MIN VERTICAL UNDERCLEARANCE: NOT APPLICABLE (55a) HORZ UNDERCLR: NOT A HIGHWAY OR RAILROAD	(90) DATE OF LAST REGULAR INSPECTION:12/17/2019(91) REGULAR INSPECTION FREQUENCY (MONTHS):24
(55b) MIN HORZ UNDERCLR ON RIGHT: NOT A HIGHWAT OK RAILROAD	(93b) DATE OF LAST UNDERWATER INSP (MO/YR): N/A
(56) MIN HORZ UNDERCLR ON LEFT: NOT APPLICABLE	(92b) UNDERWATER INSP FREQUENCY (MONTHS):
NAVIGATION DATA	(93c) DATE OF SPECIAL INSPECTION (MO/YR): N/A
(38) NAV CONTROL: NO NAVIGATION CONTROL	(92c) SPECIAL INSP FREQUENCY (MONTHS): N
(39) NAVIGATION VERTICAL CLEARANCE: N/A	BBODUCED DUDGUANT TO
(116) LIFT BRIDGE VERT CLEARANCE: N/A	PRODUCED PURSUANT TO PUBLIC RECORDS REQUEST
(40) NAVIGATION HORZ CLEARANCE: N/A	This document is covered by 23 USC \$409
PUBLICATION DATE	and its production pursuant to a public

and its production pursuant to a public document records request does not waive the provisions of §409

NATIONAL BRIDGE INVENTOR TENNESSEE INVENTORY AND APPRAIS	TN
BRIDGE ID NUMBER: 49SR0190029	COUNTY: LAUDERDALE
BRIDGE ID NOMBER: 435K0130023 BRIDGE OWNER: STATE OF TENNESSEE	ROUTE: SR019
FIPS CODE: 00000	SPECIAL CASE: 0
ROAD NAME: STATE HWY. 19	COUNTY SEQUENCE: 1
CROSSING: BRANCH	LOG MILE: 17.79
LOCATION: 1.29 MI. W OF SR-3 JCT.	SUFFICIENCY RATING: 77.0
	(112) MEETS NBIS BRIDGE LENGTH: YES
(16a,b) LATITUDE: N 35.76422 DEGREES (17a,b) LONGITUDE: W 89.56911 DEGREES	(104) NATIONAL HIGHWAY SYSTEM: NOT A NHS ROUTE
(99) BORDER BRIDGE NUMBER: NOT APPLICABLE	(102) TRAFFIC DIR: 2-WAY TRAFFIC
BRIDGE TYPE AND MATERIAL	(103) TEMPORARY BRIDGE: NOT APPLICABLE
(43a) MAIN SPAN MATERIAL: CONCRETE CONTINUOUS (44a) APPR SPAN MATERIAL: NOT APPLICABLE	(110) NATIONAL TRUCK ROUTE: NOT ON TRUCK NETWORK (37) HISTORICAL CLASS: HISTORICAL SIGNIFICANCE HAS NOT BEEN DETERMINED
(45) NUMBER OF MAIN SPANS: 2	
(45) NUMBER OF MAIN SPANS: 2 (46) NUMBER OF APPROACH SPANS: 0	(58) DECK: N
(107) TYPE OF DECK: NOT APPLICABLE	(59) SUPERSTRUCTURE: N
(108) TYPE OF WEARING SURFACE AND DECK PROTECTION:	(60) SUBSTRUCTURE: N
A) TYPE OF SURFACE: NOT APPLICABLE	(61) STREAM CHANNEL AND CHANNEL PROTECTION: 6
B) TYPE MEMBRANE: NOT APPLICABLE	(62) CULVERT CONDITION (IF APPLICABLE): 7
C) TYPE PROTECTION: NOT APPLICABLE	DESIGN LOAD AND WEIGHT POSTING
,	(31) DESIGN LOADING: OTHER OR UNKNOWN
AGE AND SERVICE	WEIGHT POSTING (2 AXLE VEHICLES): ALL LEGAL LOADS
(27) YEAR THE BRIDGE WAS BUILT: 1933	WEIGHT POSTING (3 OR MORE AXLES): ALL LEGAL LOADS
(106) YEAR THE BRIDGE WAS REHABILITATED: N/A	(70) BRIDGE POSTING CODE: 5
(42a) SERVICE ON BRIDGE: HIGHWAY	(41) WT POSTING STATUS: OPEN
(42b) UNDER BRIDGE: WATERWAY	APPRAISAL
(28a) NUMBER OF LANES CARRIED BY BRIDGE: 2	(67) STRUCTURAL EVALUATION: 7
(28b) NUMBER OF LANES UNDER THE BRIDGE: 0	(68) DECK GEOMETRY: N
GEOMETRIC DATA	(69) UNDERCLEARANCE RATING: N
(48) MAXIMUM SPAN LENGTH: 9.8 FT	(71) WATERWAY ADEQUACY: 6
(49) TOTAL BRIDGE LENGTH: 23.0 FT	(72) APPROACH ROADWAY ALIGNMENT: 8
(50a) LEFT SIDEWALK WIDTH: 0.0 FT	(36) TRAFFIC SAFETY FEATURES: 0000
(50b) RIGHT SIDEWALK WIDTH: 0.0 FT	(113) SCOUR CONDITION RATING: 8
(51) BRIDGE CURB TO CURB WIDTH: UNDER FILL	
(52) BRIDGE OUT TO OUT WIDTH: UNDER FILL	
(32) APPROACH ROADWAY (W/ SHLDS) WIDTH: 34.1 FT	(75) TYPE OF WORK: BRIDGE DECK REPAIR
(33) BRIDGE MEDIAN: NO MEDIAN	(76)LENGTH OF BRIDGE IMPROVEMENT:23 FT(94)BRIDGE IMPROVEMENT COST:\$31,000.00
(34) BRIDGE SKEW: 25 DEGREES	
(35) BRIDGE FLARE: NO FLARE	(95) ROADWAY IMPROVEMENT COST: \$4,000.00
(520) MIN VERTICAL CLEARANCE OVER RD: NO RESTRICTION	(96) TOTAL PROJECT COST: \$47,000.00 (97) YEAR OF IMPROVEMENT COST ESTIMATE: 2020
(47) MIN HORIZONTAL CLEARANCE ON ROADWAY: 33.8 FT	
(54a) VERT UNDERCLR: NOT A HIGHWAY OR RAILROAD	INSPECTION DATES
(54b) MIN VERTICAL UNDERCLEARANCE: NOT APPLICABLE	(90) DATE OF LAST REGULAR INSPECTION: 12/17/2019
(55a) HORZ UNDERCLR: NOT A HIGHWAY OR RAILROAD	(91) REGULAR INSPECTION FREQUENCY (MONTHS): 24
(55b) MIN HORZ UNDERCLR ON RIGHT: NOT APPLICABLE	(93b) DATE OF LAST UNDERWATER INSP (MO/YR): N/A
(56) MIN HORZ UNDERCLR ON LEFT: NOT APPLICABLE	(92b) UNDERWATER INSP FREQUENCY (MONTHS): N
	(93c) DATE OF SPECIAL INSPECTION (MO/YR): N/A
(38) NAV CONTROL: NO NAVIGATION CONTROL	(92c) SPECIAL INSP FREQUENCY (MONTHS):
(39) NAVIGATION VERTICAL CLEARANCE: N/A	PRODUCED PURSUANT TO
(116) LIFT BRIDGE VERT CLEARANCE: N/A	PUBLIC RECORDS REQUEST
(40) NAVIGATION HORZ CLEARANCE: N/A	This document is covered by 23 USC §409
PUBLICATION DATE	and its production pursuant to a public document records request does not

NATIONAL BRIDGE INVENTOR TENNESSEE INVENTORY AND APPRAIS	TN
BRIDGE ID NUMBER: 49SR0190031	COUNTY: LAUDERDALE
BRIDGE OWNER: STATE OF TENNESSEE	ROUTE: SR019
FIPS CODE: 63340	SPECIAL CASE: 0
ROAD NAME: STATE HWY. 19	COUNTY SEQUENCE: 1
CROSSING: CANE CREEK	LOG MILE: 18.96
LOCATION: 0.12 MI. W OF SR-3 JCT.	SUFFICIENCY RATING: 45.9
	CLASSIFICATION
(16a,b) LATITUDE: N 35.75619 DEGREES	(112) MEETS NBIS BRIDGE LENGTH: YES
(17a,b) LONGITUDE: W 89.55164 DEGREES	(104) NATIONAL HIGHWAY SYSTEM: NOT A NHS ROUTE
(98a) BORDER BRIDGE STATE CODE: N/A	(26) FUNCTIONAL CLASS: URBAN COLLECTOR
(98b) PERCENT SHARE: N/A	(101) PARALLEL BRIDGE: NO PARALLEL BRIDGE
(99) BORDER BRIDGE NUMBER: NOT APPLICABLE	(102) TRAFFIC DIR: 2-WAY TRAFFIC
	(103) TEMPORARY BRIDGE: NOT APPLICABLE
BRIDGE TYPE AND MATERIAL	(110) NATIONAL TRUCK ROUTE: NOT ON TRUCK NETWORK
(43a) MAIN SPAN MATERIAL: CONCRETE (44a) APPR SPAN MATERIAL: NOT APPLICABLE	(37) HISTORICAL CLASS: HISTORICAL SIGNIFICANCE HAS NOT BEEN DETERMINED
(45) NUMBER OF MAIN SPANS: 3	CONDITION RATINGS
(46) NUMBER OF APPROACH SPANS: 0	(58) DECK: 7
(107) TYPE OF DECK: CONCRETE CAST-IN-PLACE	(59) SUPERSTRUCTURE: 6
(108) TYPE OF WEARING SURFACE AND DECK PROTECTION:	(60) SUBSTRUCTURE: 5
A) TYPE OF SURFACE: ASPHALT	(61) STREAM CHANNEL AND CHANNEL PROTECTION: 6
B) TYPE MEMBRANE: NONE	(62) CULVERT CONDITION (IF APPLICABLE): N
C) TYPE PROTECTION: NONE	DESIGN LOAD AND WEIGHT POSTING
AGE AND SERVICE	(31) DESIGN LOADING: HS-20-44
	WEIGHT POSTING (2 AXLE VEHICLES): ALL LEGAL LOADS
(27) YEAR THE BRIDGE WAS BUILT: 1928	WEIGHT POSTING (3 OR MORE AXLES): ALL LEGAL LOADS
(106) YEAR THE BRIDGE WAS REHABILITATED:1963(42a) SERVICE ON BRIDGE:HIGHWAY	(70) BRIDGE POSTING CODE: 5
(42a) SERVICE ON BRIDGE. HIGHWAY (42b) UNDER BRIDGE: WATERWAY	(41) WT POSTING STATUS: OPEN
(420) ONDER BRIDGE: WATERWAT	APPRAISAL
(28b) NUMBER OF LANES UNDER THE BRIDGE: 0	(67) STRUCTURAL EVALUATION: 5
GEOMETRIC DATA	(68) DECK GEOMETRY: 4
	(69) UNDERCLEARANCE RATING: N
(48) MAXIMUM SPAN LENGTH: 43.0 FT	(71) WATERWAY ADEQUACY: 5
(49) TOTAL BRIDGE LENGTH: 128.9 FT	(72) APPROACH ROADWAY ALIGNMENT: 8
(50a) LEFT SIDEWALK WIDTH: 0.0 FT	(36) TRAFFIC SAFETY FEATURES: 0001
(50b) RIGHT SIDEWALK WIDTH: 0.0 FT (51) BRIDGE CURB TO CURB WIDTH: 27.9 FT	(113) SCOUR CONDITION RATING: 5
(51) BRIDGE CORB TO CORB WIDTH. 27.9 FT (52) BRIDGE OUT TO OUT WIDTH: 34.4 FT	RECOMMENDED IMPROVEMENTS
(32) APPROACH ROADWAY (W/ SHLDS) WIDTH: 34.1 FT	(75) TYPE OF WORK: BRIDGE REPLACEMENT
(32) AFI NOACH NOACH (W CHEEC) WIDTH. (33) BRIDGE MEDIAN: NO MEDIAN	(76) LENGTH OF BRIDGE IMPROVEMENT: 160.1 FT
(34) BRIDGE SKEW: 15 DEGREES	(94) BRIDGE IMPROVEMENT COST: \$1,255,000.00
(35) BRIDGE FLARE: NO FLARE	(95) ROADWAY IMPROVEMENT COST: \$126,000.00
(520) MIN VERTICAL CLEARANCE OVER RD: NO RESTRICTION	(96) TOTAL PROJECT COST: \$1,883,000.00
(47) MIN HORIZONTAL CLEARANCE ON ROADWAY: 27.9 FT	(97) YEAR OF IMPROVEMENT COST ESTIMATE: 2020
(54a) VERT UNDERCLR: NOT A HIGHWAY OR RAILROAD	INSPECTION DATES
(54b) MIN VERTICAL UNDERCLEARANCE: NOT APPLICABLE	(90) DATE OF LAST REGULAR INSPECTION: 12/27/2019
(55a) HORZ UNDERCLR: NOT A HIGHWAY OR RAILROAD	(91) REGULAR INSPECTION FREQUENCY (MONTHS): 24
(55b) MIN HORZ UNDERCLR ON RIGHT: NOT APPLICABLE	(93b) DATE OF LAST UNDERWATER INSP (MO/YR): N/A
(56) MIN HORZ UNDERCLR ON LEFT: NOT APPLICABLE	(92b) UNDERWATER INSP FREQUENCY (MONTHS):
NAVIGATION DATA	(93c) DATE OF SPECIAL INSPECTION (MO/YR): N/A
(38) NAV CONTROL: NO NAVIGATION CONTROL	(92c) SPECIAL INSP FREQUENCY (MONTHS): N
(39) NAVIGATION VERTICAL CLEARANCE: N/A	BRODHOED BUDGHAND BO
(116) LIFT BRIDGE VERT CLEARANCE: N/A	PRODUCED PURSUANT TO PUBLIC RECORDS REQUEST
(40) NAVIGATION HORZ CLEARANCE: N/A	This document is covered by 23 USC §409
	and its production pursuant to a public
PUBLICATION DATE	document records request does not

NATIONAL BI TENNESSEE INVENTO	RIDGE INVENTOR RY AND APPRAIS	TNI
BRIDGE ID NUMBER: 49SR0190039		COUN
BRIDGE OWNER: STATE OF TENNES	SSEE	ROU
FIPS CODE: 63340		SPECIAL CAS
ROAD NAME: STATE HWY. 19		
CROSSING: DITCH Location: 0.22 MI. E of SR-3	JCT.	LOG MII SUFFICIENCY RATIN
	N	
(16a,b) LATITUDE:	N 35.73122 DEGREES	(112) MEETS NBIS BRIDGE LENGTH:
(17a,b) LONGITUDE: V	V 89.55636 DEGREES	(104) NATIONAL HIGHWAY SYSTEM:
(98a) BORDER BRIDGE STATE CODE:	N/A	(26) FUNCTIONAL CLASS: UR
(98b) PERCENT SHARE:	N/A	(101) PARALLEL BRIDGE:
(99) BORDER BRIDGE NUMBER:	NOT APPLICABLE	(102) TRAFFIC DIR:
BRIDGE TYPE AND MATERIAL (103) TEMPORARY BRID		(103) TEMPORARY BRIDGE: (110) NATIONAL TRUCK ROUTE:
(43a) MAIN SPAN MATERIAL: CONCRETE (44a) APPR SPAN MATERIAL: NOT APPLIC		(37) HISTORICAL CLASS: HISTORICA NOT BEEN
(45) NUMBER OF MAIN SPANS:	3	CONDITION RATI
(46) NUMBER OF APPROACH SPANS:	0	(58) DECK:
(107) TYPE OF DECK:	NOT APPLICABLE	(59) SUPERSTRUCTURE:
(108) TYPE OF WEARING SURFACE AND D	ECK PROTECTION:	(60) SUBSTRUCTURE:
A) TYPE OF SURFACE:	NOT APPLICABLE	(61) STREAM CHANNEL AND CHANNEL (62) CULVERT CONDITION (IF APPLICAB
B) TYPE MEMBRANE:		DESIGN LOAD AND WEIG
C) TYPE PROTECTION:	NOT APPLICABLE	DESIGN LUAD AND WEIG

— AGE AND SERVICE -(27) YEAR THE BRIDGE WAS BUILT: 1987 (106) YEAR THE BRIDGE WAS REHABILITATED: N/A (42a) SERVICE ON BRIDGE: HIGHWAY WATERWAY (42b) UNDER BRIDGE: (28a) NUMBER OF LANES CARRIED BY BRIDGE: 2 (28b) NUMBER OF LANES UNDER THE BRIDGE: 0 GEOMETRIC DATA -(48) MAXIMUM SPAN LENGTH: 11.5 FT (49) TOTAL BRIDGE LENGTH: 37.4 FT (50a) LEFT SIDEWALK WIDTH: 0.0 FT (50b) RIGHT SIDEWALK WIDTH: 0.0 FT (51) BRIDGE CURB TO CURB WIDTH: 48.6 FT (52) BRIDGE OUT TO OUT WIDTH: 69.9 FT (32) APPROACH ROADWAY (W/ SHLDS) WIDTH: 47.9 FT (33) BRIDGE MEDIAN: NO MEDIAN (34) BRIDGE SKEW: **30 DEGREES** (35) BRIDGE FLARE: **NO FLARE** (520) MIN VERTICAL CLEARANCE OVER RD: NO RESTRICTION (47) MIN HORIZONTAL CLEARANCE ON ROADWAY: 47.9 FT (54a) VERT UNDERCLR: NOT A HIGHWAY OR RAILROAD (54b) MIN VERTICAL UNDERCLEARANCE: NOT APPLICABLE (55a) HORZ UNDERCLR: NOT A HIGHWAY OR RAILROAD (55b) MIN HORZ UNDERCLR ON RIGHT: NOT APPLICABLE (56) MIN HORZ UNDERCLR ON LEFT: NOT APPLICABLE NAVIGATION DATA (38) NAV CONTROL: **NO NAVIGATION CONTROL** (39) NAVIGATION VERTICAL CLEARANCE: N/A (116) LIFT BRIDGE VERT CLEARANCE: N/A (40) NAVIGATION HORZ CLEARANCE: N/A



NTY: LAUDERDALE JTE: SR019 ASE: 0

- ICE: 1
 - IILE: 19.30
- ING: 93.4

ON -

(112) MEETS NBIS BRIDGE LENGTH:	YES
(104) NATIONAL HIGHWAY SYSTEM:	IHS ROUTE
(26) FUNCTIONAL CLASS: URBAN PRINCIPAL	ARTERIAL
(101) PARALLEL BRIDGE: NO PARALL	EL BRIDGE
	Y TRAFFIC
	PPLICABLE
(110) NATIONAL TRUCK ROUTE: NOT ON TRUCK	-
(37) HISTORICAL CLASS: HISTORICAL SIGNIFICANC NOT BEEN DETERMINED	E HAS
(58) DECK:	N
(59) SUPERSTRUCTURE:	N
(60) SUBSTRUCTURE:	Ν
(61) STREAM CHANNEL AND CHANNEL PROTECTION:	6
(62) CULVERT CONDITION (IF APPLICABLE):	6
DESIGN LOAD AND WEIGHT POSTING	; ——
(31) DESIGN LOADING:	HS-20-44
WEIGHT POSTING (2 AXLE VEHICLES): ALL LEC	GAL LOADS
WEIGHT POSTING (3 OR MORE AXLES): ALL LEC	GAL LOADS
(70) BRIDGE POSTING CODE:	5
(41) WT POSTING STATUS: OPEN	
APPRAISAL	
(67) STRUCTURAL EVALUATION:	6
(68) DECK GEOMETRY:	9
(69) UNDERCLEARANCE RATING:	N
(71) WATERWAY ADEQUACY:	6
(72) APPROACH ROADWAY ALIGNMENT:	8
	0000
	8
(75) TYPE OF WORK: NOT APPLICABLE(76) LENGTH OF BRIDGE IMPROVEMENT:	N/A
(76) LENGTH OF BRIDGE IMPROVEMENT. (94) BRIDGE IMPROVEMENT COST:	N/A
(95) ROADWAY IMPROVEMENT COST:	
(96) TOTAL PROJECT COST:	
(97) YEAR OF IMPROVEMENT COST ESTIMATE:	
INSPECTION DATES	
(90) DATE OF LAST REGULAR INSPECTION:	12/17/2019
(91) REGULAR INSPECTION FREQUENCY (MONTHS):	24
(93b) DATE OF LAST UNDERWATER INSP (MO/YR):	N/A
(92b) UNDERWATER INSP FREQUENCY (MONTHS):	Ν
(93c) DATE OF SPECIAL INSPECTION (MO/YR):	N/A
(92c) SPECIAL INSP FREQUENCY (MONTHS):	N

PRODUCED PURSUANT TO PUBLIC RECORDS REQUEST This document is covered by 23 USC §409 and its production pursuant to a public document records request does not waive the provisions of §409

PUBLICATION DATE 19-Mar-20

NATIONAL BRIDGE INVENTOR TENNESSEE INVENTORY AND APPRAIS	TNN
BRIDGE ID NUMBER: 49SR0190041	COUNTY: LAUDERDALE
BRIDGE OWNER: STATE OF TENNESSEE	ROUTE: SR019
FIPS CODE: 63340	SPECIAL CASE: 0
ROAD NAME: STATE HWY. 19	COUNTY SEQUENCE: 1
CROSSING: HYDE CREEK	LOG MILE: 19.72
LOCATION: 0.63 MI. E OF SR-3 JCT.	SUFFICIENCY RATING: 80.6
IDENTIFICATION	CLASSIFICATION
(16a,b) LATITUDE: N 35.72764 DEGREES	(112) MEETS NBIS BRIDGE LENGTH: YES
(17a,b) LONGITUDE: W 89.55039 DEGREES	(104) NATIONAL HIGHWAY SYSTEM: NHS ROUTE
(98a) BORDER BRIDGE STATE CODE: N/A	(26) FUNCTIONAL CLASS: URBAN PRINCIPAL ARTERIAL
(98b) PERCENT SHARE: N/A	(101) PARALLEL BRIDGE: NO PARALLEL BRIDGE
(99) BORDER BRIDGE NUMBER: NOT APPLICABLE	(102) TRAFFIC DIR: 2-WAY TRAFFIC
	(102) TRAFTIC DIR. 2-WAT TRAFFIC
BRIDGE TYPE AND MATERIAL	(110) NATIONAL TRUCK ROUTE: NOT ON TRUCK NETWORK
(43a) MAIN SPAN MATERIAL: PRESTRESSED CONCRETE CONTINUOUS	(37) HISTORICAL CLASS: HISTORICAL SIGNIFICANCE HAS NOT BEEN DETERMINED
(44a) APPR SPAN MATERIAL: NOT APPLICABLE	CONDITION RATINGS
(45) NUMBER OF MAIN SPANS: 3	
(46) NUMBER OF APPROACH SPANS: 0	(58) DECK: 6
(107) TYPE OF DECK: CONCRETE PRECAST PANELS	(59) SUPERSTRUCTURE: 5
(108) TYPE OF WEARING SURFACE AND DECK PROTECTION:	(60) SUBSTRUCTURE: 7
A) TYPE OF SURFACE: MONOLITHIC CONCRETE	(61) STREAM CHANNEL AND CHANNEL PROTECTION: 6
B) TYPE MEMBRANE: NONE	(62) CULVERT CONDITION (IF APPLICABLE): N
C) TYPE PROTECTION: EPOXY COATED REINFORCING	DESIGN LOAD AND WEIGHT POSTING
AGE AND SERVICE	(31) DESIGN LOADING: HS-20-44
(27) YEAR THE BRIDGE WAS BUILT: 1987	WEIGHT POSTING (2 AXLE VEHICLES): ALL LEGAL LOADS
(106) YEAR THE BRIDGE WAS REHABILITATED: N/A	WEIGHT POSTING (3 OR MORE AXLES): ALL LEGAL LOADS
(42a) SERVICE ON BRIDGE: HIGHWAY	(70) BRIDGE POSTING CODE: 5
(42b) UNDER BRIDGE: WATERWAY	(41) WT POSTING STATUS: OPEN
(28a) NUMBER OF LANES CARRIED BY BRIDGE: 2	APPRAISAL
(28b) NUMBER OF LANES UNDER THE BRIDGE: 0	(67) STRUCTURAL EVALUATION: 5
GEOMETRIC DATA	(68) DECK GEOMETRY: 9
(48) MAXIMUM SPAN LENGTH: 34.1 FT	(69) UNDERCLEARANCE RATING: N
(49) TOTAL BRIDGE LENGTH: 100.1 FT	(71) WATERWAY ADEQUACY: 7
(50a) LEFT SIDEWALK WIDTH: 0.0 FT	(72) APPROACH ROADWAY ALIGNMENT: 8
(50b) RIGHT SIDEWALK WIDTH: 0.0 FT	(36) TRAFFIC SAFETY FEATURES: 1000
(51) BRIDGE CURB TO CURB WIDTH: 49.5 FT	(113) SCOUR CONDITION RATING: 5
(52) BRIDGE OUT TO OUT WIDTH: 51.8 FT	RECOMMENDED IMPROVEMENTS
(32) APPROACH ROADWAY (W/ SHLDS) WIDTH: 44.0 FT	(75) TYPE OF WORK: NOT APPLICABLE
(33) BRIDGE MEDIAN: NO MEDIAN	(76) LENGTH OF BRIDGE IMPROVEMENT: N/A
(34) BRIDGE SKEW: 50 DEGREES	(94) BRIDGE IMPROVEMENT COST:
(35) BRIDGE FLARE: NO FLARE	(95) ROADWAY IMPROVEMENT COST:
(520) MIN VERTICAL CLEARANCE OVER RD: NO RESTRICTION	(96) TOTAL PROJECT COST:
(47) MIN HORIZONTAL CLEARANCE ON ROADWAY: 49.5 FT	(97) YEAR OF IMPROVEMENT COST ESTIMATE:
(54a) VERT UNDERCLR: NOT A HIGHWAY OR RAILROAD	INSPECTION DATES
(54b) MIN VERTICAL UNDERCLEARANCE: NOT APPLICABLE	(90) DATE OF LAST REGULAR INSPECTION: 12/17/2019
(55a) HORZ UNDERCLR: NOT A HIGHWAY OR RAILROAD	(91) REGULAR INSPECTION FREQUENCY (MONTHS): 24
(55b) MIN HORZ UNDERCLR ON RIGHT: NOT APPLICABLE	(93b) DATE OF LAST UNDERWATER INSP (MO/YR): N/A
(56) MIN HORZ UNDERCLR ON LEFT: NOT APPLICABLE	(92b) UNDERWATER INSP FREQUENCY (MONTHS): N
NAVIGATION DATA	(93c) DATE OF SPECIAL INSPECTION (MO/YR): N/A

NO NAVIGATION CONTROL (38) NAV CONTROL: (39) NAVIGATION VERTICAL CLEARANCE: N/A (116) LIFT BRIDGE VERT CLEARANCE: N/A (40) NAVIGATION HORZ CLEARANCE: N/A

PRODUCED PURSUANT TO PUBLIC RECORDS REQUEST This document is covered by 23 USC §409 and its production pursuant to a public document records request does not waive the provisions of §409

(92c) SPECIAL INSP FREQUENCY (MONTHS):

Ν

PUBLICATION DATE 19-Mar-20

NATIONAL BRIDGE INVENTORY TDOT **TENNESSEE INVENTORY AND APPRAISAL REPORT** BRIDGE ID NUMBER: 49SR0190043 BRIDGE OWNER: STATE OF TENNESSEE ROUTE: SR019 FIPS CODE: 63340 SPECIAL CASE: 0 ROAD NAME: STATE HWY. 19 COUNTY SEQUENCE: 1 CROSSING: SR-19 / SR-209 LOG MILE: 20.01 LOCATION: SR-19 SUFFICIENCY RATING: 84.8 IDENTIFICATION - CLASSIFICATION -(16a,b) LATITUDE: (112) MEETS NBIS BRIDGE LENGTH: Ν 35.72506 DEGREES 89.54644 DEGREES (17a,b) LONGITUDE: (104) NATIONAL HIGHWAY SYSTEM: w NHS ROUTE (98a) BORDER BRIDGE STATE CODE: N/A (26) FUNCTIONAL CLASS: **URBAN PRINCIPAL ARTERIAL** (98b) PERCENT SHARE: N/A (101) PARALLEL BRIDGE: **NO PARALLEL BRIDGE** (99) BORDER BRIDGE NUMBER: NOT APPLICABLE (102) TRAFFIC DIR: 2-WAY TRAFFIC (103) TEMPORARY BRIDGE: NOT APPLICABLE BRIDGE TYPE AND MATERIAL (110) NATIONAL TRUCK ROUTE: (43a) MAIN SPAN MATERIAL: PRESTRESSED CONCRETE (37) HISTORICAL CLASS: CONTINUOUS NOT BEEN DETERMINED (44a) APPR SPAN MATERIAL: NOT APPLICABLE CONDITION RATINGS • (45) NUMBER OF MAIN SPANS: 3 (58) DECK: (46) NUMBER OF APPROACH SPANS: 0 (59) SUPERSTRUCTURE: (107) TYPE OF DECK: CONCRETE PRECAST PANELS (60) SUBSTRUCTURE: (108) TYPE OF WEARING SURFACE AND DECK PROTECTION: (61) STREAM CHANNEL AND CHANNEL PROTECTION: **MONOLITHIC CONCRETE** A) TYPE OF SURFACE: (62) CULVERT CONDITION (IF APPLICABLE): **B) TYPE MEMBRANE:** NONE EPOXY COATED REINFORCING C) TYPE PROTECTION: (31) DESIGN LOADING: — AGE AND SERVICE -WEIGHT POSTING (2 AXLE VEHICLES): (27) YEAR THE BRIDGE WAS BUILT: 1986 WEIGHT POSTING (3 OR MORE AXLES): (106) YEAR THE BRIDGE WAS REHABILITATED: N/A (70) BRIDGE POSTING CODE: (42a) SERVICE ON BRIDGE: HIGHWAY (41) WT POSTING STATUS: OPEN HIGHWAY (42b) UNDER BRIDGE: APPRAISAL (28a) NUMBER OF LANES CARRIED BY BRIDGE: 2 (67) STRUCTURAL EVALUATION: (28b) NUMBER OF LANES UNDER THE BRIDGE: 4 (68) DECK GEOMETRY: GEOMETRIC DATA (69) UNDERCLEARANCE RATING: (48) MAXIMUM SPAN LENGTH: 71.9 FT (71) WATERWAY ADEQUACY: (49) TOTAL BRIDGE LENGTH: 179.1 FT (72) APPROACH ROADWAY ALIGNMENT: (50a) LEFT SIDEWALK WIDTH: 0.0 FT (36) TRAFFIC SAFETY FEATURES: (50b) RIGHT SIDEWALK WIDTH: 0.0 FT (113) SCOUR CONDITION RATING: (51) BRIDGE CURB TO CURB WIDTH: 47.9 FT (52) BRIDGE OUT TO OUT WIDTH: 49.9 FT (75) TYPE OF WORK: **BRIDGE REHABILITATION** (32) APPROACH ROADWAY (W/ SHLDS) WIDTH: 45.9 FT (76) LENGTH OF BRIDGE IMPROVEMENT: **NO MEDIAN** (33) BRIDGE MEDIAN: (94) BRIDGE IMPROVEMENT COST: (34) BRIDGE SKEW: 8 DEGREES ROADWAY IMPROVEMENT COST: (95)(35) BRIDGE FLARE: NO FLARE (96) TOTAL PROJECT COST: (520) MIN VERTICAL CLEARANCE OVER RD: NO RESTRICTION (97) YEAR OF IMPROVEMENT COST ESTIMATE: (47) MIN HORIZONTAL CLEARANCE ON ROADWAY: 47.9 FT INSPECTION DATES (54a) VERT UNDERCLR: **HIGHWAY BENEATH BRIDGE** (54b) MIN VERTICAL UNDERCLEARANCE: 24.34 FT (90) DATE OF LAST REGULAR INSPECTION: (55a) HORZ UNDERCLR: **HIGHWAY BENEATH BRIDGE** (91) REGULAR INSPECTION FREQUENCY (MONTHS): (55b) MIN HORZ UNDERCLR ON RIGHT: 9.84 FT (93b) DATE OF LAST UNDERWATER INSP (MO/YR): (56) MIN HORZ UNDERCLR ON LEFT: NOT APPLICABLE

- NAVIGATION DATA (38) NAV CONTROL: NOT APPLICABLE (39) NAVIGATION VERTICAL CLEARANCE: N/A (116) LIFT BRIDGE VERT CLEARANCE: N/A (40) NAVIGATION HORZ CLEARANCE: N/A

PRODUCED PURSUANT TO PUBLIC RECORDS REQUEST This document is covered by 23 USC §409 and its production pursuant to a public document records request does not waive the provisions of §409

COUNTY: LAUDERDALE

NOT ON TRUCK NETWORK HISTORICAL SIGNIFICANCE HAS

7 6 7 Ν Ν DESIGN LOAD AND WEIGHT POSTING HS-20-44 ALL LEGAL LOADS ALL LEGAL LOADS 5 6 9 6 Ν 8 1001

Ν RECOMMENDED IMPROVEMENTS 179.1 FT \$1,279,000.00 \$128,000.00 \$1,919,000.00 2020 12/17/2019 24

N/A (92b) UNDERWATER INSP FREQUENCY (MONTHS): Ν (93c) DATE OF SPECIAL INSPECTION (MO/YR): N/A (92c) SPECIAL INSP FREQUENCY (MONTHS): Ν

DEPARTMENT OF TRANSPORTATION

YES

NATIONAL BRIDGE INVENTORY TENNESSEE INVENTORY AND APPRAISAL REPORT	
BRIDGE ID NUMBER: 49SR0190045	
BRIDGE OWNER: STATE OF TENNESSEE	
FIPS CODE: 63340	SPEC
ROAD NAME: STATE HWY. 19	COUNTY SE
CROSSING: BRANCH	L
LOCATION: 0.09 MI. E OF SR-209 JCT.	SUFFICIENCY

(

(

(

(

(

(

(

IDENTIFICATION (16a,b) LATITUDE: 35.72436 DEGREES Ν (17a,b) LONGITUDE: w 89.54500 DEGREES (98a) BORDER BRIDGE STATE CODE: N/A (98b) PERCENT SHARE: N/A (99) BORDER BRIDGE NUMBER: NOT APPLICABLE BRIDGE TYPE AND MATERIAL (43a) MAIN SPAN MATERIAL: CONCRETE CONTINUOUS (44a) APPR SPAN MATERIAL: NOT APPLICABLE (45) NUMBER OF MAIN SPANS: 2 (46) NUMBER OF APPROACH SPANS: 0 (107) TYPE OF DECK: NOT APPLICABLE (108) TYPE OF WEARING SURFACE AND DECK PROTECTION: A) TYPE OF SURFACE: NOT APPLICABLE **B) TYPE MEMBRANE:** NOT APPLICABLE NOT APPLICABLE C) TYPE PROTECTION: — AGE AND SERVICE -(27) YEAR THE BRIDGE WAS BUILT: 1987 (106) YEAR THE BRIDGE WAS REHABILITATED: N/A (42a) SERVICE ON BRIDGE: HIGHWAY WATERWAY (42b) UNDER BRIDGE: (28a) NUMBER OF LANES CARRIED BY BRIDGE: 2 (28b) NUMBER OF LANES UNDER THE BRIDGE: 0 GEOMETRIC DATA -(48) MAXIMUM SPAN LENGTH: 12.1 FT (49) TOTAL BRIDGE LENGTH: 26.9 FT (50a) LEFT SIDEWALK WIDTH: 0.0 FT (50b) RIGHT SIDEWALK WIDTH: 0.0 FT (51) BRIDGE CURB TO CURB WIDTH: **UNDER FILL** (52) BRIDGE OUT TO OUT WIDTH: UNDER FILL (32) APPROACH ROADWAY (W/ SHLDS) WIDTH: 38.1 FT (33) BRIDGE MEDIAN: NO MEDIAN (34) BRIDGE SKEW: 8 DEGREES (35) BRIDGE FLARE: **NO FLARE** (520) MIN VERTICAL CLEARANCE OVER RD: NO RESTRICTION (47) MIN HORIZONTAL CLEARANCE ON ROADWAY: 38.4 FT (54a) VERT UNDERCLR: NOT A HIGHWAY OR RAILROAD (54b) MIN VERTICAL UNDERCLEARANCE: NOT APPLICABLE (55a) HORZ UNDERCLR: NOT A HIGHWAY OR RAILROAD (55b) MIN HORZ UNDERCLR ON RIGHT: NOT APPLICABLE (56) MIN HORZ UNDERCLR ON LEFT: NOT APPLICABLE - NAVIGATION DATA (38) NAV CONTROL: **NO NAVIGATION CONTROL** (39) NAVIGATION VERTICAL CLEARANCE: N/A (116) LIFT BRIDGE VERT CLEARANCE: N/A (40) NAVIGATION HORZ CLEARANCE: N/A



COUNTY: LAUDERDALE ROUTE: SR019 SPECIAL CASE: 0 COUNTY SEQUENCE: 1 LOG MILE: 20.10 SUFFICIENCY RATING: 86.3 CLASSIFICATION

(112) MEETS NBIS BRIDGE LENGTH:	YES
(104) NATIONAL HIGHWAY SYSTEM:	NHS ROUTE
(26) FUNCTIONAL CLASS: URBAN	PRINCIPAL ARTERIAL
(101) PARALLEL BRIDGE: N	IO PARALLEL BRIDGE
(102) TRAFFIC DIR:	2-WAY TRAFFIC
(103) TEMPORARY BRIDGE:	NOT APPLICABLE
(110) NATIONAL TRUCK ROUTE: NOT	ON TRUCK NETWORK
(37) HISTORICAL CLASS: HISTORICAL SI	GNIFICANCE HAS
NOT BEEN DET	ERMINED
CONDITION RATING	s ———
(58) DECK:	Ν
(59) SUPERSTRUCTURE:	Ν
(60) SUBSTRUCTURE:	Ν
(61) STREAM CHANNEL AND CHANNEL PRO	TECTION: 6
(62) CULVERT CONDITION (IF APPLICABLE):	6
DESIGN LOAD AND WEIGHT	
(31) DESIGN LOADING:	HS-20-44
WEIGHT POSTING (2 AXLE VEHICLES):	ALL LEGAL LOADS
WEIGHT POSTING (3 OR MORE AXLES):	ALL LEGAL LOADS
(70) BRIDGE POSTING CODE:	5
(41) WT POSTING STATUS: OPEN	
APPRAISAL -	
(67) STRUCTURAL EVALUATION:	6
(68) DECK GEOMETRY:	ů N
(69) UNDERCLEARANCE RATING:	N
(71) WATERWAY ADEQUACY:	7
(72) APPROACH ROADWAY ALIGNMENT:	8
(36) TRAFFIC SAFETY FEATURES:	0000
(113) SCOUR CONDITION RATING:	4
(75) TYPE OF WORK: NOT APPLICABLE	N/A
(76) LENGTH OF BRIDGE IMPROVEMENT:(94) BRIDGE IMPROVEMENT COST:	IN/A
(95) ROADWAY IMPROVEMENT COST:	
(96) TOTAL PROJECT COST:	
(90) YEAR OF IMPROVEMENT COST ESTIMA	
. ,	
INSPECTION DATES	
(90) DATE OF LAST REGULAR INSPECTION:	12/17/2019
	,
(93b) DATE OF LAST UNDERWATER INSP (MG	,
(92b) UNDERWATER INSP FREQUENCY (MOI	
(93c) DATE OF SPECIAL INSPECTION (MO/YF	R): N/A

PRODUCED PURSUANT TO PUBLIC RECORDS REQUEST This document is covered by 23 USC §409 and its production pursuant to a public document records request does not waive the provisions of §409

Ν

(92c) SPECIAL INSP FREQUENCY (MONTHS):

PUBLICATION DATE 19-Mar-20

NATIONAL BRIDGE INVENTOR TENNESSEE INVENTORY AND APPRAIS	TN
BRIDGE ID NUMBER: 49SR0190049	COUNTY: LAUDERDALE
BRIDGE OWNER: STATE OF TENNESSEE	ROUTE: SR019
FIPS CODE: 63340	SPECIAL CASE: 0
ROAD NAME: STATE HWY. 19	COUNTY SEQUENCE: 1
CROSSING: CNIC RAILROAD	LOG MILE: 20.19
LOCATION: 0.19 MI. E OF SR-209 JCT.	SUFFICIENCY RATING: 87.3
IDENTIFICATION	CLASSIFICATION
(16a,b) LATITUDE: N 35.72394 DEGREES	(112) MEETS NBIS BRIDGE LENGTH: YES
(17a,b) LONGITUDE: W 89.54353 DEGREES	(104) NATIONAL HIGHWAY SYSTEM: NHS ROUTE
(98a) BORDER BRIDGE STATE CODE: N/A	(26) FUNCTIONAL CLASS: URBAN PRINCIPAL ARTERIAL
(98b) PERCENT SHARE: N/A	(101) PARALLEL BRIDGE: NO PARALLEL BRIDGE
(99) BORDER BRIDGE NUMBER: NOT APPLICABLE	(102) TRAFFIC DIR: 2-WAY TRAFFIC
BRIDGE TYPE AND MATERIAL	(103) TEMPORARY BRIDGE: NOT APPLICABLE
(43a) MAIN SPAN MATERIAL: PRESTRESSED CONCRETE	(110) NATIONAL TRUCK ROUTE:NOT ON TRUCK NETWORK(37) HISTORICAL CLASS:HISTORICAL SIGNIFICANCE HAS
CONTINUOUS	(37) HISTORICAL CLASS: HISTORICAL SIGNIFICANCE HAS NOT BEEN DETERMINED
(44a) APPR SPAN MATERIAL: NOT APPLICABLE	CONDITION RATINGS
(45) NUMBER OF MAIN SPANS: 3	(58) DECK: 6
(46) NUMBER OF APPROACH SPANS: 0	(59) SUPERSTRUCTURE: 7
(107) TYPE OF DECK: CONCRETE PRECAST PANELS (108) TYPE OF WEARING SURFACE AND DECK PROTECTION:	(60) SUBSTRUCTURE: 7
A) TYPE OF SURFACE: MONOLITHIC CONCRETE	(61) STREAM CHANNEL AND CHANNEL PROTECTION: N
B) TYPE MEMBRANE: NONE	(62) CULVERT CONDITION (IF APPLICABLE):
C) TYPE PROTECTION: EPOXY COATED REINFORCING	DESIGN LOAD AND WEIGHT POSTING
AGE AND SERVICE	(31) DESIGN LOADING: HS-20-44
	WEIGHT POSTING (2 AXLE VEHICLES): ALL LEGAL LOADS
(27) YEAR THE BRIDGE WAS BUILT: 1987	WEIGHT POSTING (3 OR MORE AXLES): ALL LEGAL LOADS
(106) YEAR THE BRIDGE WAS REHABILITATED: N/A (42a) SERVICE ON BRIDGE: HIGHWAY	(70) BRIDGE POSTING CODE: 5
(42b) UNDER BRIDGE: RAILROAD	(41) WT POSTING STATUS: OPEN
(28a) NUMBER OF LANES CARRIED BY BRIDGE: 2	APPRAISAL
(28b) NUMBER OF LANES UNDER THE BRIDGE: 0	(67) STRUCTURAL EVALUATION: 7
GEOMETRIC DATA	(68) DECK GEOMETRY: 9
(48) MAXIMUM SPAN LENGTH: 68.9 FT	(69) UNDERCLEARANCE RATING: 9
(49) TOTAL BRIDGE LENGTH: 169.9 FT	(71) WATERWAY ADEQUACY: N
(50a) LEFT SIDEWALK WIDTH: 0.0 FT	(72) APPROACH ROADWAY ALIGNMENT: 8
(50b) RIGHT SIDEWALK WIDTH: 0.0 FT	(36) TRAFFIC SAFETY FEATURES: 1000
(51) BRIDGE CURB TO CURB WIDTH: 47.9 FT	(113) SCOUR CONDITION RATING: N
(52) BRIDGE OUT TO OUT WIDTH: 49.9 FT	RECOMMENDED IMPROVEMENTS
(32) APPROACH ROADWAY (W/ SHLDS) WIDTH: 45.9 FT	(75) TYPE OF WORK: NOT APPLICABLE
(33) BRIDGE MEDIAN: NO MEDIAN	(76) LENGTH OF BRIDGE IMPROVEMENT: N/A
(34) BRIDGE SKEW: 11 DEGREES	(94) BRIDGE IMPROVEMENT COST:
(35) BRIDGE FLARE: NO FLARE	(95) ROADWAY IMPROVEMENT COST:
(520) MIN VERTICAL CLEARANCE OVER RD: NO RESTRICTION	(96) TOTAL PROJECT COST:(97) YEAR OF IMPROVEMENT COST ESTIMATE:
(47) MIN HORIZONTAL CLEARANCE ON ROADWAY: 47.9 FT	
(54a) VERT UNDERCLR: RAILROAD BENEATH BRIDGE	
(54b) MIN VERTICAL UNDERCLEARANCE: 24.34 FT (55a) HORZ UNDERCLR: RAILROAD BENEATH BRIDGE	(90) DATE OF LAST REGULAR INSPECTION: 12/17/2019 (91) REGULAR INSPECTION FREQUENCY (MONTHS): 24
(55b) MIN HORZ UNDERCLR ON RIGHT: 40.35 FT	(91) REGULAR INSPECTION FREQUENCY (MONTHS):24(93b) DATE OF LAST UNDERWATER INSP (MO/YR):N/A
(56) MIN HORZ UNDERCLR ON LEFT: 24.28 FT	(92b) UNDERWATER INSP FREQUENCY (MONTHS): N
	(93c) DATE OF SPECIAL INSPECTION (MO/YR): N/A
(38) NAV CONTROL: NOT APPLICABLE	(92c) SPECIAL INSP_FREQUENCY (MONTHS):
(39) NAVIGATION VERTICAL CLEARANCE: N/A	
(116) LIFT BRIDGE VERT CLEARANCE: N/A	PRODUCED PURSUANT TO PUPLIC RECORDS DEQUEST
(40) NAVIGATION HORZ CLEARANCE: N/A	PUBLIC RECORDS REQUEST This document is covered by 23 USC 8409
	This document is covered by 23 USC §409

PUBLICATION DATE 19-Mar-20

This document is covered by 23 USC §409 and its production pursuant to a public document records request does not waive the provisions of §409

NATIONAL BRIDGE INVENTORY **TENNESSEE INVENTORY AND APPRAISAL REPORT**

BRIDGE ID NUMBER: 49SR0190047 BRIDGE OWNER: STATE OF TENNESSEE FIPS CODE: 00000 ROAD NAME: STATE HWY. 19 CROSSING: BRANCH LOCATION: 1.13 MI. E OF SR-209 JCT. IDENTIFICATION (16a,b) LATITUDE: Ν 35.72436 DEGREES (17a,b) LONGITUDE: w 89.52653 DEGREES (98a) BORDER BRIDGE STATE CODE: N/A (98b) PERCENT SHARE: N/A (101) PARALLEL BRIDGE: (99) BORDER BRIDGE NUMBER: (102) TRAFFIC DIR: NOT APPLICABLE BRIDGE TYPE AND MATERIAL (110) NATIONAL TRUCK ROUTE: (43a) MAIN SPAN MATERIAL: CONCRETE CONTINUOUS (44a) APPR SPAN MATERIAL: NOT APPLICABLE (45) NUMBER OF MAIN SPANS: 2 (46) NUMBER OF APPROACH SPANS: 0 (107) TYPE OF DECK: NOT APPLICABLE (108) TYPE OF WEARING SURFACE AND DECK PROTECTION: A) TYPE OF SURFACE: NOT APPLICABLE **B) TYPE MEMBRANE:** NOT APPLICABLE NOT APPLICABLE C) TYPE PROTECTION: — AGE AND SERVICE -(27) YEAR THE BRIDGE WAS BUILT: 1987 (106) YEAR THE BRIDGE WAS REHABILITATED: N/A (42a) SERVICE ON BRIDGE: HIGHWAY (42b) UNDER BRIDGE: WATERWAY (28a) NUMBER OF LANES CARRIED BY BRIDGE: 2 (28b) NUMBER OF LANES UNDER THE BRIDGE: 0 GEOMETRIC DATA -(48) MAXIMUM SPAN LENGTH: 14.1 FT (49) TOTAL BRIDGE LENGTH: 32.2 FT (50a) LEFT SIDEWALK WIDTH: 0.0 FT 0.0 FT (50b) RIGHT SIDEWALK WIDTH: (51) BRIDGE CURB TO CURB WIDTH: UNDER FILL UNDER FILL (52) BRIDGE OUT TO OUT WIDTH: (32) APPROACH ROADWAY (W/ SHLDS) WIDTH: 46.9 FT (33) BRIDGE MEDIAN: NO MEDIAN (34) BRIDGE SKEW: 45 DEGREES (35) BRIDGE FLARE: NO FLARE (520) MIN VERTICAL CLEARANCE OVER RD: NO RESTRICTION (47) MIN HORIZONTAL CLEARANCE ON ROADWAY: 50.5 FT (54a) VERT UNDERCLR: NOT A HIGHWAY OR RAILROAD (54b) MIN VERTICAL UNDERCLEARANCE: NOT APPLICABLE (55a) HORZ UNDERCLR: NOT A HIGHWAY OR RAILROAD (55b) MIN HORZ UNDERCLR ON RIGHT: NOT APPLICABLE (56) MIN HORZ UNDERCLR ON LEFT: NOT APPLICABLE - NAVIGATION DATA (38) NAV CONTROL: NO NAVIGATION CONTROL (39) NAVIGATION VERTICAL CLEARANCE: N/A (116) LIFT BRIDGE VERT CLEARANCE: N/A (40) NAVIGATION HORZ CLEARANCE: N/A



COUNTY: LAUDERDALE ROUTE: SR019 SPECIAL CASE: 0 COUNTY SEQUENCE: 1 LOG MILE: 21.14 SUFFICIENCY RATING: 86.3 - CLASSIFICATION (112) MEETS NBIS BRIDGE LENGTH: YES (104) NATIONAL HIGHWAY SYSTEM: NHS ROUTE (26) FUNCTIONAL CLASS: **RURAL ARTERIAL NO PARALLEL BRIDGE** 2-WAY TRAFFIC (103) TEMPORARY BRIDGE: NOT APPLICABLE

NOT ON TRUCK NETWORK (37) HISTORICAL CLASS: HISTORICAL SIGNIFICANCE HAS NOT BEEN DETERMINED

CONDITION RATINGS

CONDITION RATINGS	
(58) DECK:	N
(59) SUPERSTRUCTURE:	Ν
(60) SUBSTRUCTURE:	Ν
(61) STREAM CHANNEL AND CHANNEL PROTECTION:	6
(62) CULVERT CONDITION (IF APPLICABLE):	6
DESIGN LOAD AND WEIGHT POSTIN	G ——
(31) DESIGN LOADING:	HS-20-44
WEIGHT POSTING (2 AXLE VEHICLES): ALL LE	EGAL LOADS
WEIGHT POSTING (3 OR MORE AXLES): ALL LE	EGAL LOADS
(70) BRIDGE POSTING CODE:	5
(41) WT POSTING STATUS: OPEN	
APPRAISAL	
(67) STRUCTURAL EVALUATION:	6
(68) DECK GEOMETRY:	N
(69) UNDERCLEARANCE RATING:	Ν
(71) WATERWAY ADEQUACY:	7
(72) APPROACH ROADWAY ALIGNMENT:	8
(36) TRAFFIC SAFETY FEATURES:	0000
(113) SCOUR CONDITION RATING:	8
RECOMMENDED IMPROVEMENTS	;
(75) TYPE OF WORK: NOT APPLICABLE	
(76) LENGTH OF BRIDGE IMPROVEMENT:	N/A
(94) BRIDGE IMPROVEMENT COST:	
(95) ROADWAY IMPROVEMENT COST:	
(96) TOTAL PROJECT COST:	
(97) YEAR OF IMPROVEMENT COST ESTIMATE:	
INSPECTION DATES	
(90) DATE OF LAST REGULAR INSPECTION:	12/18/2019
(91) REGULAR INSPECTION FREQUENCY (MONTHS):	24
(93b) DATE OF LAST UNDERWATER INSP (MO/YR):	N/A
(92b) UNDERWATER INSP FREQUENCY (MONTHS):	N

(93c) DATE OF SPECIAL INSPECTION (MO/YR): N/A (92c) SPECIAL INSP FREQUENCY (MONTHS): Ν

> PRODUCED PURSUANT TO PUBLIC RECORDS REQUEST This document is covered by 23 USC §409 and its production pursuant to a public document records request does not waive the provisions of §409

PUBLICATION DATE 19-Mar-20

NATIONAL BRIDGE INVENTOR TENNESSEE INVENTORY AND APPRAIS	TN
BRIDGE ID NUMBER: 49SR0190035	COUNTY: LAUDERDALE
BRIDGE OWNER: STATE OF TENNESSEE	ROUTE: SR019
FIPS CODE: 00000	SPECIAL CASE: 0
ROAD NAME: STATE HWY. 19	COUNTY SEQUENCE: 1
CROSSING: BRANCH	LOG MILE: 23.90
LOCATION: 2.24 MI FR HAYWOOD CO LN	SUFFICIENCY RATING: 70.8
IDENTIFICATION	CLASSIFICATION
(16a,b) LATITUDE: N 35.71550 DEGREES	(112) MEETS NBIS BRIDGE LENGTH: YES
(17a,b) LONGITUDE: W 89.47964 DEGREES	(104) NATIONAL HIGHWAY SYSTEM: NOT A NHS ROUTE
(98a) BORDER BRIDGE STATE CODE: N/A	(26) FUNCTIONAL CLASS: RURAL ARTERIAL
(98b) PERCENT SHARE: N/A	(101) PARALLEL BRIDGE: NO PARALLEL BRIDGE
(99) BORDER BRIDGE NUMBER: NOT APPLICABLE	(102) TRAFFIC DIR: 2-WAY TRAFFIC
BRIDGE TYPE AND MATERIAL	(103) TEMPORARY BRIDGE: NOT APPLICABLE
(43a) MAIN SPAN MATERIAL: CONCRETE	(110) NATIONAL TRUCK ROUTE: NOT ON TRUCK NETWORK
(44a) APPR SPAN MATERIAL: NOT APPLICABLE	(37) HISTORICAL CLASS: HISTORICAL SIGNIFICANCE HAS NOT BEEN DETERMINED
(45) NUMBER OF MAIN SPANS: 1	CONDITION RATINGS
(45) NUMBER OF APPROACH SPANS: 0	(58) DECK: 7
(107) TYPE OF DECK: CONCRETE CAST-IN-PLACE	(59) SUPERSTRUCTURE: 6
(108) TYPE OF WEARING SURFACE AND DECK PROTECTION:	(60) SUBSTRUCTURE: 6
A) TYPE OF SURFACE: ASPHALT	(61) STREAM CHANNEL AND CHANNEL PROTECTION: 7
B) TYPE MEMBRANE: NONE	(62) CULVERT CONDITION (IF APPLICABLE): N
C) TYPE PROTECTION: NONE	DESIGN LOAD AND WEIGHT POSTING
AGE AND SERVICE	(31) DESIGN LOADING: H-15-44
(27) YEAR THE BRIDGE WAS BUILT: 1928	WEIGHT POSTING (2 AXLE VEHICLES): ALL LEGAL LOADS
(106) YEAR THE BRIDGE WAS REHABILITATED: 1962	WEIGHT POSTING (3 OR MORE AXLES): ALL LEGAL LOADS
(42a) SERVICE ON BRIDGE: HIGHWAY	(70) BRIDGE POSTING CODE: 5
(42b) UNDER BRIDGE: WATERWAY	(41) WT POSTING STATUS: OPEN
(28a) NUMBER OF LANES CARRIED BY BRIDGE: 2	APPRAISAL
(28b) NUMBER OF LANES UNDER THE BRIDGE: 0	(67) STRUCTURAL EVALUATION: 6
GEOMETRIC DATA	(68) DECK GEOMETRY: 4 (69) UNDERCLEARANCE RATING: N
(48) MAXIMUM SPAN LENGTH: 33.1 FT	(71) WATERWAY ADEQUACY: 6
(49) TOTAL BRIDGE LENGTH: 33.1 FT	(72) APPROACH ROADWAY ALIGNMENT: 8
(50a) LEFT SIDEWALK WIDTH: 0.0 FT	(36) TRAFFIC SAFETY FEATURES: 0011
(50b) RIGHT SIDEWALK WIDTH: 0.0 FT	(113) SCOUR CONDITION RATING: 5
(51) BRIDGE CURB TO CURB WIDTH: 29.9 FT	RECOMMENDED IMPROVEMENTS
(52) BRIDGE OUT TO OUT WIDTH: 36.4 FT (32) APPROACH ROADWAY (W/ SHLDS) WIDTH: 40.0 FT	(75) TYPE OF WORK: BRIDGE WIDENING (NO DECK REPAIRS NEEDED)
(33) BRIDGE MEDIAN: NO MEDIAN	(76) LENGTH OF BRIDGE IMPROVEMENT: 33.1 FT
(34) BRIDGE SKEW: 0 DEGREES	(94) BRIDGE IMPROVEMENT COST: \$69,000.00
(35) BRIDGE FLARE: NO FLARE	(95) ROADWAY IMPROVEMENT COST: \$7,000.00
(520) MIN VERTICAL CLEARANCE OVER RD: NO RESTRICTION	(96) TOTAL PROJECT COST: \$104,000.00
(47) MIN HORIZONTAL CLEARANCE ON ROADWAY: 29.9 FT	(97) YEAR OF IMPROVEMENT COST ESTIMATE: 2020
(54a) VERT UNDERCLR: NOT A HIGHWAY OR RAILROAD	INSPECTION DATES
(54b) MIN VERTICAL UNDERCLEARANCE: NOT APPLICABLE	(90) DATE OF LAST REGULAR INSPECTION: 12/18/2019
(55a) HORZ UNDERCLR: NOT A HIGHWAY OR RAILROAD	(91) REGULAR INSPECTION FREQUENCY (MONTHS): 24
(55b) MIN HORZ UNDERCLR ON RIGHT:NOT APPLICABLE(56) MIN HORZ UNDERCLR ON LEFT:NOT APPLICABLE	(93b) DATE OF LAST UNDERWATER INSP (MO/YR):N/A(92b) UNDERWATER INSP FREQUENCY (MONTHS):N
	(920) ONDERWATER INSPEREQUENCE (MONTHS). N/A
(38) NAV CONTROL: NO NAVIGATION CONTROL	(92c) SPECIAL INSP_FREQUENCY (MONTHS):
(39) NAVIGATION VERTICAL CLEARANCE: N/A	
(116) LIFT BRIDGE VERT CLEARANCE: N/A	PRODUCED PURSUANT TO
(40) NAVIGATION HORZ CLEARANCE: N/A	PUBLIC RECORDS REQUEST This document is covered by 23 USC \$409
	and its production pursuant to a public

PUBLICATION DATE 19-Mar-20 and its production pursuant to a public document records request does not waive the provisions of §409

NATIONAL BRIDGE INVENTOR TENNESSEE INVENTORY AND APPRAIS	TN
BRIDGE ID NUMBER: 49SR0190037	COUNTY: LAUDERDALE
BRIDGE OWNER: STATE OF TENNESSEE	ROUTE: SR019
FIPS CODE: 00000	SPECIAL CASE: 0
ROAD NAME: STATE HWY. 19	COUNTY SEQUENCE: 1
CROSSING: BRANCH	LOG MILE: 24.52
LOCATION: 1.62 MI FR HAYWOOD CO LN	SUFFICIENCY RATING: 76.4
IDENTIFICATION	CLASSIFICATION
(16a,b) LATITUDE: N 35.71439 DEGREES	(112) MEETS NBIS BRIDGE LENGTH: YES
(17a,b) LONGITUDE: W 89.46875 DEGREES	(104) NATIONAL HIGHWAY SYSTEM: NOT A NHS ROUTE
(174,5) LONGHODE. W 89.46675 DEGREES (98a) BORDER BRIDGE STATE CODE: N/A	(26) FUNCTIONAL CLASS: RURAL ARTERIAL
(98b) PERCENT SHARE: N/A	(101) PARALLEL BRIDGE: NO PARALLEL BRIDGE
(99) BORDER BRIDGE NUMBER: NOT APPLICABLE	(102) TRAFFIC DIR: 2-WAY TRAFFIC
	(103) TEMPORARY BRIDGE: NOT APPLICABLE
BRIDGE TYPE AND MATERIAL	(110) NATIONAL TRUCK ROUTE: NOT ON TRUCK NETWORK
(43a) MAIN SPAN MATERIAL: CONCRETE CONTINUOUS (44a) APPR SPAN MATERIAL: NOT APPLICABLE	(37) HISTORICAL CLASS: HISTORICAL SIGNIFICANCE HAS NOT BEEN DETERMINED
	CONDITION RATINGS
(45) NUMBER OF MAIN SPANS: 2 (46) NUMBER OF APPROACH SPANS: 0	(58) DECK: N
	(59) SUPERSTRUCTURE: N
(107) TYPE OF DECK: CONCRETE CAST-IN-PLACE (108) TYPE OF WEARING SURFACE AND DECK PROTECTION:	(60) SUBSTRUCTURE: N
	(61) STREAM CHANNEL AND CHANNEL PROTECTION: 6
A) TYPE OF SURFACE: ASPHALT B) TYPE MEMBRANE: NONE	(62) CULVERT CONDITION (IF APPLICABLE): 6
C) TYPE PROTECTION: NONE	DESIGN LOAD AND WEIGHT POSTING
,	(31) DESIGN LOADING: H-15-44
AGE AND SERVICE	WEIGHT POSTING (2 AXLE VEHICLES): ALL LEGAL LOADS
(27) YEAR THE BRIDGE WAS BUILT: 1929	WEIGHT POSTING (2 AKEE VEHICLES): ALL LEGAL LOADS
(106) YEAR THE BRIDGE WAS REHABILITATED: N/A	(70) BRIDGE POSTING CODE: 5
(42a) SERVICE ON BRIDGE: HIGHWAY	(41) WT POSTING STATUS: OPEN
(42b) UNDER BRIDGE: WATERWAY	
(28a) NUMBER OF LANES CARRIED BY BRIDGE: 2	
(28b) NUMBER OF LANES UNDER THE BRIDGE: 0	(67) STRUCTURAL EVALUATION:5(68) DECK GEOMETRY:4
GEOMETRIC DATA	(69) UNDERCLEARANCE RATING: N
(48) MAXIMUM SPAN LENGTH: 12.1 FT	(71) WATERWAY ADEQUACY: 6
(49) TOTAL BRIDGE LENGTH: 26.9 FT	(72) APPROACH ROADWAY ALIGNMENT: 8
(50a) LEFT SIDEWALK WIDTH: 0.0 FT	(36) TRAFFIC SAFETY FEATURES: 1111
(50b) RIGHT SIDEWALK WIDTH: 0.0 FT	(113) SCOUR CONDITION RATING: 8
(51) BRIDGE CURB TO CURB WIDTH: 32.2 FT	
(52) BRIDGE OUT TO OUT WIDTH: 34.1 FT	
(32) APPROACH ROADWAY (W/ SHLDS) WIDTH: 29.9 FT	(75) TYPE OF WORK: BRIDGE WIDENING (NO DECK REPAIRS NEEDED)
(33) BRIDGE MEDIAN: NO MEDIAN	(76) LENGTH OF BRIDGE IMPROVEMENT: 26.9 FT
(34) BRIDGE SKEW: 30 DEGREES	(94) BRIDGE IMPROVEMENT COST: \$69,000.00
(35) BRIDGE FLARE: NO FLARE	(95) ROADWAY IMPROVEMENT COST: \$7,000.00
(520) MIN VERTICAL CLEARANCE OVER RD: NO RESTRICTION	(96) TOTAL PROJECT COST: \$104,000.00
(47) MIN HORIZONTAL CLEARANCE ON ROADWAY: 31.8 FT	(97) YEAR OF IMPROVEMENT COST ESTIMATE: 2020
(54a) VERT UNDERCLR: NOT A HIGHWAY OR RAILROAD	INSPECTION DATES
(54b) MIN VERTICAL UNDERCLEARANCE: NOT APPLICABLE	(90) DATE OF LAST REGULAR INSPECTION: 12/18/2019
(55a) HORZ UNDERCLR: NOT A HIGHWAY OR RAILROAD	(91) REGULAR INSPECTION FREQUENCY (MONTHS): 24
(55b) MIN HORZ UNDERCLR ON RIGHT: NOT APPLICABLE	(93b) DATE OF LAST UNDERWATER INSP (MO/YR): N/A
(56) MIN HORZ UNDERCLR ON LEFT: NOT APPLICABLE	(92b) UNDERWATER INSP FREQUENCY (MONTHS):
	(93c) DATE OF SPECIAL INSPECTION (MO/YR): N/A
(38) NAV CONTROL: NO NAVIGATION CONTROL	(92c) SPECIAL INSP FREQUENCY (MONTHS):
(39) NAVIGATION VERTICAL CLEARANCE: N/A	
(116) LIFT BRIDGE VERT CLEARANCE: N/A	PRODUCED PURSUANT TO DUPLIC DECORDS DEOLIEST
(40) NAVIGATION HORZ CLEARANCE: N/A	PUBLIC RECORDS REQUEST This document is covered by 23 USC §409 and its production pursuant to a public

and its production pursuant to a public document records request does not waive the provisions of §409

NATIONAL BRIDGE INVENTOR TENNESSEE INVENTORY AND APPRAIS	TN
BRIDGE ID NUMBER: 49SR0870003	COUNTY: LAUDERDALE
BRIDGE OWNER: STATE OF TENNESSEE	ROUTE: SR087
FIPS CODE: 00000	SPECIAL CASE: 0
ROAD NAME: SR-87	COUNTY SEQUENCE: 1
CROSSING: BRANCH	LOG MILE: 0.94
LOCATION: 1.28 MI. W OF SR-207 JCT.	SUFFICIENCY RATING: 89.1
(16a,b) LATITUDE: N 35.60769 DEGREES	(112) MEETS NBIS BRIDGE LENGTH: YES
(17a,b) LONGITUDE: W 89.87164 DEGREES	(104) NATIONAL HIGHWAY SYSTEM: NOT A NHS ROUTE
(98a) BORDER BRIDGE STATE CODE: N/A	(26) FUNCTIONAL CLASS: RURAL MAJOR COLLECTOR
(98b) PERCENT SHARE: N/A	(101) PARALLEL BRIDGE: NO PARALLEL BRIDGE
(99) BORDER BRIDGE NUMBER: NOT APPLICABLE	(102) TRAFFIC DIR: 2-WAY TRAFFIC
	(103) TEMPORARY BRIDGE: NOT APPLICABLE
BRIDGE TYPE AND MATERIAL	(110) NATIONAL TRUCK ROUTE: NOT ON TRUCK NETWORK
(43a) MAIN SPAN MATERIAL: CONCRETE CONTINUOUS	(37) HISTORICAL CLASS: HISTORICAL SIGNIFICANCE HAS
(44a) APPR SPAN MATERIAL: NOT APPLICABLE	NOT BEEN DETERMINED
(45) NUMBER OF MAIN SPANS: 2	CONDITION RATINGS
(46) NUMBER OF APPROACH SPANS: 0	(58) DECK: N
(107) TYPE OF DECK: NOT APPLICABLE	(59) SUPERSTRUCTURE: N
(108) TYPE OF WEARING SURFACE AND DECK PROTECTION:	(60) SUBSTRUCTURE: N
A) TYPE OF SURFACE: NOT APPLICABLE	(61) STREAM CHANNEL AND CHANNEL PROTECTION: 6
B) TYPE MEMBRANE: NOT APPLICABLE	(62) CULVERT CONDITION (IF APPLICABLE): 7
C) TYPE PROTECTION: NOT APPLICABLE	DESIGN LOAD AND WEIGHT POSTING
AGE AND SERVICE	(31) DESIGN LOADING: HS-20-44
(27) YEAR THE BRIDGE WAS BUILT: 1982	WEIGHT POSTING (2 AXLE VEHICLES): ALL LEGAL LOADS
(106) YEAR THE BRIDGE WAS REHABILITATED: N/A	WEIGHT POSTING (3 OR MORE AXLES): ALL LEGAL LOADS
(42a) SERVICE ON BRIDGE: HIGHWAY	(70) BRIDGE POSTING CODE: 5
(42b) UNDER BRIDGE: WATERWAY	(41) WT POSTING STATUS: OPEN
(28a) NUMBER OF LANES CARRIED BY BRIDGE: 2	APPRAISAL
(28b) NUMBER OF LANES UNDER THE BRIDGE: 0	(67) STRUCTURAL EVALUATION: 7
GEOMETRIC DATA	(68) DECK GEOMETRY: N
(48) MAXIMUM SPAN LENGTH: 13.1 FT	(69) UNDERCLEARANCE RATING: N
(49) TOTAL BRIDGE LENGTH: 26.9 FT	(71) WATERWAY ADEQUACY: 6
(50a) LEFT SIDEWALK WIDTH: 0.0 FT	(72) APPROACH ROADWAY ALIGNMENT: 8
(50b) RIGHT SIDEWALK WIDTH: 0.0 FT	(36) TRAFFIC SAFETY FEATURES: 0000
(51) BRIDGE CURB TO CURB WIDTH: UNDER FILL	(113) SCOUR CONDITION RATING: 8
(52) BRIDGE OUT TO OUT WIDTH: UNDER FILL	RECOMMENDED IMPROVEMENTS
(32) APPROACH ROADWAY (W/ SHLDS) WIDTH: 29.9 FT	(75) TYPE OF WORK: NOT APPLICABLE
(33) BRIDGE MEDIAN: NO MEDIAN	(76) LENGTH OF BRIDGE IMPROVEMENT: N/A
(34) BRIDGE SKEW: 30 DEGREES	(94) BRIDGE IMPROVEMENT COST:
(35) BRIDGE FLARE: NO FLARE	(95) ROADWAY IMPROVEMENT COST:
(520) MIN VERTICAL CLEARANCE OVER RD: NO RESTRICTION	(96) TOTAL PROJECT COST:
(47) MIN HORIZONTAL CLEARANCE ON ROADWAY: 29.9 FT	(97) YEAR OF IMPROVEMENT COST ESTIMATE:
(54a) VERT UNDERCLR: NOT A HIGHWAY OR RAILROAD	INSPECTION DATES
(54b) MIN VERTICAL UNDERCLEARANCE: NOT APPLICABLE	(90) DATE OF LAST REGULAR INSPECTION: 12/18/2019
(55a) HORZ UNDERCLR: NOT A HIGHWAY OR RAILROAD	(91) REGULAR INSPECTION FREQUENCY (MONTHS): 24
(55b) MIN HORZ UNDERCLR ON RIGHT: NOT APPLICABLE	(93b) DATE OF LAST UNDERWATER INSP (MO/YR): N/A
(56) MIN HORZ UNDERCLR ON LEFT: NOT APPLICABLE	(92b) UNDERWATER INSP FREQUENCY (MONTHS): N
	(93c) DATE OF SPECIAL INSPECTION (MO/YR): N/A
(38) NAV CONTROL: NO NAVIGATION CONTROL	(92c) SPECIAL INSP FREQUENCY (MONTHS): N
(39) NAVIGATION VERTICAL CLEARANCE: N/A	PRODUCED PURSUANT TO
(116) LIFT BRIDGE VERT CLEARANCE: N/A	PUBLIC RECORDS REQUEST
(40) NAVIGATION HORZ CLEARANCE: N/A	This document is covered by 23 USC §409
PUBLICATION DATE	and its production pursuant to a public

PUBLICATION DATE 19-Mar-20 and its production pursuant to a publi document records request does not waive the provisions of §409

NATIONAL BRIDGE INVENTOR TENNESSEE INVENTORY AND APPRAIS	TNI
BRIDGE ID NUMBER: 49SR0870009	COUNTY: LAUDERDALE
BRIDGE OWNER: STATE OF TENNESSEE	ROUTE: SR087
FIPS CODE: 00000	SPECIAL CASE: 0
ROAD NAME: SR-87	COUNTY SEQUENCE: 1
CROSSING: BRANCH	LOG MILE: 2.70
LOCATION: 0.49 MI. E OF SR-207 JCT.	SUFFICIENCY RATING: 88.8
IDENTIFICATION	
(16a,b) LATITUDE: N 35.61917 DEGREES	(112) MEETS NBIS BRIDGE LENGTH: YES
(17a,b) LONGITUDE: W 89.84467 DEGREES	(104) NATIONAL HIGHWAY SYSTEM: NOT A NHS ROUTE
(98a) BORDER BRIDGE STATE CODE: N/A	(26) FUNCTIONAL CLASS: RURAL MAJOR COLLECTOR
(98b) PERCENT SHARE: N/A	(101) PARALLEL BRIDGE: NO PARALLEL BRIDGE
(99) BORDER BRIDGE NUMBER: NOT APPLICABLE	(102) TRAFFIC DIR: 2-WAY TRAFFIC
BRIDGE TYPE AND MATERIAL	(103) TEMPORARY BRIDGE: NOT APPLICABLE
(43a) MAIN SPAN MATERIAL: CONCRETE CONTINUOUS	(110) NATIONAL TRUCK ROUTE: NOT ON TRUCK NETWORK
(44a) APPR SPAN MATERIAL: NOT APPLICABLE	(37) HISTORICAL CLASS: HISTORICAL SIGNIFICANCE HAS NOT BEEN DETERMINED
(45) NUMBER OF MAIN SPANS: 2	CONDITION RATINGS
(45) NUMBER OF APPROACH SPANS: 0	(58) DECK: N
(107) TYPE OF DECK: NOT APPLICABLE	(59) SUPERSTRUCTURE: N
(108) TYPE OF WEARING SURFACE AND DECK PROTECTION:	(60) SUBSTRUCTURE: N
A) TYPE OF SURFACE: NOT APPLICABLE	(61) STREAM CHANNEL AND CHANNEL PROTECTION: 6
B) TYPE MEMBRANE: NOT APPLICABLE	(62) CULVERT CONDITION (IF APPLICABLE): 6
C) TYPE PROTECTION: NOT APPLICABLE	DESIGN LOAD AND WEIGHT POSTING
,	(31) DESIGN LOADING: HS-20-44
AGE AND SERVICE	WEIGHT POSTING (2 AXLE VEHICLES): ALL LEGAL LOADS
(27) YEAR THE BRIDGE WAS BUILT: 1982	WEIGHT POSTING (3 OR MORE AXLES): ALL LEGAL LOADS
(106) YEAR THE BRIDGE WAS REHABILITATED: N/A	(70) BRIDGE POSTING CODE: 5
(42a) SERVICE ON BRIDGE: HIGHWAY	(41) WT POSTING STATUS: OPEN
(42b) UNDER BRIDGE: WATERWAY	APPRAISAL
(28a) NUMBER OF LANES CARRIED BY BRIDGE: 2	(67) STRUCTURAL EVALUATION: 6
(28b) NUMBER OF LANES UNDER THE BRIDGE: 0	(68) DECK GEOMETRY: N
GEOMETRIC DATA	(69) UNDERCLEARANCE RATING:
(48) MAXIMUM SPAN LENGTH: 12.1 FT	(71) WATERWAY ADEQUACY: 7
(49) TOTAL BRIDGE LENGTH: 26.9 FT	(72) APPROACH ROADWAY ALIGNMENT: 8
(50a) LEFT SIDEWALK WIDTH: 0.0 FT	(36) TRAFFIC SAFETY FEATURES: 0000
(50b) RIGHT SIDEWALK WIDTH: 0.0 FT	(113) SCOUR CONDITION RATING: 8
(51) BRIDGE CURB TO CURB WIDTH: UNDER FILL	
(52) BRIDGE OUT TO OUT WIDTH: UNDER FILL	
(32) APPROACH ROADWAY (W/ SHLDS) WIDTH: 32.2 FT	(75) TYPE OF WORK: NOT APPLICABLE
(33) BRIDGE MEDIAN: NO MEDIAN	(76)LENGTH OF BRIDGE IMPROVEMENT:N/A(94)BRIDGE IMPROVEMENT COST:
(34) BRIDGE SKEW: 20 DEGREES	(94) BRIDGE IMPROVEMENT COST: (95) ROADWAY IMPROVEMENT COST:
(35) BRIDGE FLARE: NO FLARE	(96) TOTAL PROJECT COST:
(520) MIN VERTICAL CLEARANCE OVER RD: NO RESTRICTION	(96) YEAR OF IMPROVEMENT COST ESTIMATE:
(47) MIN HORIZONTAL CLEARANCE ON ROADWAY: 29.9 FT	
(54a) VERT UNDERCLR: NOT A HIGHWAY OR RAILROAD	
(54b) MIN VERTICAL UNDERCLEARANCE: NOT APPLICABLE	(90) DATE OF LAST REGULAR INSPECTION: 1/6/2020
(55a) HORZ UNDERCLR: NOT A HIGHWAY OR RAILROAD	(91) REGULAR INSPECTION FREQUENCY (MONTHS): 24
(55b) MIN HORZ UNDERCLR ON RIGHT: NOT APPLICABLE	(93b) DATE OF LAST UNDERWATER INSP (MO/YR): N/A
(56) MIN HORZ UNDERCLR ON LEFT: NOT APPLICABLE	(92b) UNDERWATER INSP FREQUENCY (MONTHS): N
	(93c) DATE OF SPECIAL INSPECTION (MO/YR): N/A
(38) NAV CONTROL: NO NAVIGATION CONTROL	(92c) SPECIAL INSP_FREQUENCY (MONTHS): N
(39) NAVIGATION VERTICAL CLEARANCE: N/A	PRODUCED PURSUANT TO
(116) LIFT BRIDGE VERT CLEARANCE:N/A(40) NAVIGATION HORZ CLEARANCE:N/A	PUBLIC RECORDS REQUEST
(40) NAVIGATION HORZ CLEARANCE: N/A	This document is covered by 23 USC §409
PUBLICATION DATE	and its production pursuant to a public

PUBLICATION DATE 19-Mar-20

This document is covered by 23 USC \$40 and its production pursuant to a public document records request does not waive the provisions of \$409

NATIONAL BRIDGE INVENTORY TENNESSEE INVENTORY AND APPRAISAL REPORT TN DEPARTMENT OF TRANSPORTATION	
BRIDGE ID NUMBER: 49SR0870011	COUNTY: LAUDERDALE
BRIDGE OWNER: STATE OF TENNESSEE	ROUTE: SR087
FIPS CODE: 00000	SPECIAL CASE: 0
ROAD NAME: SR-87	COUNTY SEQUENCE: 1
CROSSING: OVERFLOW	LOG MILE: 3.88
LOCATION: 1.68 MI. E OF SR-207 JCT.	SUFFICIENCY RATING: 53.4
	CLASSIFICATION
(16a,b) LATITUDE: N 35.62689 DEGREES	(112) MEETS NBIS BRIDGE LENGTH: YES
(17a,b) LONGITUDE: W 89.82611 DEGREES	(104) NATIONAL HIGHWAY SYSTEM: NOT A NHS ROUTE
(98a) BORDER BRIDGE STATE CODE: N/A	(26) FUNCTIONAL CLASS: RURAL MAJOR COLLECTOR
(98b) PERCENT SHARE: N/A	(101) PARALLEL BRIDGE: NO PARALLEL BRIDGE
(99) BORDER BRIDGE NUMBER: NOT APPLICABLE	(102) TRAFFIC DIR: 2-WAY TRAFFIC
BRIDGE TYPE AND MATERIAL	(103) TEMPORARY BRIDGE: NOT APPLICABLE
	(110) NATIONAL TRUCK ROUTE: NOT ON TRUCK NETWORK
(43a) MAIN SPAN MATERIAL: STEEL (44a) APPR SPAN MATERIAL: NOT APPLICABLE	(37) HISTORICAL CLASS: HISTORICAL SIGNIFICANCE HAS
(44a) AFFR SFAN MATERIAL. NOT AFFLICADLE	
(45) NUMBER OF MAIN SPANS: 1	CONDITION RATINGS
(46) NUMBER OF APPROACH SPANS: 0	(58) DECK: 6
(107) TYPE OF DECK: WOOD OR TIMBER	(59) SUPERSTRUCTURE: 5
(108) TYPE OF WEARING SURFACE AND DECK PROTECTION:	(60) SUBSTRUCTURE: 6
A) TYPE OF SURFACE: ASPHALT	(61) STREAM CHANNEL AND CHANNEL PROTECTION: 6 (62) CULVERT CONDITION (IF APPLICABLE): N
B) TYPE MEMBRANE: NONE	
C) TYPE PROTECTION: NONE	DESIGN LOAD AND WEIGHT POSTING
AGE AND SERVICE	(31) DESIGN LOADING: OTHER OR UNKNOWN
(27) YEAR THE BRIDGE WAS BUILT: 1986	WEIGHT POSTING (2 AXLE VEHICLES): ALL LEGAL LOADS
(106) YEAR THE BRIDGE WAS REHABILITATED: N/A	WEIGHT POSTING (3 OR MORE AXLES): ALL LEGAL LOADS
(42a) SERVICE ON BRIDGE: HIGHWAY	(70) BRIDGE POSTING CODE: 5 (41) WT POSTING STATUS: WEIGHT POSTED
(42b) UNDER BRIDGE: WATERWAY	
(28a) NUMBER OF LANES CARRIED BY BRIDGE: 2	
(28b) NUMBER OF LANES UNDER THE BRIDGE: 0	(67) STRUCTURAL EVALUATION:5(68) DECK GEOMETRY:4
GEOMETRIC DATA	(69) UNDERCLEARANCE RATING: N
(48) MAXIMUM SPAN LENGTH: 28.9 FT	(71) WATERWAY ADEQUACY: 6
(49) TOTAL BRIDGE LENGTH: 28.9 FT	(72) APPROACH ROADWAY ALIGNMENT: 8
(50a) LEFT SIDEWALK WIDTH: 0.0 FT	(36) TRAFFIC SAFETY FEATURES: 0000
(50b) RIGHT SIDEWALK WIDTH: 0.0 FT	(113) SCOUR CONDITION RATING: U
(51) BRIDGE CURB TO CURB WIDTH: 25.3 FT	RECOMMENDED IMPROVEMENTS
(52) BRIDGE OUT TO OUT WIDTH: 28.5 FT	(75) TYPE OF WORK: BRIDGE REPLACEMENT
(32) APPROACH ROADWAY (W/ SHLDS) WIDTH: 28.9 FT	(76) LENGTH OF BRIDGE IMPROVEMENT: 50.9 FT
(33) BRIDGE MEDIAN: NO MEDIAN	(94) BRIDGE IMPROVEMENT COST: \$338,000.00
(34) BRIDGE SKEW: 0 DEGREES (35) BRIDGE FLARE: NO FLARE	(95) ROADWAY IMPROVEMENT COST: \$34,000.00
(520) MIN VERTICAL CLEARANCE OVER RD: NO RESTRICTION	(96) TOTAL PROJECT COST: \$508,000.00
(47) MIN HORIZONTAL CLEARANCE OVER RD. NO RESTRICTION	(97) YEAR OF IMPROVEMENT COST ESTIMATE: 2018
(54a) VERT UNDERCLR: NOT A HIGHWAY OR RAILROAD	INSPECTION DATES
(54b) MIN VERTICAL UNDERCLEARANCE: NOT APPLICABLE	(90) DATE OF LAST REGULAR INSPECTION: 1/6/2020
(55a) HORZ UNDERCLR: NOT A HIGHWAY OR RAILROAD	(91) REGULAR INSPECTION FREQUENCY (MONTHS): 24
(55b) MIN HORZ UNDERCLR ON RIGHT: NOT APPLICABLE	(93b) DATE OF LAST UNDERWATER INSP (MO/YR): N/A
(56) MIN HORZ UNDERCLR ON LEFT: NOT APPLICABLE	(92b) UNDERWATER INSP FREQUENCY (MONTHS):
NAVIGATION DATA	(93c) DATE OF SPECIAL INSPECTION (MO/YR): N/A
(38) NAV CONTROL: NO NAVIGATION CONTROL	(92c) SPECIAL INSP FREQUENCY (MONTHS): N
(39) NAVIGATION VERTICAL CLEARANCE: N/A	
(116) LIFT BRIDGE VERT CLEARANCE: N/A	PRODUCED PURSUANT TO PUBLIC RECORDS REQUEST
(40) NAVIGATION HORZ CLEARANCE: N/A	This document is covered by 23 USC §409
PUBLICATION DATE	and its production pursuant to a public
	document records request does not

PUBLICATION DATE 19-Mar-20

document records request does not waive the provisions of §409

NATIONAL BRIDGE INVENTORY TENNESSEE INVENTORY AND APPRAISAL REPORT TN DEPARTMENT OF TRANSPORTATION	
BRIDGE ID NUMBER: 49SR0870013	COUNTY: LAUDERDALE
BRIDGE OWNER: STATE OF TENNESSEE	ROUTE: SR087
FIPS CODE: 00000	SPECIAL CASE: 0
ROAD NAME: SR-87	COUNTY SEQUENCE: 1
CROSSING: BRANCH	LOG MILE: 5.18
LOCATION: 2.99 MI. E OF SR-207 JCT.	SUFFICIENCY RATING: 67.3
(16a,b) LATITUDE: N 35.63608 DEGREES	
(17a,b) LONGITUDE: W 89.80658 DEGREES	
(98a) BORDER BRIDGE STATE CODE: N/A	
(98b) PERCENT SHARE: N/A	(101) PARALLEL BRIDGE: NO PARALLEL BRIDGE
(99) BORDER BRIDGE NUMBER: NOT APPLICABLE	(102) TRAFFIC DIR: 2-WAY TRAFFIC
	(103) TEMPORARY BRIDGE: NOT APPLICABLE
BRIDGE TYPE AND MATERIAL	(110) NATIONAL TRUCK ROUTE: NOT ON TRUCK NETWORK
(43a) MAIN SPAN MATERIAL: CONCRETE	(37) HISTORICAL CLASS: HISTORICAL SIGNIFICANCE HAS
(44a) APPR SPAN MATERIAL: NOT APPLICABLE	NOT BEEN DETERMINED
(45) NUMBER OF MAIN SPANS: 3	CONDITION RATINGS
(46) NUMBER OF APPROACH SPANS: 0	(58) DECK: 7
(107) TYPE OF DECK: CONCRETE PRECAST PANELS	(59) SUPERSTRUCTURE: 5
(108) TYPE OF WEARING SURFACE AND DECK PROTECTION:	(60) SUBSTRUCTURE: 6
A) TYPE OF SURFACE: ASPHALT	(61) STREAM CHANNEL AND CHANNEL PROTECTION: 6
B) TYPE MEMBRANE: NONE	(62) CULVERT CONDITION (IF APPLICABLE): N
C) TYPE PROTECTION: NONE	DESIGN LOAD AND WEIGHT POSTING
•	(31) DESIGN LOADING: H-15-44
AGE AND SERVICE	WEIGHT POSTING (2 AXLE VEHICLES): ALL LEGAL LOADS
(27) YEAR THE BRIDGE WAS BUILT: 1925	WEIGHT POSTING (3 OR MORE AXLES): ALL LEGAL LOADS
(106) YEAR THE BRIDGE WAS REHABILITATED: 1971	(70) BRIDGE POSTING CODE: 5
(42a) SERVICE ON BRIDGE: HIGHWAY	(41) WT POSTING STATUS: WEIGHT POSTED
(42b) UNDER BRIDGE: WATERWAY	APPRAISAL
(28a) NUMBER OF LANES CARRIED BY BRIDGE: 2	(67) STRUCTURAL EVALUATION: 5
(28b) NUMBER OF LANES UNDER THE BRIDGE: 0	(68) DECK GEOMETRY: 6
GEOMETRIC DATA	(69) UNDERCLEARANCE RATING:
(48) MAXIMUM SPAN LENGTH: 17.1 FT	(71) WATERWAY ADEQUACY: 6
(49) TOTAL BRIDGE LENGTH: 53.1 FT	(72) APPROACH ROADWAY ALIGNMENT: 8
(50a) LEFT SIDEWALK WIDTH: 0.0 FT	(36) TRAFFIC SAFETY FEATURES: 0000
(50b) RIGHT SIDEWALK WIDTH: 0.0 FT	(113) SCOUR CONDITION RATING: 3
(51) BRIDGE CURB TO CURB WIDTH: 27.9 FT	RECOMMENDED IMPROVEMENTS
(52) BRIDGE OUT TO OUT WIDTH: 28.9 FT	(75) TYPE OF WORK: BRIDGE REPLACEMENT
(32) APPROACH ROADWAY (W/ SHLDS) WIDTH: 25.9 FT	(76) LENGTH OF BRIDGE IMPROVEMENT: 75.8 FT
(33) BRIDGE MEDIAN: NO MEDIAN	(94) BRIDGE IMPROVEMENT COST: \$442,000.00
(34) BRIDGE SKEW: 0 DEGREES	(95) ROADWAY IMPROVEMENT COST: \$45,000.00
(35) BRIDGE FLARE: NO FLARE	(96) TOTAL PROJECT COST: \$664,000.00
(520) MIN VERTICAL CLEARANCE OVER RD: NO RESTRICTION	(97) YEAR OF IMPROVEMENT COST ESTIMATE: 2020
(47) MIN HORIZONTAL CLEARANCE ON ROADWAY: 27.9 FT	INSPECTION DATES
(54a) VERT UNDERCLR: NOT A HIGHWAY OR RAILROAD	
(54b) MIN VERTICAL UNDERCLEARANCE: NOT A PICLABLE	(90) DATE OF LAST REGULAR INSPECTION: 1/6/2020
(55a) HORZ UNDERCLR: NOT A HIGHWAY OR RAILROAD (55b) MIN HORZ UNDERCLR ON RIGHT: NOT APPLICABLE	(91) REGULAR INSPECTION FREQUENCY (MONTHS):24(93b) DATE OF LAST UNDERWATER INSP (MO/YR):N/A
(56) MIN HORZ UNDERCLR ON LEFT: NOT APPLICABLE	(93b) DATE OF LAST UNDERWATER INSP (MO/YR): N/A (92b) UNDERWATER INSP FREQUENCY (MONTHS): N
	 (920) ONDERWATER INSPECTEON (MONTHS). (93c) DATE OF SPECIAL INSPECTION (MO/YR): N/A
(38) NAV CONTROL: NO NAVIGATION CONTROL	(92c) SPECIAL INSP. FREQUENCY (MONTHS):
(39) NAVIGATION VERTICAL CLEARANCE: N/A	
(116) LIFT BRIDGE VERT CLEARANCE: N/A	PRODUCED PURSUANT TO
(40) NAVIGATION HORZ CLEARANCE: N/A	PUBLIC RECORDS REQUEST
	This document is covered by 23 USC \$409 and its production pursuant to a public
PUBLICATION DATE	and its production pursuant to a public

PUBLICATION DATE 19-Mar-20 This document is covered by 23 USC §40 and its production pursuant to a public document records request does not waive the provisions of §409

NATIONAL BRIDGE INVENTOR TENNESSEE INVENTORY AND APPRAIS	TNI
BRIDGE ID NUMBER: 49SR0870017	COUNTY: LAUDERDALE
BRIDGE OWNER: STATE OF TENNESSEE	ROUTE: SR087
FIPS CODE: 00000	SPECIAL CASE: 0
ROAD NAME: SR-87	COUNTY SEQUENCE: 1
CROSSING: BRANCH	LOG MILE: 6.42
LOCATION: .9 M S OF PETERS RD	SUFFICIENCY RATING: 44.2
IDENTIFICATION	
(16a,b) LATITUDE: N 35.64539 DEGREES	(112) MEETS NBIS BRIDGE LENGTH: YES
(17a,b) LONGITUDE: W 89.78808 DEGREES	(104) NATIONAL HIGHWAY SYSTEM: NOT A NHS ROUTE
(98a) BORDER BRIDGE STATE CODE: N/A	(26) FUNCTIONAL CLASS: RURAL MAJOR COLLECTOR
(98b) PERCENT SHARE: N/A	(101) PARALLEL BRIDGE: NO PARALLEL BRIDGE
(99) BORDER BRIDGE NUMBER: NOT APPLICABLE	(102) TRAFFIC DIR: 2-WAY TRAFFIC
	(102) TRAFTIC DIR. 2-WAT TRAFFIC
BRIDGE TYPE AND MATERIAL	(10) NATIONAL TRUCK ROUTE: NOT ON TRUCK NETWORK
(43a) MAIN SPAN MATERIAL: CONCRETE (44a) APPR SPAN MATERIAL: NOT APPLICABLE	(37) HISTORICAL CLASS: HISTORICAL SIGNIFICANCE HAS NOT BEEN DETERMINED
(45) NUMBER OF MAIN SPANS:3(46) NUMBER OF APPROACH SPANS:0	(58) DECK: 5
(107) TYPE OF DECK: CONCRETE PRECAST PANELS	(59) SUPERSTRUCTURE: 5
(108) TYPE OF WEARING SURFACE AND DECK PROTECTION:	(60) SUBSTRUCTURE: 4
A) TYPE OF SURFACE: ASPHALT	(61) STREAM CHANNEL AND CHANNEL PROTECTION: 6
B) TYPE MEMBRANE: NONE	(62) CULVERT CONDITION (IF APPLICABLE):
C) TYPE PROTECTION: NONE	DESIGN LOAD AND WEIGHT POSTING
,	(31) DESIGN LOADING: H-15-44
AGE AND SERVICE	WEIGHT POSTING (2 AXLE VEHICLES): ALL LEGAL LOADS
(27) YEAR THE BRIDGE WAS BUILT: 1925	WEIGHT POSTING (2 / VLE VEHICLEO): ALL LEGAL LOADS
(106) YEAR THE BRIDGE WAS REHABILITATED: 1971	(70) BRIDGE POSTING CODE: 5
(42a) SERVICE ON BRIDGE: HIGHWAY	(41) WT POSTING STATUS: WEIGHT POSTED
(42b) UNDER BRIDGE: WATERWAY	APPRAISAL
(28a) NUMBER OF LANES CARRIED BY BRIDGE: 2	
(28b) NUMBER OF LANES UNDER THE BRIDGE: 0	(67) STRUCTURAL EVALUATION: 4
GEOMETRIC DATA	(68) DECK GEOMETRY: 6
(48) MAXIMUM SPAN LENGTH: 17.1 FT	(69) UNDERCLEARANCE RATING: N
(49) TOTAL BRIDGE LENGTH: 51.8 FT	(71) WATERWAY ADEQUACY: 6
(50a) LEFT SIDEWALK WIDTH: 0.0 FT	(72) APPROACH ROADWAY ALIGNMENT: 8
(50b) RIGHT SIDEWALK WIDTH: 0.0 FT	(36) TRAFFIC SAFETY FEATURES: 0011
(51) BRIDGE CURB TO CURB WIDTH: 27.9 FT	(113) SCOUR CONDITION RATING: 5
(52) BRIDGE OUT TO OUT WIDTH: 28.9 FT	RECOMMENDED IMPROVEMENTS
(32) APPROACH ROADWAY (W/ SHLDS) WIDTH: 27.9 FT	(75) TYPE OF WORK: BRIDGE REPLACEMENT
(33) BRIDGE MEDIAN: NO MEDIAN	(76) LENGTH OF BRIDGE IMPROVEMENT: 74.1 FT
(34) BRIDGE SKEW: 0 DEGREES	(94) BRIDGE IMPROVEMENT COST: \$434,000.00
(35) BRIDGE FLARE: NO FLARE	(95) ROADWAY IMPROVEMENT COST: \$44,000.00
(520) MIN VERTICAL CLEARANCE OVER RD: NO RESTRICTION	(96) TOTAL PROJECT COST: \$652,000.00
(47) MIN HORIZONTAL CLEARANCE ON ROADWAY: 27.9 FT	(97) YEAR OF IMPROVEMENT COST ESTIMATE: 2020
(54a) VERT UNDERCLR: NOT A HIGHWAY OR RAILROAD	INSPECTION DATES
(54b) MIN VERTICAL UNDERCLEARANCE: NOT APPLICABLE	(90) DATE OF LAST REGULAR INSPECTION: 1/6/2020
(55a) HORZ UNDERCLR: NOT A HIGHWAY OR RAILROAD	(91) REGULAR INSPECTION FREQUENCY (MONTHS): 24
(55b) MIN HORZ UNDERCLR ON RIGHT: NOT APPLICABLE	(93b) DATE OF LAST UNDERWATER INSP (MO/YR): N/A
(56) MIN HORZ UNDERCLR ON LEFT: NOT APPLICABLE	(92b) UNDERWATER INSP FREQUENCY (MONTHS): N
NAVIGATION DATA	(93c) DATE OF SPECIAL INSPECTION (MO/YR): N/A
(38) NAV CONTROL: NO NAVIGATION CONTROL	(92c) SPECIAL INSP FREQUENCY (MONTHS): N
(39) NAVIGATION VERTICAL CLEARANCE: N/A	
(116) LIFT BRIDGE VERT CLEARANCE: N/A	PRODUCED PURSUANT TO PUBLIC RECORDS REQUEST
(40) NAVIGATION HORZ CLEARANCE: N/A	This document is covered by 23 USC §409
	and its production pursuant to a public
PUBLICATION DATE	document records request does not

and its production pursuant to a publ document records request does not waive the provisions of \$409

NATIONAL BRIDGE INVENTOR TENNESSEE INVENTORY AND APPRAIS	TN
BRIDGE ID NUMBER: 49SR0870025	COUNTY: LAUDERDALE
BRIDGE OWNER: STATE OF TENNESSEE	ROUTE: SR087
FIPS CODE: 00000	SPECIAL CASE: 0
ROAD NAME: SR-87	COUNTY SEQUENCE: 1
CROSSING: BRANCH	LOG MILE: 11.75
LOCATION: 0.31 MI. E OF SR-371 JCT.	SUFFICIENCY RATING: 59.4
IDENTIFICATION	CLASSIFICATION
(16a,b) LATITUDE: N 35.68061 DEGREES	(112) MEETS NBIS BRIDGE LENGTH: YES
(17a,b) LONGITUDE: W 89.70639 DEGREES	(104) NATIONAL HIGHWAY SYSTEM: NOT A NHS ROUTE
(98a) BORDER BRIDGE STATE CODE: N/A	(26) FUNCTIONAL CLASS: RURAL MAJOR COLLECTOR
(98b) PERCENT SHARE: N/A	(101) PARALLEL BRIDGE: NO PARALLEL BRIDGE
(99) BORDER BRIDGE NUMBER: NOT APPLICABLE	(102) TRAFFIC DIR: 2-WAY TRAFFIC
(99) BORDER BRIDGE NUMBER. NOT APPLICABLE	
BRIDGE TYPE AND MATERIAL	(103) TEMPORARY BRIDGE: NOT APPLICABLE
(43a) MAIN SPAN MATERIAL: STEEL (44a) APPR SPAN MATERIAL: NOT APPLICABLE	(110) NATIONAL TRUCK ROUTE: NOT ON TRUCK NETWORK (37) HISTORICAL CLASS: HISTORICAL SIGNIFICANCE HAS NOT BEEN DETERMINED
(45) NUMBER OF MAIN SPANS: 1	CONDITION RATINGS
(45) NUMBER OF MAIN SPANS: 1 (46) NUMBER OF APPROACH SPANS: 0	(58) DECK: 6
(107) TYPE OF DECK: WOOD OR TIMBER	(59) SUPERSTRUCTURE: 5
(108) TYPE OF WEARING SURFACE AND DECK PROTECTION:	(60) SUBSTRUCTURE: 6
A) TYPE OF SURFACE: ASPHALT	(61) STREAM CHANNEL AND CHANNEL PROTECTION: 6
B) TYPE MEMBRANE: NONE	(62) CULVERT CONDITION (IF APPLICABLE):
C) TYPE PROTECTION: NONE	DESIGN LOAD AND WEIGHT POSTING
,	(31) DESIGN LOADING: OTHER OR UNKNOWN
AGE AND SERVICE	WEIGHT POSTING (2 AXLE VEHICLES): ALL LEGAL LOADS
(27) YEAR THE BRIDGE WAS BUILT: 1986	WEIGHT POSTING (3 OR MORE AXLES): ALL LEGAL LOADS
(106) YEAR THE BRIDGE WAS REHABILITATED: N/A	(70) BRIDGE POSTING CODE: 5
(42a) SERVICE ON BRIDGE: HIGHWAY	(41) WT POSTING STATUS: WEIGHT POSTED
(42b) UNDER BRIDGE: WATERWAY	APPRAISAL
(28a) NUMBER OF LANES CARRIED BY BRIDGE: 2	(67) STRUCTURAL EVALUATION: 5
(28b) NUMBER OF LANES UNDER THE BRIDGE: 0	(68) DECK GEOMETRY: 5
GEOMETRIC DATA	(69) UNDERCLEARANCE RATING:
(48) MAXIMUM SPAN LENGTH: 28.9 FT	(71) WATERWAY ADEQUACY: 6
(49) TOTAL BRIDGE LENGTH: 28.9 FT	(72) APPROACH ROADWAY ALIGNMENT: 8
(50a) LEFT SIDEWALK WIDTH: 0.0 FT	(36) TRAFFIC SAFETY FEATURES: 0011
(50b) RIGHT SIDEWALK WIDTH: 0.0 FT	(113) SCOUR CONDITION RATING: U
(51) BRIDGE CURB TO CURB WIDTH: 26.6 FT	
(52) BRIDGE OUT TO OUT WIDTH: 27.6 FT	(75) TYPE OF WORK: BRIDGE REHABILITATION
(32) APPROACH ROADWAY (W/ SHLDS) WIDTH: 32.2 FT	(76) LENGTH OF BRIDGE IMPROVEMENT: 28.9 FT
(33) BRIDGE MEDIAN: NO MEDIAN	(94) BRIDGE IMPROVEMENT COST: \$156,000.00
(34) BRIDGE SKEW: 0 DEGREES	(95) ROADWAY IMPROVEMENT COST: \$16,000.00
(35) BRIDGE FLARE: NO FLARE	(96) TOTAL PROJECT COST: \$18,000.00 \$235,000.00
(520) MIN VERTICAL CLEARANCE OVER RD: NO RESTRICTION	
(47) MIN HORIZONTAL CLEARANCE ON ROADWAY: 26.6 FT	
(54a) VERT UNDERCLR: NOT A HIGHWAY OR RAILROAD	
(54b) MIN VERTICAL UNDERCLEARANCE: NOT APPLICABLE	(90) DATE OF LAST REGULAR INSPECTION: 12/18/2019
(55a) HORZ UNDERCLR: NOT A HIGHWAY OR RAILROAD	(91) REGULAR INSPECTION FREQUENCY (MONTHS): 24
(55b) MIN HORZ UNDERCLR ON RIGHT: NOT APPLICABLE	(93b) DATE OF LAST UNDERWATER INSP (MO/YR): N/A
(56) MIN HORZ UNDERCLR ON LEFT: NOT APPLICABLE	(92b) UNDERWATER INSP FREQUENCY (MONTHS): N
(38) NAV CONTROL: NO NAVIGATION CONTROL	(92c) SPECIAL INSP FREQUENCY (MONTHS): N
(39) NAVIGATION VERTICAL CLEARANCE: N/A	PRODUCED PURSUANT TO
(116) LIFT BRIDGE VERT CLEARANCE: N/A	PUBLIC RECORDS REQUEST
(40) NAVIGATION HORZ CLEARANCE: N/A	This document is covered by 23 USC §409
PUBLICATION DATE	and its production pursuant to a public
	document records request does not

and its production pursuant to a public document records request does not waive the provisions of \$409

NATIONAL BRIDGE INVENTOR TENNESSEE INVENTORY AND APPRAIS	
BRIDGE ID NUMBER: 49SR0870023 BRIDGE OWNER: STATE OF TENNESSEE FIPS CODE: 00000 ROAD NAME: SR-87 CROSSING: BRANCH LOCATION: .9 M N OF SR371	COUNTY: LAUDERDALE ROUTE: SR087 SPECIAL CASE: 0 COUNTY SEQUENCE: 1 LOG MILE: 12.47 SUFFICIENCY RATING: 97.4
	CLASSIFICATION
(16a,b) LATITUDE: N 35.69036 DEGREES (17a,b) LONGITUDE: W 89.70178 DEGREES (98a) BORDER BRIDGE STATE CODE: N/A (98b) PERCENT SHARE: N/A (99) BORDER BRIDGE NUMBER: NOT APPLICABLE BRIDGE TYPE AND MATERIAL (43a) MAIN SPAN MATERIAL: CONCRETE CONTINUOUS (44a) APPR SPAN MATERIAL: NOT APPLICABLE	(112) MEETS NBIS BRIDGE LENGTH:YES(104) NATIONAL HIGHWAY SYSTEM:NOT A NHS ROUTE(26) FUNCTIONAL CLASS:RURAL MAJOR COLLECTOR(101) PARALLEL BRIDGE:NO PARALLEL BRIDGE(102) TRAFFIC DIR:2-WAY TRAFFIC(103) TEMPORARY BRIDGE:NOT APPLICABLE(110) NATIONAL TRUCK ROUTE:NOT ON TRUCK NETWORK(37) HISTORICAL CLASS:HISTORICAL SIGNIFICANCE HAS NOT BELEN DETERMINED
(45) NUMBER OF MAIN SPANS: 2	CONDITION RATINGS
(46) NUMBER OF APPROACH SPANS:0(107) TYPE OF DECK:NOT APPLICABLE(108) TYPE OF WEARING SURFACE AND DECK PROTECTION:A) TYPE OF SURFACE:NOT APPLICABLEB) TYPE MEMBRANE:NOT APPLICABLE	(58) DECK:N(59) SUPERSTRUCTURE:N(60) SUBSTRUCTURE:N(61) STREAM CHANNEL AND CHANNEL PROTECTION:6(62) CULVERT CONDITION (IF APPLICABLE):7
C) TYPE PROTECTION: NOT APPLICABLE	DESIGN LOAD AND WEIGHT POSTING
AGE AND SERVICE	(31) DESIGN LOADING: HS-20-44
(27) YEAR THE BRIDGE WAS BUILT:1982(106) YEAR THE BRIDGE WAS REHABILITATED:N/A(42a) SERVICE ON BRIDGE:HIGHWAY(42b) UNDER BRIDGE:WATERWAY(22b) NUMBER OF LAMES CARDIER BY DRIPOSE2	WEIGHT POSTING (2 AXLE VEHICLES): WEIGHT POSTING (3 OR MORE AXLES): (70) BRIDGE POSTING CODE: (41) WT POSTING STATUS: OPEN APPRAISAL
(28a) NUMBER OF LANES CARRIED BY BRIDGE:2(28b) NUMBER OF LANES UNDER THE BRIDGE:0	(67) STRUCTURAL EVALUATION: 7
	(68) DECK GEOMETRY: N
(48) MAXIMUM SPAN LENGTH: 12.1 FT	(69) UNDERCLEARANCE RATING: N
(49) TOTAL BRIDGE LENGTH: 25.9 FT (50a) LEFT SIDEWALK WIDTH: 0.0 FT (50b) RIGHT SIDEWALK WIDTH: 0.0 FT	(71) WATERWAY ADEQUACY:6(72) APPROACH ROADWAY ALIGNMENT:8(36) TRAFFIC SAFETY FEATURES:0001(113) SCOUR CONDITION RATING:8
(51) BRIDGE CURB TO CURB WIDTH:UNDER FILL(52) BRIDGE OUT TO OUT WIDTH:UNDER FILL	RECOMMENDED IMPROVEMENTS
(32) APPROACH ROADWAY (W/ SHLDS) WIDTH:35.1 FT(33) BRIDGE MEDIAN:NO MEDIAN(34) BRIDGE SKEW:0 DEGREES(35) BRIDGE FLARE:NO FLARE(520) MIN VERTICAL CLEARANCE OVER RD:NO RESTRICTION(47) MIN HORIZONTAL CLEARANCE ON ROADWAY:34.8 FT	 (75) TYPE OF WORK: NOT APPLICABLE (76) LENGTH OF BRIDGE IMPROVEMENT: N/A (94) BRIDGE IMPROVEMENT COST: (95) ROADWAY IMPROVEMENT COST: (96) TOTAL PROJECT COST: (97) YEAR OF IMPROVEMENT COST ESTIMATE: INSPECTION DATES
(54a) VERT UNDERCLR: NOT A HIGHWAY OR RAILROAD (54b) MIN VERTICAL UNDERCLEARANCE: NOT APPLICABLE	(90) DATE OF LAST REGULAR INSPECTION: 12/19/2019
(55a) HORZ UNDERCLR: NOT A HIGHWAY OR RAILROAD (55b) MIN HORZ UNDERCLR ON RIGHT: NOT APPLICABLE (56) MIN HORZ UNDERCLR ON LEFT: NOT APPLICABLE MAVIGATION DATA	(90) DATE OF LAST REGULAR INSPECTION.12/19/2019(91) REGULAR INSPECTION FREQUENCY (MONTHS):24(93b) DATE OF LAST UNDERWATER INSP (MO/YR):N/A(92b) UNDERWATER INSP FREQUENCY (MONTHS):N(93c) DATE OF SPECIAL INSPECTION (MO/YR):N/A(92c) SPECIAL INSP FREQUENCY (MONTHS):N
(39) NAVIGATION VERTICAL CLEARANCE:N/A(116) LIFT BRIDGE VERT CLEARANCE:N/A(40) NAVIGATION HORZ CLEARANCE:N/APUBLICATION DATE 19-Mar-20	PRODUCED PURSUANT TO PUBLIC RECORDS REQUEST This document is covered by 23 USC §409 and its production pursuant to a public document records request does not waive the provisions of \$409

waive the provisions of §409

NATIONAL BRIDGE INVENTOR TENNESSEE INVENTORY AND APPRAIS	
BRIDGE ID NUMBER: 49SR0870027	COUNTY: LAUDERDALE
BRIDGE OWNER: STATE OF TENNESSEE	ROUTE: SR087
FIPS CODE: 00000	SPECIAL CASE: 0
ROAD NAME: SR-87	COUNTY SEQUENCE: 1
CROSSING: CANE CREEK	LOG MILE: 12.91
LOCATION: 6.7 MI. W OF SR-3 JCT.	SUFFICIENCY RATING: 93.4
	CLASSIFICATION
(16a,b) LATITUDE: N 35.69344 DEGREES	(112) MEETS NBIS BRIDGE LENGTH: YES
(17a,b) LONGITUDE: W 89.69544 DEGREES	(104) NATIONAL HIGHWAY SYSTEM: NOT A NHS ROUTE
(98a) BORDER BRIDGE STATE CODE: N/A	
(98b) PERCENT SHARE: N/A	
(99) BORDER BRIDGE NUMBER: NOT APPLICABLE	(102) TRAFFIC DIR: 2-WAY TRAFFIC
BRIDGE TYPE AND MATERIAL	(103) TEMPORARY BRIDGE: NOT APPLICABLE
(43a) MAIN SPAN MATERIAL: PRESTRESSED CONCRETE CONTINUOUS	(110) NATIONAL TRUCK ROUTE: NOT ON TRUCK NETWORK (37) HISTORICAL CLASS: HISTORICAL SIGNIFICANCE HAS NOT BEEN DETERMINED
(44a) APPR SPAN MATERIAL: NOT APPLICABLE	
(45) NUMBER OF MAIN SPANS: 3	(58) DECK: 7
(46) NUMBER OF APPROACH SPANS: 0	(59) SUPERSTRUCTURE: 8
(107) TYPE OF DECK: CONCRETE PRECAST PANELS	(60) SUBSTRUCTURE: 7
(108) TYPE OF WEARING SURFACE AND DECK PROTECTION:	(61) STREAM CHANNEL AND CHANNEL PROTECTION: 6
A) TYPE OF SURFACE: ASPHALT	(62) CULVERT CONDITION (IF APPLICABLE):
B) TYPE MEMBRANE: PREFORMED FABRIC	
C) TYPE PROTECTION: NONE	DESIGN LOAD AND WEIGHT POSTING
AGE AND SERVICE	(31) DESIGN LOADING: HS-20-44
(27) YEAR THE BRIDGE WAS BUILT: 1981	WEIGHT POSTING (2 AXLE VEHICLES): ALL LEGAL LOADS
(106) YEAR THE BRIDGE WAS REHABILITATED: N/A	WEIGHT POSTING (3 OR MORE AXLES): ALL LEGAL LOADS
(42a) SERVICE ON BRIDGE: HIGHWAY	(70) BRIDGE POSTING CODE: 5
(42b) UNDER BRIDGE: WATERWAY	(41) WT POSTING STATUS: OPEN
(28a) NUMBER OF LANES CARRIED BY BRIDGE: 2	APPRAISAL
(28b) NUMBER OF LANES UNDER THE BRIDGE: 0	(67) STRUCTURAL EVALUATION: 7
GEOMETRIC DATA	(68) DECK GEOMETRY: 6
(48) MAXIMUM SPAN LENGTH: 56.1 FT	(69) UNDERCLEARANCE RATING: N
(49) TOTAL BRIDGE LENGTH: 168.0 FT	(71) WATERWAY ADEQUACY: 7
(50a) LEFT SIDEWALK WIDTH: 0.0 FT	(72) APPROACH ROADWAY ALIGNMENT: 8
(50b) RIGHT SIDEWALK WIDTH: 0.0 FT	(36) TRAFFIC SAFETY FEATURES: 1001
(51) BRIDGE CURB TO CURB WIDTH: 34.1 FT	(113) SCOUR CONDITION RATING: 7
(52) BRIDGE OUT TO OUT WIDTH: 36.1 FT	RECOMMENDED IMPROVEMENTS
(32) APPROACH ROADWAY (W/ SHLDS) WIDTH: 38.1 FT	(75) TYPE OF WORK: NOT APPLICABLE
(33) BRIDGE MEDIAN: NO MEDIAN	(76) LENGTH OF BRIDGE IMPROVEMENT: N/A
(34) BRIDGE SKEW: 0 DEGREES	(94) BRIDGE IMPROVEMENT COST:
(35) BRIDGE FLARE: NO FLARE	(95) ROADWAY IMPROVEMENT COST:
(520) MIN VERTICAL CLEARANCE OVER RD: NO RESTRICTION	(96) TOTAL PROJECT COST:
(47) MIN HORIZONTAL CLEARANCE ON ROADWAY: 33.8 FT	(97) YEAR OF IMPROVEMENT COST ESTIMATE:
(54a) VERT UNDERCLR: NOT A HIGHWAY OR RAILROAD	INSPECTION DATES
(54b) MIN VERTICAL UNDERCLEARANCE: NOT APPLICABLE	(90) DATE OF LAST REGULAR INSPECTION: 12/19/2019
(55a) HORZ UNDERCLR: NOT A HIGHWAY OR RAILROAD	(91) REGULAR INSPECTION FREQUENCY (MONTHS): 24
(55b) MIN HORZ UNDERCLR ON RIGHT: NOT APPLICABLE	(93b) DATE OF LAST UNDERWATER INSP (MO/YR): N/A
(56) MIN HORZ UNDERCLR ON LEFT: NOT APPLICABLE	(92b) UNDERWATER INSP FREQUENCY (MONTHS):
	(93c) DATE OF SPECIAL INSPECTION (MO/YR): N/A
(38) NAV CONTROL: NO NAVIGATION CONTROL	(92c) SPECIAL INSP_FREQUENCY (MONTHS):
(39) NAVIGATION VERTICAL CLEARANCE: N/A	
(116) LIFT BRIDGE VERT CLEARANCE: N/A	PRODUCED PURSUANT TO
(40) NAVIGATION HORZ CLEARANCE: N/A	PUBLIC RECORDS REQUEST
	This document is covered by 23 USC §409 and its production pursuant to a public
PUBLICATION DATE	and its production pursuant to a public document records request does not

NATIONAL BRIDGE INVENTOR TENNESSEE INVENTORY AND APPRAIS	TN
BRIDGE ID NUMBER: 49SR0870029	COUNTY: LAUDERDALE
BRIDGE OWNER: STATE OF TENNESSEE	ROUTE: SR087
FIPS CODE: 00000	SPECIAL CASE: 0
ROAD NAME: SR-87	COUNTY SEQUENCE: 1
CROSSING: COOPER SPRINGS CREEK	LOG MILE: 17.05
LOCATION: 2.63 MI. W OF SR-3 JCT.	SUFFICIENCY RATING: 80.0
IDENTIFICATION	CLASSIFICATION
(16a,b) LATITUDE: N 35.68528 DEGREES	(112) MEETS NBIS BRIDGE LENGTH: YES
(17a,b) LONGITUDE: W 89.63100 DEGREES	(104) NATIONAL HIGHWAY SYSTEM: NOT A NHS ROUTE
(98a) BORDER BRIDGE STATE CODE: N/A	(26) FUNCTIONAL CLASS: RURAL MAJOR COLLECTOR
(98b) PERCENT SHARE: N/A	(101) PARALLEL BRIDGE: NO PARALLEL BRIDGE
(99) BORDER BRIDGE NUMBER: NOT APPLICABLE	(102) TRAFFIC DIR:2-WAY TRAFFIC(103) TEMPORARY BRIDGE:NOT APPLICABLE
BRIDGE TYPE AND MATERIAL	(103) TEMPORARY BRIDGE. NOT APPLICABLE (110) NATIONAL TRUCK ROUTE: NOT ON TRUCK NETWORK
(43a) MAIN SPAN MATERIAL: PRESTRESSED CONCRETE (44a) APPR SPAN MATERIAL: NOT APPLICABLE	(37) HISTORICAL CLASS: HISTORICAL SIGNIFICANCE HAS NOT BEEN DETERMINED
(45) NUMBER OF MAIN SPANS: 1	CONDITION RATINGS
(46) NUMBER OF APPROACH SPANS: 0	(58) DECK: 6
(107) TYPE OF DECK: CONCRETE CAST-IN-PLACE	(59) SUPERSTRUCTURE: 7
(108) TYPE OF WEARING SURFACE AND DECK PROTECTION:	(60) SUBSTRUCTURE: 7
A) TYPE OF SURFACE: NONE	(61) STREAM CHANNEL AND CHANNEL PROTECTION: 6
B) TYPE MEMBRANE: NONE	(62) CULVERT CONDITION (IF APPLICABLE):
C) TYPE PROTECTION: EPOXY COATED REINFORCING	DESIGN LOAD AND WEIGHT POSTING
AGE AND SERVICE	(31) DESIGN LOADING: HS-20-44
(27) YEAR THE BRIDGE WAS BUILT: 2008	WEIGHT POSTING (2 AXLE VEHICLES): ALL LEGAL LOADS
(106) YEAR THE BRIDGE WAS REHABILITATED: N/A	WEIGHT POSTING (3 OR MORE AXLES): ALL LEGAL LOADS (70) BRIDGE POSTING CODE: 5
(42a) SERVICE ON BRIDGE: HIGHWAY	(41) WT POSTING STATUS: OPEN
(42b) UNDER BRIDGE: WATERWAY	
(28a) NUMBER OF LANES CARRIED BY BRIDGE: 2	(67) STRUCTURAL EVALUATION: 7
(28b) NUMBER OF LANES UNDER THE BRIDGE: 0	(68) DECK GEOMETRY: 7
GEOMETRIC DATA	(69) UNDERCLEARANCE RATING: N
(48) MAXIMUM SPAN LENGTH: 77.7 FT	(71) WATERWAY ADEQUACY: 6
(49) TOTAL BRIDGE LENGTH: 82.0 FT	(72) APPROACH ROADWAY ALIGNMENT: 8
(50a) LEFT SIDEWALK WIDTH: 0.0 FT (50b) RIGHT SIDEWALK WIDTH: 0.0 FT	(36) TRAFFIC SAFETY FEATURES: 1111
(51) BRIDGE CURB TO CURB WIDTH: 40 FT	(113) SCOUR CONDITION RATING: 5
(52) BRIDGE OUT TO OUT WIDTH: 42.3 FT	RECOMMENDED IMPROVEMENTS
(32) APPROACH ROADWAY (W/ SHLDS) WIDTH: 40.0 FT	(75) TYPE OF WORK: BRIDGE WIDENING (NO DECK REPAIRS NEEDED)
(33) BRIDGE MEDIAN: NO MEDIAN	(76) LENGTH OF BRIDGE IMPROVEMENT: 82 FT
(34) BRIDGE SKEW: 10 DEGREES	(94) BRIDGE IMPROVEMENT COST: \$1,000.00
(35) BRIDGE FLARE: NO FLARE	(95) ROADWAY IMPROVEMENT COST: \$1,000.00
(520) MIN VERTICAL CLEARANCE OVER RD: NO RESTRICTION	(96) TOTAL PROJECT COST: \$2,000.00 (97) YEAR OF IMPROVEMENT COST ESTIMATE: 2020
(47) MIN HORIZONTAL CLEARANCE ON ROADWAY: 42.3 FT	
(54a) VERT UNDERCLR: NOT A HIGHWAY OR RAILROAD	
(54b) MIN VERTICAL UNDERCLEARANCE: NOT APPLICABLE	(90) DATE OF LAST REGULAR INSPECTION: 1/3/2020
(55a) HORZ UNDERCLR: NOT A HIGHWAY OR RAILROAD (55b) MIN HORZ UNDERCLR ON RIGHT: NOT APPLICABLE	(91) REGULAR INSPECTION FREQUENCY (MONTHS):24(93b) DATE OF LAST UNDERWATER INSP (MO/YR):N/A
(56) MIN HORZ UNDERCLR ON RIGHT. NOT APPLICABLE	(92b) UNDERWATER INSP FREQUENCY (MONTHS):
	(93c) DATE OF SPECIAL INSPECTION (MO/YR): N/A
(38) NAV CONTROL: NO NAVIGATION CONTROL	(92c) SPECIAL INSP FREQUENCY (MONTHS):
(39) NAVIGATION VERTICAL CLEARANCE: N/A	
(116) LIFT BRIDGE VERT CLEARANCE: N/A	PRODUCED PURSUANT TO PUBLIC RECORDS REQUEST
(40) NAVIGATION HORZ CLEARANCE: N/A	PUBLIC RECORDS REQUEST This document is covered by 23 USC §409
	and its production pursuant to a public

and its production pursuant to a public document records request does not waive the provisions of §409

NATIONAL BRIDGE INVENTOR TENNESSEE INVENTORY AND APPRAIS	TN
BRIDGE ID NUMBER: 49SR0870031	COUNTY: LAUDERDALE
BRIDGE OWNER: STATE OF TENNESSEE	ROUTE: SR087
FIPS CODE: 00000	SPECIAL CASE: 0
ROAD NAME: SR-87	COUNTY SEQUENCE: 1
CROSSING: CAMPGROUND CREEK	LOG MILE: 18.01
LOCATION: 1.63 MI. W OF SR- 3 JCT.	SUFFICIENCY RATING: 80.0
IDENTIFICATION	CLASSIFICATION
(16a,b) LATITUDE: N 35.68311 DEGREES	(112) MEETS NBIS BRIDGE LENGTH: YES
(17a,b) LONGITUDE: W 89.61417 DEGREES	(104) NATIONAL HIGHWAY SYSTEM: NOT A NHS ROUTE
(98a) BORDER BRIDGE STATE CODE: N/A	(26) FUNCTIONAL CLASS: RURAL MAJOR COLLECTOR
(98b) PERCENT SHARE: N/A	(101) PARALLEL BRIDGE: NO PARALLEL BRIDGE
(99) BORDER BRIDGE NUMBER: NOT APPLICABLE	(102) TRAFFIC DIR: 2-WAY TRAFFIC
BRIDGE TYPE AND MATERIAL	(103) TEMPORARY BRIDGE: NOT APPLICABLE
(43a) MAIN SPAN MATERIAL: PRESTRESSED CONCRETE (44a) APPR SPAN MATERIAL: NOT APPLICABLE	(110) NATIONAL TRUCK ROUTE: NOT ON TRUCK NETWORK (37) HISTORICAL CLASS: HISTORICAL SIGNIFICANCE HAS NOT BEEN DETERMINED
(45) NUMBER OF MAIN SPANS: 1	CONDITION RATINGS
(45) NUMBER OF APPROACH SPANS: 0	(58) DECK: 7
(107) TYPE OF DECK: CONCRETE CAST-IN-PLACE	(59) SUPERSTRUCTURE: 6
(108) TYPE OF WEARING SURFACE AND DECK PROTECTION:	(60) SUBSTRUCTURE: 7
A) TYPE OF SURFACE: MONOLITHIC CONCRETE	(61) STREAM CHANNEL AND CHANNEL PROTECTION: 6
B) TYPE MEMBRANE: NONE	(62) CULVERT CONDITION (IF APPLICABLE):
C) TYPE PROTECTION: EPOXY COATED REINFORCING	DESIGN LOAD AND WEIGHT POSTING
AGE AND SERVICE	(31) DESIGN LOADING: HS-20-44
(27) YEAR THE BRIDGE WAS BUILT: 2008	WEIGHT POSTING (2 AXLE VEHICLES): ALL LEGAL LOADS
(106) YEAR THE BRIDGE WAS REHABILITATED: N/A	WEIGHT POSTING (3 OR MORE AXLES): ALL LEGAL LOADS
(42a) SERVICE ON BRIDGE: HIGHWAY	(70) BRIDGE POSTING CODE: 5 (41) WT POSTING STATUS: OPEN
(42b) UNDER BRIDGE: WATERWAY	APPRAISAL
(28a) NUMBER OF LANES CARRIED BY BRIDGE: 2	
(28b) NUMBER OF LANES UNDER THE BRIDGE: 0	(67) STRUCTURAL EVALUATION:6(68) DECK GEOMETRY:7
GEOMETRIC DATA	(69) UNDERCLEARANCE RATING: N
(48) MAXIMUM SPAN LENGTH: 85.9 FT	(71) WATERWAY ADEQUACY: 6
(49) TOTAL BRIDGE LENGTH: 90.0 FT	(72) APPROACH ROADWAY ALIGNMENT: 8
(50a) LEFT SIDEWALK WIDTH: 0.0 FT	(36) TRAFFIC SAFETY FEATURES: 1111
(50b) RIGHT SIDEWALK WIDTH: 0.0 FT	(113) SCOUR CONDITION RATING: 5
(51) BRIDGE CURB TO CURB WIDTH: 40 FT (52) BRIDGE OUT TO OUT WIDTH: 41.3 FT	RECOMMENDED IMPROVEMENTS
(52) BRIDGE OUT TO OUT WIDTH: 41.3 FT (32) APPROACH ROADWAY (W/ SHLDS) WIDTH: 40.0 FT	(75) TYPE OF WORK: BRIDGE WIDENING (NO DECK REPAIRS NEEDED)
(33) BRIDGE MEDIAN: NO MEDIAN	(76) LENGTH OF BRIDGE IMPROVEMENT: 89.9 FT
(34) BRIDGE SKEW: 10 DEGREES	(94) BRIDGE IMPROVEMENT COST: \$1,000.00
(35) BRIDGE FLARE: NO FLARE	(95) ROADWAY IMPROVEMENT COST: \$1,000.00
(520) MIN VERTICAL CLEARANCE OVER RD: NO RESTRICTION	(96) TOTAL PROJECT COST: \$2,000.00
(47) MIN HORIZONTAL CLEARANCE ON ROADWAY: 40.0 FT	(97) YEAR OF IMPROVEMENT COST ESTIMATE: 2020
(54a) VERT UNDERCLR: NOT A HIGHWAY OR RAILROAD	
	(90) DATE OF LAST REGULAR INSPECTION: 12/30/2019
(55a) HORZ UNDERCLR: NOT A HIGHWAY OR RAILROAD (55b) MIN HORZ UNDERCLR ON RIGHT: NOT APPLICABLE	(91) REGULAR INSPECTION FREQUENCY (MONTHS):24(93b) DATE OF LAST UNDERWATER INSP (MO/YR):N/A
(56) MIN HORZ UNDERCLR ON RIGHT. NOT AFFLICABLE	(92b) UNDERWATER INSP FREQUENCY (MONTHS): N
	(93c) DATE OF SPECIAL INSPECTION (MO/YR): N/A
(38) NAV CONTROL: NO NAVIGATION CONTROL	(92c) SPECIAL INSP_FREQUENCY (MONTHS):
(39) NAVIGATION VERTICAL CLEARANCE: N/A	
(116) LIFT BRIDGE VERT CLEARANCE: N/A	PRODUCED PURSUANT TO PUBLIC RECORDS REQUEST
(40) NAVIGATION HORZ CLEARANCE: N/A	This document is covered by 23 USC §409
PUBLICATION DATE	and its production pursuant to a public

and its production pursuant to a public document records request does not waive the provisions of §409

NATIONAL BRIDGE INVENTORY	
TENNESSEE INVENTORY AND APPRAISAL REPORT	

BRIDGE ID NUMBER: 49SR0870033 BRIDGE OWNER: STATE OF TENNESSEE FIPS CODE: 00000 ROAD NAME: SR-87 CROSSING: BRANCH LOCATION: 0.54 MI. W OF SR- 3 JCT. IDENTIFICATION (16a,b) LATITUDE: 35.68100 DEGREES Ν (17a,b) LONGITUDE: w 89.59478 DEGREES (98a) BORDER BRIDGE STATE CODE: N/A (98b) PERCENT SHARE: N/A (99) BORDER BRIDGE NUMBER: NOT APPLICABLE BRIDGE TYPE AND MATERIAL (43a) MAIN SPAN MATERIAL: CONCRETE (44a) APPR SPAN MATERIAL: NOT APPLICABLE (45) NUMBER OF MAIN SPANS: 2 (46) NUMBER OF APPROACH SPANS: 0 (107) TYPE OF DECK: CONCRETE PRECAST PANELS (108) TYPE OF WEARING SURFACE AND DECK PROTECTION: A) TYPE OF SURFACE: ASPHALT **B) TYPE MEMBRANE:** NONE C) TYPE PROTECTION: NONE — AGE AND SERVICE -(27) YEAR THE BRIDGE WAS BUILT: 1925 (106) YEAR THE BRIDGE WAS REHABILITATED: N/A (42a) SERVICE ON BRIDGE: HIGHWAY (42b) UNDER BRIDGE: WATERWAY (28a) NUMBER OF LANES CARRIED BY BRIDGE: 2 (28b) NUMBER OF LANES UNDER THE BRIDGE: 0 GEOMETRIC DATA -(48) MAXIMUM SPAN LENGTH: 19.0 FT (49) TOTAL BRIDGE LENGTH: 38.1 FT (50a) LEFT SIDEWALK WIDTH: 0.0 FT (50b) RIGHT SIDEWALK WIDTH: 00 FT (51) BRIDGE CURB TO CURB WIDTH: 29.5 FT (52) BRIDGE OUT TO OUT WIDTH: 32.5 FT (32) APPROACH ROADWAY (W/ SHLDS) WIDTH: 34.1 FT (33) BRIDGE MEDIAN: NO MEDIAN (34) BRIDGE SKEW: **15 DEGREES** (35) BRIDGE FLARE: **NO FLARE** (520) MIN VERTICAL CLEARANCE OVER RD: NO RESTRICTION (47) MIN HORIZONTAL CLEARANCE ON ROADWAY: 29.2 FT (54a) VERT UNDERCLR: NOT A HIGHWAY OR RAILROAD (54b) MIN VERTICAL UNDERCLEARANCE: NOT APPLICABLE (55a) HORZ UNDERCLR: NOT A HIGHWAY OR RAILROAD (55b) MIN HORZ UNDERCLR ON RIGHT: NOT APPLICABLE (56) MIN HORZ UNDERCLR ON LEFT: NOT APPLICABLE NAVIGATION DATA (38) NAV CONTROL: **NO NAVIGATION CONTROL** (39) NAVIGATION VERTICAL CLEARANCE: N/A (116) LIFT BRIDGE VERT CLEARANCE: N/A (40) NAVIGATION HORZ CLEARANCE: N/A



COUNTY: LAUDERDALE ROUTE: SR087

SPECIAL CASE: 0

COUNTY SEQUENCE: 1

LOG MILE: 19.11

SUFFICIENCY RATING: 46.5

- CLASSIFICATION -

(26)FUNCTIONAL CLASS:URBAN (2000)(101)PARALLEL BRIDGE:NO PARALL(102)TRAFFIC DIR:2-W(103)TEMPORARY BRIDGE:NOT A(110)NATIONAL TRUCK ROUTE:NOT ON TRUCK(37)HISTORICAL CLASS:HISTORICAL SIGNIFICANC NOT BEEN DETERMINED	-
	_
	5
(59) SUPERSTRUCTURE:	5
(60) SUBSTRUCTURE:	5 5
(61) STREAM CHANNEL AND CHANNEL PROTECTION: (62) CULVERT CONDITION (IF APPLICABLE):	S N
DESIGN LOAD AND WEIGHT POSTING	
	-
(31) DESIGN LOADING:	H-15-44 GAL LOADS
	GAL LOADS
(70) BRIDGE POSTING CODE:	5
(41) WT POSTING STATUS: WEIGHT POSTED	5
(67) STRUCTURAL EVALUATION:	5
(68) DECK GEOMETRY:	4
(69) UNDERCLEARANCE RATING:	N
(71) WATERWAY ADEQUACY:	6
(72) APPROACH ROADWAY ALIGNMENT:	8
(36) TRAFFIC SAFETY FEATURES:	0001
(113) SCOUR CONDITION RATING:	5
RECOMMENDED IMPROVEMENTS	
(75) TYPE OF WORK: BRIDGE REPLACEMENT	
(76) LENGTH OF BRIDGE IMPROVEMENT:	60 FT
(94) BRIDGE IMPROVEMENT COST:	\$484,000.00
(95) ROADWAY IMPROVEMENT COST:	\$49,000.00
(96) TOTAL PROJECT COST:	\$727,000.00
(97) YEAR OF IMPROVEMENT COST ESTIMATE:	2018
INSPECTION DATES	
(90) DATE OF LAST REGULAR INSPECTION:	1/6/2020
(91) REGULAR INSPECTION FREQUENCY (MONTHS):	24
(93b) DATE OF LAST UNDERWATER INSP (MO/YR):	N/A
(92b) UNDERWATER INSP FREQUENCY (MONTHS):	Ν
(93c) DATE OF SPECIAL INSPECTION (MO/YR):	N/A
(92c) SPECIAL INSP FREQUENCY (MONTHS):	Ν

PRODUCED PURSUANT TO PUBLIC RECORDS REQUEST This document is covered by 23 USC §409 and its production pursuant to a public document records request does not waive the provisions of §409

PUBLICATION DATE 19-Mar-20

NATIONAL BRIDGE INVENTOR TENNESSEE INVENTORY AND APPRAIS	AL REPORT TN DEPARTMENT
	OF TRANSPORTATION
BRIDGE ID NUMBER: 49\$80460003	COUNTY: LAUDERDALE
BRIDGE OWNER: STATE OF TENNESSEE	ROUTE: SR087
FIPS CODE: 33360	SPECIAL CASE: 0
ROAD NAME: MCFARLIN AVE.	COUNTY SEQUENCE: 1
CROSSING: DRAINAGE DITCH	LOG MILE: 20.76
LOCATION: NEAR JCT. OF SR-209	SUFFICIENCY RATING: 86.2
IDENTIFICATION	CLASSIFICATION
(16a,b) LATITUDE: N 35.67236 DEGREES	(112) MEETS NBIS BRIDGE LENGTH: YES
(17a,b) LONGITUDE: W 89.57269 DEGREES	(104) NATIONAL HIGHWAY SYSTEM: NOT A NHS ROUTE
(98a) BORDER BRIDGE STATE CODE: N/A	(26) FUNCTIONAL CLASS: URBAN COLLECTOR
(98b) PERCENT SHARE: N/A	(101) PARALLEL BRIDGE: NO PARALLEL BRIDGE
(99) BORDER BRIDGE NUMBER: NOT APPLICABLE	(102) TRAFFIC DIR: 2-WAY TRAFFIC
BRIDGE TYPE AND MATERIAL	(103) TEMPORARY BRIDGE: NOT APPLICABLE
(43a) MAIN SPAN MATERIAL: CONCRETE	(110) NATIONAL TRUCK ROUTE: NOT ON TRUCK NETWORK
(44a) APPR SPAN MATERIAL: NOT APPLICABLE	(37) HISTORICAL CLASS: HISTORICAL SIGNIFICANCE HAS
()	NOT BEEN DETERMINED
(45) NUMBER OF MAIN SPANS: 1	(58) DECK: 7
(46) NUMBER OF APPROACH SPANS: 0	(59) SUPERSTRUCTURE: 7
(107) TYPE OF DECK: CONCRETE PRECAST PANELS	(60) SUBSTRUCTURE: 6
(108) TYPE OF WEARING SURFACE AND DECK PROTECTION:	(61) STREAM CHANNEL AND CHANNEL PROTECTION: 6
A) TYPE OF SURFACE: ASPHALT	
B) TYPE MEMBRANE: NONE	
C) TYPE PROTECTION: NONE	DESIGN LOAD AND WEIGHT POSTING
AGE AND SERVICE	(31) DESIGN LOADING: H-15-44
(27) YEAR THE BRIDGE WAS BUILT: 1992	WEIGHT POSTING (2 AXLE VEHICLES): ALL LEGAL LOADS
(106) YEAR THE BRIDGE WAS REHABILITATED: N/A	WEIGHT POSTING (3 OR MORE AXLES): ALL LEGAL LOADS
(42a) SERVICE ON BRIDGE: HIGHWAY	(70) BRIDGE POSTING CODE: 5
(42b) UNDER BRIDGE: WATERWAY	(41) WT POSTING STATUS: WEIGHT POSTED
(28a) NUMBER OF LANES CARRIED BY BRIDGE: 2	APPRAISAL
(28b) NUMBER OF LANES UNDER THE BRIDGE: 0	(67) STRUCTURAL EVALUATION: 6
GEOMETRIC DATA	(68) DECK GEOMETRY: 5
(48) MAXIMUM SPAN LENGTH: 27.9 FT	(69) UNDERCLEARANCE RATING: N
(49) TOTAL BRIDGE LENGTH: 27.9 FT	(71) WATERWAY ADEQUACY: 6
(50a) LEFT SIDEWALK WIDTH: 0.0 FT	(72) APPROACH ROADWAY ALIGNMENT: 8
(50b) RIGHT SIDEWALK WIDTH: 0.0 FT	(36) TRAFFIC SAFETY FEATURES: 0001
(51) BRIDGE CURB TO CURB WIDTH: 27.9 FT	(113) SCOUR CONDITION RATING: 5
(52) BRIDGE OUT TO OUT WIDTH: 28.9 FT	RECOMMENDED IMPROVEMENTS
(32) APPROACH ROADWAY (W/ SHLDS) WIDTH: 27.9 FT	(75) TYPE OF WORK: NOT APPLICABLE
(33) BRIDGE MEDIAN: NO MEDIAN	(76) LENGTH OF BRIDGE IMPROVEMENT: N/A
(34) BRIDGE SKEW: 0 DEGREES	(94) BRIDGE IMPROVEMENT COST:
(35) BRIDGE FLARE: NO FLARE	(95) ROADWAY IMPROVEMENT COST:
(520) MIN VERTICAL CLEARANCE OVER RD: NO RESTRICTION	(96) TOTAL PROJECT COST:
(47) MIN HORIZONTAL CLEARANCE ON ROADWAY: 27.9 FT	(97) YEAR OF IMPROVEMENT COST ESTIMATE:
(54a) VERT UNDERCLR: NOT A HIGHWAY OR RAILROAD	INSPECTION DATES
(54b) MIN VERTICAL UNDERCLEARANCE: NOT APPLICABLE	(90) DATE OF LAST REGULAR INSPECTION: 12/30/2019
(55a) HORZ UNDERCLR: NOT A HIGHWAY OR RAILROAD	(91) REGULAR INSPECTION FREQUENCY (MONTHS): 24
(55b) MIN HORZ UNDERCLR ON RIGHT: NOT APPLICABLE	(93b) DATE OF LAST UNDERWATER INSP (MO/YR): N/A
(56) MIN HORZ UNDERCLR ON LEFT: NOT APPLICABLE	(92b) UNDERWATER INSP FREQUENCY (MONTHS): N
NAVIGATION DATA	(93c) DATE OF SPECIAL INSPECTION (MO/YR): N/A
(38) NAV CONTROL: NO NAVIGATION CONTROL	(92c) SPECIAL INSP FREQUENCY (MONTHS): N
(39) NAVIGATION VERTICAL CLEARANCE: N/A	α αρωριστη αιμογιά να τω
(116) LIFT BRIDGE VERT CLEARANCE: N/A	PRODUCED PURSUANT TO PUBLIC RECORDS REQUEST
(40) NAVIGATION HORZ CLEARANCE: N/A	This document is covered by 23 USC §409
PUBLICATION DATE	and its production pursuant to a public

PUBLICATION DATE 19-Mar-20

and its production pursuant to a public document records request does not waive the provisions of §409

NATIONAL BRIDGE INVENTORY TENNESSEE INVENTORY AND APPRAISAL REPORT TN DEPARTMENT OF TRANSPORTA				
BRIDGE ID NUMBER: 49S80460005				NTY: LAUDERDALE
BRIDGE OWNER: STATE OF TENNESS	SEE			JTE: SR087
FIPS CODE: 33360			SPECIAL C/	
ROAD NAME: MCFARLIN AVE.			COUNTY SEQUEN	ICE: 1
CROSSING: BRANCH			LOG N	IILE: 21.02
LOCATION: 0.01 MI E OF HENNI	١G		SUFFICIENCY RAT	ING: 83.4
				ON
(16a,b) LATITUDE: N	35.66997	DEGREES	(112) MEETS NBIS BRIDGE LENGTH:	
(17a.b) LONGITUDE:	89.56917	DEGREES	(104) NATIONAL HIGHWAY SYSTEM:	NOT A NHS
(98a) BORDER BRIDGE STATE CODE:		N/A	(26) FUNCTIONAL CLASS:	URBAN COLL
(98b) PERCENT SHARE:		N/A	(101) PARALLEL BRIDGE:	NO PARALLEL E
(99) BORDER BRIDGE NUMBER:	NOT A	PPLICABLE	(102) TRAFFIC DIR:	2-WAY T
	-	-	(103) TEMPORARY BRIDGE:	NOT APPLI
BRIDGE TYPE AND MATERIAL			(110) NATIONAL TRUCK ROUTE:	NOT ON TRUCK NET
(43a) MAIN SPAN MATERIAL: CONCRETE CONTINUOUS			(37) HISTORICAL CLASS: HISTORIC	AL SIGNIFICANCE H
(44a) APPR SPAN MATERIAL: NOT APPLICA	ABLE			N DETERMINED
		^	CONDITION RAT	
(45) NUMBER OF MAIN SPANS: (46) NUMBER OF APPROACH SPANS:		2	(58) DECK:	
		•	(59) SUPERSTRUCTURE:	
(107) TYPE OF DECK: NOT APPLICABLE		(60) SUBSTRUCTURE:		
(108) TYPE OF WEARING SURFACE AND DE			(61) STREAM CHANNEL AND CHANNEL	PROTECTION
A) TYPE OF SURFACE:		PPLICABLE	(62) CULVERT CONDITION (IF APPLICA	
B) TYPE MEMBRANE:	NOT A	PPLICABLE	(02) COLVERT CONDITION (IF AFFLICA	

NOT APPLICABLE

AGE AND SERVICE	
(27) YEAR THE BRIDGE WAS BUILT:	1970
(106) YEAR THE BRIDGE WAS REHABILITATED:	N/A
(42a) SERVICE ON BRIDGE:	HIGHWAY
(42b) UNDER BRIDGE:	WATERWAY
(28a) NUMBER OF LANES CARRIED BY BRIDGE	: 2
(28b) NUMBER OF LANES UNDER THE BRIDGE:	0
GEOMETRIC DATA	
(48) MAXIMUM SPAN LENGTH:	9.8 FT
(49) TOTAL BRIDGE LENGTH:	25.9 FT
(50a) LEFT SIDEWALK WIDTH:	0.0 FT
(50b) RIGHT SIDEWALK WIDTH:	0.0 FT
(51) BRIDGE CURB TO CURB WIDTH:	UNDER FILL
(52) BRIDGE OUT TO OUT WIDTH:	UNDER FILL
(32) APPROACH ROADWAY (W/ SHLDS) WIDTH:	32.2 FT
(33) BRIDGE MEDIAN:	NO MEDIAN
(34) BRIDGE SKEW:	0 DEGREES
(35) BRIDGE FLARE:	NO FLARE
(520) MIN VERTICAL CLEARANCE OVER RD:	NO RESTRICTION
(47) MIN HORIZONTAL CLEARANCE ON ROADW	/AY: 31.8 FT
(54a) VERT UNDERCLR: NOT A HIGHV	VAY OR RAILROAD
(54b) MIN VERTICAL UNDERCLEARANCE:	NOT APPLICABLE
(55a) HORZ UNDERCLR: NOT A HIGHV	
(55b) MIN HORZ UNDERCLR ON RIGHT:	
(56) MIN HORZ UNDERCLR ON LEFT:	NOT APPLICABLE
	GATION CONTROL
(39) NAVIGATION VERTICAL CLEARANCE:	N/A
(116) LIFT BRIDGE VERT CLEARANCE:(40) NAVIGATION HORZ CLEARANCE:	N/A
(40) INAVIGATION FIORZ CLEARAINCE.	N/A

CASE: 0 ENCE: 1 MILE: 21.02 ATING: 83.4 TION -YES NOT A NHS ROUTE **URBAN COLLECTOR NO PARALLEL BRIDGE** 2-WAY TRAFFIC NOT APPLICABLE NOT ON TRUCK NETWORK RICAL SIGNIFICANCE HAS EEN DETERMINED ATINGS -Ν Ν Ν IEL PROTECTION: 6 CABLE): 5 DESIGN LOAD AND WEIGHT POSTING (31) DESIGN LOADING: HS-20-44 ALL LEGAL LOADS WEIGHT POSTING (2 AXLE VEHICLES): WEIGHT POSTING (3 OR MORE AXLES): ALL LEGAL LOADS (70) BRIDGE POSTING CODE: 5 (41) WT POSTING STATUS: OPEN APPRAISAL (67) STRUCTURAL EVALUATION: 5 (68) DECK GEOMETRY: Ν (69) UNDERCLEARANCE RATING: Ν (71) WATERWAY ADEQUACY: 6 (72) APPROACH ROADWAY ALIGNMENT: 8 (36) TRAFFIC SAFETY FEATURES: 0000 (113) SCOUR CONDITION RATING: 8 RECOMMENDED IMPROVEMENTS (75) TYPE OF WORK: NOT APPLICABLE (76) LENGTH OF BRIDGE IMPROVEMENT: N/A (94) BRIDGE IMPROVEMENT COST: (95) ROADWAY IMPROVEMENT COST:

TDOT DEPARTMENT OF TRANSPORTATION

(96) TOTAL PROJECT COST:

(97) YEAR OF IMPROVEMENT COST ESTIMATE:

INSPECTION DATES —

(90) DATE OF LAST REGULAR INSPECTION:	12/30/2019
(91) REGULAR INSPECTION FREQUENCY (MONTHS):	24
(93b) DATE OF LAST UNDERWATER INSP (MO/YR):	N/A
(92b) UNDERWATER INSP FREQUENCY (MONTHS):	N
(93c) DATE OF SPECIAL INSPECTION (MO/YR):	N/A
(92c) SPECIAL INSP FREQUENCY (MONTHS):	N

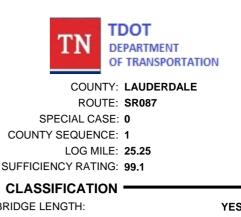
PRODUCED PURSUANT TO PUBLIC RECORDS REQUEST This document is covered by 23 USC §409 and its production pursuant to a public document records request does not waive the provisions of §409

PUBLICATION DATE 19-Mar-20

C) TYPE PROTECTION:

NATIONAL BRIDGE INVENTORY **TENNESSEE INVENTORY AND APPRAISAL REPORT**





CLASSIFICAT				
(112) MEETS NBIS BRIDGE LENGTH:	YES			
(104) NATIONAL HIGHWAY SYSTEM:	NOT A NHS ROUTE			
(26) FUNCTIONAL CLASS:	RURAL MAJOR COLLECTOR			
(101) PARALLEL BRIDGE: NO PARALLEL BRIDGE				
(102) TRAFFIC DIR:	2-WAY TRAFFIC			
(103) TEMPORARY BRIDGE:	NOT APPLICABLE			
(110) NATIONAL TRUCK ROUTE:	NOT ON TRUCK NETWORK			
(37) HISTORICAL CLASS: HISTORI	CAL SIGNIFICANCE HAS			
NOT BEEN DETERMINED				
CONDITION RA				
(58) DECK:	Ν			
(59) SUPERSTRUCTURE:	Ν			
(60) SUBSTRUCTURE:	Ν			
(61) STREAM CHANNEL AND CHANNE	L PROTECTION: 6			
(62) CULVERT CONDITION (IF APPLIC	ABLE): 6			
DESIGN LOAD AND WE				
(31) DESIGN LOADING:	HS-20-44			
WEIGHT POSTING (2 AXLE VEHICLES				
WEIGHT POSTING (2 AXEE VEHICLES): ALL LEGAL LOADS WEIGHT POSTING (3 OR MORE AXLES): ALL LEGAL LOADS				
(70) BRIDGE POSTING CODE: 5				
(41) WT POSTING STATUS: OPEN				
APPRAISA	L			
(67) STRUCTURAL EVALUATION:	- 6			
(68) DECK GEOMETRY:	S N			
(69) UNDERCLEARANCE RATING:	N			
(71) WATERWAY ADEQUACY:	7			
(72) APPROACH ROADWAY ALIGNME				
(36) TRAFFIC SAFETY FEATURES:	1111			
(113) SCOUR CONDITION RATING:	8			
	-			
(75) TYPE OF WORK: NOT APPLIC				
(76) LENGTH OF BRIDGE IMPROVEN				
(94) BRIDGE IMPROVEMENT COST:	IENT. N/A			
(95) ROADWAY IMPROVEMENT COST.	т.			
	1.			
	ESTIMATE.			
. ,				
	-			
(90) DATE OF LAST REGULAR INSPEC				
(91) REGULAR INSPECTION FREQUENCY (MONTHS): 24				
(93b) DATE OF LAST UNDERWATER INSP (MO/YR): N/A				
(92b) UNDERWATER INSP FREQUENCY (MONTHS):				

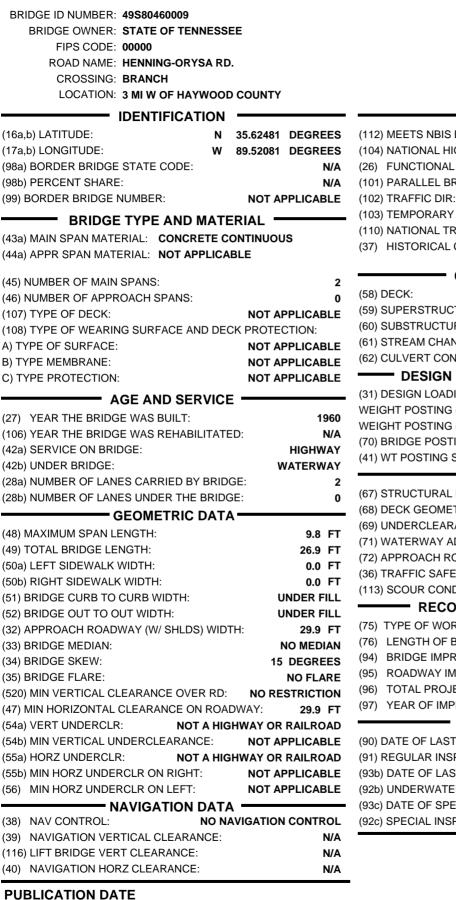
PRODUCED PURSUANT TO PUBLIC RECORDS REQUEST This document is covered by 23 USC §409 and its production pursuant to a public document records request does not waive the provisions of §409

N/A

Ν

19-Mar-20

NATIONAL BRIDGE INVENTORY TENNESSEE INVENTORY AND APPRAISAL REPORT



19-Mar-20

TDOT DEPARTMENT OF TRANSPORTATION COUNTY: LAUDERDALE ROUTE: SR087 SPECIAL CASE: 0 COUNTY SEQUENCE: 1 LOG MILE: 25.39 SUFFICIENCY RATING: 96.0 - CLASSIFICATION -(112) MEETS NBIS BRIDGE LENGTH: YES (104) NATIONAL HIGHWAY SYSTEM: NOT A NHS ROUTE (26) FUNCTIONAL CLASS: RURAL MAJOR COLLECTOR (101) PARALLEL BRIDGE: **NO PARALLEL BRIDGE** 2-WAY TRAFFIC (103) TEMPORARY BRIDGE: NOT APPLICABLE (110) NATIONAL TRUCK ROUTE: NOT ON TRUCK NETWORK HISTORICAL SIGNIFICANCE HAS (37) HISTORICAL CLASS: NOT BEEN DETERMINED CONDITION RATINGS Ν (59) SUPERSTRUCTURE: Ν (60) SUBSTRUCTURE: Ν (61) STREAM CHANNEL AND CHANNEL PROTECTION: 6 (62) CULVERT CONDITION (IF APPLICABLE): 6 DESIGN LOAD AND WEIGHT POSTING

(31) DESIGN LOADING:	HS-20-44	
WEIGHT POSTING (2 AXLE VEHICLES): ALL LEG	GAL LOADS	
WEIGHT POSTING (3 OR MORE AXLES): ALL LEG	GAL LOADS	
(70) BRIDGE POSTING CODE:	5	
(41) WT POSTING STATUS: OPEN		
APPRAISAL		
(67) STRUCTURAL EVALUATION:	6	
(68) DECK GEOMETRY:	Ν	
(69) UNDERCLEARANCE RATING:	Ν	
(71) WATERWAY ADEQUACY:	6	
(72) APPROACH ROADWAY ALIGNMENT:	8	
(36) TRAFFIC SAFETY FEATURES:	1111	
(113) SCOUR CONDITION RATING:	8	
RECOMMENDED IMPROVEMENTS		
(75) TYPE OF WORK: NOT APPLICABLE		
(76) LENGTH OF BRIDGE IMPROVEMENT:	N/A	
(94) BRIDGE IMPROVEMENT COST:		
(95) ROADWAY IMPROVEMENT COST:		
(96) TOTAL PROJECT COST:		
(97) YEAR OF IMPROVEMENT COST ESTIMATE:		
INSPECTION DATES		
(90) DATE OF LAST REGULAR INSPECTION:	12/30/2019	
(91) REGULAR INSPECTION FREQUENCY (MONTHS):	24	
(93b) DATE OF LAST UNDERWATER INSP (MO/YR):	N/A	
(92b) UNDERWATER INSP FREQUENCY (MONTHS):	Ν	

(92b) UNDERWATER INSP FREQUENCY (MONTHS):N(93c) DATE OF SPECIAL INSPECTION (MO/YR):N/A(92c) SPECIAL INSP FREQUENCY (MONTHS):N

PRODUCED PURSUANT TO PUBLIC RECORDS REQUEST This document is covered by 23 USC §409 and its production pursuant to a public document records request does not waive the provisions of §409

NATIONAL BRIDGE INVENTORY TENNESSEE INVENTORY AND APPRAISAL REPORT

BRIDGE ID NUMBER: 49S80460021 BRIDGE OWNER: STATE OF TENNESSEE FIPS CODE: 00000 ROAD NAME: HENNING-ORYSA RD. CROSSING: CAMP CREEK LOCATION: 0.6 M W HAYWOOD CO LN IDENTIFICATION (16a,b) LATITUDE: 35.62017 DEGREES Ν (17a,b) LONGITUDE: w 89.48111 DEGREES (98a) BORDER BRIDGE STATE CODE: N/A (98b) PERCENT SHARE: N/A (99) BORDER BRIDGE NUMBER: NOT APPLICABLE BRIDGE TYPE AND MATERIAL (43a) MAIN SPAN MATERIAL: CONCRETE CONTINUOUS (44a) APPR SPAN MATERIAL: NOT APPLICABLE (45) NUMBER OF MAIN SPANS: 3 (46) NUMBER OF APPROACH SPANS: 0 (107) TYPE OF DECK: CONCRETE CAST-IN-PLACE (108) TYPE OF WEARING SURFACE AND DECK PROTECTION: A) TYPE OF SURFACE: ASPHALT **B) TYPE MEMBRANE:** NONE NONE C) TYPE PROTECTION: AGE AND SERVICE -(27) YEAR THE BRIDGE WAS BUILT: 1987 (106) YEAR THE BRIDGE WAS REHABILITATED: N/A (42a) SERVICE ON BRIDGE: HIGHWAY (42b) UNDER BRIDGE: WATERWAY (28a) NUMBER OF LANES CARRIED BY BRIDGE: 2 (28b) NUMBER OF LANES UNDER THE BRIDGE: 0 GEOMETRIC DATA -(48) MAXIMUM SPAN LENGTH: 18.0 FT (49) TOTAL BRIDGE LENGTH: 58.1 FT (50a) LEFT SIDEWALK WIDTH: 0.0 FT (50b) RIGHT SIDEWALK WIDTH: 00 FT (51) BRIDGE CURB TO CURB WIDTH: 34.1 FT 37.4 FT (52) BRIDGE OUT TO OUT WIDTH: (32) APPROACH ROADWAY (W/ SHLDS) WIDTH: 38.1 FT (33) BRIDGE MEDIAN: NO MEDIAN (34) BRIDGE SKEW: 0 DEGREES (35) BRIDGE FLARE: NO FLARE (520) MIN VERTICAL CLEARANCE OVER RD: NO RESTRICTION (47) MIN HORIZONTAL CLEARANCE ON ROADWAY: 33.8 FT (54a) VERT UNDERCLR: NOT A HIGHWAY OR RAILROAD (54b) MIN VERTICAL UNDERCLEARANCE: NOT APPLICABLE (55a) HORZ UNDERCLR: NOT A HIGHWAY OR RAILROAD (55b) MIN HORZ UNDERCLR ON RIGHT: NOT APPLICABLE (56) MIN HORZ UNDERCLR ON LEFT: NOT APPLICABLE NAVIGATION DATA (38) NAV CONTROL: NO NAVIGATION CONTROL (39) NAVIGATION VERTICAL CLEARANCE: N/A (116) LIFT BRIDGE VERT CLEARANCE: N/A (40) NAVIGATION HORZ CLEARANCE: N/A



CLASSIFICA	
(112) MEETS NBIS BRIDGE LENGTH:	YES
(104) NATIONAL HIGHWAY SYSTEM:	NOT A NHS ROUTE
(26) FUNCTIONAL CLASS:	RURAL MAJOR COLLECTOR
(101) PARALLEL BRIDGE:	NO PARALLEL BRIDGE
(102) TRAFFIC DIR:	2-WAY TRAFFIC
(103) TEMPORARY BRIDGE:	NOT APPLICABLE
(110) NATIONAL TRUCK ROUTE:	NOT ON TRUCK NETWORK
(37) HISTORICAL CLASS: HISTOR	ICAL SIGNIFICANCE HAS
	EN DETERMINED
CONDITION RA	ATINGS ———
(58) DECK:	Ν
(59) SUPERSTRUCTURE:	Ν
(60) SUBSTRUCTURE:	Ν
(61) STREAM CHANNEL AND CHANNE	EL PROTECTION: 6
(62) CULVERT CONDITION (IF APPLIC	ABLE): 7
DESIGN LOAD AND WE	
(31) DESIGN LOADING:	HS-20-44
WEIGHT POSTING (2 AXLE VEHICLES	
WEIGHT POSTING (3 OR MORE AXLE	,
(70) BRIDGE POSTING CODE:	5
(41) WT POSTING STATUS: OPEN	Ũ
	-
(67) STRUCTURAL EVALUATION:	7
	7
(69) UNDERCLEARANCE RATING:	N
(71) WATERWAY ADEQUACY:(72) APPROACH ROADWAY ALIGNME	
(36) TRAFFIC SAFETY FEATURES:	1111
(113) SCOUR CONDITION RATING:	
RECOMMENDED IM	
(75) TYPE OF WORK: NOT APPLIC	
(76) LENGTH OF BRIDGE IMPROVEN	/IENT: N/A
(94) BRIDGE IMPROVEMENT COST:	_
(95) ROADWAY IMPROVEMENT COS	ST:
(96) TOTAL PROJECT COST:	
(97) YEAR OF IMPROVEMENT COST	
	DATES
(90) DATE OF LAST REGULAR INSPE	CTION: 12/30/2019
(91) REGULAR INSPECTION FREQUE	NCY (MONTHS): 24
(93b) DATE OF LAST UNDERWATER I	NSP (MO/YR): N/A
(92b) UNDERWATER INSP FREQUEN	CY (MONTHS): N
(93c) DATE OF SPECIAL INSPECTION	(MO/YR): N/A
(92c) SPECIAL INSP FREQUENCY (M	ONTHS): N

PRODUCED PURSUANT TO PUBLIC RECORDS REQUEST This document is covered by 23 USC §409 and its production pursuant to a public document records request does not waive the provisions of §409

PUBLICATION DATE 19-Mar-20

NATIONAL BRIDGE INVENTOR TENNESSEE INVENTORY AND APPRAIS	TN
BRIDGE ID NUMBER: 49SR0880007	COUNTY: LAUDERDALE
BRIDGE OWNER: STATE OF TENNESSEE	ROUTE: SR088
FIPS CODE: 00000	SPECIAL CASE: 0
ROAD NAME: HWY. 88	COUNTY SEQUENCE: 1
CROSSING: OVERFLOW	LOG MILE: 4.02
LOCATION: 1.8 MI E. OF HALES POINT	SUFFICIENCY RATING: 94.1
IDENTIFICATION	CLASSIFICATION
(16a,b) LATITUDE: N 35.92089 DEGREES	(112) MEETS NBIS BRIDGE LENGTH: YES
(17a,b) LONGITUDE: W 89.59544 DEGREES	(104) NATIONAL HIGHWAY SYSTEM: NOT A NHS ROUTE
(98a) BORDER BRIDGE STATE CODE: N/A	(26) FUNCTIONAL CLASS: RURAL MAJOR COLLECTOR
(98b) PERCENT SHARE: N/A	(101) PARALLEL BRIDGE: NO PARALLEL BRIDGE
(99) BORDER BRIDGE NUMBER: NOT APPLICABLE	(102) TRAFFIC DIR: 2-WAY TRAFFIC
BRIDGE TYPE AND MATERIAL	(103) TEMPORARY BRIDGE: NOT APPLICABLE
(43a) MAIN SPAN MATERIAL: CONCRETE CONTINUOUS (44a) APPR SPAN MATERIAL: NOT APPLICABLE	(110) NATIONAL TRUCK ROUTE: NOT ON TRUCK NETWORK (37) HISTORICAL CLASS: HISTORICAL SIGNIFICANCE HAS NOT BEEN DETERMINED
(45) NUMBER OF MAIN SPANS: 2	CONDITION RATINGS
(46) NUMBER OF APPROACH SPANS: 0	(58) DECK: N
(107) TYPE OF DECK: CONCRETE PRECAST PANELS	(59) SUPERSTRUCTURE: N
(108) TYPE OF WEARING SURFACE AND DECK PROTECTION:	(60) SUBSTRUCTURE: N
A) TYPE OF SURFACE: ASPHALT	(61) STREAM CHANNEL AND CHANNEL PROTECTION: 7
B) TYPE MEMBRANE: NONE	(62) CULVERT CONDITION (IF APPLICABLE): 7
C) TYPE PROTECTION: EPOXY COATED REINFORCING	DESIGN LOAD AND WEIGHT POSTING
AGE AND SERVICE	(31) DESIGN LOADING: HS-20-44
(27) YEAR THE BRIDGE WAS BUILT: 1986	WEIGHT POSTING (2 AXLE VEHICLES): ALL LEGAL LOADS
(106) YEAR THE BRIDGE WAS BOLET. (106) YEAR THE BRIDGE WAS REHABILITATED: N/A	WEIGHT POSTING (3 OR MORE AXLES): ALL LEGAL LOADS
(42a) SERVICE ON BRIDGE: HIGHWAY	(70) BRIDGE POSTING CODE: 5
(42b) UNDER BRIDGE: WATERWAY	(41) WT POSTING STATUS: OPEN
(28a) NUMBER OF LANES CARRIED BY BRIDGE: 2	APPRAISAL
(28b) NUMBER OF LANES UNDER THE BRIDGE: 0	(67) STRUCTURAL EVALUATION: 7
GEOMETRIC DATA	(68) DECK GEOMETRY: 6
(48) MAXIMUM SPAN LENGTH: 12.1 FT	(69) UNDERCLEARANCE RATING: N
(49) TOTAL BRIDGE LENGTH: 25.9 FT	(71) WATERWAY ADEQUACY: 6
(50a) LEFT SIDEWALK WIDTH: 0.0 FT	(72) APPROACH ROADWAY ALIGNMENT: 8
(50b) RIGHT SIDEWALK WIDTH: 0.0 FT	(36) TRAFFIC SAFETY FEATURES: 0000
(51) BRIDGE CURB TO CURB WIDTH: 30.5 FT	(113) SCOUR CONDITION RATING: 8
(52) BRIDGE OUT TO OUT WIDTH: 35.1 FT	RECOMMENDED IMPROVEMENTS
(32) APPROACH ROADWAY (W/ SHLDS) WIDTH: 36.1 FT	(75) TYPE OF WORK: NOT APPLICABLE
(33) BRIDGE MEDIAN: NO MEDIAN	(76) LENGTH OF BRIDGE IMPROVEMENT: N/A
(34) BRIDGE SKEW: 0 DEGREES	(94) BRIDGE IMPROVEMENT COST:
(35) BRIDGE FLARE: NO FLARE	(95) ROADWAY IMPROVEMENT COST:
(520) MIN VERTICAL CLEARANCE OVER RD: NO RESTRICTION	(96) TOTAL PROJECT COST:
(47) MIN HORIZONTAL CLEARANCE ON ROADWAY: 30.2 FT	(97) YEAR OF IMPROVEMENT COST ESTIMATE:
(54a) VERT UNDERCLR: NOT A HIGHWAY OR RAILROAD	INSPECTION DATES
(54b) MIN VERTICAL UNDERCLEARANCE: NOT APPLICABLE	(90) DATE OF LAST REGULAR INSPECTION: 12/18/2019
(55a) HORZ UNDERCLR: NOT A HIGHWAY OR RAILROAD	(91) REGULAR INSPECTION FREQUENCY (MONTHS): 24
(55b) MIN HORZ UNDERCLR ON RIGHT: NOT APPLICABLE	(93b) DATE OF LAST UNDERWATER INSP (MO/YR): N/A
(56) MIN HORZ UNDERCLR ON LEFT: NOT APPLICABLE	(92b) UNDERWATER INSP FREQUENCY (MONTHS): N
	(93c) DATE OF SPECIAL INSPECTION (MO/YR): N/A
(38) NAV CONTROL: NO NAVIGATION CONTROL	(92c) SPECIAL INSP_FREQUENCY (MONTHS):
(39) NAVIGATION VERTICAL CLEARANCE:N/A(116) LIFT BRIDGE VERT CLEARANCE:N/A	PRODUCED PURSUANT TO
(116) LIFT BRIDGE VERT CLEARANCE:N/A(40) NAVIGATION HORZ CLEARANCE:N/A	PUBLIC RECORDS REQUEST
	This document is covered by 23 USC §409
PUBLICATION DATE	and its production pursuant to a public document records request does not

NATIONAL BRIDGE INVENTOR TENNESSEE INVENTORY AND APPRAIS	TX
BRIDGE ID NUMBER: 49SR0880009	COUNTY: LAUDERDALE
BRIDGE OWNER: STATE OF TENNESSEE	ROUTE: SR088
FIPS CODE: 00000	SPECIAL CASE: 0
ROAD NAME: HWY. 88	COUNTY SEQUENCE: 1
CROSSING: OVERFLOW	LOG MILE: 4.57
LOCATION: 2.4 MI E. OF HALES POINT	SUFFICIENCY RATING: 94.9
IDENTIFICATION	CLASSIFICATION
(16a,b) LATITUDE: N 35.92033 DEGREES	(112) MEETS NBIS BRIDGE LENGTH: YES
(17a,b) LONGITUDE: W 89.58558 DEGREES	(104) NATIONAL HIGHWAY SYSTEM: NOT A NHS ROUTE
(98a) BORDER BRIDGE STATE CODE: N/A	(26) FUNCTIONAL CLASS: RURAL MAJOR COLLECTOR
(98b) PERCENT SHARE:N/A(99) BORDER BRIDGE NUMBER:NOT APPLICABLE	(101) PARALLEL BRIDGE:NO PARALLEL BRIDGE(102) TRAFFIC DIR:2-WAY TRAFFIC
	(102) TRAFTIC DIR. 2-WAT TRAFFIC
BRIDGE TYPE AND MATERIAL	(110) NATIONAL TRUCK ROUTE: NOT ON TRUCK NETWORK
(43a) MAIN SPAN MATERIAL: CONCRETE CONTINUOUS (44a) APPR SPAN MATERIAL: NOT APPLICABLE	(37) HISTORICAL CLASS: HISTORICAL SIGNIFICANCE HAS NOT BEEN DETERMINED
(45) NUMBER OF MAIN SPANS: 2	CONDITION RATINGS
(46) NUMBER OF APPROACH SPANS: 0	(58) DECK: N
(107) TYPE OF DECK: CONCRETE PRECAST PANELS	(59) SUPERSTRUCTURE: N
(108) TYPE OF WEARING SURFACE AND DECK PROTECTION:	(60) SUBSTRUCTURE: N
A) TYPE OF SURFACE: ASPHALT	(61) STREAM CHANNEL AND CHANNEL PROTECTION: 7
B) TYPE MEMBRANE: NONE	(62) CULVERT CONDITION (IF APPLICABLE): 7
C) TYPE PROTECTION: EPOXY COATED REINFORCING	DESIGN LOAD AND WEIGHT POSTING
AGE AND SERVICE	(31) DESIGN LOADING: HS-20-44
(27) YEAR THE BRIDGE WAS BUILT: 1986	WEIGHT POSTING (2 AXLE VEHICLES):ALL LEGAL LOADSWEIGHT POSTING (3 OR MORE AXLES):ALL LEGAL LOADS
(106) YEAR THE BRIDGE WAS REHABILITATED: N/A	(70) BRIDGE POSTING CODE: 5
(42a) SERVICE ON BRIDGE: HIGHWAY	(41) WT POSTING STATUS: OPEN
(42b) UNDER BRIDGE: WATERWAY	APPRAISAL
(28a) NUMBER OF LANES CARRIED BY BRIDGE: 2	(67) STRUCTURAL EVALUATION: 7
(28b) NUMBER OF LANES UNDER THE BRIDGE: 0	(68) DECK GEOMETRY: 6
	(69) UNDERCLEARANCE RATING: N
(48) MAXIMUM SPAN LENGTH: 12.1 FT	(71) WATERWAY ADEQUACY: 7
(49) TOTAL BRIDGE LENGTH: 25.9 FT (50a) LEFT SIDEWALK WIDTH: 0.0 FT	(72) APPROACH ROADWAY ALIGNMENT: 8
(50b) RIGHT SIDEWALK WIDTH: 0.0 FT	(36) TRAFFIC SAFETY FEATURES: 0000
(51) BRIDGE CURB TO CURB WIDTH: 30.5 FT	(113) SCOUR CONDITION RATING: 8
(52) BRIDGE OUT TO OUT WIDTH: 35.1 FT	RECOMMENDED IMPROVEMENTS
(32) APPROACH ROADWAY (W/ SHLDS) WIDTH: 34.1 FT	(75) TYPE OF WORK: NOT APPLICABLE
(33) BRIDGE MEDIAN: NO MEDIAN	(76) LENGTH OF BRIDGE IMPROVEMENT: N/A
(34) BRIDGE SKEW: 0 DEGREES	(94) BRIDGE IMPROVEMENT COST:
(35) BRIDGE FLARE: NO FLARE	(95) ROADWAY IMPROVEMENT COST:
(520) MIN VERTICAL CLEARANCE OVER RD: NO RESTRICTION	(96) TOTAL PROJECT COST:
(47) MIN HORIZONTAL CLEARANCE ON ROADWAY: 30.2 FT	
(54a) VERT UNDERCLR: NOT A HIGHWAY OR RAILROAD	
(54b) MIN VERTICAL UNDERCLEARANCE: NOT APPLICABLE	(90) DATE OF LAST REGULAR INSPECTION: 12/18/2019
(55a) HORZ UNDERCLR: NOT A HIGHWAY OR RAILROAD (55b) MIN HORZ UNDERCLR ON RIGHT: NOT APPLICABLE	(91) REGULAR INSPECTION FREQUENCY (MONTHS):24(93b) DATE OF LAST UNDERWATER INSP (MO/YR):N/A
(56) MIN HORZ UNDERCLR ON RIGHT. NOT APPLICABLE	(92b) UNDERWATER INSP FREQUENCY (MONTHS): N
	(93c) DATE OF SPECIAL INSPECTION (MO/YR): N/A
(38) NAV CONTROL: NO NAVIGATION CONTROL	(92c) SPECIAL INSP_FREQUENCY (MONTHS):
(39) NAVIGATION VERTICAL CLEARANCE: N/A	
(116) LIFT BRIDGE VERT CLEARANCE: N/A	PRODUCED PURSUANT TO
(40) NAVIGATION HORZ CLEARANCE: N/A	PUBLIC RECORDS REQUEST This document is covered by 23 USC §409
PUBLICATION DATE	and its production pursuant to a public
	document records request does not

NAVIGATION DATA (38) NAV CONTROL: NO NAVIGATION CONTROL (39) NAVIGATION VERTICAL CLEARANCE: N/A (116) LIFT BRIDGE VERT CLEARANCE: N/A	(92c) SPECIAL INSP FREQUENCY (MONTHS): N PRODUCED PURSUANT TO
NAVIGATION DATA	
	(92b) UNDERWATER INSP FREQUENCY (MONTHS): N (93c) DATE OF SPECIAL INSPECTION (MO/YR): N/A
(55b) MIN HORZ UNDERCLR ON RIGHT:NOT APPLICABLE(56) MIN HORZ UNDERCLR ON LEFT:NOT APPLICABLE	(93b) DATE OF LAST UNDERWATER INSP (MO/YR): N/A
(55a) HORZ UNDERCLR: NOT A HIGHWAY OR RAILROAD	(91) REGULAR INSPECTION FREQUENCY (MONTHS): 24
(54b) MIN VERTICAL UNDERCLEARANCE: NOT APPLICABLE	(90) DATE OF LAST REGULAR INSPECTION: 12/18/2019
(54a) VERT UNDERCLR: NOT A HIGHWAY OR RAILROAD	INSPECTION DATES
(47) MIN HORIZONTAL CLEARANCE ON ROADWAY: 30.2 FT	(97) YEAR OF IMPROVEMENT COST ESTIMATE:
(520) MIN VERTICAL CLEARANCE OVER RD: NO RESTRICTION	(96) TOTAL PROJECT COST:
(35) BRIDGE FLARE: NO FLARE	(95) ROADWAY IMPROVEMENT COST:
(34) BRIDGE SKEW: 0 DEGREES	(94) BRIDGE IMPROVEMENT COST:
(33) BRIDGE MEDIAN: NO MEDIAN	(76) LENGTH OF BRIDGE IMPROVEMENT: N/A
(32) APPROACH ROADWAY (W/ SHLDS) WIDTH: 34.1 FT	(75) TYPE OF WORK: NOT APPLICABLE
(52) BRIDGE OUT TO OUT WIDTH: 35.1 FT	RECOMMENDED IMPROVEMENTS
(51) BRIDGE CURB TO CURB WIDTH: 30.5 FT	(113) SCOUR CONDITION RATING: 8
(50b) RIGHT SIDEWALK WIDTH: 0.0 FT	(36) TRAFFIC SAFETY FEATURES: 0000
(49) TOTAL BRIDGE LENGTH: 25.9 FT (50a) LEFT SIDEWALK WIDTH: 0.0 FT	(72) APPROACH ROADWAY ALIGNMENT: 8
(48) MAXIMUM SPAN LENGTH: 12.1 FT	(71) WATERWAY ADEQUACY: 7
	(69) UNDERCLEARANCE RATING: N
	(68) DECK GEOMETRY: 6
(28a) NUMBER OF LANES CARRIED BY BRIDGE: 2 (28b) NUMBER OF LANES UNDER THE BRIDGE: 0	(67) STRUCTURAL EVALUATION: 7
(42b) UNDER BRIDGE:WATERWAY(28a) NUMBER OF LANES CARRIED BY BRIDGE:2	APPRAISAL
(42a) SERVICE ON BRIDGE: HIGHWAY	(41) WT POSTING STATUS: OPEN
(106) YEAR THE BRIDGE WAS REHABILITATED: N/A	(70) BRIDGE POSTING CODE: 5
(27) YEAR THE BRIDGE WAS BUILT: 1986	WEIGHT POSTING (3 OR MORE AXLES): ALL LEGAL LOADS
	WEIGHT POSTING (2 AXLE VEHICLES): ALL LEGAL LOADS
	(31) DESIGN LOADING: HS-20-44
C) TYPE PROTECTION: EPOXY COATED REINFORCING	DESIGN LOAD AND WEIGHT POSTING
B) TYPE MEMBRANE: NONE	(62) CULVERT CONDITION (IF APPLICABLE): 7
A) TYPE OF SURFACE: AND DECK PROTECTION.	(61) STREAM CHANNEL AND CHANNEL PROTECTION: 7
(107) TYPE OF DECK: CONCRETE PRECAST PANELS (108) TYPE OF WEARING SURFACE AND DECK PROTECTION:	(60) SUBSTRUCTURE: N
(46) NUMBER OF APPROACH SPANS: 0 (107) TYPE OF DECK: CONCRETE PRECAST PANELS	(59) SUPERSTRUCTURE: N
(45) NUMBER OF MAIN SPANS:2(46) NUMBER OF APPROACH SPANS:0	(58) DECK: N
(44a) APPR SPAN MATERIAL: NOT APPLICABLE	(37) HISTORICAL CLASS: HISTORICAL SIGNIFICANCE HAS NOT BEEN DETERMINED
(43a) MAIN SPAN MATERIAL: CONCRETE CONTINUOUS	(110) NATIONAL TRUCK ROUTE: NOT ON TRUCK NETWORK
BRIDGE TYPE AND MATERIAL	(103) TEMPORARY BRIDGE: NOT APPLICABLE
(99) BORDER BRIDGE NUMBER: NOT APPLICABLE	(102) TRAFFIC DIR: 2-WAY TRAFFIC
(98b) PERCENT SHARE: N/A	(101) PARALLEL BRIDGE: NO PARALLEL BRIDGE
(98a) BORDER BRIDGE STATE CODE: N/A	(26) FUNCTIONAL CLASS: RURAL MAJOR COLLECTOR
(17a,b) LONGITUDE: W 89.58447 DEGREES	(104) NATIONAL HIGHWAY SYSTEM: NOT A NHS ROUTE
(16a,b) LATITUDE: N 35.92033 DEGREES	(112) MEETS NBIS BRIDGE LENGTH: YES
IDENTIFICATION	CLASSIFICATION
LOCATION: 2.4 MI E OF HALES POINT	SUFFICIENCY RATING: 94.9
CROSSING: OVERFLOW	LOG MILE: 4.63
ROAD NAME: HWY. 88	COUNTY SEQUENCE: 1
FIPS CODE: 00000	SPECIAL CASE: 0
BRIDGE OWNER: STATE OF TENNESSEE	ROUTE: SR088
BRIDGE ID NUMBER: 49SR0880011	COUNTY: LAUDERDALE
	OF TRANSPORTATION
TENNESSEE INVENTORY AND APPRAIS	
NATIONAL BRIDGE INVENTOR TENNESSEE INVENTORY AND APPRAIS	TN

NATIONAL BRIDGE INVENTOR TENNESSEE INVENTORY AND APPRAIS	TN
BRIDGE ID NUMBER: 49SR0880013	COUNTY: LAUDERDALE
BRIDGE OWNER: STATE OF TENNESSEE	ROUTE: SR088
FIPS CODE: 00000	SPECIAL CASE: 0
ROAD NAME: HWY. 88	COUNTY SEQUENCE: 1
CROSSING: OLD BED FORKED DEER RIVE	LOG MILE: 4.70
LOCATION: 2.5 MI E. OF HALES POINT	SUFFICIENCY RATING: 90.8
(16a,b) LATITUDE: N 35.92025 DEGREES	(112) MEETS NBIS BRIDGE LENGTH: YES
(17a,b) LONGITUDE: W 89.56694 DEGREES	(104) NATIONAL HIGHWAY SYSTEM: NOT A NHS ROUTE
(98a) BORDER BRIDGE STATE CODE: N/A	(26) FUNCTIONAL CLASS: RURAL MAJOR COLLECTOR
(98b) PERCENT SHARE: N/A	(101) PARALLEL BRIDGE: NO PARALLEL BRIDGE
(99) BORDER BRIDGE NUMBER: NOT APPLICABLE	(102) TRAFFIC DIR: 2-WAY TRAFFIC
	(103) TEMPORARY BRIDGE: NOT APPLICABLE
BRIDGE TYPE AND MATERIAL	(110) NATIONAL TRUCK ROUTE: NOT ON TRUCK NETWORK
(43a) MAIN SPAN MATERIAL: PRESTRESSED CONCRETE CONTINUOUS	(37) HISTORICAL CLASS: HISTORICAL SIGNIFICANCE HAS
(44a) APPR SPAN MATERIAL: NOT APPLICABLE	
(45) NUMBER OF MAIN SPANS: 3	CONDITION RATINGS
(46) NUMBER OF APPROACH SPANS: 0	(58) DECK: 7
(107) TYPE OF DECK: CONCRETE PRECAST PANELS	(59) SUPERSTRUCTURE: 7
(108) TYPE OF WEARING SURFACE AND DECK PROTECTION:	(60) SUBSTRUCTURE: 7
A) TYPE OF SURFACE: MONOLITHIC CONCRETE	(61) STREAM CHANNEL AND CHANNEL PROTECTION: 7 (62) CHUVERT CONDITION (IF ADDUCADUE)
B) TYPE MEMBRANE: NONE	(62) CULVERT CONDITION (IF APPLICABLE): N
C) TYPE PROTECTION: EPOXY COATED REINFORCING	DESIGN LOAD AND WEIGHT POSTING
AGE AND SERVICE	(31) DESIGN LOADING: HS-20-44
(27) YEAR THE BRIDGE WAS BUILT: 1984	WEIGHT POSTING (2 AXLE VEHICLES):ALL LEGAL LOADSWEIGHT POSTING (3 OR MORE AXLES):ALL LEGAL LOADS
(106) YEAR THE BRIDGE WAS REHABILITATED: N/A	(70) BRIDGE POSTING CODE: 5
(42a) SERVICE ON BRIDGE: HIGHWAY	(41) WT POSTING STATUS: OPEN
(42b) UNDER BRIDGE: WATERWAY	
(28a) NUMBER OF LANES CARRIED BY BRIDGE: 2	
(28b) NUMBER OF LANES UNDER THE BRIDGE: 0	(67) STRUCTURAL EVALUATION: 7 (68) DECK GEOMETRY: 6
GEOMETRIC DATA	(69) UNDERCLEARANCE RATING: N
(48) MAXIMUM SPAN LENGTH: 46.9 FT	(71) WATERWAY ADEQUACY: 7
(49) TOTAL BRIDGE LENGTH: 139.1 FT	(72) APPROACH ROADWAY ALIGNMENT: 8
(50a) LEFT SIDEWALK WIDTH: 0.0 FT	(36) TRAFFIC SAFETY FEATURES: 1000
(50b) RIGHT SIDEWALK WIDTH: 0.0 FT	(113) SCOUR CONDITION RATING: 4
(51) BRIDGE CURB TO CURB WIDTH: 30.2 FT	
(52) BRIDGE OUT TO OUT WIDTH: 32.2 FT	(75) TYPE OF WORK: NOT APPLICABLE
(32) APPROACH ROADWAY (W/ SHLDS) WIDTH: 34.1 FT	(76) LENGTH OF BRIDGE IMPROVEMENT: N/A
(33) BRIDGE MEDIAN: NO MEDIAN	(94) BRIDGE IMPROVEMENT COST:
(34) BRIDGE SKEW: 0 DEGREES (35) BRIDGE FLARE: NO FLARE	(95) ROADWAY IMPROVEMENT COST:
(520) MIN VERTICAL CLEARANCE OVER RD: NO RESTRICTION	(96) TOTAL PROJECT COST:
(47) MIN HORIZONTAL CLEARANCE ON ROADWAY: 30.2 FT	(97) YEAR OF IMPROVEMENT COST ESTIMATE:
(54a) VERT UNDERCLR: NOT A HIGHWAY OR RAILROAD	INSPECTION DATES
(54b) MIN VERTICAL UNDERCLEARANCE: NOT APPLICABLE	(90) DATE OF LAST REGULAR INSPECTION: 12/18/2019
(55a) HORZ UNDERCLR: NOT A HIGHWAY OR RAILROAD	(91) REGULAR INSPECTION FREQUENCY (MONTHS): 24
(55b) MIN HORZ UNDERCLR ON RIGHT: NOT APPLICABLE	(93b) DATE OF LAST UNDERWATER INSP (MO/YR): N/A
(56) MIN HORZ UNDERCLR ON LEFT: NOT APPLICABLE	(92b) UNDERWATER INSP FREQUENCY (MONTHS):
NAVIGATION DATA	(93c) DATE OF SPECIAL INSPECTION (MO/YR): N/A
(38) NAV CONTROL: NO NAVIGATION CONTROL	(92c) SPECIAL INSP FREQUENCY (MONTHS): N
(39) NAVIGATION VERTICAL CLEARANCE: N/A	
(116) LIFT BRIDGE VERT CLEARANCE: N/A	PRODUCED PURSUANT TO PUBLIC RECORDS REQUEST
(40) NAVIGATION HORZ CLEARANCE: N/A	PUBLIC RECORDS REQUEST This document is covered by 23 USC §409
PUBLICATION DATE	and its production pursuant to a public

PUBLICATION DATE 19-Mar-20 and its production pursuant to a public document records request does not waive the provisions of §409

NATIONAL BRIDGE INVENTOR TENNESSEE INVENTORY AND APPRAIS	TN
BRIDGE ID NUMBER: 49SR0880015	COUNTY: LAUDERDALE
BRIDGE OWNER: STATE OF TENNESSEE	ROUTE: SR088
FIPS CODE: 00000	SPECIAL CASE: 0
ROAD NAME: HWY. 88	COUNTY SEQUENCE: 1
CROSSING: OVERFLOW	LOG MILE: 4.93
LOCATION: 2.7 MI E. OF HALES POINT	SUFFICIENCY RATING: 84.3
IDENTIFICATION	CLASSIFICATION
(16a,b) LATITUDE: N 35.92003 DEGREES	(112) MEETS NBIS BRIDGE LENGTH: YES
(17a,b) LONGITUDE: W 89.57919 DEGREES	(104) NATIONAL HIGHWAY SYSTEM: NOT A NHS ROUTE
(98a) BORDER BRIDGE STATE CODE: N/A	(26) FUNCTIONAL CLASS: RURAL MAJOR COLLECTOR
(98b) PERCENT SHARE: N/A	(101) PARALLEL BRIDGE: NO PARALLEL BRIDGE
(99) BORDER BRIDGE NUMBER: NOT APPLICABLE	(102) TRAFFIC DIR: 2-WAY TRAFFIC
BRIDGE TYPE AND MATERIAL	(103) TEMPORARY BRIDGE: NOT APPLICABLE
(43a) MAIN SPAN MATERIAL: PRESTRESSED CONCRETE CONTINUOUS	 (110) NATIONAL TRUCK ROUTE: NOT ON TRUCK NETWORK (37) HISTORICAL CLASS: HISTORICAL SIGNIFICANCE HAS NOT BEEN DETERMINED
(44a) APPR SPAN MATERIAL: NOT APPLICABLE	
(45) NUMBER OF MAIN SPANS:3(46) NUMBER OF APPROACH SPANS:0	(58) DECK: 6
	(59) SUPERSTRUCTURE: 7
(107) TYPE OF DECK: CONCRETE PRECAST PANELS (108) TYPE OF WEARING SURFACE AND DECK PROTECTION:	(60) SUBSTRUCTURE: 6
A) TYPE OF SURFACE: MONOLITHIC CONCRETE	(61) STREAM CHANNEL AND CHANNEL PROTECTION: 7
B) TYPE MEMBRANE: NONE	(62) CULVERT CONDITION (IF APPLICABLE):
C) TYPE PROTECTION: EPOXY COATED REINFORCING	DESIGN LOAD AND WEIGHT POSTING
AGE AND SERVICE	(31) DESIGN LOADING: HS-20-44
	WEIGHT POSTING (2 AXLE VEHICLES): ALL LEGAL LOADS
(27) YEAR THE BRIDGE WAS BUILT:1986(106) YEAR THE BRIDGE WAS REHABILITATED:N/A	WEIGHT POSTING (3 OR MORE AXLES): ALL LEGAL LOADS
(42a) SERVICE ON BRIDGE: HIGHWAY	(70) BRIDGE POSTING CODE: 5
(42b) UNDER BRIDGE: WATERWAY	(41) WT POSTING STATUS: OPEN
(28a) NUMBER OF LANES CARRIED BY BRIDGE: 2	APPRAISAL
(28b) NUMBER OF LANES UNDER THE BRIDGE: 0	(67) STRUCTURAL EVALUATION: 6
GEOMETRIC DATA	(68) DECK GEOMETRY: 6
(48) MAXIMUM SPAN LENGTH: 33.1 FT	(69) UNDERCLEARANCE RATING: N
(49) TOTAL BRIDGE LENGTH: 97.1 FT	(71) WATERWAY ADEQUACY: 7
(50a) LEFT SIDEWALK WIDTH: 0.0 FT	(72) APPROACH ROADWAY ALIGNMENT: 8
(50b) RIGHT SIDEWALK WIDTH: 0.0 FT	(36) TRAFFIC SAFETY FEATURES: 1000
(51) BRIDGE CURB TO CURB WIDTH: 29.9 FT	(113) SCOUR CONDITION RATING: 5
(52) BRIDGE OUT TO OUT WIDTH: 32.2 FT	RECOMMENDED IMPROVEMENTS
(32) APPROACH ROADWAY (W/ SHLDS) WIDTH: 34.1 FT	(75) TYPE OF WORK: NOT APPLICABLE
(33) BRIDGE MEDIAN: NO MEDIAN	(76) LENGTH OF BRIDGE IMPROVEMENT: N/A
(34) BRIDGE SKEW: 0 DEGREES	(94) BRIDGE IMPROVEMENT COST:
(35) BRIDGE FLARE: NO FLARE	(95) ROADWAY IMPROVEMENT COST:(96) TOTAL PROJECT COST:
(520) MIN VERTICAL CLEARANCE OVER RD: NO RESTRICTION	(96) TOTAL PROJECT COST. (97) YEAR OF IMPROVEMENT COST ESTIMATE:
(47) MIN HORIZONTAL CLEARANCE ON ROADWAY: 29.9 FT	
(54a) VERT UNDERCLR: NOT A HIGHWAY OR RAILROAD	
(54b) MIN VERTICAL UNDERCLEARANCE: NOT APPLICABLE	(90) DATE OF LAST REGULAR INSPECTION: 12/26/2019
(55a) HORZ UNDERCLR: NOT A HIGHWAY OR RAILROAD	(91) REGULAR INSPECTION FREQUENCY (MONTHS): 24 (93b) DATE OF LAST LINDERWATER INSP. (MO/VP): N/A
(55b) MIN HORZ UNDERCLR ON RIGHT:NOT APPLICABLE(56) MIN HORZ UNDERCLR ON LEFT:NOT APPLICABLE	(93b) DATE OF LAST UNDERWATER INSP (MO/YR):N/A(92b) UNDERWATER INSP FREQUENCY (MONTHS):N
	(93c) DATE OF SPECIAL INSPECTION (MO/YR): N/A
(38) NAV CONTROL: NO NAVIGATION CONTROL	(92c) SPECIAL INSP_FREQUENCY (MONTHS):
(39) NAVIGATION VERTICAL CLEARANCE: N/A	
(116) LIFT BRIDGE VERT CLEARANCE: N/A	PRODUCED PURSUANT TO
(40) NAVIGATION HORZ CLEARANCE: N/A	PUBLIC RECORDS REQUEST This document is covered by 23 USC §409
	and its production pursuant to a public
PUBLICATION DATE	document records request does not

NATIONAL BRIDGE INVENTOR TENNESSEE INVENTORY AND APPRAIS	TN
BRIDGE ID NUMBER: 49SR0880017	COUNTY: LAUDERDALE
BRIDGE OWNER: STATE OF TENNESSEE	ROUTE: SR088
FIPS CODE: 00000	SPECIAL CASE: 0
ROAD NAME: HWY. 88	COUNTY SEQUENCE: 1
CROSSING: OLD BED FORKED DEER RIVE	LOG MILE: 5.09
LOCATION: 4.5 MI W OF PORTER GAP RD	SUFFICIENCY RATING: 90.8
IDENTIFICATION	
(16a,b) LATITUDE: N 35.91989 DEGREES	(112) MEETS NBIS BRIDGE LENGTH: YES
(17a,b) LONGITUDE: W 89.57642 DEGREES	(104) NATIONAL HIGHWAY SYSTEM: NOT A NHS ROUTE
(98a) BORDER BRIDGE STATE CODE: N/A	(26) FUNCTIONAL CLASS: RURAL MAJOR COLLECTOR
(98b) PERCENT SHARE: N/A	(101) PARALLEL BRIDGE: NO PARALLEL BRIDGE
(99) BORDER BRIDGE NUMBER: NOT APPLICABLE	(102) TRAFFIC DIR: 2-WAY TRAFFIC
BRIDGE TYPE AND MATERIAL	(103) TEMPORARY BRIDGE: NOT APPLICABLE
(43a) MAIN SPAN MATERIAL: PRESTRESSED CONCRETE CONTINUOUS	(110) NATIONAL TRUCK ROUTE:NOT ON TRUCK NETWORK(37) HISTORICAL CLASS:HISTORICAL SIGNIFICANCE HAS
(44a) APPR SPAN MATERIAL: NOT APPLICABLE	
(45) NUMBER OF MAIN SPANS: 3	CONDITION RATINGS
(46) NUMBER OF APPROACH SPANS: 0	(58) DECK: 6
(107) TYPE OF DECK: CONCRETE PRECAST PANELS	(59) SUPERSTRUCTURE: 7
(108) TYPE OF WEARING SURFACE AND DECK PROTECTION:	(60) SUBSTRUCTURE: 7
A) TYPE OF SURFACE: MONOLITHIC CONCRETE	(61) STREAM CHANNEL AND CHANNEL PROTECTION: 7
B) TYPE MEMBRANE: NONE	(62) CULVERT CONDITION (IF APPLICABLE): N
C) TYPE PROTECTION: EPOXY COATED REINFORCING	DESIGN LOAD AND WEIGHT POSTING
AGE AND SERVICE	(31) DESIGN LOADING: HS-20-44
(27) YEAR THE BRIDGE WAS BUILT: 1986	WEIGHT POSTING (2 AXLE VEHICLES): ALL LEGAL LOADS
(106) YEAR THE BRIDGE WAS REHABILITATED: N/A	WEIGHT POSTING (3 OR MORE AXLES): ALL LEGAL LOADS
(42a) SERVICE ON BRIDGE: HIGHWAY	(70) BRIDGE POSTING CODE:5(41) WT POSTING STATUS:OPEN
(42b) UNDER BRIDGE: WATERWAY	
(28a) NUMBER OF LANES CARRIED BY BRIDGE: 2	APPRAISAL
(28b) NUMBER OF LANES UNDER THE BRIDGE: 0	(67) STRUCTURAL EVALUATION: 7
GEOMETRIC DATA	(68) DECK GEOMETRY: 6
(48) MAXIMUM SPAN LENGTH: 57.1 FT	(69) UNDERCLEARANCE RATING: N
(49) TOTAL BRIDGE LENGTH: 169.9 FT	(71) WATERWAY ADEQUACY: 7 (72) APPROACH ROADWAY ALIGNMENT: 8
(50a) LEFT SIDEWALK WIDTH: 0.0 FT	(36) TRAFFIC SAFETY FEATURES: 1000
(50b) RIGHT SIDEWALK WIDTH: 0.0 FT	(113) SCOUR CONDITION RATING: 7
(51) BRIDGE CURB TO CURB WIDTH: 30.2 FT	
(52) BRIDGE OUT TO OUT WIDTH: 32.2 FT	
(32) APPROACH ROADWAY (W/ SHLDS) WIDTH: 40.0 FT	(75) TYPE OF WORK: NOT APPLICABLE
(33) BRIDGE MEDIAN: NO MEDIAN	(76) LENGTH OF BRIDGE IMPROVEMENT: N/A
(34) BRIDGE SKEW: 0 DEGREES	(94) BRIDGE IMPROVEMENT COST:
(35) BRIDGE FLARE: NO FLARE	(95) ROADWAY IMPROVEMENT COST:
(520) MIN VERTICAL CLEARANCE OVER RD: NO RESTRICTION	(96) TOTAL PROJECT COST:
(47) MIN HORIZONTAL CLEARANCE ON ROADWAY: 30.2 FT	(97) YEAR OF IMPROVEMENT COST ESTIMATE:
(54a) VERT UNDERCLR: NOT A HIGHWAY OR RAILROAD	INSPECTION DATES
(54b) MIN VERTICAL UNDERCLEARANCE: NOT APPLICABLE	(90) DATE OF LAST REGULAR INSPECTION: 12/26/2019
(55a) HORZ UNDERCLR: NOT A HIGHWAY OR RAILROAD	(91) REGULAR INSPECTION FREQUENCY (MONTHS): 24
(55b) MIN HORZ UNDERCLR ON RIGHT: NOT APPLICABLE	(93b) DATE OF LAST UNDERWATER INSP (MO/YR): 09/2015
(56) MIN HORZ UNDERCLR ON LEFT: NOT APPLICABLE	(92b) UNDERWATER INSP FREQUENCY (MONTHS): Y60
	(93c) DATE OF SPECIAL INSPECTION (MO/YR): N/A
(38) NAV CONTROL: NO NAVIGATION CONTROL	(92c) SPECIAL INSP_FREQUENCY (MONTHS):
(39) NAVIGATION VERTICAL CLEARANCE: N/A	PRODUCED PURSUANT TO
(116) LIFT BRIDGE VERT CLEARANCE:N/A(40) NAVIGATION HORZ CLEARANCE:N/A	PUBLIC RECORDS REQUEST
(40) NAVIGATION HORZ CLEARANCE: N/A	This document is covered by 23 USC §409
PUBLICATION DATE	and its production pursuant to a public document records request does not

NATIONAL BRIDGE INVENTOR TENNESSEE INVENTORY AND APPRAIS	TN
BRIDGE ID NUMBER: 49SR0880019	COUNTY: LAUDERDALE
BRIDGE OWNER: STATE OF TENNESSEE	ROUTE: SR088
FIPS CODE: 00000	SPECIAL CASE: 0
ROAD NAME: HWY. 88	COUNTY SEQUENCE: 1
CROSSING: OVERFLOW	LOG MILE: 5.28
LOCATION: 4.3 MI W OF PORTER GAP RD	SUFFICIENCY RATING: 85.5
IDENTIFICATION	
(16a,b) LATITUDE: N 35.91972 DEGREES	(112) MEETS NBIS BRIDGE LENGTH: YES
(17a,b) LONGITUDE: W 89.57308 DEGREES	(104) NATIONAL HIGHWAY SYSTEM: NOT A NHS ROUTE
(98a) BORDER BRIDGE STATE CODE: N/A	(26) FUNCTIONAL CLASS: RURAL MAJOR COLLECTOR
(98b) PERCENT SHARE: N/A	(101) PARALLEL BRIDGE: NO PARALLEL BRIDGE
(99) BORDER BRIDGE NUMBER: NOT APPLICABLE	(102) TRAFFIC DIR: 2-WAY TRAFFIC
	(103) TEMPORARY BRIDGE: NOT APPLICABLE
BRIDGE TYPE AND MATERIAL	(110) NATIONAL TRUCK ROUTE: NOT ON TRUCK NETWORK
(43a) MAIN SPAN MATERIAL: PRESTRESSED CONCRETE CONTINUOUS (44a) APPR SPAN MATERIAL: NOT APPLICABLE	(37) HISTORICAL CLASS: HISTORICAL SIGNIFICANCE HAS NOT BEEN DETERMINED
(45) NUMBER OF MAIN SPANS: 8	CONDITION RATINGS
(46) NUMBER OF APPROACH SPANS: 0	(58) DECK: 6
(107) TYPE OF DECK: CONCRETE PRECAST PANELS	(59) SUPERSTRUCTURE: 6
(108) TYPE OF WEARING SURFACE AND DECK PROTECTION:	(60) SUBSTRUCTURE: 7
A) TYPE OF SURFACE: MONOLITHIC CONCRETE	(61) STREAM CHANNEL AND CHANNEL PROTECTION: 7
B) TYPE MEMBRANE: NONE	(62) CULVERT CONDITION (IF APPLICABLE): N
C) TYPE PROTECTION: EPOXY COATED REINFORCING	DESIGN LOAD AND WEIGHT POSTING
AGE AND SERVICE	(31) DESIGN LOADING: HS-20-44
(27) YEAR THE BRIDGE WAS BUILT: 1986	WEIGHT POSTING (2 AXLE VEHICLES): ALL LEGAL LOADS
(106) YEAR THE BRIDGE WAS BUILT. 1900	WEIGHT POSTING (3 OR MORE AXLES): ALL LEGAL LOADS
(42a) SERVICE ON BRIDGE: HIGHWAY	(70) BRIDGE POSTING CODE: 5
(42b) UNDER BRIDGE: WATERWAY	(41) WT POSTING STATUS: OPEN
(28a) NUMBER OF LANES CARRIED BY BRIDGE: 2	APPRAISAL
(28b) NUMBER OF LANES UNDER THE BRIDGE: 0	(67) STRUCTURAL EVALUATION: 6
	(68) DECK GEOMETRY: 6
(48) MAXIMUM SPAN LENGTH: 39.0 FT	(69) UNDERCLEARANCE RATING: N
(49) TOTAL BRIDGE LENGTH: 309.1 FT	(71) WATERWAY ADEQUACY: 7
(50a) LEFT SIDEWALK WIDTH: 0.0 FT	(72) APPROACH ROADWAY ALIGNMENT: 8
(50b) RIGHT SIDEWALK WIDTH: 0.0 FT	(36) TRAFFIC SAFETY FEATURES: 1000
(51) BRIDGE CURB TO CURB WIDTH: 29.9 FT	(113) SCOUR CONDITION RATING: 5
(52) BRIDGE OUT TO OUT WIDTH: 32.2 FT	RECOMMENDED IMPROVEMENTS
(32) APPROACH ROADWAY (W/ SHLDS) WIDTH: 29.9 FT	(75) TYPE OF WORK: NOT APPLICABLE
(33) BRIDGE MEDIAN: NO MEDIAN	(76) LENGTH OF BRIDGE IMPROVEMENT: N/A
(34) BRIDGE SKEW: 0 DEGREES	(94) BRIDGE IMPROVEMENT COST:
(35) BRIDGE FLARE: NO FLARE	(95) ROADWAY IMPROVEMENT COST:
(520) MIN VERTICAL CLEARANCE OVER RD: NO RESTRICTION	(96) TOTAL PROJECT COST:
(47) MIN HORIZONTAL CLEARANCE ON ROADWAY: 29.9 FT	(97) YEAR OF IMPROVEMENT COST ESTIMATE:
(54a) VERT UNDERCLR: NOT A HIGHWAY OR RAILROAD	INSPECTION DATES
(54b) MIN VERTICAL UNDERCLEARANCE: NOT APPLICABLE	(90) DATE OF LAST REGULAR INSPECTION: 12/26/2019
(55a) HORZ UNDERCLR: NOT A HIGHWAY OR RAILROAD	(91) REGULAR INSPECTION FREQUENCY (MONTHS): 24
(55b) MIN HORZ UNDERCLR ON RIGHT: NOT APPLICABLE	(93b) DATE OF LAST UNDERWATER INSP (MO/YR): N/A
(56) MIN HORZ UNDERCLR ON LEFT: NOT APPLICABLE	(92b) UNDERWATER INSP FREQUENCY (MONTHS):
	(93c) DATE OF SPECIAL INSPECTION (MO/YR): N/A
(38) NAV CONTROL: NO NAVIGATION CONTROL	(92c) SPECIAL INSP FREQUENCY (MONTHS): N
(39) NAVIGATION VERTICAL CLEARANCE: N/A	PRODUCED PURSUANT TO
(116) LIFT BRIDGE VERT CLEARANCE: N/A	PUBLIC RECORDS REQUEST
(40) NAVIGATION HORZ CLEARANCE: N/A	This document is covered by 23 USC §409
PUBLICATION DATE	and its production pursuant to a public document records request does not

NATIONAL BRIDGE INVENTOR TENNESSEE INVENTORY AND APPRAIS	TN
BRIDGE ID NUMBER: 49SR0880021	COUNTY: LAUDERDALE
BRIDGE OWNER: STATE OF TENNESSEE	ROUTE: SR088
FIPS CODE: 00000	SPECIAL CASE: 0
ROAD NAME: HWY. 88	COUNTY SEQUENCE: 1
CROSSING: OVERFLOW	LOG MILE: 5.40
LOCATION: 4.3 MI W OF PORTER GAP RD	SUFFICIENCY RATING: 92.7
IDENTIFICATION	CLASSIFICATION
(16a,b) LATITUDE: N 35.91961 DEGREES	(112) MEETS NBIS BRIDGE LENGTH: YES
(17a,b) LONGITUDE: W 89.57097 DEGREES	(104) NATIONAL HIGHWAY SYSTEM: NOT A NHS ROUTE
(98a) BORDER BRIDGE STATE CODE: N/A	(26) FUNCTIONAL CLASS: RURAL MAJOR COLLECTOR
(98b) PERCENT SHARE: N/A	(101) PARALLEL BRIDGE: NO PARALLEL BRIDGE
(99) BORDER BRIDGE NUMBER: NOT APPLICABLE	(102) TRAFFIC DIR: 2-WAY TRAFFIC
BRIDGE TYPE AND MATERIAL	(103) TEMPORARY BRIDGE: NOT APPLICABLE
(43a) MAIN SPAN MATERIAL: PRESTRESSED CONCRETE CONTINUOUS	 (110) NATIONAL TRUCK ROUTE: NOT ON TRUCK NETWORK (37) HISTORICAL CLASS: HISTORICAL SIGNIFICANCE HAS NOT BEEN DETERMINED
(44a) APPR SPAN MATERIAL: NOT APPLICABLE	
(45) NUMBER OF MAIN SPANS: 7	(58) DECK: 7
(46) NUMBER OF APPROACH SPANS: 0	(59) SUPERSTRUCTURE: 6
(107) TYPE OF DECK: CONCRETE PRECAST PANELS	(60) SUBSTRUCTURE: 7
	(61) STREAM CHANNEL AND CHANNEL PROTECTION: 7
A) TYPE OF SURFACE: MONOLITHIC CONCRETE B) TYPE MEMBRANE: NONE	(62) CULVERT CONDITION (IF APPLICABLE):
C) TYPE PROTECTION: EPOXY COATED REINFORCING	DESIGN LOAD AND WEIGHT POSTING
,	(31) DESIGN LOADING: HS-20-44
	WEIGHT POSTING (2 AXLE VEHICLES): ALL LEGAL LOADS
(27) YEAR THE BRIDGE WAS BUILT: 1986 (106) YEAR THE BRIDGE WAS REHABILITATED: N/A	WEIGHT POSTING (3 OR MORE AXLES): ALL LEGAL LOADS
(106) YEAR THE BRIDGE WAS REHABILITATED: N/A (42a) SERVICE ON BRIDGE: HIGHWAY	(70) BRIDGE POSTING CODE: 5
(42b) UNDER BRIDGE: WATERWAY	(41) WT POSTING STATUS: OPEN
(28a) NUMBER OF LANES CARRIED BY BRIDGE: 2	APPRAISAL
(28b) NUMBER OF LANES UNDER THE BRIDGE: 0	(67) STRUCTURAL EVALUATION: 6
GEOMETRIC DATA	(68) DECK GEOMETRY: 6
(48) MAXIMUM SPAN LENGTH: 39.0 FT	(69) UNDERCLEARANCE RATING: N
(49) TOTAL BRIDGE LENGTH: 270.0 FT	(71) WATERWAY ADEQUACY: 8
(50a) LEFT SIDEWALK WIDTH: 0.0 FT	(72) APPROACH ROADWAY ALIGNMENT: 8
(50b) RIGHT SIDEWALK WIDTH: 0.0 FT	(36) TRAFFIC SAFETY FEATURES: 1000
(51) BRIDGE CURB TO CURB WIDTH: 29.9 FT	(113) SCOUR CONDITION RATING: 5
(52) BRIDGE OUT TO OUT WIDTH: 32.2 FT	RECOMMENDED IMPROVEMENTS
(32) APPROACH ROADWAY (W/ SHLDS) WIDTH: 29.9 FT	(75) TYPE OF WORK: NOT APPLICABLE
(33) BRIDGE MEDIAN: NO MEDIAN	(76) LENGTH OF BRIDGE IMPROVEMENT: N/A
(34) BRIDGE SKEW: 0 DEGREES	(94) BRIDGE IMPROVEMENT COST:
(35) BRIDGE FLARE: NO FLARE	(95) ROADWAY IMPROVEMENT COST:
(520) MIN VERTICAL CLEARANCE OVER RD: NO RESTRICTION	(96) TOTAL PROJECT COST: (97) YEAR OF IMPROVEMENT COST ESTIMATE:
(47) MIN HORIZONTAL CLEARANCE ON ROADWAY: 29.9 FT	
(54a) VERT UNDERCLR: NOT A HIGHWAY OR RAILROAD	
(54b) MIN VERTICAL UNDERCLEARANCE: NOT APPLICABLE	(90) DATE OF LAST REGULAR INSPECTION: 12/27/2019
(55a) HORZ UNDERCLR: NOT A HIGHWAY OR RAILROAD (55b) MIN HORZ UNDERCLR ON RIGHT: NOT APPLICABLE	(91) REGULAR INSPECTION FREQUENCY (MONTHS):24(93b) DATE OF LAST UNDERWATER INSP (MO/YR):N/A
(56) MIN HORZ UNDERCLR ON RIGHT. NOT APPLICABLE	(92b) UNDERWATER INSP FREQUENCY (MONTHS):
	(93c) DATE OF SPECIAL INSPECTION (MO/YR): N/A
(38) NAV CONTROL: NO NAVIGATION CONTROL	(92c) SPECIAL INSP_FREQUENCY (MONTHS):
(39) NAVIGATION VERTICAL CLEARANCE: N/A	
(116) LIFT BRIDGE VERT CLEARANCE: N/A	PRODUCED PURSUANT TO
(40) NAVIGATION HORZ CLEARANCE: N/A	PUBLIC RECORDS REQUEST This document is covered by 23 USC §409
PUBLICATION DATE	and its production pursuant to a public
	document records request does not

NATIONAL BRIDGE INVENTOR TENNESSEE INVENTORY AND APPRAIS	TN
BRIDGE ID NUMBER: 49SR0880023	COUNTY: LAUDERDALE
BRIDGE OWNER: STATE OF TENNESSEE	ROUTE: SR088
FIPS CODE: 00000	SPECIAL CASE: 0
ROAD NAME: HWY. 88	COUNTY SEQUENCE: 1
CROSSING: OVERFLOW	LOG MILE: 5.66
LOCATION: 3.9 MI.W OF PORTER GAP RD	SUFFICIENCY RATING: 95.9
IDENTIFICATION	
(16a,b) LATITUDE: N 35.91919 DEGREES	(112) MEETS NBIS BRIDGE LENGTH: YES
(17a,b) LONGITUDE: W 89.56233 DEGREES	(104) NATIONAL HIGHWAY SYSTEM: NOT A NHS ROUTE
(98a) BORDER BRIDGE STATE CODE: N/A	(26) FUNCTIONAL CLASS: RURAL MAJOR COLLECTOR
(98b) PERCENT SHARE: N/A	(101) PARALLEL BRIDGE: NO PARALLEL BRIDGE
(99) BORDER BRIDGE NUMBER: NOT APPLICABLE	(102) TRAFFIC DIR: 2-WAY TRAFFIC
BRIDGE TYPE AND MATERIAL	(103) TEMPORARY BRIDGE: NOT APPLICABLE
(43a) MAIN SPAN MATERIAL: PRESTRESSED CONCRETE	(110) NATIONAL TRUCK ROUTE: NOT ON TRUCK NETWORK
(44a) APPR SPAN MATERIAL: PRESTRESSED CONCRETE CONTINUOUS (44a) APPR SPAN MATERIAL: NOT APPLICABLE	(37) HISTORICAL CLASS: HISTORICAL SIGNIFICANCE HAS NOT BEEN DETERMINED
(45) NUMBER OF MAIN SPANS: 3	CONDITION RATINGS
(46) NUMBER OF APPROACH SPANS: 0	(58) DECK: 7
(107) TYPE OF DECK: CONCRETE PRECAST PANELS	(59) SUPERSTRUCTURE: 7
(108) TYPE OF WEARING SURFACE AND DECK PROTECTION:	(60) SUBSTRUCTURE: 6
A) TYPE OF SURFACE: MONOLITHIC CONCRETE	(61) STREAM CHANNEL AND CHANNEL PROTECTION: 7
B) TYPE MEMBRANE: NONE	(62) CULVERT CONDITION (IF APPLICABLE): N
C) TYPE PROTECTION: EPOXY COATED REINFORCING	DESIGN LOAD AND WEIGHT POSTING
AGE AND SERVICE	(31) DESIGN LOADING: HS-20-44
(27) YEAR THE BRIDGE WAS BUILT: 1986	WEIGHT POSTING (2 AXLE VEHICLES): ALL LEGAL LOADS
(106) YEAR THE BRIDGE WAS REHABILITATED: N/A	WEIGHT POSTING (3 OR MORE AXLES): ALL LEGAL LOADS
(42a) SERVICE ON BRIDGE: HIGHWAY	(70) BRIDGE POSTING CODE: 5
(42b) UNDER BRIDGE: WATERWAY	(41) WT POSTING STATUS: OPEN
(28a) NUMBER OF LANES CARRIED BY BRIDGE: 2	APPRAISAL
(28b) NUMBER OF LANES UNDER THE BRIDGE: 0	(67) STRUCTURAL EVALUATION: 6
GEOMETRIC DATA	(68) DECK GEOMETRY: 6
(48) MAXIMUM SPAN LENGTH: 30.8 FT	(69) UNDERCLEARANCE RATING: N
(49) TOTAL BRIDGE LENGTH: 94.2 FT	(71) WATERWAY ADEQUACY: 8
(50a) LEFT SIDEWALK WIDTH: 0.0 FT	(72) APPROACH ROADWAY ALIGNMENT: 8
(50b) RIGHT SIDEWALK WIDTH: 0.0 FT	(36) TRAFFIC SAFETY FEATURES: 1000
(51) BRIDGE CURB TO CURB WIDTH: 29.9 FT	(113) SCOUR CONDITION RATING: 5
(52) BRIDGE OUT TO OUT WIDTH: 32.2 FT	RECOMMENDED IMPROVEMENTS
(32) APPROACH ROADWAY (W/ SHLDS) WIDTH: 29.9 FT	(75) TYPE OF WORK: NOT APPLICABLE
(33) BRIDGE MEDIAN: NO MEDIAN	(76) LENGTH OF BRIDGE IMPROVEMENT: N/A
(34) BRIDGE SKEW: 0 DEGREES	(94) BRIDGE IMPROVEMENT COST:
(35) BRIDGE FLARE: NO FLARE	(95) ROADWAY IMPROVEMENT COST:
(520) MIN VERTICAL CLEARANCE OVER RD: NO RESTRICTION	(96) TOTAL PROJECT COST:
(47) MIN HORIZONTAL CLEARANCE ON ROADWAY: 29.9 FT	
(54a) VERT UNDERCLR: NOT A HIGHWAY OR RAILROAD	INSPECTION DATES
(54b) MIN VERTICAL UNDERCLEARANCE: NOT APPLICABLE	(90) DATE OF LAST REGULAR INSPECTION: 12/19/2019
(55a) HORZ UNDERCLR: NOT A HIGHWAY OR RAILROAD	(91) REGULAR INSPECTION FREQUENCY (MONTHS): 24
(55b) MIN HORZ UNDERCLR ON RIGHT: NOT APPLICABLE	(93b) DATE OF LAST UNDERWATER INSP (MO/YR): N/A
(56) MIN HORZ UNDERCLR ON LEFT: NOT APPLICABLE	(92b) UNDERWATER INSP FREQUENCY (MONTHS): N
(38) NAV CONTROL: NO NAVIGATION CONTROL	(93c) DATE OF SPECIAL INSPECTION (MO/YR): N/A
(38) NAV CONTROL: NO NAVIGATION CONTROL (39) NAVIGATION VERTICAL CLEARANCE: N/A	(92c) SPECIAL INSP_FREQUENCY (MONTHS):
(39) NAVIGATION VERTICAL CLEARANCE: N/A (116) LIFT BRIDGE VERT CLEARANCE: N/A	PRODUCED PURSUANT TO
(40) NAVIGATION HORZ CLEARANCE: N/A	PUBLIC RECORDS REQUEST
	This document is covered by 23 USC §409 and its production pursuant to a public
PUBLICATION DATE	and its production pursuant to a public document records request does not

NATIONAL BRIDGE INVENTOR TENNESSEE INVENTORY AND APPRAIS	TN
BRIDGE ID NUMBER: 49SR0880025 BRIDGE OWNER: STATE OF TENNESSEE FIPS CODE: 00000 ROAD NAME: HWY. 88	COUNTY: LAUDERDALE ROUTE: SR088 SPECIAL CASE: 0 COUNTY SEQUENCE: 1
CROSSING: OVERFLOW Location: 3.7 Mi.W of Porter Gap RD	LOG MILE: 5.88 SUFFICIENCY RATING: 94.9
IDENTIFICATION	CLASSIFICATION
N35.91919DEGREES(17a,b) LONGITUDE:W89.56233DEGREES(98a) BORDER BRIDGE STATE CODE:N/A(98b) PERCENT SHARE:N/A(99) BORDER BRIDGE NUMBER:NOT APPLICABLEBRIDGE TYPE AND MATERIAL(43a) MAIN SPAN MATERIAL:(43a) MAIN SPAN MATERIAL:CONCRETE CONTINUOUS	(112) MEETS NBIS BRIDGE LENGTH:YES(104) NATIONAL HIGHWAY SYSTEM:NOT A NHS ROUTE(26) FUNCTIONAL CLASS:RURAL MAJOR COLLECTOR(101) PARALLEL BRIDGE:NO PARALLEL BRIDGE(102) TRAFFIC DIR:2-WAY TRAFFIC(103) TEMPORARY BRIDGE:NOT APPLICABLE(110) NATIONAL TRUCK ROUTE:NOT ON TRUCK NETWORK(37) HISTORICAL CLASS:HISTORICAL SIGNIFICANCE HAS
(44a) APPR SPAN MATERIAL: NOT APPLICABLE	NOT BEEN DETERMINED
(45) NUMBER OF MAIN SPANS:3(46) NUMBER OF APPROACH SPANS:0(107) TYPE OF DECK:NOT APPLICABLE(108) TYPE OF WEARING SURFACE AND DECK PROTECTION:A) TYPE OF SURFACE:NOT APPLICABLEB) TYPE MEMBRANE:NOT APPLICABLEC) TYPE PROTECTION:NOT APPLICABLEC27) YEAR THE BRIDGE WAS BUILT:1986(106) YEAR THE BRIDGE WAS REHABILITATED:N/A(42a) SERVICE ON BRIDGE:HIGHWAY(42b) UNDER BRIDGE:WATERWAY(28a) NUMBER OF LANES CARRIED BY BRIDGE:2(28b) NUMBER OF LANES UNDER THE BRIDGE:0GEOMETRIC DATA(48) MAXIMUM SPAN LENGTH:15.1 FT(49) TOTAL BRIDGE LENGTH:48.9 FT(50a) LEFT SIDEWALK WIDTH:0.0 FT(50b) RIGHT SIDEWALK WIDTH:0.0 FT(51) BRIDGE CURB TO CURB WIDTH:UNDER FILL(32) APPROACH ROADWAY (W/ SHLDS) WIDTH:29.9 FT(33) BRIDGE MEDIAN:0 DEGREES	CONDITION RATINGS (58) DECK: N (59) SUPERSTRUCTURE: N (60) SUBSTRUCTURE: N (61) STREAM CHANNEL AND CHANNEL PROTECTION: 7 (62) CULVERT CONDITION (IF APPLICABLE): 6 DESIGN LOAD AND WEIGHT POSTING 6 (31) DESIGN LOADING: HS-20-44 WEIGHT POSTING (2 AXLE VEHICLES): ALL LEGAL LOADS (70) BRIDGE POSTING (3 OR MORE AXLES): ALL LEGAL LOADS (70) BRIDGE POSTING CODE: 5 (41) WT POSTING STATUS: OPEN (67) STRUCTURAL EVALUATION: 6 (68) DECK GEOMETRY: N (71) WATERWAY ADEQUACY: 8 (72) APPROACH ROADWAY ALIGNMENT: 8 (36) TRAFFIC SAFETY FEATURES: 0000 (113) SCOUR CONDITION RATING: 8 (75) TYPE OF WORK: NOT APPLICABLE (76) LENGTH OF BRIDGE IMPROVEMENT: N/A (94) BRIDGE IMPROVEMENT COST: N/A
(34) DRIDGE OREW. V DEGREES (35) BRIDGE FLARE: NO FLARE (520) MIN VERTICAL CLEARANCE OVER RD: NO RESTRICTION (47) MIN HORIZONTAL CLEARANCE ON ROADWAY: 30.8 FT (54a) VERT UNDERCLR: NOT A HIGHWAY OR RAILROAD (54b) MIN VERTICAL UNDERCLEARANCE: NOT APPLICABLE (55a) HORZ UNDERCLR: NOT A HIGHWAY OR RAILROAD (55b) MIN HORZ UNDERCLR ON RIGHT: NOT APPLICABLE (56) MIN HORZ UNDERCLR ON LEFT: NOT APPLICABLE (56) MIN HORZ UNDERCLR ON LEFT: NOT APPLICABLE	(95) ROADWAY IMPROVEMENT COST: (96) TOTAL PROJECT COST: (97) YEAR OF IMPROVEMENT COST ESTIMATE: INSPECTION DATES (90) DATE OF LAST REGULAR INSPECTION: (91) REGULAR INSPECTION FREQUENCY (MONTHS): (93b) DATE OF LAST UNDERWATER INSP (MO/YR): (92b) UNDERWATER INSP FREQUENCY (MONTHS): (93c) DATE OF SPECIAL INSPECTION (MO/YR):
(38) NAV CONTROL: NO NAVIGATION CONTROL (39) NAVIGATION VERTICAL CLEARANCE: N/A (116) LIFT BRIDGE VERT CLEARANCE: N/A (40) NAVIGATION HORZ CLEARANCE: N/A PUBLICATION DATE 10 More 20	(92c) SPECIAL INSP FREQUENCY (MONTHS): N PRODUCED PURSUANT TO PUBLIC RECORDS REQUEST This document is covered by 23 USC \$409 and its production pursuant to a public document records request does not

NATIONAL BRIDGE INVENTOR TENNESSEE INVENTORY AND APPRAIS	TN
BRIDGE ID NUMBER: 49SR0880027	COUNTY: LAUDERDALE
BRIDGE OWNER: STATE OF TENNESSEE	ROUTE: SR088
FIPS CODE: 00000	SPECIAL CASE: 0
ROAD NAME: HWY. 88	COUNTY SEQUENCE: 1
CROSSING: OVERFLOW	LOG MILE: 6.11
LOCATION: 3.4 MI.W OF PORTER GAP RD	SUFFICIENCY RATING: 94.9
	CLASSIFICATION
(16a,b) LATITUDE: N 35.91897 DEGREES	(112) MEETS NBIS BRIDGE LENGTH: YES
(17a,b) LONGITUDE: W 89.55819 DEGREES	(104) NATIONAL HIGHWAY SYSTEM: NOT A NHS ROUTE
(98a) BORDER BRIDGE STATE CODE: N/A	(26) FUNCTIONAL CLASS: RURAL MAJOR COLLECTOR
(98b) PERCENT SHARE: N/A	(101) PARALLEL BRIDGE: NO PARALLEL BRIDGE
(99) BORDER BRIDGE NUMBER: NOT APPLICABLE	(102) TRAFFIC DIR: 2-WAY TRAFFIC
BRIDGE TYPE AND MATERIAL	(103) TEMPORARY BRIDGE: NOT APPLICABLE
(43a) MAIN SPAN MATERIAL: CONCRETE CONTINUOUS (44a) APPR SPAN MATERIAL: NOT APPLICABLE	(110) NATIONAL TRUCK ROUTE: NOT ON TRUCK NETWORK (37) HISTORICAL CLASS: HISTORICAL SIGNIFICANCE HAS NOT BEEN DETERMINED
(45) NUMBER OF MAIN SPANS: 3	CONDITION RATINGS
(46) NUMBER OF APPROACH SPANS: 0	(58) DECK: N
(107) TYPE OF DECK: CONCRETE PRECAST PANELS	(59) SUPERSTRUCTURE: N
(108) TYPE OF WEARING SURFACE AND DECK PROTECTION:	(60) SUBSTRUCTURE: N
A) TYPE OF SURFACE: ASPHALT	(61) STREAM CHANNEL AND CHANNEL PROTECTION: 7
B) TYPE MEMBRANE: NONE	(62) CULVERT CONDITION (IF APPLICABLE): 6
C) TYPE PROTECTION: EPOXY COATED REINFORCING	DESIGN LOAD AND WEIGHT POSTING
AGE AND SERVICE	(31) DESIGN LOADING: HS-20-44
(27) YEAR THE BRIDGE WAS BUILT: 1986	WEIGHT POSTING (2 AXLE VEHICLES): ALL LEGAL LOADS
(106) YEAR THE BRIDGE WAS REHABILITATED: N/A	WEIGHT POSTING (3 OR MORE AXLES): ALL LEGAL LOADS
(42a) SERVICE ON BRIDGE: HIGHWAY	(70) BRIDGE POSTING CODE: 5
(42b) UNDER BRIDGE: WATERWAY	(41) WT POSTING STATUS: OPEN
(28a) NUMBER OF LANES CARRIED BY BRIDGE: 2	APPRAISAL
(28b) NUMBER OF LANES UNDER THE BRIDGE: 0	(67) STRUCTURAL EVALUATION: 6
GEOMETRIC DATA	(68) DECK GEOMETRY: 6
(48) MAXIMUM SPAN LENGTH: 15.1 FT	(69) UNDERCLEARANCE RATING: N
(49) TOTAL BRIDGE LENGTH: 47.9 FT	(71) WATERWAY ADEQUACY: 7
(50a) LEFT SIDEWALK WIDTH: 0.0 FT	(72) APPROACH ROADWAY ALIGNMENT: 8
(50b) RIGHT SIDEWALK WIDTH: 0.0 FT	(36) TRAFFIC SAFETY FEATURES: 0000
(51) BRIDGE CURB TO CURB WIDTH: 31.2 FT	(113) SCOUR CONDITION RATING: 8
(52) BRIDGE OUT TO OUT WIDTH: 34.4 FT	RECOMMENDED IMPROVEMENTS
(32) APPROACH ROADWAY (W/ SHLDS) WIDTH: 34.1 FT	(75) TYPE OF WORK: NOT APPLICABLE
(33) BRIDGE MEDIAN: NO MEDIAN	(76) LENGTH OF BRIDGE IMPROVEMENT: N/A
(34) BRIDGE SKEW: 0 DEGREES	(94) BRIDGE IMPROVEMENT COST:
(35) BRIDGE FLARE: NO FLARE	(95) ROADWAY IMPROVEMENT COST:(96) TOTAL PROJECT COST:
(520) MIN VERTICAL CLEARANCE OVER RD: NO RESTRICTION	(97) YEAR OF IMPROVEMENT COST ESTIMATE:
(47) MIN HORIZONTAL CLEARANCE ON ROADWAY: 30.8 FT	
(54a) VERT UNDERCLR:NOT A HIGHWAY OR RAILROAD(54b) MIN VERTICAL UNDERCLEARANCE:NOT APPLICABLE	
(55a) HORZ UNDERCLR: NOT A HIGHWAY OR RAILROAD (55b) MIN HORZ UNDERCLR ON RIGHT: NOT APPLICABLE	(91) REGULAR INSPECTION FREQUENCY (MONTHS):24(93b) DATE OF LAST UNDERWATER INSP (MO/YR):N/A
(56) MIN HORZ UNDERCLR ON LEFT: NOT APPLICABLE	(92b) UNDERWATER INSP FREQUENCY (MONTHS):
	(93c) DATE OF SPECIAL INSPECTION (MO/YR): N/A
(38) NAV CONTROL: NO NAVIGATION CONTROL	(92c) SPECIAL INSP_FREQUENCY (MONTHS):
(39) NAVIGATION VERTICAL CLEARANCE: N/A	
(116) LIFT BRIDGE VERT CLEARANCE: N/A	PRODUCED PURSUANT TO PURLIC RECORDS REQUEST
(40) NAVIGATION HORZ CLEARANCE: N/A	PUBLIC RECORDS REQUEST This document is covered by 23 USC §409
	and its production pursuant to a public
PUBLICATION DATE	document records request does not

NATIONAL BRIDGE INVENTOR TENNESSEE INVENTORY AND APPRAIS	TN
BRIDGE ID NUMBER: 49SR0880029	COUNTY: LAUDERDALE
BRIDGE OWNER: STATE OF TENNESSEE	ROUTE: SR088
FIPS CODE: 00000	SPECIAL CASE: 0
ROAD NAME: HWY. 88	COUNTY SEQUENCE: 1
CROSSING: OVERFLOW	LOG MILE: 6.39
LOCATION: 3.2 MI.W OF PORTER GAP RD	SUFFICIENCY RATING: 90.8
IDENTIFICATION	CLASSIFICATION
(16a,b) LATITUDE: N 35.91875 DEGREES	(112) MEETS NBIS BRIDGE LENGTH: YES
(17a,b) LONGITUDE: W 89.55322 DEGREES	(104) NATIONAL HIGHWAY SYSTEM: NOT A NHS ROUTE
(98a) BORDER BRIDGE STATE CODE: N/A	(26) FUNCTIONAL CLASS: RURAL MAJOR COLLECTOR
(98b) PERCENT SHARE: N/A	(101) PARALLEL BRIDGE: NO PARALLEL BRIDGE
(99) BORDER BRIDGE NUMBER: NOT APPLICABLE	(102) TRAFFIC DIR: 2-WAY TRAFFIC
BRIDGE TYPE AND MATERIAL	(103) TEMPORARY BRIDGE: NOT APPLICABLE
(43a) MAIN SPAN MATERIAL: PRESTRESSED CONCRETE	(110) NATIONAL TRUCK ROUTE: NOT ON TRUCK NETWORK
(44a) APPR SPAN MATERIAL: NOT APPLICABLE	(37) HISTORICAL CLASS: HISTORICAL SIGNIFICANCE HAS NOT BEEN DETERMINED
(45) NUMBER OF MAIN SPANS: 2	CONDITION RATINGS
(46) NUMBER OF APPROACH SPANS: 0	(58) DECK: 7
(107) TYPE OF DECK: CONCRETE PRECAST PANELS	(59) SUPERSTRUCTURE: 6
(108) TYPE OF WEARING SURFACE AND DECK PROTECTION:	(60) SUBSTRUCTURE: 7
A) TYPE OF SURFACE: MONOLITHIC CONCRETE	(61) STREAM CHANNEL AND CHANNEL PROTECTION: 7
B) TYPE MEMBRANE: NONE	(62) CULVERT CONDITION (IF APPLICABLE): N
C) TYPE PROTECTION: EPOXY COATED REINFORCING	DESIGN LOAD AND WEIGHT POSTING
AGE AND SERVICE	(31) DESIGN LOADING: OTHER OR UNKNOWN
(27) YEAR THE BRIDGE WAS BUILT: 1986	WEIGHT POSTING (2 AXLE VEHICLES): ALL LEGAL LOADS
(106) YEAR THE BRIDGE WAS REHABILITATED: N/A	WEIGHT POSTING (3 OR MORE AXLES): ALL LEGAL LOADS
(42a) SERVICE ON BRIDGE: HIGHWAY	(70) BRIDGE POSTING CODE: 5
(42b) UNDER BRIDGE: WATERWAY	
(28a) NUMBER OF LANES CARRIED BY BRIDGE: 2	APPRAISAL
(28b) NUMBER OF LANES UNDER THE BRIDGE: 0	(67) STRUCTURAL EVALUATION: 6
GEOMETRIC DATA	(68) DECK GEOMETRY: 6 (69) UNDERCLEARANCE RATING: N
(48) MAXIMUM SPAN LENGTH: 32.2 FT	
(49) TOTAL BRIDGE LENGTH: 63.0 FT	(71) WATERWAY ADEQUACY: 8 (72) APPROACH ROADWAY ALIGNMENT: 8
(50a) LEFT SIDEWALK WIDTH: 0.0 FT	(36) TRAFFIC SAFETY FEATURES: 1000
(50b) RIGHT SIDEWALK WIDTH: 0.0 FT	(113) SCOUR CONDITION RATING: 5
(51) BRIDGE CURB TO CURB WIDTH: 29.9 FT	RECOMMENDED IMPROVEMENTS
(52) BRIDGE OUT TO OUT WIDTH: 32.2 FT	(75) TYPE OF WORK: NOT APPLICABLE
(32) APPROACH ROADWAY (W/ SHLDS) WIDTH: 34.1 FT	(76) LENGTH OF BRIDGE IMPROVEMENT: N/A
(33) BRIDGE MEDIAN: NO MEDIAN	(94) BRIDGE IMPROVEMENT COST:
(34) BRIDGE SKEW: 0 DEGREES	(95) ROADWAY IMPROVEMENT COST:
(35) BRIDGE FLARE: NO FLARE (520) MIN VERTICAL CLEARANCE OVER RD: NO RESTRICTION	(96) TOTAL PROJECT COST:
(47) MIN HORIZONTAL CLEARANCE OVER RD. NO RESTRICTION (47) MIN HORIZONTAL CLEARANCE ON ROADWAY: 29.9 FT	(97) YEAR OF IMPROVEMENT COST ESTIMATE:
(54a) VERT UNDERCLR: NOT A HIGHWAY OR RAILROAD	INSPECTION DATES
(54b) MIN VERTICAL UNDERCLEARANCE: NOT APPLICABLE	(90) DATE OF LAST REGULAR INSPECTION: 12/27/2019
(55a) HORZ UNDERCLR: NOT A HIGHWAY OR RAILROAD	(91) REGULAR INSPECTION FREQUENCY (MONTHS): 24
(55b) MIN HORZ UNDERCLR ON RIGHT: NOT APPLICABLE	(93b) DATE OF LAST UNDERWATER INSP (MO/YR): N/A
(56) MIN HORZ UNDERCLR ON LEFT: NOT APPLICABLE	(92b) UNDERWATER INSP FREQUENCY (MONTHS):
NAVIGATION DATA	(93c) DATE OF SPECIAL INSPECTION (MO/YR): N/A
(38) NAV CONTROL: NO NAVIGATION CONTROL	(92c) SPECIAL INSP FREQUENCY (MONTHS): N
(39) NAVIGATION VERTICAL CLEARANCE: N/A	PRODUCED PURSUANT TO
(116) LIFT BRIDGE VERT CLEARANCE: N/A	PUBLIC RECORDS REQUEST
(40) NAVIGATION HORZ CLEARANCE: N/A	This document is covered by 23 USC §409
PUBLICATION DATE	and its production pursuant to a public document records request does not

NATIONAL BRIDGE INVENTOR TENNESSEE INVENTORY AND APPRAIS	TN
BRIDGE ID NUMBER: 49SR0880031	COUNTY: LAUDERDALE
BRIDGE OWNER: STATE OF TENNESSEE	ROUTE: SR088
FIPS CODE: 00000	SPECIAL CASE: 0
ROAD NAME: HWY. 88	COUNTY SEQUENCE: 1
CROSSING: OVERFLOW	LOG MILE: 6.59
LOCATION: 3 MI.W OF PORTER GAP RD	SUFFICIENCY RATING: 90.8
IDENTIFICATION	CLASSIFICATION
(16a,b) LATITUDE: N 35.91853 DEGREES	(112) MEETS NBIS BRIDGE LENGTH: YES
(17a,b) LONGITUDE: W 89.54972 DEGREES	(104) NATIONAL HIGHWAY SYSTEM: NOT A NHS ROUTE
(98a) BORDER BRIDGE STATE CODE: N/A	(26) FUNCTIONAL CLASS: RURAL MAJOR COLLECTOR
(98b) PERCENT SHARE: N/A	(101) PARALLEL BRIDGE: NO PARALLEL BRIDGE
(99) BORDER BRIDGE NUMBER: NOT APPLICABLE	(102) TRAFFIC DIR: 2-WAY TRAFFIC
BRIDGE TYPE AND MATERIAL	(103) TEMPORARY BRIDGE: NOT APPLICABLE
(43a) MAIN SPAN MATERIAL: PRESTRESSED CONCRETE CONTINUOUS	(110) NATIONAL TRUCK ROUTE: NOT ON TRUCK NETWORK (37) HISTORICAL CLASS: HISTORICAL SIGNIFICANCE HAS NOT BEEN DETERMINED
(44a) APPR SPAN MATERIAL: NOT APPLICABLE	
(45) NUMBER OF MAIN SPANS: 3	(58) DECK: 6
(46) NUMBER OF APPROACH SPANS: 0	(59) SUPERSTRUCTURE: 6
(107) TYPE OF DECK: CONCRETE PRECAST PANELS	(60) SUBSTRUCTURE: 6
(108) TYPE OF WEARING SURFACE AND DECK PROTECTION: A) TYPE OF SURFACE: MONOLITHIC CONCRETE	(61) STREAM CHANNEL AND CHANNEL PROTECTION: 7
B) TYPE MEMBRANE: NONE	(62) CULVERT CONDITION (IF APPLICABLE):
C) TYPE PROTECTION: EPOXY COATED REINFORCING	DESIGN LOAD AND WEIGHT POSTING
AGE AND SERVICE	(31) DESIGN LOADING: HS-20-44
	WEIGHT POSTING (2 AXLE VEHICLES): ALL LEGAL LOADS
(27) YEAR THE BRIDGE WAS BUILT:1986(106) YEAR THE BRIDGE WAS REHABILITATED:N/A	WEIGHT POSTING (3 OR MORE AXLES): ALL LEGAL LOADS
(100) YEAR THE BRIDGE WAS REHABILITATED. N/A (42a) SERVICE ON BRIDGE: HIGHWAY	(70) BRIDGE POSTING CODE: 5
(42b) UNDER BRIDGE: WATERWAY	(41) WT POSTING STATUS: OPEN
(28a) NUMBER OF LANES CARRIED BY BRIDGE: 2	APPRAISAL
(28b) NUMBER OF LANES UNDER THE BRIDGE: 0	(67) STRUCTURAL EVALUATION: 6
GEOMETRIC DATA	(68) DECK GEOMETRY: 6
(48) MAXIMUM SPAN LENGTH: 32.2 FT	(69) UNDERCLEARANCE RATING: N
(49) TOTAL BRIDGE LENGTH: 94.2 FT	(71) WATERWAY ADEQUACY: 7
(50a) LEFT SIDEWALK WIDTH: 0.0 FT	(72) APPROACH ROADWAY ALIGNMENT: 8
(50b) RIGHT SIDEWALK WIDTH: 0.0 FT	(36) TRAFFIC SAFETY FEATURES: 1000
(51) BRIDGE CURB TO CURB WIDTH: 29.9 FT	(113) SCOUR CONDITION RATING: 4
(52) BRIDGE OUT TO OUT WIDTH: 32.2 FT	RECOMMENDED IMPROVEMENTS
(32) APPROACH ROADWAY (W/ SHLDS) WIDTH: 34.1 FT	(75) TYPE OF WORK: NOT APPLICABLE
(33) BRIDGE MEDIAN: NO MEDIAN	(76) LENGTH OF BRIDGE IMPROVEMENT: N/A
(34) BRIDGE SKEW: 0 DEGREES	(94) BRIDGE IMPROVEMENT COST:
(35) BRIDGE FLARE: NO FLARE	(95) ROADWAY IMPROVEMENT COST:(96) TOTAL PROJECT COST:
(520) MIN VERTICAL CLEARANCE OVER RD: NO RESTRICTION	(97) YEAR OF IMPROVEMENT COST ESTIMATE:
(47) MIN HORIZONTAL CLEARANCE ON ROADWAY: 29.9 FT	
(54a) VERT UNDERCLR:NOT A HIGHWAY OR RAILROAD(54b) MIN VERTICAL UNDERCLEARANCE:NOT APPLICABLE	(90) DATE OF LAST REGULAR INSPECTION: 12/19/2019
(55a) HORZ UNDERCLR: NOT A HIGHWAY OR RAILROAD	(91) REGULAR INSPECTION FREQUENCY (MONTHS): 24
(55b) MIN HORZ UNDERCLR ON RIGHT: NOT A PLICABLE	(93b) DATE OF LAST UNDERWATER INSP (MO/YR): 09/2015
(56) MIN HORZ UNDERCLR ON LEFT: NOT APPLICABLE	(92b) UNDERWATER INSP FREQUENCY (MONTHS): Y60
	(93c) DATE OF SPECIAL INSPECTION (MO/YR): N/A
(38) NAV CONTROL: NO NAVIGATION CONTROL	(92c) SPECIAL INSP FREQUENCY (MONTHS): N
(39) NAVIGATION VERTICAL CLEARANCE: N/A	
(116) LIFT BRIDGE VERT CLEARANCE: N/A	PRODUCED PURSUANT TO PUBLIC RECORDS REQUEST
(40) NAVIGATION HORZ CLEARANCE: N/A	This document is covered by 23 USC §409
PUBLICATION DATE	and its production pursuant to a public document records request does not

20

NATIONAL BRIDGE INVENTOR TENNESSEE INVENTORY AND APPRAIS	TN
BRIDGE ID NUMBER: 49SR0880033	COUNTY: LAUDERDALE
BRIDGE OWNER: STATE OF TENNESSEE	ROUTE: SR088
FIPS CODE: 00000	SPECIAL CASE: 0
ROAD NAME: HWY. 88	COUNTY SEQUENCE: 1
CROSSING: OVERFLOW	LOG MILE: 6.85
LOCATION: 2.7 MI.W OF PORTER GAP RD	SUFFICIENCY RATING: 83.6
	CLASSIFICATION
(16a,b) LATITUDE: N 35.91831 DEGREES	(112) MEETS NBIS BRIDGE LENGTH: YES
(17a,b) LONGITUDE: W 89.54511 DEGREES	(104) NATIONAL HIGHWAY SYSTEM: NOT A NHS ROUTE
(98a) BORDER BRIDGE STATE CODE: N/A	(26) FUNCTIONAL CLASS: RURAL MAJOR COLLECTOR
(98b) PERCENT SHARE: N/A	(101) PARALLEL BRIDGE: NO PARALLEL BRIDGE
(99) BORDER BRIDGE NUMBER: NOT APPLICABLE	(102) TRAFFIC DIR: 2-WAY TRAFFIC
BRIDGE TYPE AND MATERIAL	(103) TEMPORARY BRIDGE: NOT APPLICABLE
(43a) MAIN SPAN MATERIAL: CONCRETE CONTINUOUS (44a) APPR SPAN MATERIAL: NOT APPLICABLE	(110) NATIONAL TRUCK ROUTE: NOT ON TRUCK NETWORK (37) HISTORICAL CLASS: HISTORICAL SIGNIFICANCE HAS NOT BEEN DETERMINED
(45) NUMBER OF MAIN SPANS: 3	CONDITION RATINGS
(46) NUMBER OF APPROACH SPANS: 0	(58) DECK: N
(107) TYPE OF DECK: CONCRETE PRECAST PANELS	(59) SUPERSTRUCTURE: N
(108) TYPE OF WEARING SURFACE AND DECK PROTECTION:	(60) SUBSTRUCTURE: N
A) TYPE OF SURFACE: ASPHALT	(61) STREAM CHANNEL AND CHANNEL PROTECTION: 7
B) TYPE MEMBRANE: NONE	(62) CULVERT CONDITION (IF APPLICABLE): 5
C) TYPE PROTECTION: EPOXY COATED REINFORCING	DESIGN LOAD AND WEIGHT POSTING
AGE AND SERVICE	(31) DESIGN LOADING: H-10-44
(27) YEAR THE BRIDGE WAS BUILT: 1986	WEIGHT POSTING (2 AXLE VEHICLES): ALL LEGAL LOADS
(106) YEAR THE BRIDGE WAS REHABILITATED: N/A	WEIGHT POSTING (3 OR MORE AXLES): ALL LEGAL LOADS
(42a) SERVICE ON BRIDGE: HIGHWAY	(70) BRIDGE POSTING CODE: 5
(42b) UNDER BRIDGE: WATERWAY	(41) WT POSTING STATUS: OPEN
(28a) NUMBER OF LANES CARRIED BY BRIDGE: 2	APPRAISAL
(28b) NUMBER OF LANES UNDER THE BRIDGE: 0	(67) STRUCTURAL EVALUATION: 5
GEOMETRIC DATA	(68) DECK GEOMETRY: 6
(48) MAXIMUM SPAN LENGTH: 15.1 FT	(69) UNDERCLEARANCE RATING: N
(49) TOTAL BRIDGE LENGTH: 47.9 FT	(71) WATERWAY ADEQUACY: 8
(50a) LEFT SIDEWALK WIDTH: 0.0 FT	(72) APPROACH ROADWAY ALIGNMENT: 8
(50b) RIGHT SIDEWALK WIDTH: 0.0 FT	(36) TRAFFIC SAFETY FEATURES: 0000 (113) SCOUR CONDITION RATING: 8
(51) BRIDGE CURB TO CURB WIDTH: 30.8 FT	
(52) BRIDGE OUT TO OUT WIDTH: 34.4 FT	
(32) APPROACH ROADWAY (W/ SHLDS) WIDTH: 36.1 FT	(75) TYPE OF WORK: NOT APPLICABLE
(33) BRIDGE MEDIAN: NO MEDIAN	(76)LENGTH OF BRIDGE IMPROVEMENT:N/A(94)BRIDGE IMPROVEMENT COST:
(34) BRIDGE SKEW: 0 DEGREES	(95) ROADWAY IMPROVEMENT COST:
(35) BRIDGE FLARE: NO FLARE	(96) TOTAL PROJECT COST:
(520) MIN VERTICAL CLEARANCE OVER RD: NO RESTRICTION (47) MIN HORIZONTAL CLEARANCE ON ROADWAY: 30.8 FT	(97) YEAR OF IMPROVEMENT COST ESTIMATE:
(47) MIN HORIZONTAL CLEARANCE ON ROADWAY: 30.8 FT (54a) VERT UNDERCLR: NOT A HIGHWAY OR RAILROAD	INSPECTION DATES
(54b) MIN VERTICAL UNDERCLEARANCE: NOT APPLICABLE	(90) DATE OF LAST REGULAR INSPECTION: 12/19/2019
(55a) HORZ UNDERCLR: NOT A HIGHWAY OR RAILROAD	(91) REGULAR INSPECTION FREQUENCY (MONTHS): 24
(55b) MIN HORZ UNDERCLR ON RIGHT: NOT APPLICABLE	(93b) DATE OF LAST UNDERWATER INSP (MO/YR): N/A
(56) MIN HORZ UNDERCLR ON LEFT: NOT APPLICABLE	(92b) UNDERWATER INSP FREQUENCY (MONTHS):
	(93c) DATE OF SPECIAL INSPECTION (MO/YR): N/A
(38) NAV CONTROL: NO NAVIGATION CONTROL	(92c) SPECIAL INSP FREQUENCY (MONTHS): N
(39) NAVIGATION VERTICAL CLEARANCE: N/A	α α α α α α α α α α α α α α α α α α α
(116) LIFT BRIDGE VERT CLEARANCE: N/A	PRODUCED PURSUANT TO PUBLIC RECORDS REQUEST
(40) NAVIGATION HORZ CLEARANCE: N/A	This document is covered by 23 USC §409
PUBLICATION DATE	and its production pursuant to a public document records request does not

NATIONAL BRIDGE INVENTOR TENNESSEE INVENTORY AND APPRAIS	TN
BRIDGE ID NUMBER: 49SR0880035	COUNTY: LAUDERDALE
BRIDGE OWNER: STATE OF TENNESSEE	ROUTE: SR088
FIPS CODE: 00000	SPECIAL CASE: 0
ROAD NAME: HWY. 88	COUNTY SEQUENCE: 1
CROSSING: OVERFLOW	LOG MILE: 7.27
LOCATION: 2.3 MI.W OF PORTER GAP RD	SUFFICIENCY RATING: 89.7
IDENTIFICATION	
(16a,b) LATITUDE: N 35.91800 DEGREES	(112) MEETS NBIS BRIDGE LENGTH: YES
(17a,b) LONGITUDE: W 89.53767 DEGREES	(104) NATIONAL HIGHWAY SYSTEM: NOT A NHS ROUTE
(98a) BORDER BRIDGE STATE CODE: N/A	(26) FUNCTIONAL CLASS: RURAL MAJOR COLLECTOR
(98b) PERCENT SHARE: N/A	(101) PARALLEL BRIDGE: NO PARALLEL BRIDGE
(99) BORDER BRIDGE NUMBER: NOT APPLICABLE	(102) TRAFFIC DIR: 2-WAY TRAFFIC
	(103) TEMPORARY BRIDGE: NOT APPLICABLE
BRIDGE TYPE AND MATERIAL	(110) NATIONAL TRUCK ROUTE: NOT ON TRUCK NETWORK
(43a) MAIN SPAN MATERIAL: PRESTRESSED CONCRETE	(37) HISTORICAL CLASS: HISTORICAL SIGNIFICANCE HAS
CONTINUOUS (44a) APPR SPAN MATERIAL: NOT APPLICABLE	NOT BEEN DETERMINED
(45) NUMBER OF MAIN SPANS: 4	CONDITION RATINGS
(46) NUMBER OF APPROACH SPANS: 0	(58) DECK: 5
(107) TYPE OF DECK: CONCRETE PRECAST PANELS	(59) SUPERSTRUCTURE: 7
(108) TYPE OF WEARING SURFACE AND DECK PROTECTION:	(60) SUBSTRUCTURE: 7
A) TYPE OF SURFACE: MONOLITHIC CONCRETE	(61) STREAM CHANNEL AND CHANNEL PROTECTION: 6
B) TYPE MEMBRANE: NONE	(62) CULVERT CONDITION (IF APPLICABLE): N
C) TYPE PROTECTION: EPOXY COATED REINFORCING	DESIGN LOAD AND WEIGHT POSTING
AGE AND SERVICE	(31) DESIGN LOADING: HS-20-44
(27) YEAR THE BRIDGE WAS BUILT: 1986	WEIGHT POSTING (2 AXLE VEHICLES): ALL LEGAL LOADS
(106) YEAR THE BRIDGE WAS REHABILITATED: N/A	WEIGHT POSTING (3 OR MORE AXLES): ALL LEGAL LOADS
(42a) SERVICE ON BRIDGE: HIGHWAY	(70) BRIDGE POSTING CODE: 5
(42b) UNDER BRIDGE: WATERWAY	(41) WT POSTING STATUS: OPEN
(28a) NUMBER OF LANES CARRIED BY BRIDGE: 2	APPRAISAL
(28b) NUMBER OF LANES UNDER THE BRIDGE: 0	(67) STRUCTURAL EVALUATION: 7
GEOMETRIC DATA	(68) DECK GEOMETRY: 6
(48) MAXIMUM SPAN LENGTH: 39.0 FT	(69) UNDERCLEARANCE RATING: N
(49) TOTAL BRIDGE LENGTH: 153.9 FT	(71) WATERWAY ADEQUACY: 8
(50a) LEFT SIDEWALK WIDTH: 0.0 FT	(72) APPROACH ROADWAY ALIGNMENT: 8
(50b) RIGHT SIDEWALK WIDTH: 0.0 FT	(36) TRAFFIC SAFETY FEATURES: 1000
(51) BRIDGE CURB TO CURB WIDTH: 29.9 FT	(113) SCOUR CONDITION RATING: 5
(52) BRIDGE OUT TO OUT WIDTH: 32.2 FT	RECOMMENDED IMPROVEMENTS
(32) APPROACH ROADWAY (W/ SHLDS) WIDTH: 36.1 FT	(75) TYPE OF WORK: NOT APPLICABLE
(33) BRIDGE MEDIAN: NO MEDIAN	(76) LENGTH OF BRIDGE IMPROVEMENT: N/A
(34) BRIDGE SKEW: 0 DEGREES	(94) BRIDGE IMPROVEMENT COST:
(35) BRIDGE FLARE: NO FLARE	(95) ROADWAY IMPROVEMENT COST:
(520) MIN VERTICAL CLEARANCE OVER RD: NO RESTRICTION	(96) TOTAL PROJECT COST:
(47) MIN HORIZONTAL CLEARANCE ON ROADWAY: 29.9 FT	(97) YEAR OF IMPROVEMENT COST ESTIMATE:
(54a) VERT UNDERCLR: NOT A HIGHWAY OR RAILROAD	INSPECTION DATES
(54b) MIN VERTICAL UNDERCLEARANCE: NOT APPLICABLE	(90) DATE OF LAST REGULAR INSPECTION: 2/6/2020
(55a) HORZ UNDERCLR: NOT A HIGHWAY OR RAILROAD	(91) REGULAR INSPECTION FREQUENCY (MONTHS): 24
(55b) MIN HORZ UNDERCLR ON RIGHT: NOT APPLICABLE	(93b) DATE OF LAST UNDERWATER INSP (MO/YR): 10/2019
(56) MIN HORZ UNDERCLR ON LEFT: NOT APPLICABLE	(92b) UNDERWATER INSP FREQUENCY (MONTHS): Y60
NAVIGATION DATA	(93c) DATE OF SPECIAL INSPECTION (MO/YR): N/A
(38) NAV CONTROL: NO NAVIGATION CONTROL	(92c) SPECIAL INSP FREQUENCY (MONTHS): N
(39) NAVIGATION VERTICAL CLEARANCE: N/A	BDODLICED DUBGUANT TO
(116) LIFT BRIDGE VERT CLEARANCE: N/A	PRODUCED PURSUANT TO PUBLIC RECORDS REQUEST
(40) NAVIGATION HORZ CLEARANCE: N/A	This document is covered by 23 USC \$409
PUBLICATION DATE	and its production pursuant to a public
19-Mar-20	document records request does not

waive the provisions of §409

NATIONAL BRIDGE INVENTOR TENNESSEE INVENTORY AND APPRAIS	TN
BRIDGE ID NUMBER: 49SR0880037	COUNTY: LAUDERDALE
BRIDGE OWNER: STATE OF TENNESSEE	ROUTE: SR088
FIPS CODE: 00000	SPECIAL CASE: 0
ROAD NAME: HWY. 88	COUNTY SEQUENCE: 1
CROSSING: OVERFLOW	LOG MILE: 7.40
LOCATION: 2.1 MI.W OF PORTER GAP RD	SUFFICIENCY RATING: 83.6
IDENTIFICATION	CLASSIFICATION
(16a,b) LATITUDE: N 35.91783 DEGREES	(112) MEETS NBIS BRIDGE LENGTH: YES
(17a,b) LONGITUDE: W 89.53533 DEGREES	(104) NATIONAL HIGHWAY SYSTEM: NOT A NHS ROUTE
(98a) BORDER BRIDGE STATE CODE: N/A	(26) FUNCTIONAL CLASS: RURAL MAJOR COLLECTOR
(98b) PERCENT SHARE: N/A	(101) PARALLEL BRIDGE: NO PARALLEL BRIDGE
(99) BORDER BRIDGE NUMBER: NOT APPLICABLE	(102) TRAFFIC DIR: 2-WAY TRAFFIC
BRIDGE TYPE AND MATERIAL	(103) TEMPORARY BRIDGE: NOT APPLICABLE
(43a) MAIN SPAN MATERIAL: CONCRETE CONTINUOUS (44a) APPR SPAN MATERIAL: NOT APPLICABLE	 (110) NATIONAL TRUCK ROUTE: NOT ON TRUCK NETWORK (37) HISTORICAL CLASS: HISTORICAL SIGNIFICANCE HAS NOT BEEN DETERMINED
(45) NUMBER OF MAIN SPANS: 3	CONDITION RATINGS
(46) NUMBER OF APPROACH SPANS: 0	(58) DECK: N
(107) TYPE OF DECK: CONCRETE PRECAST PANELS	(59) SUPERSTRUCTURE: N
(108) TYPE OF WEARING SURFACE AND DECK PROTECTION:	(60) SUBSTRUCTURE: N
A) TYPE OF SURFACE: ASPHALT	(61) STREAM CHANNEL AND CHANNEL PROTECTION: 7
B) TYPE MEMBRANE: NONE	(62) CULVERT CONDITION (IF APPLICABLE): 5
C) TYPE PROTECTION: EPOXY COATED REINFORCING	DESIGN LOAD AND WEIGHT POSTING
AGE AND SERVICE	(31) DESIGN LOADING: HS-20-44
(27) YEAR THE BRIDGE WAS BUILT: 1986	WEIGHT POSTING (2 AXLE VEHICLES): ALL LEGAL LOADS
(106) YEAR THE BRIDGE WAS REHABILITATED: N/A	WEIGHT POSTING (3 OR MORE AXLES): ALL LEGAL LOADS
(42a) SERVICE ON BRIDGE: HIGHWAY	(70) BRIDGE POSTING CODE: 5
(42b) UNDER BRIDGE: WATERWAY	(41) WT POSTING STATUS: OPEN
(28a) NUMBER OF LANES CARRIED BY BRIDGE: 2	APPRAISAL
(28b) NUMBER OF LANES UNDER THE BRIDGE: 0	(67) STRUCTURAL EVALUATION: 5
GEOMETRIC DATA	(68) DECK GEOMETRY: 6
(48) MAXIMUM SPAN LENGTH: 15.1 FT	(69) UNDERCLEARANCE RATING: N
(49) TOTAL BRIDGE LENGTH: 47.9 FT	(71) WATERWAY ADEQUACY: 8
(50a) LEFT SIDEWALK WIDTH: 0.0 FT	(72) APPROACH ROADWAY ALIGNMENT: 8
(50b) RIGHT SIDEWALK WIDTH: 0.0 FT	(36) TRAFFIC SAFETY FEATURES: 0000
(51) BRIDGE CURB TO CURB WIDTH: 31.2 FT	(113) SCOUR CONDITION RATING: 5
(52) BRIDGE OUT TO OUT WIDTH: 34.4 FT	RECOMMENDED IMPROVEMENTS
(32) APPROACH ROADWAY (W/ SHLDS) WIDTH: 36.1 FT	(75) TYPE OF WORK: NOT APPLICABLE
(33) BRIDGE MEDIAN: NO MEDIAN	(76) LENGTH OF BRIDGE IMPROVEMENT: N/A
(34) BRIDGE SKEW: 0 DEGREES	(94) BRIDGE IMPROVEMENT COST:
(35) BRIDGE FLARE: NO FLARE	(95) ROADWAY IMPROVEMENT COST: (96) TOTAL PROJECT COST:
(520) MIN VERTICAL CLEARANCE OVER RD: NO RESTRICTION	(97) YEAR OF IMPROVEMENT COST ESTIMATE:
(47) MIN HORIZONTAL CLEARANCE ON ROADWAY: 30.8 FT	
(54a) VERT UNDERCLR: NOT A HIGHWAY OR RAILROAD	
(54b) MIN VERTICAL UNDERCLEARANCE: NOT APPLICABLE	(90) DATE OF LAST REGULAR INSPECTION: 12/27/2019
(55a) HORZ UNDERCLR:NOT A HIGHWAY OR RAILROAD(55b) MIN HORZ UNDERCLR ON RIGHT:NOT APPLICABLE	(91) REGULAR INSPECTION FREQUENCY (MONTHS):24(93b) DATE OF LAST UNDERWATER INSP (MO/YR):N/A
(56) MIN HORZ UNDERCLR ON KIGHT. NOT APPLICABLE	(92b) UNDERWATER INSP FREQUENCY (MONTHS):
	(93c) DATE OF SPECIAL INSPECTION (MO/YR): N/A
(38) NAV CONTROL: NO NAVIGATION CONTROL	(92c) SPECIAL INSP_FREQUENCY (MONTHS):
(39) NAVIGATION VERTICAL CLEARANCE: N/A	
(116) LIFT BRIDGE VERT CLEARANCE: N/A	PRODUCED PURSUANT TO
(40) NAVIGATION HORZ CLEARANCE: N/A	PUBLIC RECORDS REQUEST This document is covered by 23 USC §409
	and its production pursuant to a public
PUBLICATION DATE	document records request does not

NATIONAL BRIDGE INVENTOR TENNESSEE INVENTORY AND APPRAIS	TN
BRIDGE ID NUMBER: 49SR0880039	COUNTY: LAUDERDALE
BRIDGE OWNER: STATE OF TENNESSEE	ROUTE: SR088
FIPS CODE: 00000	SPECIAL CASE: 0
ROAD NAME: HWY. 88	COUNTY SEQUENCE: 1
CROSSING: OVERFLOW	LOG MILE: 7.94
LOCATION: 1.6 MI.W OF PORTER GAP RD	SUFFICIENCY RATING: 95.9
IDENTIFICATION	CLASSIFICATION
(16a,b) LATITUDE: N 35.91739 DEGREES	(112) MEETS NBIS BRIDGE LENGTH: YES
(17a,b) LONGITUDE: W 89.52567 DEGREES	(104) NATIONAL HIGHWAY SYSTEM: NOT A NHS ROUTE
(98a) BORDER BRIDGE STATE CODE: N/A	(26) FUNCTIONAL CLASS: RURAL MAJOR COLLECTOR
(98b) PERCENT SHARE: N/A	(101) PARALLEL BRIDGE: NO PARALLEL BRIDGE
(99) BORDER BRIDGE NUMBER: NOT APPLICABLE	(102) TRAFFIC DIR: 2-WAY TRAFFIC
BRIDGE TYPE AND MATERIAL	(103) TEMPORARY BRIDGE: NOT APPLICABLE
(43a) MAIN SPAN MATERIAL: CONCRETE CONTINUOUS (44a) APPR SPAN MATERIAL: NOT APPLICABLE	 (110) NATIONAL TRUCK ROUTE: NOT ON TRUCK NETWORK (37) HISTORICAL CLASS: HISTORICAL SIGNIFICANCE HAS NOT BEEN DETERMINED
(45) NUMBER OF MAIN SPANS: 3	CONDITION RATINGS
(46) NUMBER OF APPROACH SPANS: 0	(58) DECK: N
(107) TYPE OF DECK: CONCRETE PRECAST PANELS	(59) SUPERSTRUCTURE: N
(108) TYPE OF WEARING SURFACE AND DECK PROTECTION:	(60) SUBSTRUCTURE: N
A) TYPE OF SURFACE: ASPHALT	(61) STREAM CHANNEL AND CHANNEL PROTECTION: 7
B) TYPE MEMBRANE: NONE	(62) CULVERT CONDITION (IF APPLICABLE): 6
C) TYPE PROTECTION: EPOXY COATED REINFORCING	DESIGN LOAD AND WEIGHT POSTING
AGE AND SERVICE	(31) DESIGN LOADING: HS-20-44
(27) YEAR THE BRIDGE WAS BUILT: 1986	WEIGHT POSTING (2 AXLE VEHICLES): ALL LEGAL LOADS
(106) YEAR THE BRIDGE WAS REHABILITATED: N/A	WEIGHT POSTING (3 OR MORE AXLES): ALL LEGAL LOADS
(42a) SERVICE ON BRIDGE: HIGHWAY	(70) BRIDGE POSTING CODE: 5
(42b) UNDER BRIDGE: WATERWAY	(41) WT POSTING STATUS: OPEN
(28a) NUMBER OF LANES CARRIED BY BRIDGE: 2	
(28b) NUMBER OF LANES UNDER THE BRIDGE: 0	(67) STRUCTURAL EVALUATION: 6
GEOMETRIC DATA	(68) DECK GEOMETRY: 6 (69) UNDERCLEARANCE RATING: N
(48) MAXIMUM SPAN LENGTH: 15.1 FT	(71) WATERWAY ADEQUACY: 8
(49) TOTAL BRIDGE LENGTH: 47.9 FT	(72) APPROACH ROADWAY ALIGNMENT: 8
(50a) LEFT SIDEWALK WIDTH: 0.0 FT	(36) TRAFFIC SAFETY FEATURES: 0001
(50b) RIGHT SIDEWALK WIDTH: 0.0 FT	(113) SCOUR CONDITION RATING: 8
(51) BRIDGE CURB TO CURB WIDTH: 31.2 FT	RECOMMENDED IMPROVEMENTS
(52) BRIDGE OUT TO OUT WIDTH: 34.4 FT	(75) TYPE OF WORK: NOT APPLICABLE
(32) APPROACH ROADWAY (W/ SHLDS) WIDTH: 32.2 FT	(76) LENGTH OF BRIDGE IMPROVEMENT: N/A
(33) BRIDGE MEDIAN:NO MEDIAN(34) BRIDGE SKEW:0 DEGREES	(94) BRIDGE IMPROVEMENT COST:
(35) BRIDGE FLARE: NO FLARE	(95) ROADWAY IMPROVEMENT COST:
(520) MIN VERTICAL CLEARANCE OVER RD: NO RESTRICTION	(96) TOTAL PROJECT COST:
(47) MIN HORIZONTAL CLEARANCE ON ROADWAY: 30.8 FT	(97) YEAR OF IMPROVEMENT COST ESTIMATE:
(54a) VERT UNDERCLR: NOT A HIGHWAY OR RAILROAD	INSPECTION DATES
(54b) MIN VERTICAL UNDERCLEARANCE: NOT APPLICABLE	(90) DATE OF LAST REGULAR INSPECTION: 12/27/2019
(55a) HORZ UNDERCLR: NOT A HIGHWAY OR RAILROAD	(91) REGULAR INSPECTION FREQUENCY (MONTHS): 24
(55b) MIN HORZ UNDERCLR ON RIGHT: NOT APPLICABLE	(93b) DATE OF LAST UNDERWATER INSP (MO/YR): N/A
(56) MIN HORZ UNDERCLR ON LEFT: NOT APPLICABLE	(92b) UNDERWATER INSP FREQUENCY (MONTHS):
NAVIGATION DATA	(93c) DATE OF SPECIAL INSPECTION (MO/YR): N/A
(38) NAV CONTROL: NO NAVIGATION CONTROL	(92c) SPECIAL INSP FREQUENCY (MONTHS): N
(39) NAVIGATION VERTICAL CLEARANCE: N/A	PRODUCED PURSUANT TO
(116) LIFT BRIDGE VERT CLEARANCE: N/A	PUBLIC RECORDS REQUEST
(40) NAVIGATION HORZ CLEARANCE: N/A	This document is covered by 23 USC §409
PUBLICATION DATE	and its production pursuant to a public document records request does not

NATIONAL BRIDGE INVENTOR TENNESSEE INVENTORY AND APPRAIS	TN
BRIDGE ID NUMBER: 49SR0880041	COUNTY: LAUDERDALE
BRIDGE OWNER: STATE OF TENNESSEE	ROUTE: SR088
FIPS CODE: 00000	SPECIAL CASE: 0
ROAD NAME: HWY. 88	COUNTY SEQUENCE: 1
CROSSING: OVERFLOW	LOG MILE: 8.37
LOCATION: 1.2 MI.W OF PORTER GAP RD	SUFFICIENCY RATING: 90.8
IDENTIFICATION	CLASSIFICATION
(16a,b) LATITUDE: N 35.91706 DEGREES	(112) MEETS NBIS BRIDGE LENGTH: YES
(17a,b) LONGITUDE: W 89.51814 DEGREES	(104) NATIONAL HIGHWAY SYSTEM: NOT A NHS ROUTE
(98a) BORDER BRIDGE STATE CODE: N/A	(26) FUNCTIONAL CLASS: RURAL MAJOR COLLECTOR
(98b) PERCENT SHARE: N/A	(101) PARALLEL BRIDGE: NO PARALLEL BRIDGE
(99) BORDER BRIDGE NUMBER: NOT APPLICABLE	(102) TRAFFIC DIR: 2-WAY TRAFFIC
BRIDGE TYPE AND MATERIAL	(103) TEMPORARY BRIDGE: NOT APPLICABLE
(43a) MAIN SPAN MATERIAL: PRESTRESSED CONCRETE CONTINUOUS	(110) NATIONAL TRUCK ROUTE: NOT ON TRUCK NETWORK (37) HISTORICAL CLASS: HISTORICAL SIGNIFICANCE HAS NOT BEEN DETERMINED
(44a) APPR SPAN MATERIAL: NOT APPLICABLE	
(45) NUMBER OF MAIN SPANS:3(46) NUMBER OF APPROACH SPANS:0	(58) DECK: 7
	(59) SUPERSTRUCTURE: 7
(107) TYPE OF DECK:CONCRETE PRECAST PANELS(108) TYPE OF WEARING SURFACE AND DECK PROTECTION:	(60) SUBSTRUCTURE: 7
A) TYPE OF SURFACE: MONOLITHIC CONCRETE	(61) STREAM CHANNEL AND CHANNEL PROTECTION: 6
B) TYPE MEMBRANE: NONE	(62) CULVERT CONDITION (IF APPLICABLE):
C) TYPE PROTECTION: EPOXY COATED REINFORCING	DESIGN LOAD AND WEIGHT POSTING
	(31) DESIGN LOADING: HS-20-44
	WEIGHT POSTING (2 AXLE VEHICLES): ALL LEGAL LOADS
(27) YEAR THE BRIDGE WAS BUILT:1986(106) YEAR THE BRIDGE WAS REHABILITATED:N/A	WEIGHT POSTING (3 OR MORE AXLES): ALL LEGAL LOADS
(100) YEAR THE BRIDGE WAS REHABILITATED. N/A (42a) SERVICE ON BRIDGE: HIGHWAY	(70) BRIDGE POSTING CODE: 5
(42b) UNDER BRIDGE: WATERWAY	(41) WT POSTING STATUS: OPEN
(28a) NUMBER OF LANES CARRIED BY BRIDGE: 2	APPRAISAL
(28b) NUMBER OF LANES UNDER THE BRIDGE: 0	(67) STRUCTURAL EVALUATION: 7
GEOMETRIC DATA	(68) DECK GEOMETRY: 6
(48) MAXIMUM SPAN LENGTH: 30.8 FT	(69) UNDERCLEARANCE RATING: N
(49) TOTAL BRIDGE LENGTH: 92.8 FT	(71) WATERWAY ADEQUACY: 8
(50a) LEFT SIDEWALK WIDTH: 0.0 FT	(72) APPROACH ROADWAY ALIGNMENT: 8
(50b) RIGHT SIDEWALK WIDTH: 0.0 FT	(36) TRAFFIC SAFETY FEATURES: 1000
(51) BRIDGE CURB TO CURB WIDTH: 29.9 FT	(113) SCOUR CONDITION RATING: 4
(52) BRIDGE OUT TO OUT WIDTH: 32.2 FT	RECOMMENDED IMPROVEMENTS
(32) APPROACH ROADWAY (W/ SHLDS) WIDTH: 32.2 FT	(75) TYPE OF WORK: NOT APPLICABLE
(33) BRIDGE MEDIAN: NO MEDIAN	(76) LENGTH OF BRIDGE IMPROVEMENT: N/A
(34) BRIDGE SKEW: 0 DEGREES	(94) BRIDGE IMPROVEMENT COST:
(35) BRIDGE FLARE: NO FLARE	(95) ROADWAY IMPROVEMENT COST:(96) TOTAL PROJECT COST:
(520) MIN VERTICAL CLEARANCE OVER RD: NO RESTRICTION	(97) YEAR OF IMPROVEMENT COST ESTIMATE:
(47) MIN HORIZONTAL CLEARANCE ON ROADWAY: 29.9 FT	
(54a) VERT UNDERCLR: NOT A HIGHWAY OR RAILROAD (54b) MIN VERTICAL UNDERCLEARANCE: NOT APPLICABLE	(90) DATE OF LAST REGULAR INSPECTION: 2/6/2020
(55a) HORZ UNDERCLR: NOT A HIGHWAY OR RAILROAD	(91) REGULAR INSPECTION FREQUENCY (MONTHS): 24
(55b) MIN HORZ UNDERCLR ON RIGHT: NOT A PLICABLE	(93b) DATE OF LAST UNDERWATER INSP (MO/YR): 10/2019
(56) MIN HORZ UNDERCLR ON LEFT: NOT APPLICABLE	(92b) UNDERWATER INSP FREQUENCY (MONTHS): Y60
	(93c) DATE OF SPECIAL INSPECTION (MO/YR): N/A
(38) NAV CONTROL: NO NAVIGATION CONTROL	(92c) SPECIAL INSP FREQUENCY (MONTHS): N
(39) NAVIGATION VERTICAL CLEARANCE: N/A	DDADIAED DUDAUANT TA
(116) LIFT BRIDGE VERT CLEARANCE: N/A	PRODUCED PURSUANT TO PUBLIC RECORDS REQUEST
(40) NAVIGATION HORZ CLEARANCE: N/A	This document is covered by 23 USC §409
PUBLICATION DATE	and its production pursuant to a public document records request does not

NATIONAL BRIDGE INVENTOR TENNESSEE INVENTORY AND APPRAIS	TN
BRIDGE ID NUMBER: 49SR0880043	COUNTY: LAUDERDALE
BRIDGE OWNER: STATE OF TENNESSEE	ROUTE: SR088
FIPS CODE: 00000	SPECIAL CASE: 0
ROAD NAME: HWY. 88	
CROSSING: OVERFLOW Location: .8 Mi.West of Porter Gap	LOG MILE: 8.75 SUFFICIENCY RATING: 94.9
(16a,b) LATITUDE: N 35.91669 DEGREES	(112) MEETS NBIS BRIDGE LENGTH: YES
(17a,b) LONGITUDE: W 89.51142 DEGREES (98a) BORDER BRIDGE STATE CODE: N/A	(104) NATIONAL HIGHWAY SYSTEM:NOT A NHS ROUTE(26) FUNCTIONAL CLASS:RURAL MAJOR COLLECTOR
(98b) PERCENT SHARE: N/A	(101) PARALLEL BRIDGE: NO PARALLEL BRIDGE
(99) BORDER BRIDGE NUMBER: NOT APPLICABLE	(102) TRAFFIC DIR: 2-WAY TRAFFIC
BRIDGE TYPE AND MATERIAL	(103) TEMPORARY BRIDGE: NOT APPLICABLE
-	(110) NATIONAL TRUCK ROUTE: NOT ON TRUCK NETWORK
(43a) MAIN SPAN MATERIAL: CONCRETE CONTINUOUS (44a) APPR SPAN MATERIAL: NOT APPLICABLE	(37) HISTORICAL CLASS: HISTORICAL SIGNIFICANCE HAS NOT BEEN DETERMINED
(45) NUMBER OF MAIN SPANS: 3	CONDITION RATINGS
(46) NUMBER OF APPROACH SPANS: 0	(58) DECK: N
(107) TYPE OF DECK: CONCRETE PRECAST PANELS	(59) SUPERSTRUCTURE: N
(108) TYPE OF WEARING SURFACE AND DECK PROTECTION:	(60) SUBSTRUCTURE: N (61) STREAM CHANNEL AND CHANNEL PROTECTION: 7
A) TYPE OF SURFACE: ASPHALT	(61) STREAM CHANNEL AND CHANNEL PROTECTION. 7 (62) CULVERT CONDITION (IF APPLICABLE): 6
B) TYPE MEMBRANE: NONE	DESIGN LOAD AND WEIGHT POSTING
C) TYPE PROTECTION: EPOXY COATED REINFORCING	(31) DESIGN LOADING: HS-20-44
AGE AND SERVICE	WEIGHT POSTING (2 AXLE VEHICLES): ALL LEGAL LOADS
(27) YEAR THE BRIDGE WAS BUILT: 1985	WEIGHT POSTING (2 / VLE VEHICLES): ALL LEGAL LOADS
(106) YEAR THE BRIDGE WAS REHABILITATED: N/A	(70) BRIDGE POSTING CODE: 5
(42a) SERVICE ON BRIDGE: HIGHWAY	(41) WT POSTING STATUS: OPEN
(42b) UNDER BRIDGE: WATERWAY (28a) NUMBER OF LANES CARRIED BY BRIDGE: 2	APPRAISAL
(28b) NUMBER OF LANES UNDER THE BRIDGE: 0	(67) STRUCTURAL EVALUATION: 6
GEOMETRIC DATA	(68) DECK GEOMETRY: 6
(48) MAXIMUM SPAN LENGTH: 12.1 FT	(69) UNDERCLEARANCE RATING: N
(49) TOTAL BRIDGE LENGTH: 39.0 FT	(71) WATERWAY ADEQUACY: 8
(50a) LEFT SIDEWALK WIDTH: 0.0 FT	(72) APPROACH ROADWAY ALIGNMENT: 8
(50b) RIGHT SIDEWALK WIDTH: 0.0 FT	(36) TRAFFIC SAFETY FEATURES: 0000
(51) BRIDGE CURB TO CURB WIDTH: 32.2 FT	(113) SCOUR CONDITION RATING: 8
(52) BRIDGE OUT TO OUT WIDTH: 36.4 FT	RECOMMENDED IMPROVEMENTS
(32) APPROACH ROADWAY (W/ SHLDS) WIDTH: 32.2 FT	(75) TYPE OF WORK: NOT APPLICABLE
(33) BRIDGE MEDIAN: NO MEDIAN	(76) LENGTH OF BRIDGE IMPROVEMENT: N/A
(34) BRIDGE SKEW: 0 DEGREES	(94) BRIDGE IMPROVEMENT COST:(95) ROADWAY IMPROVEMENT COST:
(35) BRIDGE FLARE: NO FLARE	(96) TOTAL PROJECT COST:
(520) MIN VERTICAL CLEARANCE OVER RD: NO RESTRICTION (47) MIN HORIZONTAL CLEARANCE ON ROADWAY: 31.8 FT	(97) YEAR OF IMPROVEMENT COST ESTIMATE:
(47) MIN HORIZONTAL CLEARANCE ON ROADWAY: 31.8 FT (54a) VERT UNDERCLR: NOT A HIGHWAY OR RAILROAD	INSPECTION DATES
(54b) MIN VERTICAL UNDERCLEARANCE: NOT APPLICABLE	(90) DATE OF LAST REGULAR INSPECTION: 12/26/2019
(55a) HORZ UNDERCLR: NOT A HIGHWAY OR RAILROAD	(91) REGULAR INSPECTION FREQUENCY (MONTHS): 24
(55b) MIN HORZ UNDERCLR ON RIGHT: NOT APPLICABLE	(93b) DATE OF LAST UNDERWATER INSP (MO/YR): N/A
(56) MIN HORZ UNDERCLR ON LEFT: NOT APPLICABLE	(92b) UNDERWATER INSP FREQUENCY (MONTHS): N
NAVIGATION DATA	(93c) DATE OF SPECIAL INSPECTION (MO/YR): N/A
(38) NAV CONTROL: NO NAVIGATION CONTROL	(92c) SPECIAL INSP FREQUENCY (MONTHS): N
(39) NAVIGATION VERTICAL CLEARANCE: N/A	PRODUCED PURSUANT TO
(116) LIFT BRIDGE VERT CLEARANCE: N/A	PUBLIC RECORDS REQUEST
(40) NAVIGATION HORZ CLEARANCE: N/A	This document is covered by 23 USC §409
PUBLICATION DATE	and its production pursuant to a public document records request does not

NATIONAL BRIDGE INVENTOR TENNESSEE INVENTORY AND APPRAIS	TN
BRIDGE ID NUMBER: 49SR0880047	COUNTY: LAUDERDALE
BRIDGE OWNER: STATE OF TENNESSEE	ROUTE: SR088
FIPS CODE: 00000	SPECIAL CASE: 0
ROAD NAME: HWY. 88	COUNTY SEQUENCE: 1
CROSSING: BRANCH OF MILL CREEK	LOG MILE: 10.58
LOCATION: 4.1 MI W OF SR 3	SUFFICIENCY RATING: 94.9
IDENTIFICATION	CLASSIFICATION
(16a,b) LATITUDE: N 35.90650 DEGREES	(112) MEETS NBIS BRIDGE LENGTH: YES
(17a,b) LONGITUDE: W 89.48228 DEGREES	(104) NATIONAL HIGHWAY SYSTEM: NOT A NHS ROUTE
(98a) BORDER BRIDGE STATE CODE: N/A	(26) FUNCTIONAL CLASS: RURAL MAJOR COLLECTOR
(98b) PERCENT SHARE: N/A	(101) PARALLEL BRIDGE: NO PARALLEL BRIDGE
(99) BORDER BRIDGE NUMBER: NOT APPLICABLE	(102) TRAFFIC DIR: 2-WAY TRAFFIC
BRIDGE TYPE AND MATERIAL	(103) TEMPORARY BRIDGE: NOT APPLICABLE
(43a) MAIN SPAN MATERIAL: CONCRETE CONTINUOUS (44a) APPR SPAN MATERIAL: NOT APPLICABLE	 (110) NATIONAL TRUCK ROUTE: NOT ON TRUCK NETWORK (37) HISTORICAL CLASS: HISTORICAL SIGNIFICANCE HAS NOT BEEN DETERMINED
	CONDITION RATINGS
(45) NUMBER OF MAIN SPANS: 3 (46) NUMBER OF APPROACH SPANS: 0	(58) DECK: N
(107) TYPE OF DECK: CONCRETE CAST-IN-PLACE	(59) SUPERSTRUCTURE: N
(108) TYPE OF WEARING SURFACE AND DECK PROTECTION:	(60) SUBSTRUCTURE: N
A) TYPE OF SURFACE: ASPHALT	(61) STREAM CHANNEL AND CHANNEL PROTECTION: 6
B) TYPE MEMBRANE: NONE	(62) CULVERT CONDITION (IF APPLICABLE): 6
C) TYPE PROTECTION: EPOXY COATED REINFORCING	DESIGN LOAD AND WEIGHT POSTING
AGE AND SERVICE	(31) DESIGN LOADING: HS-20-44
	WEIGHT POSTING (2 AXLE VEHICLES): ALL LEGAL LOADS
(27) YEAR THE BRIDGE WAS BUILT: 1983	WEIGHT POSTING (3 OR MORE AXLES): ALL LEGAL LOADS
(106) YEAR THE BRIDGE WAS REHABILITATED: N/A (42a) SERVICE ON BRIDGE: HIGHWAY	(70) BRIDGE POSTING CODE: 5
(42b) UNDER BRIDGE: WATERWAY	(41) WT POSTING STATUS: OPEN
(425) ONDER BRIDGE: WATERWAT	APPRAISAL
(28b) NUMBER OF LANES UNDER THE BRIDGE: 0	(67) STRUCTURAL EVALUATION: 6
	(68) DECK GEOMETRY: 7
(48) MAXIMUM SPAN LENGTH: 9.8 FT	(69) UNDERCLEARANCE RATING: N
(49) TOTAL BRIDGE LENGTH: 37.1 FT	(71) WATERWAY ADEQUACY: 8
(49) TOTAL BRIDGE LENGTH. 37.1 FT (50a) LEFT SIDEWALK WIDTH: 0.0 FT	(72) APPROACH ROADWAY ALIGNMENT: 8
(50b) RIGHT SIDEWALK WIDTH: 0.0 FT	(36) TRAFFIC SAFETY FEATURES: 0000
(51) BRIDGE CURB TO CURB WIDTH: 37.7 FT	(113) SCOUR CONDITION RATING: 8
(52) BRIDGE OUT TO OUT WIDTH: 41.7 FT	RECOMMENDED IMPROVEMENTS
(32) APPROACH ROADWAY (W/ SHLDS) WIDTH: 38.1 FT	(75) TYPE OF WORK: NOT APPLICABLE
(33) BRIDGE MEDIAN: NO MEDIAN	(76) LENGTH OF BRIDGE IMPROVEMENT: N/A
(34) BRIDGE SKEW: 30 DEGREES	(94) BRIDGE IMPROVEMENT COST:
(35) BRIDGE FLARE: NO FLARE	(95) ROADWAY IMPROVEMENT COST:
(520) MIN VERTICAL CLEARANCE OVER RD: NO RESTRICTION	(96) TOTAL PROJECT COST:
(47) MIN HORIZONTAL CLEARANCE ON ROADWAY: 37.7 FT	(97) YEAR OF IMPROVEMENT COST ESTIMATE:
(54a) VERT UNDERCLR: NOT A HIGHWAY OR RAILROAD	INSPECTION DATES
(54b) MIN VERTICAL UNDERCLEARANCE: NOT APPLICABLE	(90) DATE OF LAST REGULAR INSPECTION: 12/19/2019
(55a) HORZ UNDERCLR: NOT A HIGHWAY OR RAILROAD	(91) REGULAR INSPECTION FREQUENCY (MONTHS): 24
(55b) MIN HORZ UNDERCLR ON RIGHT: NOT APPLICABLE	(93b) DATE OF LAST UNDERWATER INSP (MO/YR): N/A
(56) MIN HORZ UNDERCLR ON LEFT: NOT APPLICABLE	(92b) UNDERWATER INSP FREQUENCY (MONTHS):
NAVIGATION DATA	(93c) DATE OF SPECIAL INSPECTION (MO/YR): N/A
(38) NAV CONTROL: NO NAVIGATION CONTROL	(92c) SPECIAL INSP FREQUENCY (MONTHS): N
(39) NAVIGATION VERTICAL CLEARANCE: N/A	PRODUCED PURSUANT TO
(116) LIFT BRIDGE VERT CLEARANCE: N/A	PUBLIC RECORDS REQUEST
(40) NAVIGATION HORZ CLEARANCE: N/A	This document is covered by 23 USC §409
PUBLICATION DATE	and its production pursuant to a public document records request does not

NATIONAL BRIDGE INVENTOR TENNESSEE INVENTORY AND APPRAIS	TN
BRIDGE ID NUMBER: 49SR0880049	COUNTY: LAUDERDALE
BRIDGE OWNER: STATE OF TENNESSEE	ROUTE: SR088
FIPS CODE: 00000	SPECIAL CASE: 0
ROAD NAME: HWY. 88	COUNTY SEQUENCE: 1
CROSSING: MILL CREEK	LOG MILE: 12.17
LOCATION: 2.5 MI W OF SR 3	SUFFICIENCY RATING: 95.0
IDENTIFICATION	CLASSIFICATION
(16a,b) LATITUDE: N 35.90444 DEGREES	(112) MEETS NBIS BRIDGE LENGTH: YES
(17a,b) LONGITUDE: W 89.45456 DEGREES	(104) NATIONAL HIGHWAY SYSTEM: NOT A NHS ROUTE
(98a) BORDER BRIDGE STATE CODE: N/A	(26) FUNCTIONAL CLASS: RURAL MAJOR COLLECTOR
(98b) PERCENT SHARE: N/A	(101) PARALLEL BRIDGE: NO PARALLEL BRIDGE
(99) BORDER BRIDGE NUMBER: NOT APPLICABLE	(102) TRAFFIC DIR: 2-WAY TRAFFIC
BRIDGE TYPE AND MATERIAL	(103) TEMPORARY BRIDGE: NOT APPLICABLE
(43a) MAIN SPAN MATERIAL: PRESTRESSED CONCRETE CONTINUOUS	(110) NATIONAL TRUCK ROUTE: NOT ON TRUCK NETWORK (37) HISTORICAL CLASS: HISTORICAL SIGNIFICANCE HAS NOT BEEN DETERMINED
(44a) APPR SPAN MATERIAL: NOT APPLICABLE	CONDITION RATINGS
(45) NUMBER OF MAIN SPANS: 3	(58) DECK: 7
(46) NUMBER OF APPROACH SPANS: 0	(59) SUPERSTRUCTURE: 6
(107) TYPE OF DECK: CONCRETE PRECAST PANELS	(60) SUBSTRUCTURE: 6
(108) TYPE OF WEARING SURFACE AND DECK PROTECTION: A) TYPE OF SURFACE: MONOLITHIC CONCRETE	(61) STREAM CHANNEL AND CHANNEL PROTECTION: 6
B) TYPE MEMBRANE: NONE	(62) CULVERT CONDITION (IF APPLICABLE):
C) TYPE PROTECTION: EPOXY COATED REINFORCING	DESIGN LOAD AND WEIGHT POSTING
AGE AND SERVICE	(31) DESIGN LOADING: HS-20-44
	WEIGHT POSTING (2 AXLE VEHICLES): ALL LEGAL LOADS
(27) YEAR THE BRIDGE WAS BUILT: 1985 (106) YEAR THE BRIDGE WAS REHABILITATED: N/A	WEIGHT POSTING (3 OR MORE AXLES): ALL LEGAL LOADS
(106) YEAR THE BRIDGE WAS REHABILITATED: N/A (42a) SERVICE ON BRIDGE: HIGHWAY	(70) BRIDGE POSTING CODE: 5
(42b) UNDER BRIDGE: WATERWAY	(41) WT POSTING STATUS: OPEN
(28a) NUMBER OF LANES CARRIED BY BRIDGE: 2	APPRAISAL
(28b) NUMBER OF LANES UNDER THE BRIDGE: 0	(67) STRUCTURAL EVALUATION: 6
GEOMETRIC DATA	(68) DECK GEOMETRY: 6
(48) MAXIMUM SPAN LENGTH: 38.1 FT	(69) UNDERCLEARANCE RATING: N
(49) TOTAL BRIDGE LENGTH: 112.9 FT	(71) WATERWAY ADEQUACY: 6
(50a) LEFT SIDEWALK WIDTH: 0.0 FT	(72) APPROACH ROADWAY ALIGNMENT: 8
(50b) RIGHT SIDEWALK WIDTH: 0.0 FT	(36) TRAFFIC SAFETY FEATURES: 1001
(51) BRIDGE CURB TO CURB WIDTH: 34.1 FT	(113) SCOUR CONDITION RATING: 5
(52) BRIDGE OUT TO OUT WIDTH: 36.1 FT	RECOMMENDED IMPROVEMENTS
(32) APPROACH ROADWAY (W/ SHLDS) WIDTH: 36.1 FT	(75) TYPE OF WORK: NOT APPLICABLE
(33) BRIDGE MEDIAN: NO MEDIAN	(76) LENGTH OF BRIDGE IMPROVEMENT: N/A
(34) BRIDGE SKEW: 30 DEGREES	(94) BRIDGE IMPROVEMENT COST:
(35) BRIDGE FLARE: NO FLARE	(95) ROADWAY IMPROVEMENT COST:(96) TOTAL PROJECT COST:
(520) MIN VERTICAL CLEARANCE OVER RD: NO RESTRICTION	(97) YEAR OF IMPROVEMENT COST ESTIMATE:
(47) MIN HORIZONTAL CLEARANCE ON ROADWAY: 33.8 FT	
(54a) VERT UNDERCLR: NOT A HIGHWAY OR RAILROAD (54b) MIN VERTICAL UNDERCLEARANCE: NOT APPLICABLE	
(54b) MIN VERTICAL UNDERCLEARANCE: NOT APPLICABLE (55a) HORZ UNDERCLR: NOT A HIGHWAY OR RAILROAD	(90) DATE OF LAST REGULAR INSPECTION:12/30/2019(91) REGULAR INSPECTION FREQUENCY (MONTHS):24
(55b) MIN HORZ UNDERCLR ON RIGHT: NOT A HIGHWAY OR RAILROAD	(93b) DATE OF LAST UNDERWATER INSP (MO/YR): N/A
(56) MIN HORZ UNDERCLR ON LEFT: NOT APPLICABLE	(92b) UNDERWATER INSP FREQUENCY (MONTHS):
	(93c) DATE OF SPECIAL INSPECTION (MO/YR): N/A
(38) NAV CONTROL: NO NAVIGATION CONTROL	(92c) SPECIAL INSP FREQUENCY (MONTHS): N
(39) NAVIGATION VERTICAL CLEARANCE: N/A	
(116) LIFT BRIDGE VERT CLEARANCE: N/A	PRODUCED PURSUANT TO PUBLIC RECORDS REQUEST
(40) NAVIGATION HORZ CLEARANCE: N/A	This document is covered by 23 USC §409
	and its production pursuant to a public
PUBLICATION DATE	document records request does not

NATIONAL BRIDGE INVENTOR TENNESSEE INVENTORY AND APPRAIS	TNI
BRIDGE ID NUMBER: 49SR0880055	COUNTY: LAUDERDALE
BRIDGE OWNER: STATE OF TENNESSEE	ROUTE: SR088
FIPS CODE: 00000	SPECIAL CASE: 0
ROAD NAME: HWY. 88	COUNTY SEQUENCE: 1
CROSSING: BRANCH	LOG MILE: 13.48
LOCATION: 1.2 MI W OF SR 3	SUFFICIENCY RATING: 93.0
IDENTIFICATION	CLASSIFICATION
(16a,b) LATITUDE: N 35.89450 DEGREES	(112) MEETS NBIS BRIDGE LENGTH: YES
(17a,b) LONGITUDE: W 89.43567 DEGREES	(104) NATIONAL HIGHWAY SYSTEM: NOT A NHS ROUTE
(98a) BORDER BRIDGE STATE CODE: N/A	(26) FUNCTIONAL CLASS: RURAL MAJOR COLLECTOR
(98b) PERCENT SHARE: N/A	(101) PARALLEL BRIDGE: NO PARALLEL BRIDGE
(99) BORDER BRIDGE NUMBER: NOT APPLICABLE	(102) TRAFFIC DIR: 2-WAY TRAFFIC
BRIDGE TYPE AND MATERIAL	(103) TEMPORARY BRIDGE: NOT APPLICABLE
(43a) MAIN SPAN MATERIAL: CONCRETE CONTINUOUS (44a) APPR SPAN MATERIAL: NOT APPLICABLE	 (110) NATIONAL TRUCK ROUTE: NOT ON TRUCK NETWORK (37) HISTORICAL CLASS: HISTORICAL SIGNIFICANCE HAS NOT BEEN DETERMINED
(45) NUMBER OF MAIN SPANS: 2	CONDITION RATINGS
(46) NUMBER OF APPROACH SPANS: 0	(58) DECK: N
(107) TYPE OF DECK: NOT APPLICABLE	(59) SUPERSTRUCTURE: N
(108) TYPE OF WEARING SURFACE AND DECK PROTECTION:	(60) SUBSTRUCTURE: N
A) TYPE OF SURFACE: NOT APPLICABLE	(61) STREAM CHANNEL AND CHANNEL PROTECTION: 6
B) TYPE MEMBRANE: NOT APPLICABLE	(62) CULVERT CONDITION (IF APPLICABLE): 7
C) TYPE PROTECTION: NOT APPLICABLE	DESIGN LOAD AND WEIGHT POSTING
AGE AND SERVICE	(31) DESIGN LOADING: HS-20-44
(27) YEAR THE BRIDGE WAS BUILT: 1985	WEIGHT POSTING (2 AXLE VEHICLES): ALL LEGAL LOADS
(106) YEAR THE BRIDGE WAS REHABILITATED: N/A	WEIGHT POSTING (3 OR MORE AXLES): ALL LEGAL LOADS
(42a) SERVICE ON BRIDGE: HIGHWAY	(70) BRIDGE POSTING CODE: 5
(42b) UNDER BRIDGE: WATERWAY	(41) WT POSTING STATUS: OPEN
(28a) NUMBER OF LANES CARRIED BY BRIDGE: 2	
(28b) NUMBER OF LANES UNDER THE BRIDGE: 0	(67) STRUCTURAL EVALUATION: 7 (68) DECK GEOMETRY: N
GEOMETRIC DATA	(69) UNDERCLEARANCE RATING: N
(48) MAXIMUM SPAN LENGTH: 9.8 FT	(71) WATERWAY ADEQUACY: 8
(49) TOTAL BRIDGE LENGTH: 22.0 FT	(72) APPROACH ROADWAY ALIGNMENT: 8
(50a) LEFT SIDEWALK WIDTH: 0.0 FT	(36) TRAFFIC SAFETY FEATURES: 0000
(50b) RIGHT SIDEWALK WIDTH: 0.0 FT	(113) SCOUR CONDITION RATING: 8
(51) BRIDGE CURB TO CURB WIDTH: UNDER FILL	RECOMMENDED IMPROVEMENTS
(52) BRIDGE OUT TO OUT WIDTH:UNDER FILL(32) APPROACH ROADWAY (W/ SHLDS) WIDTH:40.0 FT	(75) TYPE OF WORK: NOT APPLICABLE
(33) BRIDGE MEDIAN: NO MEDIAN	(76) LENGTH OF BRIDGE IMPROVEMENT: N/A
(34) BRIDGE SKEW: 0 DEGREES	(94) BRIDGE IMPROVEMENT COST:
(35) BRIDGE FLARE: NO FLARE	(95) ROADWAY IMPROVEMENT COST:
(520) MIN VERTICAL CLEARANCE OVER RD: NO RESTRICTION	(96) TOTAL PROJECT COST:
(47) MIN HORIZONTAL CLEARANCE ON ROADWAY: 39.7 FT	(97) YEAR OF IMPROVEMENT COST ESTIMATE:
(54a) VERT UNDERCLR: NOT A HIGHWAY OR RAILROAD	INSPECTION DATES
(54b) MIN VERTICAL UNDERCLEARANCE: NOT APPLICABLE	(90) DATE OF LAST REGULAR INSPECTION: 12/19/2019
(55a) HORZ UNDERCLR: NOT A HIGHWAY OR RAILROAD	(91) REGULAR INSPECTION FREQUENCY (MONTHS): 24
(55b) MIN HORZ UNDERCLR ON RIGHT: NOT APPLICABLE	(93b) DATE OF LAST UNDERWATER INSP (MO/YR): N/A
(56) MIN HORZ UNDERCLR ON LEFT: NOT APPLICABLE	(92b) UNDERWATER INSP FREQUENCY (MONTHS): N
	(93c) DATE OF SPECIAL INSPECTION (MO/YR): N/A
(38) NAV CONTROL: NO NAVIGATION CONTROL	(92c) SPECIAL INSP FREQUENCY (MONTHS): N
(39) NAVIGATION VERTICAL CLEARANCE:N/A(116) LIFT BRIDGE VERT CLEARANCE:N/A	PRODUCED PURSUANT TO
(40) NAVIGATION HORZ CLEARANCE: N/A	PUBLIC RECORDS REQUEST
	This document is covered by 23 USC §409
PUBLICATION DATE	and its production pursuant to a public document records request does not

ar-20

NATIONAL BRIDGE INVENTOR TENNESSEE INVENTORY AND APPRAIS	TN
BRIDGE ID NUMBER: 49SR0030017 BRIDGE OWNER: STATE OF TENNESSEE FIPS CODE: 00000 ROAD NAME: HWY. 88 CROSSING: SR-3 (US-51) LOCATION: SR-88	COUNTY: LAUDERDALE ROUTE: SR088 SPECIAL CASE: 0 COUNTY SEQUENCE: 1 LOG MILE: 14.69 SUFFICIENCY RATING: 69.1
IDENTIFICATION	CLASSIFICATION
N35.88125DEGREES(17a,b) LONGITUDE:W89.42322DEGREES(98a) BORDER BRIDGE STATE CODE:N/A(98b) PERCENT SHARE:N/A(99) BORDER BRIDGE NUMBER:NOT APPLICABLEBRIDGE TYPE AND MATERIAL(43a) MAIN SPAN MATERIAL:CONCRETE CONTINUOUS(44a) APPR SPAN MATERIAL:NOT APPLICABLE	(112) MEETS NBIS BRIDGE LENGTH:YES(104) NATIONAL HIGHWAY SYSTEM:NOT A NHS ROUTE(26) FUNCTIONAL CLASS:RURAL MAJOR COLLECTOR(101) PARALLEL BRIDGE:NO PARALLEL BRIDGE(102) TRAFFIC DIR:2-WAY TRAFFIC(103) TEMPORARY BRIDGE:NOT APPLICABLE(110) NATIONAL TRUCK ROUTE:NOT ON TRUCK NETWORK(37) HISTORICAL CLASS:HISTORICAL SIGNIFICANCE HAS NOT BEEN DETERMINED
(45) NUMBER OF MAIN SPANS: 4	CONDITION RATINGS
(46) NUMBER OF APPROACH SPANS:0(107) TYPE OF DECK:CONCRETE CAST-IN-PLACE(108) TYPE OF WEARING SURFACE AND DECK PROTECTION:A) TYPE OF SURFACE:MONOLITHIC CONCRETEB) TYPE MEMBRANE:NONE	(58) DECK: 5 (59) SUPERSTRUCTURE: 5 (60) SUBSTRUCTURE: 7 (61) STREAM CHANNEL AND CHANNEL PROTECTION: N (62) CULVERT CONDITION (IF APPLICABLE): N
C) TYPE PROTECTION: NONE	DESIGN LOAD AND WEIGHT POSTING
,	(31) DESIGN LOADING: HS-20-44
	WEIGHT POSTING (2 AXLE VEHICLES): ALL LEGAL LOADS
(27) YEAR THE BRIDGE WAS BUILT:1964(106) YEAR THE BRIDGE WAS REHABILITATED:N/A	WEIGHT POSTING (3 OR MORE AXLES): ALL LEGAL LOADS
(42a) SERVICE ON BRIDGE: HIGHWAY	(70) BRIDGE POSTING CODE: 5
(42b) UNDER BRIDGE: HIGHWAY	(41) WT POSTING STATUS: OPEN
(28a) NUMBER OF LANES CARRIED BY BRIDGE: 2	APPRAISAL
(28b) NUMBER OF LANES UNDER THE BRIDGE: 4	(67) STRUCTURAL EVALUATION: 5
GEOMETRIC DATA	(68) DECK GEOMETRY: 5
(48) MAXIMUM SPAN LENGTH: 58.1 FT	(69) UNDERCLEARANCE RATING: 6
(49) TOTAL BRIDGE LENGTH: 204.1 FT	(71) WATERWAY ADEQUACY: N
(50a) LEFT SIDEWALK WIDTH: 0.0 FT	(72) APPROACH ROADWAY ALIGNMENT: 8
(50b) RIGHT SIDEWALK WIDTH: 0.0 FT	(36) TRAFFIC SAFETY FEATURES: 1111 (113) SCOUR CONDITION RATING: N
(51) BRIDGE CURB TO CURB WIDTH: 28.2 FT	(113) SCOUR CONDITION RATING: N RECOMMENDED IMPROVEMENTS
(52) BRIDGE OUT TO OUT WIDTH: 34.4 FT	
(32) APPROACH ROADWAY (W/ SHLDS) WIDTH: 29.9 FT	(75) TYPE OF WORK: BRIDGE WIDENING (NO DECK REPAIRS NEEDED)
(33) BRIDGE MEDIAN: NO MEDIAN	(76) LENGTH OF BRIDGE IMPROVEMENT: 204.1 FT
(34) BRIDGE SKEW: 25 DEGREES	(94) BRIDGE IMPROVEMENT COST: \$1,000.00
(35) BRIDGE FLARE: NO FLARE	(95) ROADWAY IMPROVEMENT COST: \$1,000.00
(520) MIN VERTICAL CLEARANCE OVER RD: NO RESTRICTION	(96) TOTAL PROJECT COST: \$2,000.00
(47) MIN HORIZONTAL CLEARANCE ON ROADWAY: 32.8 FT	(97) YEAR OF IMPROVEMENT COST ESTIMATE: 2020
(54a) VERT UNDERCLR: HIGHWAY BENEATH BRIDGE	INSPECTION DATES
(54b) MIN VERTICAL UNDERCLEARANCE: 15.09 FT	(90) DATE OF LAST REGULAR INSPECTION: 1/7/2020
(55a) HORZ UNDERCLR: HIGHWAY BENEATH BRIDGE	(91) REGULAR INSPECTION FREQUENCY (MONTHS): 24
(55b) MIN HORZ UNDERCLR ON RIGHT: 13.12 FT	(93b) DATE OF LAST UNDERWATER INSP (MO/YR): N/A
(56) MIN HORZ UNDERCLR ON LEFT: 13.12 FT	(92b) UNDERWATER INSP FREQUENCY (MONTHS): N
(38) NAV CONTROL: NOT APPLICABLE	(93c) DATE OF SPECIAL INSPECTION (MO/YR):N/A(92c) SPECIAL INSP FREQUENCY (MONTHS):N
(39) NAVIGATION VERTICAL CLEARANCE: N/A	
(116) LIFT BRIDGE VERT CLEARANCE: N/A	PRODUCED PURSUANT TO
(40) NAVIGATION HORZ CLEARANCE: N/A	PUBLIC RECORDS REQUEST
	This document is covered by 23 USC §409 and its production pursuant to a public
PUBLICATION DATE	document records request does not

NATIONAL BRIDGE INVENTORY

PUBLICATION DATE 19-Mar-20

document records request does not waive the provisions of §409

TDOT

NATIONAL BRIDGE INVENTOR TENNESSEE INVENTORY AND APPRAIS	TN
BRIDGE ID NUMBER: 49SR0880057	COUNTY: LAUDERDALE
BRIDGE OWNER: STATE OF TENNESSEE	ROUTE: SR088
FIPS CODE: 31820	SPECIAL CASE: 0
ROAD NAME: S. CHURCH ST.	COUNTY SEQUENCE: 1
CROSSING: SUMROW CREEK	LOG MILE: 16.97
LOCATION: 0.7 MI S OF SR 210 JCT	SUFFICIENCY RATING: 95.4
IDENTIFICATION	CLASSIFICATION
(16a,b) LATITUDE: N 35.86697 DEGREES	(112) MEETS NBIS BRIDGE LENGTH: YES
(17a,b) LONGITUDE: W 89.39669 DEGREES	(104) NATIONAL HIGHWAY SYSTEM: NOT A NHS ROUTE
(98a) BORDER BRIDGE STATE CODE: N/A	(26) FUNCTIONAL CLASS: RURAL MAJOR COLLECTOR
(98b) PERCENT SHARE: N/A	(101) PARALLEL BRIDGE: NO PARALLEL BRIDGE
(99) BORDER BRIDGE NUMBER: NOT APPLICABLE	(102) TRAFFIC DIR: 2-WAY TRAFFIC
BRIDGE TYPE AND MATERIAL	(103) TEMPORARY BRIDGE: NOT APPLICABLE
(43a) MAIN SPAN MATERIAL: PRESTRESSED CONCRETE CONTINUOUS	(110) NATIONAL TRUCK ROUTE:NOT ON TRUCK NETWORK(37) HISTORICAL CLASS:HISTORICAL SIGNIFICANCE HAS
(44a) APPR SPAN MATERIAL: NOT APPLICABLE	NOT BEEN DETERMINED
(45) NUMBER OF MAIN SPANS: 3	CONDITION RATINGS
(46) NUMBER OF APPROACH SPANS: 0	(58) DECK: 7
(107) TYPE OF DECK: CONCRETE PRECAST PANELS	(59) SUPERSTRUCTURE: 6
(108) TYPE OF WEARING SURFACE AND DECK PROTECTION:	(60) SUBSTRUCTURE: 7
A) TYPE OF SURFACE: MONOLITHIC CONCRETE	(61) STREAM CHANNEL AND CHANNEL PROTECTION: 5
B) TYPE MEMBRANE: NONE	(62) CULVERT CONDITION (IF APPLICABLE): N
C) TYPE PROTECTION: EPOXY COATED REINFORCING	DESIGN LOAD AND WEIGHT POSTING
AGE AND SERVICE	(31) DESIGN LOADING: HS-20-44
(27) YEAR THE BRIDGE WAS BUILT: 1985	WEIGHT POSTING (2 AXLE VEHICLES): ALL LEGAL LOADS
(106) YEAR THE BRIDGE WAS REHABILITATED: N/A	WEIGHT POSTING (3 OR MORE AXLES): ALL LEGAL LOADS
(42a) SERVICE ON BRIDGE: HIGHWAY	(70) BRIDGE POSTING CODE: 5 (41) WT POSTING STATUS: OPEN
(42b) UNDER BRIDGE: WATERWAY	
(28a) NUMBER OF LANES CARRIED BY BRIDGE: 2	
(28b) NUMBER OF LANES UNDER THE BRIDGE: 0	(67) STRUCTURAL EVALUATION:6(68) DECK GEOMETRY:6
GEOMETRIC DATA	(69) UNDERCLEARANCE RATING:
(48) MAXIMUM SPAN LENGTH: 42.0 FT	(71) WATERWAY ADEQUACY: 6
(49) TOTAL BRIDGE LENGTH: 125.0 FT	(72) APPROACH ROADWAY ALIGNMENT: 8
(50a) LEFT SIDEWALK WIDTH: 0.0 FT	(36) TRAFFIC SAFETY FEATURES: 1001
(50b) RIGHT SIDEWALK WIDTH: 0.0 FT	(113) SCOUR CONDITION RATING: 7
(51) BRIDGE CURB TO CURB WIDTH: 40 FT	RECOMMENDED IMPROVEMENTS
(52) BRIDGE OUT TO OUT WIDTH: 42.3 FT	(75) TYPE OF WORK: NOT APPLICABLE
(32) APPROACH ROADWAY (W/ SHLDS) WIDTH: 38.1 FT	(76) LENGTH OF BRIDGE IMPROVEMENT: N/A
(33) BRIDGE MEDIAN: NO MEDIAN	(94) BRIDGE IMPROVEMENT COST:
(34) BRIDGE SKEW:23 DEGREES(35) BRIDGE FLARE:NO FLARE	(95) ROADWAY IMPROVEMENT COST:
(520) MIN VERTICAL CLEARANCE OVER RD: NO RESTRICTION	(96) TOTAL PROJECT COST:
(47) MIN HORIZONTAL CLEARANCE ON ROADWAY: 39.7 FT	(97) YEAR OF IMPROVEMENT COST ESTIMATE:
(54a) VERT UNDERCLR: NOT A HIGHWAY OR RAILROAD	INSPECTION DATES
(54b) MIN VERTICAL UNDERCLEARANCE: NOT APPLICABLE	(90) DATE OF LAST REGULAR INSPECTION: 12/30/2019
(55a) HORZ UNDERCLR: NOT A HIGHWAY OR RAILROAD	(91) REGULAR INSPECTION FREQUENCY (MONTHS): 24
(55b) MIN HORZ UNDERCLR ON RIGHT: NOT APPLICABLE	(93b) DATE OF LAST UNDERWATER INSP (MO/YR): N/A
(56) MIN HORZ UNDERCLR ON LEFT: NOT APPLICABLE	(92b) UNDERWATER INSP FREQUENCY (MONTHS):
NAVIGATION DATA	(93c) DATE OF SPECIAL INSPECTION (MO/YR): N/A
(38) NAV CONTROL: NO NAVIGATION CONTROL	(92c) SPECIAL INSP FREQUENCY (MONTHS): N
(39) NAVIGATION VERTICAL CLEARANCE: N/A	PRODUCED PURSUANT TO
(116) LIFT BRIDGE VERT CLEARANCE: N/A	PUBLIC RECORDS REQUEST
(40) NAVIGATION HORZ CLEARANCE: N/A	This document is covered by 23 USC §409
PUBLICATION DATE	and its production pursuant to a public document records request does not

NATIONAL BRIDGE INVENTOR TENNESSEE INVENTORY AND APPRAIS	TN
BRIDGE ID NUMBER: 49SR0880059	COUNTY: LAUDERDALE
BRIDGE OWNER: STATE OF TENNESSEE	ROUTE: SR088
FIPS CODE: 28740	SPECIAL CASE: 0
ROAD NAME: E. WARDLOW ST.	COUNTY SEQUENCE: 1
CROSSING: TISDALE CREEK	LOG MILE: 19.26
LOCATION: IN GATES	SUFFICIENCY RATING: 83.1
	CLASSIFICATION
(16a,b) LATITUDE: N 35.83731 DEGREES	(112) MEETS NBIS BRIDGE LENGTH: YES
(17a,b) LONGITUDE: W 89.40261 DEGREES	(104) NATIONAL HIGHWAY SYSTEM: NOT A NHS ROUTE
(98a) BORDER BRIDGE STATE CODE: N/A	(26) FUNCTIONAL CLASS: RURAL MAJOR COLLECTOR
(98b) PERCENT SHARE: N/A	(101) PARALLEL BRIDGE: NO PARALLEL BRIDGE
(99) BORDER BRIDGE NUMBER: NOT APPLICABLE	(102) TRAFFIC DIR: 2-WAY TRAFFIC
BRIDGE TYPE AND MATERIAL	(103) TEMPORARY BRIDGE: NOT APPLICABLE
(43a) MAIN SPAN MATERIAL: PRESTRESSED CONCRETE CONTINUOUS	(110) NATIONAL TRUCK ROUTE: NOT ON TRUCK NETWORK (37) HISTORICAL CLASS: HISTORICAL SIGNIFICANCE HAS NOT BEEN DETERMINED
(44a) APPR SPAN MATERIAL: NOT APPLICABLE	CONDITION RATINGS
(45) NUMBER OF MAIN SPANS: 3	(58) DECK: 6
(46) NUMBER OF APPROACH SPANS: 0	(59) SUPERSTRUCTURE: 5
(107) TYPE OF DECK:CONCRETE PRECAST PANELS(108) TYPE OF WEARING SURFACE AND DECK PROTECTION:	(60) SUBSTRUCTURE: 7
A) TYPE OF SURFACE: MONOLITHIC CONCRETE	(61) STREAM CHANNEL AND CHANNEL PROTECTION: 6
B) TYPE MEMBRANE: NONE	(62) CULVERT CONDITION (IF APPLICABLE):
C) TYPE PROTECTION: EPOXY COATED REINFORCING	DESIGN LOAD AND WEIGHT POSTING
	(31) DESIGN LOADING: HS-20-44
	WEIGHT POSTING (2 AXLE VEHICLES): ALL LEGAL LOADS
(27) YEAR THE BRIDGE WAS BUILT: 1985 (106) YEAR THE BRIDGE WAS REHABILITATED: N/A	WEIGHT POSTING (3 OR MORE AXLES): ALL LEGAL LOADS
(42a) SERVICE ON BRIDGE: HIGHWAY	(70) BRIDGE POSTING CODE: 5
(42b) UNDER BRIDGE: WATERWAY	(41) WT POSTING STATUS: OPEN
(28a) NUMBER OF LANES CARRIED BY BRIDGE: 2	APPRAISAL
(28b) NUMBER OF LANES UNDER THE BRIDGE: 0	(67) STRUCTURAL EVALUATION: 5
GEOMETRIC DATA	(68) DECK GEOMETRY: 7
(48) MAXIMUM SPAN LENGTH: 36.1 FT	(69) UNDERCLEARANCE RATING: N
(49) TOTAL BRIDGE LENGTH: 105.0 FT	(71) WATERWAY ADEQUACY: 8
(50a) LEFT SIDEWALK WIDTH: 0.0 FT	(72) APPROACH ROADWAY ALIGNMENT: 8 (36) TRAFFIC SAFETY FEATURES: 1001
(50b) RIGHT SIDEWALK WIDTH: 0.0 FT	(36) TRAFFIC SAFETY FEATURES: 1001 (113) SCOUR CONDITION RATING: 5
(51) BRIDGE CURB TO CURB WIDTH: 40 FT	
(52) BRIDGE OUT TO OUT WIDTH: 42 FT	
(32) APPROACH ROADWAY (W/ SHLDS) WIDTH: 38.1 FT	(75) TYPE OF WORK: NOT APPLICABLE (76) LENGTH OF BRIDGE IMPROVEMENT: N/A
(33) BRIDGE MEDIAN: NO MEDIAN	(94) BRIDGE IMPROVEMENT COST:
(34) BRIDGE SKEW: 0 DEGREES	(95) ROADWAY IMPROVEMENT COST:
(35) BRIDGE FLARE: NO FLARE	(96) TOTAL PROJECT COST:
(520) MIN VERTICAL CLEARANCE OVER RD:NO RESTRICTION(47) MIN HORIZONTAL CLEARANCE ON ROADWAY:39.7 FT	(97) YEAR OF IMPROVEMENT COST ESTIMATE:
(54a) VERT UNDERCLR: NOT A HIGHWAY OR RAILROAD	INSPECTION DATES
(54b) MIN VERTICAL UNDERCLEARANCE: NOT APPLICABLE	(90) DATE OF LAST REGULAR INSPECTION: 12/30/2019
(55a) HORZ UNDERCLR: NOT A HIGHWAY OR RAILROAD	(91) REGULAR INSPECTION FREQUENCY (MONTHS): 24
(55b) MIN HORZ UNDERCLR ON RIGHT: NOT APPLICABLE	(93b) DATE OF LAST UNDERWATER INSP (MO/YR): N/A
(56) MIN HORZ UNDERCLR ON LEFT: NOT APPLICABLE	(92b) UNDERWATER INSP FREQUENCY (MONTHS):
NAVIGATION DATA	(93c) DATE OF SPECIAL INSPECTION (MO/YR): N/A
(38) NAV CONTROL: NO NAVIGATION CONTROL	(92c) SPECIAL INSP FREQUENCY (MONTHS): N
(39) NAVIGATION VERTICAL CLEARANCE: N/A	PRODUCED PURSUANT TO
(116) LIFT BRIDGE VERT CLEARANCE: N/A	PUBLIC RECORDS REQUEST
(40) NAVIGATION HORZ CLEARANCE: N/A	This document is covered by 23 USC §409
PUBLICATION DATE	and its production pursuant to a public document records request does not

NATIONAL BRIDGE INVENTORY TENNESSEE INVENTORY AND APPRAISAL REPORT TN DEPARTMENT OF TRANSPORTA		
BRIDGE ID NUMBER: 49SR0880061 BRIDGE OWNER: STATE OF TENNES: FIPS CODE: 00000 ROAD NAME: LAWRENCE RD. CROSSING: BRANCH LOCATION: 2.2 MI FROM CROCH	-	COUNTY: LAUDERDALE ROUTE: SR088 SPECIAL CASE: 0 COUNTY SEQUENCE: 1 LOG MILE: 20.75 SUFFICIENCY RATING: 82.1
(16a,b) LATITUDE: IDENTIFICATION	35.82417 DEGREES	
 (17a,b) LONGITUDE: W (98a) BORDER BRIDGE STATE CODE: (98b) PERCENT SHARE: (99) BORDER BRIDGE NUMBER: 	89.38361 DEGREES N/A N/A NOT APPLICABLE	(104) NATIONAL HIGHWAY SYSTEM:NOT A NHS(26) FUNCTIONAL CLASS:RURAL MAJOR COLL(101) PARALLEL BRIDGE:NO PARALLEL B(102) TRAFFIC DIR:2-WAY T
(43a) MAIN SPAN MATERIAL: CONCRETE (44a) APPR SPAN MATERIAL: NOT APPLIC	CONTINUOUS	 (103) TEMPORARY BRIDGE: NOT APPL (110) NATIONAL TRUCK ROUTE: NOT ON TRUCK NE (37) HISTORICAL CLASS: HISTORICAL SIGNIFICANCE HANDING
 (45) NUMBER OF MAIN SPANS: (46) NUMBER OF APPROACH SPANS: (107) TYPE OF DECK: (108) TYPE OF WEARING SURFACE AND DE A) TYPE OF SURFACE: 	2 0 NOT APPLICABLE ECK PROTECTION: NOT APPLICABLE	CONDITION RATINGS (58) DECK: (59) SUPERSTRUCTURE: (60) SUBSTRUCTURE: (61) STREAM CHANNEL AND CHANNEL PROTECTION:

NOT APPLICABLE

NOT APPLICABLE

1985

(106) YEAR THE BRIDGE WAS REHABILITATED: N/A (42a) SERVICE ON BRIDGE: HIGHWAY WATERWAY (42b) UNDER BRIDGE: (28a) NUMBER OF LANES CARRIED BY BRIDGE: 2 (28b) NUMBER OF LANES UNDER THE BRIDGE: 0 GEOMETRIC DATA (48) MAXIMUM SPAN LENGTH: 9.8 FT (49) TOTAL BRIDGE LENGTH: 24.9 FT (50a) LEFT SIDEWALK WIDTH: 0.0 FT 0.0 FT (50b) RIGHT SIDEWALK WIDTH: (51) BRIDGE CURB TO CURB WIDTH: **UNDER FILL** (52) BRIDGE OUT TO OUT WIDTH: UNDER FILL (32) APPROACH ROADWAY (W/ SHLDS) WIDTH: 32.2 FT **NO MEDIAN** (33) BRIDGE MEDIAN: (34) BRIDGE SKEW: **30 DEGREES** (35) BRIDGE FLARE: NO FLARE (520) MIN VERTICAL CLEARANCE OVER RD: NO RESTRICTION (47) MIN HORIZONTAL CLEARANCE ON ROADWAY: 42.0 FT (54a) VERT UNDERCLR: NOT A HIGHWAY OR RAILROAD (54b) MIN VERTICAL UNDERCLEARANCE: NOT APPLICABLE (55a) HORZ UNDERCLR: NOT A HIGHWAY OR RAILROAD (55b) MIN HORZ UNDERCLR ON RIGHT: NOT APPLICABLE (56) MIN HORZ UNDERCLR ON LEFT: NOT APPLICABLE NAVIGATION DATA (38) NAV CONTROL: NO NAVIGATION CONTROL (39) NAVIGATION VERTICAL CLEARANCE: N/A (116) LIFT BRIDGE VERT CLEARANCE: N/A (40) NAVIGATION HORZ CLEARANCE: N/A

— AGE AND SERVICE -



UTE: SR088 ASE: 0 NCE: 1 /ILE: 20.75 ING: 82.1 ION -YES NOT A NHS ROUTE RURAL MAJOR COLLECTOR **NO PARALLEL BRIDGE** 2-WAY TRAFFIC NOT APPLICABLE NOT ON TRUCK NETWORK AL SIGNIFICANCE HAS N DETERMINED TINGS -Ν Ν Ν PROTECTION: 5 (62) CULVERT CONDITION (IF APPLICABLE): 5 DESIGN LOAD AND WEIGHT POSTING (31) DESIGN LOADING: HS-20-44 WEIGHT POSTING (2 AXLE VEHICLES): ALL LEGAL LOADS WEIGHT POSTING (3 OR MORE AXLES): ALL LEGAL LOADS (70) BRIDGE POSTING CODE: 5 (41) WT POSTING STATUS: OPEN APPRAISAL (67) STRUCTURAL EVALUATION: 5 (68) DECK GEOMETRY: Ν (69) UNDERCLEARANCE RATING: Ν (71) WATERWAY ADEQUACY: 6 (72) APPROACH ROADWAY ALIGNMENT: 8 (36) TRAFFIC SAFETY FEATURES: 0001 (113) SCOUR CONDITION RATING: 8 RECOMMENDED IMPROVEMENTS (75) TYPE OF WORK: NOT APPLICABLE (76) LENGTH OF BRIDGE IMPROVEMENT: N/A (94) BRIDGE IMPROVEMENT COST: (95) ROADWAY IMPROVEMENT COST: (96) TOTAL PROJECT COST: (97) YEAR OF IMPROVEMENT COST ESTIMATE: INSPECTION DATES (90) DATE OF LAST REGULAR INSPECTION: 1/7/2020 (91) REGULAR INSPECTION FREQUENCY (MONTHS): 24 (93b) DATE OF LAST UNDERWATER INSP (MO/YR): N/A (92b) UNDERWATER INSP FREQUENCY (MONTHS): Ν (93c) DATE OF SPECIAL INSPECTION (MO/YR): N/A (92c) SPECIAL INSP FREQUENCY (MONTHS): Ν

> **PRODUCED PURSUANT TO** PUBLIC RECORDS REQUEST This document is covered by 23 USC §409 and its production pursuant to a public document records request does not waive the provisions of §409

PUBLICATION DATE 19-Mar-20

B) TYPE MEMBRANE:

C) TYPE PROTECTION:

(27) YEAR THE BRIDGE WAS BUILT:

NATIONAL BRIDGE INVENTORY TENNESSEE INVENTORY AND APPRAISAL REPORT TN DEPARTMENT OF TRANSPORTATION	
BRIDGE ID NUMBER: 49SR0880063	COUNTY: LAUDERDALE
BRIDGE OWNER: STATE OF TENNESSEE	ROUTE: SR088
FIPS CODE: 00000	SPECIAL CASE: 0
ROAD NAME: HWY. 88	COUNTY SEQUENCE: 1
CROSSING: BRANCH	LOG MILE: 21.16
LOCATION: 1.8 MI FR CROCKETT CO LN	SUFFICIENCY RATING: 93.3
IDENTIFICATION	
(16a,b) LATITUDE: N 35.82119 DEGREES	(112) MEETS NBIS BRIDGE LENGTH: YES
(17a,b) LONGITUDE: W 89.38686 DEGREES	(104) NATIONAL HIGHWAY SYSTEM: NOT A NHS ROUTE
(98a) BORDER BRIDGE STATE CODE: N/A	(26) FUNCTIONAL CLASS: RURAL MAJOR COLLECTOR
(98b) PERCENT SHARE: N/A	(101) PARALLEL BRIDGE: NO PARALLEL BRIDGE
(99) BORDER BRIDGE NUMBER: NOT APPLICABLE	(102) TRAFFIC DIR: 2-WAY TRAFFIC
	(102) TEMPORARY BRIDGE: NOT APPLICABLE
BRIDGE TYPE AND MATERIAL	(110) NATIONAL TRUCK ROUTE: NOT ON TRUCK NETWORK
(43a) MAIN SPAN MATERIAL: CONCRETE CONTINUOUS	(37) HISTORICAL CLASS: HISTORICAL SIGNIFICANCE HAS
(44a) APPR SPAN MATERIAL: NOT APPLICABLE	NOT BEEN DETERMINED
(45) NUMBER OF MAIN SPANS: 2	CONDITION RATINGS
(46) NUMBER OF APPROACH SPANS: 0	(58) DECK: N
(107) TYPE OF DECK: CONCRETE CAST-IN-PLACE	(59) SUPERSTRUCTURE: N
(108) TYPE OF WEARING SURFACE AND DECK PROTECTION:	(60) SUBSTRUCTURE: N
A) TYPE OF SURFACE: ASPHALT	(61) STREAM CHANNEL AND CHANNEL PROTECTION: 7
B) TYPE MEMBRANE: NONE	(62) CULVERT CONDITION (IF APPLICABLE): 6
C) TYPE PROTECTION: NONE	DESIGN LOAD AND WEIGHT POSTING
,	(31) DESIGN LOADING: HS-20-44
AGE AND SERVICE	WEIGHT POSTING (2 AXLE VEHICLES): ALL LEGAL LOADS
(27) YEAR THE BRIDGE WAS BUILT: 1985	WEIGHT POSTING (3 OR MORE AXLES): ALL LEGAL LOADS
(106) YEAR THE BRIDGE WAS REHABILITATED: N/A	(70) BRIDGE POSTING CODE: 5
(42a) SERVICE ON BRIDGE: HIGHWAY	(41) WT POSTING STATUS: OPEN
(42b) UNDER BRIDGE: WATERWAY	APPRAISAL
(28a) NUMBER OF LANES CARRIED BY BRIDGE: 2	(67) STRUCTURAL EVALUATION: 6
(28b) NUMBER OF LANES UNDER THE BRIDGE: 0	(68) DECK GEOMETRY: 7
GEOMETRIC DATA	(69) UNDERCLEARANCE RATING:
(48) MAXIMUM SPAN LENGTH: 9.8 FT	(71) WATERWAY ADEQUACY: 6
(49) TOTAL BRIDGE LENGTH: 30.8 FT	(72) APPROACH ROADWAY ALIGNMENT: 8
(50a) LEFT SIDEWALK WIDTH: 0.0 FT	(36) TRAFFIC SAFETY FEATURES: 0001
(50b) RIGHT SIDEWALK WIDTH: 0.0 FT	(113) SCOUR CONDITION RATING: 8
(51) BRIDGE CURB TO CURB WIDTH: 42.7 FT	
(52) BRIDGE OUT TO OUT WIDTH: 47.2 FT	
(32) APPROACH ROADWAY (W/ SHLDS) WIDTH: 42.0 FT	
(33) BRIDGE MEDIAN: NO MEDIAN	(76)LENGTH OF BRIDGE IMPROVEMENT:N/A(94)BRIDGE IMPROVEMENT COST:
(34) BRIDGE SKEW: 45 DEGREES	(94) BRIDGE IMPROVEMENT COST. (95) ROADWAY IMPROVEMENT COST:
(35) BRIDGE FLARE: NO FLARE	
(520) MIN VERTICAL CLEARANCE OVER RD: NO RESTRICTION	(96) TOTAL PROJECT COST:
(47) MIN HORIZONTAL CLEARANCE ON ROADWAY: 42.7 FT	
(54a) VERT UNDERCLR: NOT A HIGHWAY OR RAILROAD	
(54b) MIN VERTICAL UNDERCLEARANCE: NOT APPLICABLE	(90) DATE OF LAST REGULAR INSPECTION: 1/7/2020
(55a) HORZ UNDERCLR: NOT A HIGHWAY OR RAILROAD	(91) REGULAR INSPECTION FREQUENCY (MONTHS): 24
(55b) MIN HORZ UNDERCLR ON RIGHT: NOT APPLICABLE	(93b) DATE OF LAST UNDERWATER INSP (MO/YR): N/A
(56) MIN HORZ UNDERCLR ON LEFT: NOT APPLICABLE	(92b) UNDERWATER INSP FREQUENCY (MONTHS): N
	(93c) DATE OF SPECIAL INSPECTION (MO/YR): N/A
(38) NAV CONTROL: NO NAVIGATION CONTROL	(92c) SPECIAL INSP_FREQUENCY (MONTHS): N
(39) NAVIGATION VERTICAL CLEARANCE: N/A	PRODUCED PURSUANT TO
(116) LIFT BRIDGE VERT CLEARANCE: N/A	PUBLIC RECORDS REQUEST
(40) NAVIGATION HORZ CLEARANCE: N/A	This document is covered by 23 USC §409
PUBLICATION DATE	and its production pursuant to a public

PUBLICATION DATE 19-Mar-20

and its production pursuant to a public document records request does not waive the provisions of §409

NATIONAL BRIDGE INVENTOR TENNESSEE INVENTORY AND APPRAIS	TN
BRIDGE ID NUMBER: 49SR0880065	COUNTY: LAUDERDALE
BRIDGE OWNER: STATE OF TENNESSEE	ROUTE: SR088
FIPS CODE: 00000	SPECIAL CASE: 0
ROAD NAME: HWY. 88	COUNTY SEQUENCE: 1
CROSSING: OVERFLOW	LOG MILE: 22.41
LOCATION: 0.5 MI FR CROCKETT CO LN	SUFFICIENCY RATING: 94.3
	CLASSIFICATION
(16a,b) LATITUDE: N 35.81933 DEGREES	(112) MEETS NBIS BRIDGE LENGTH: YES
(17a,b) LONGITUDE: W 89.36478 DEGREES	(104) NATIONAL HIGHWAY SYSTEM: NOT A NHS ROUTE
(98a) BORDER BRIDGE STATE CODE: N/A	(26) FUNCTIONAL CLASS: RURAL MAJOR COLLECTOR
(98b) PERCENT SHARE: N/A	(101) PARALLEL BRIDGE: NO PARALLEL BRIDGE
(99) BORDER BRIDGE NUMBER: NOT APPLICABLE	(102) TRAFFIC DIR: 2-WAY TRAFFIC
BRIDGE TYPE AND MATERIAL	(103) TEMPORARY BRIDGE: NOT APPLICABLE
(43a) MAIN SPAN MATERIAL: PRESTRESSED CONCRETE CONTINUOUS	(110) NATIONAL TRUCK ROUTE: NOT ON TRUCK NETWORK (37) HISTORICAL CLASS: HISTORICAL SIGNIFICANCE HAS NOT BEEN DETERMINED
(44a) APPR SPAN MATERIAL: NOT APPLICABLE	
(45) NUMBER OF MAIN SPANS: 4	(58) DECK: 7
(46) NUMBER OF APPROACH SPANS: 0	(59) SUPERSTRUCTURE: 6
(107) TYPE OF DECK: CONCRETE PRECAST PANELS	(60) SUBSTRUCTURE: 7
	(61) STREAM CHANNEL AND CHANNEL PROTECTION: 7
A) TYPE OF SURFACE: MONOLITHIC CONCRETE B) TYPE MEMBRANE: NONE	(62) CULVERT CONDITION (IF APPLICABLE):
B) TYPE MEMBRANE:NONEC) TYPE PROTECTION:EPOXY COATED REINFORCING	DESIGN LOAD AND WEIGHT POSTING
	(31) DESIGN LOADING: HS-20-44
AGE AND SERVICE	WEIGHT POSTING (2 AXLE VEHICLES): ALL LEGAL LOADS
(27) YEAR THE BRIDGE WAS BUILT: 1985	WEIGHT POSTING (3 OR MORE AXLES): ALL LEGAL LOADS
(106) YEAR THE BRIDGE WAS REHABILITATED: N/A	(70) BRIDGE POSTING CODE: 5
(42a) SERVICE ON BRIDGE: HIGHWAY	(41) WT POSTING STATUS: OPEN
(42b) UNDER BRIDGE:WATERWAY(28a) NUMBER OF LANES CARRIED BY BRIDGE:2	APPRAISAL
(28b) NUMBER OF LANES UNDER THE BRIDGE: 0	(67) STRUCTURAL EVALUATION: 6
	(68) DECK GEOMETRY: 7
(48) MAXIMUM SPAN LENGTH: 38.1 FT	(69) UNDERCLEARANCE RATING: N
(49) TOTAL BRIDGE LENGTH: 148.0 FT	(71) WATERWAY ADEQUACY: 6
(50a) LEFT SIDEWALK WIDTH: 0.0 FT	(72) APPROACH ROADWAY ALIGNMENT: 8
(50b) RIGHT SIDEWALK WIDTH: 0.0 FT	(36) TRAFFIC SAFETY FEATURES: 1001
(51) BRIDGE CURB TO CURB WIDTH: 40 FT	(113) SCOUR CONDITION RATING: 5
(52) BRIDGE OUT TO OUT WIDTH: 42 FT	RECOMMENDED IMPROVEMENTS
(32) APPROACH ROADWAY (W/ SHLDS) WIDTH: 38.1 FT	(75) TYPE OF WORK: NOT APPLICABLE
(33) BRIDGE MEDIAN: NO MEDIAN	(76) LENGTH OF BRIDGE IMPROVEMENT: N/A
(34) BRIDGE SKEW: 0 DEGREES	(94) BRIDGE IMPROVEMENT COST:
(35) BRIDGE FLARE: NO FLARE	(95) ROADWAY IMPROVEMENT COST:
(520) MIN VERTICAL CLEARANCE OVER RD: NO RESTRICTION	(96) TOTAL PROJECT COST:
(47) MIN HORIZONTAL CLEARANCE ON ROADWAY: 39.7 FT	(97) YEAR OF IMPROVEMENT COST ESTIMATE:
(54a) VERT UNDERCLR: NOT A HIGHWAY OR RAILROAD	
(54b) MIN VERTICAL UNDERCLEARANCE: NOT APPLICABLE	(90) DATE OF LAST REGULAR INSPECTION: 12/30/2019
(55a) HORZ UNDERCLR: NOT A HIGHWAY OR RAILROAD	(91) REGULAR INSPECTION FREQUENCY (MONTHS): 24
(55b) MIN HORZ UNDERCLR ON RIGHT: NOT APPLICABLE	(93b) DATE OF LAST UNDERWATER INSP (MO/YR): /
(56) MIN HORZ UNDERCLR ON LEFT: NOT APPLICABLE	(92b) UNDERWATER INSP FREQUENCY (MONTHS):N(93c) DATE OF SPECIAL INSPECTION (MO/YR):/
(38) NAV CONTROL: NO NAVIGATION CONTROL	(93C) DATE OF SPECIAL INSPECTION (MOTTR).
(39) NAVIGATION VERTICAL CLEARANCE: N/A	
(116) LIFT BRIDGE VERT CLEARANCE: N/A	PRODUCED PURSUANT TO
(40) NAVIGATION HORZ CLEARANCE: N/A	PUBLIC RECORDS REQUEST This document is governed by 23 USC \$400
	This document is covered by 23 USC §409 and its production pursuant to a public
PUBLICATION DATE	document records request does not

NATIONAL BRIDGE INVENTOR TENNESSEE INVENTORY AND APPRAIS	TN
BRIDGE ID NUMBER: 49SR0880067	COUNTY: LAUDERDALE
BRIDGE OWNER: STATE OF TENNESSEE	ROUTE: SR088
FIPS CODE: 00000	SPECIAL CASE: 0
ROAD NAME: HWY. 88	COUNTY SEQUENCE: 1
CROSSING: OVERFLOW	LOG MILE: 22.56
LOCATION: 0.4 MI FR CROCKETT CO LN	SUFFICIENCY RATING: 94.3
	CLASSIFICATION
(16a,b) LATITUDE: N 35.81889 DEGREES	(112) MEETS NBIS BRIDGE LENGTH: YES
(17a,b) LONGITUDE: W 89.36217 DEGREES	(104) NATIONAL HIGHWAY SYSTEM: NOT A NHS ROUTE
(98a) BORDER BRIDGE STATE CODE: N/A	(26) FUNCTIONAL CLASS: RURAL MAJOR COLLECTOR
(98b) PERCENT SHARE: N/A	(101) PARALLEL BRIDGE: NO PARALLEL BRIDGE
(99) BORDER BRIDGE NUMBER: NOT APPLICABLE	(102) TRAFFIC DIR: 2-WAY TRAFFIC
BRIDGE TYPE AND MATERIAL	(103) TEMPORARY BRIDGE: NOT APPLICABLE
(43a) MAIN SPAN MATERIAL: PRESTRESSED CONCRETE CONTINUOUS	(110) NATIONAL TRUCK ROUTE: NOT ON TRUCK NETWORK (37) HISTORICAL CLASS: HISTORICAL SIGNIFICANCE HAS NOT BEEN DETERMINED
(44a) APPR SPAN MATERIAL: NOT APPLICABLE	CONDITION RATINGS
(45) NUMBER OF MAIN SPANS: 4	(58) DECK: 7
(46) NUMBER OF APPROACH SPANS: 0	(59) SUPERSTRUCTURE: 6
(107) TYPE OF DECK: CONCRETE PRECAST PANELS	(60) SUBSTRUCTURE: 7
	(61) STREAM CHANNEL AND CHANNEL PROTECTION: 7
A) TYPE OF SURFACE: MONOLITHIC CONCRETE B) TYPE MEMBRANE: NONE	(62) CULVERT CONDITION (IF APPLICABLE):
B) TYPE MEMBRANE: NONE C) TYPE PROTECTION: EPOXY COATED REINFORCING	DESIGN LOAD AND WEIGHT POSTING
,	(31) DESIGN LOADING: HS-20-44
AGE AND SERVICE	WEIGHT POSTING (2 AXLE VEHICLES): ALL LEGAL LOADS
(27) YEAR THE BRIDGE WAS BUILT: 1985	WEIGHT POSTING (3 OR MORE AXLES): ALL LEGAL LOADS
(106) YEAR THE BRIDGE WAS REHABILITATED: N/A	(70) BRIDGE POSTING CODE: 5
(42a) SERVICE ON BRIDGE:HIGHWAY(42b) UNDER BRIDGE:WATERWAY	(41) WT POSTING STATUS: OPEN
(42b) UNDER BRIDGE:WATERWAY(28a) NUMBER OF LANES CARRIED BY BRIDGE:2	APPRAISAL
(28b) NUMBER OF LANES UNDER THE BRIDGE: 0	(67) STRUCTURAL EVALUATION: 6
	(68) DECK GEOMETRY: 7
	(69) UNDERCLEARANCE RATING: N
(48) MAXIMUM SPAN LENGTH: 38.1 FT (49) TOTAL BRIDGE LENGTH: 148.0 FT	(71) WATERWAY ADEQUACY: 6
(50a) LEFT SIDEWALK WIDTH: 0.0 FT	(72) APPROACH ROADWAY ALIGNMENT: 8
(50b) RIGHT SIDEWALK WIDTH: 0.0 FT	(36) TRAFFIC SAFETY FEATURES: 1001
(51) BRIDGE CURB TO CURB WIDTH: 40 FT	(113) SCOUR CONDITION RATING: 5
(52) BRIDGE OUT TO OUT WIDTH: 42 FT	RECOMMENDED IMPROVEMENTS
(32) APPROACH ROADWAY (W/ SHLDS) WIDTH: 38.1 FT	(75) TYPE OF WORK: NOT APPLICABLE
(33) BRIDGE MEDIAN: NO MEDIAN	(76) LENGTH OF BRIDGE IMPROVEMENT: N/A
(34) BRIDGE SKEW: 0 DEGREES	(94) BRIDGE IMPROVEMENT COST:
(35) BRIDGE FLARE: NO FLARE	(95) ROADWAY IMPROVEMENT COST:
(520) MIN VERTICAL CLEARANCE OVER RD: NO RESTRICTION	(96) TOTAL PROJECT COST: (97) YEAR OF IMPROVEMENT COST ESTIMATE:
(47) MIN HORIZONTAL CLEARANCE ON ROADWAY: 39.7 FT	
(54a) VERT UNDERCLR: NOT A HIGHWAY OR RAILROAD	
(54b) MIN VERTICAL UNDERCLEARANCE: NOT APPLICABLE	(90) DATE OF LAST REGULAR INSPECTION: 12/30/2019
(55a) HORZ UNDERCLR: NOT A HIGHWAY OR RAILROAD	(91) REGULAR INSPECTION FREQUENCY (MONTHS):24(93b) DATE OF LAST UNDERWATER INSP (MO/YR):N/A
(55b) MIN HORZ UNDERCLR ON RIGHT:NOT APPLICABLE(56) MIN HORZ UNDERCLR ON LEFT:NOT APPLICABLE	(93b) DATE OF LAST UNDERWATER INSP (MO/YR): N/A (92b) UNDERWATER INSP FREQUENCY (MONTHS): N
	(92c) DATE OF SPECIAL INSPECTION (MO/YR):
(38) NAV CONTROL: NO NAVIGATION CONTROL	(92c) SPECIAL INSP FREQUENCY (MONTHS):
(39) NAVIGATION VERTICAL CLEARANCE: N/A	
(116) LIFT BRIDGE VERT CLEARANCE: N/A	PRODUCED PURSUANT TO
(40) NAVIGATION HORZ CLEARANCE: N/A	PUBLIC RECORDS REQUEST This document is covered by 23 USC §409
	and its production pursuant to a public
PUBLICATION DATE	document records request does not

NATIONAL BRIDGE INVENTOR TENNESSEE INVENTORY AND APPRAIS	TN
BRIDGE ID NUMBER: 49SR0880069	COUNTY: LAUDERDALE
BRIDGE OWNER: STATE OF TENNESSEE	ROUTE: SR088
FIPS CODE: 00000	SPECIAL CASE: 0
ROAD NAME: HWY. 88	COUNTY SEQUENCE: 1
CROSSING: OVERFLOW	LOG MILE: 22.63
LOCATION: 0.3 MI FR CROCKETT CO LN	SUFFICIENCY RATING: 93.5
IDENTIFICATION	CLASSIFICATION
(16a,b) LATITUDE: N 35.81861 DEGREES	(112) MEETS NBIS BRIDGE LENGTH: YES
(17a,b) LONGITUDE: W 89.36097 DEGREES	(104) NATIONAL HIGHWAY SYSTEM: NOT A NHS ROUTE
(98a) BORDER BRIDGE STATE CODE: N/A	(26) FUNCTIONAL CLASS: RURAL MAJOR COLLECTOR
(98b) PERCENT SHARE: N/A	(101) PARALLEL BRIDGE: NO PARALLEL BRIDGE
(99) BORDER BRIDGE NUMBER: NOT APPLICABLE	(102) TRAFFIC DIR: 2-WAY TRAFFIC
BRIDGE TYPE AND MATERIAL	(103) TEMPORARY BRIDGE: NOT APPLICABLE (110) NATIONAL TRUCK ROUTE: NOT ON TRUCK NETWORK
(43a) MAIN SPAN MATERIAL: PRESTRESSED CONCRETE CONTINUOUS	(110) NATIONAL TRUCK ROUTE: NOT ON TRUCK NETWORK (37) HISTORICAL CLASS: HISTORICAL SIGNIFICANCE HAS NOT BEEN DETERMINED
(44a) APPR SPAN MATERIAL: NOT APPLICABLE	CONDITION RATINGS
(45) NUMBER OF MAIN SPANS: 4 (46) NUMBER OF APPROACH SPANS: 0	(58) DECK: 7
(107) TYPE OF DECK: CONCRETE PRECAST PANELS	(59) SUPERSTRUCTURE: 6
(108) TYPE OF WEARING SURFACE AND DECK PROTECTION:	(60) SUBSTRUCTURE: 7
A) TYPE OF SURFACE: MONOLITHIC CONCRETE	(61) STREAM CHANNEL AND CHANNEL PROTECTION: 7
B) TYPE MEMBRANE: NONE	(62) CULVERT CONDITION (IF APPLICABLE): N
C) TYPE PROTECTION: EPOXY COATED REINFORCING	DESIGN LOAD AND WEIGHT POSTING
AGE AND SERVICE	(31) DESIGN LOADING: HS-20-44
(27) YEAR THE BRIDGE WAS BUILT: 1985	WEIGHT POSTING (2 AXLE VEHICLES): ALL LEGAL LOADS
(106) YEAR THE BRIDGE WAS REHABILITATED: N/A	WEIGHT POSTING (3 OR MORE AXLES): ALL LEGAL LOADS
(42a) SERVICE ON BRIDGE: HIGHWAY	(70) BRIDGE POSTING CODE: 5
(42b) UNDER BRIDGE: WATERWAY	(41) WT POSTING STATUS: OPEN
(28a) NUMBER OF LANES CARRIED BY BRIDGE: 2	
(28b) NUMBER OF LANES UNDER THE BRIDGE: 0	(67) STRUCTURAL EVALUATION: 6
GEOMETRIC DATA	(68) DECK GEOMETRY: 7 (69) UNDERCLEARANCE RATING: N
(48) MAXIMUM SPAN LENGTH: 41.0 FT	(71) WATERWAY ADEQUACY: 6
(49) TOTAL BRIDGE LENGTH: 164.0 FT	(72) APPROACH ROADWAY ALIGNMENT: 8
(50a) LEFT SIDEWALK WIDTH: 0.0 FT	(36) TRAFFIC SAFETY FEATURES: 1001
(50b) RIGHT SIDEWALK WIDTH: 0.0 FT	(113) SCOUR CONDITION RATING: 4
(51) BRIDGE CURB TO CURB WIDTH: 40 FT	RECOMMENDED IMPROVEMENTS
(52) BRIDGE OUT TO OUT WIDTH: 42 FT (32) APPROACH ROADWAY (W/ SHLDS) WIDTH: 38.1 FT	(75) TYPE OF WORK: NOT APPLICABLE
(32) AFFROACT ROADwar (W. Shebs) Width. 36.1 FT	(76) LENGTH OF BRIDGE IMPROVEMENT: N/A
(34) BRIDGE SKEW: 0 DEGREES	(94) BRIDGE IMPROVEMENT COST:
(35) BRIDGE FLARE: NO FLARE	(95) ROADWAY IMPROVEMENT COST:
(520) MIN VERTICAL CLEARANCE OVER RD: NO RESTRICTION	(96) TOTAL PROJECT COST:
(47) MIN HORIZONTAL CLEARANCE ON ROADWAY: 39.7 FT	(97) YEAR OF IMPROVEMENT COST ESTIMATE:
(54a) VERT UNDERCLR: NOT A HIGHWAY OR RAILROAD	INSPECTION DATES
(54b) MIN VERTICAL UNDERCLEARANCE: NOT APPLICABLE	(90) DATE OF LAST REGULAR INSPECTION: 1/27/2020
(55a) HORZ UNDERCLR: NOT A HIGHWAY OR RAILROAD	(91) REGULAR INSPECTION FREQUENCY (MONTHS): 24
(55b) MIN HORZ UNDERCLR ON RIGHT: NOT APPLICABLE	(93b) DATE OF LAST UNDERWATER INSP (MO/YR): N/A
(56) MIN HORZ UNDERCLR ON LEFT: NOT APPLICABLE	(92b) UNDERWATER INSP FREQUENCY (MONTHS):
	(93c) DATE OF SPECIAL INSPECTION (MO/YR): N/A
(38) NAV CONTROL: NO NAVIGATION CONTROL	(92c) SPECIAL INSP_FREQUENCY (MONTHS):
(39) NAVIGATION VERTICAL CLEARANCE:N/A(116) LIFT BRIDGE VERT CLEARANCE:N/A	PRODUCED PURSUANT TO
(110) LIFT BRIDGE VERT CLEARANCE: N/A (40) NAVIGATION HORZ CLEARANCE: N/A	PUBLIC RECORDS REQUEST
	This document is covered by 23 USC §409 and its preduction pursuant to a public
PUBLICATION DATE	and its production pursuant to a public document records request does not

NATIONAL BRIDGE INVENTORY TENNESSEE INVENTORY AND APPRAISAL REPORT TN DEPARTMENT OF TRANSPORTATION			N TDOT DEPARTMENT OF TRANSPORTATION
BRIDGE ID NUMBER: 49SR0880	071	C	OUNTY: LAUDERDALE
BRIDGE OWNER: STATE OF	TENNESSEE		ROUTE: SR088
FIPS CODE: 00000		SPECIA	AL CASE: 0
ROAD NAME: HWY. 88		COUNTY SEC	UENCE: 1
CROSSING: S. FK. FOF	RKED DEER RIVER	LC	DG MILE: 22.79
LOCATION: 0.1 MI FR	CROCKETT CO LN	SUFFICIENCY	RATING: 37.3
IDENTIFI			
(16a,b) LATITUDE:	N 35.81811 DEGREES	(112) MEETS NBIS BRIDGE LENGT	H: Y
(17a,b) LONGITUDE:	W 89.35808 DEGREES	(104) NATIONAL HIGHWAY SYSTEM	M: NOT A NHS ROU
(98a) BORDER BRIDGE STATE CC	DDE: N/A	(26) FUNCTIONAL CLASS:	RURAL MAJOR COLLECT
(98b) PERCENT SHARE:	N/A	(101) PARALLEL BRIDGE:	NO PARALLEL BRID
(99) BORDER BRIDGE NUMBER:	NOT APPLICABLE	(102) TRAFFIC DIR:	2-WAY TRAF
BRIDGE TYPE A		(103) TEMPORARY BRIDGE:	NOT APPLICAE
		(110) NATIONAL TRUCK ROUTE:	NOT ON TRUCK NETWO
(43a) MAIN SPAN MATERIAL: ST		(37) HISTORICAL CLASS: HISTO	ORICAL SIGNIFICANCE HAS
(44a) APPR SPAN MATERIAL: CO	NCREIE	NOT	BEEN DETERMINED
(45) NUMBER OF MAIN SPANS:	3	CONDITION	RATINGS
(46) NUMBER OF APPROACH SPA	-	(58) DECK:	
(107) TYPE OF DECK:	CONCRETE CAST-IN-PLACE	(59) SUPERSTRUCTURE:	

(108) TYPE OF WEARING SURFACE	E AND DECK PROTECTION:
A) TYPE OF SURFACE:	LATEX CONCRETE
B) TYPE MEMBRANE:	NONE
C) TYPE PROTECTION:	NONE

AGE AND SERVICE	
(27) YEAR THE BRIDGE WAS BUILT:	1952
(106) YEAR THE BRIDGE WAS REHABILITATED:	
(42a) SERVICE ON BRIDGE:	HIGHWAY
(42b) UNDER BRIDGE:	WATERWAY
(28a) NUMBER OF LANES CARRIED BY BRIDGE	: 2
(28b) NUMBER OF LANES UNDER THE BRIDGE:	0
GEOMETRIC DATA -	
(48) MAXIMUM SPAN LENGTH:	89.9 FT
(49) TOTAL BRIDGE LENGTH:	1001.0 FT
(50a) LEFT SIDEWALK WIDTH:	0.0 FT
(50b) RIGHT SIDEWALK WIDTH:	0.0 FT
(51) BRIDGE CURB TO CURB WIDTH:	25.9 FT
(52) BRIDGE OUT TO OUT WIDTH:	32.5 FT
(32) APPROACH ROADWAY (W/ SHLDS) WIDTH:	38.1 FT
(33) BRIDGE MEDIAN:	NO MEDIAN
(34) BRIDGE SKEW:	0 DEGREES
(35) BRIDGE FLARE:	NO FLARE
(520) MIN VERTICAL CLEARANCE OVER RD:	
(47) MIN HORIZONTAL CLEARANCE ON ROADW	
(54a) VERT UNDERCLR: NOT A HIGHV	
(54b) MIN VERTICAL UNDERCLEARANCE:	NOT APPLICABLE
(55a) HORZ UNDERCLR: NOT A HIGHW	VAY OR RAILROAD
(55b) MIN HORZ UNDERCLR ON RIGHT:	NOT APPLICABLE
(56) MIN HORZ UNDERCLR ON LEFT:	NOT APPLICABLE
NAVIGATION DATA	
-	GATION CONTROL
(39) NAVIGATION VERTICAL CLEARANCE:	N/A
(116) LIFT BRIDGE VERT CLEARANCE:	N/A
(40) NAVIGATION HORZ CLEARANCE:	N/A



YES

NOT A NHS ROUTE

RURAL MAJOR COLLECTOR **NO PARALLEL BRIDGE** 2-WAY TRAFFIC NOT APPLICABLE

NOT ON TRUCK NETWORK

(95) ROADWAY IMPROVEMENT COST: \$140,000.00 (96) TOTAL PROJECT COST: \$2,099,000.00 (97) YEAR OF IMPROVEMENT COST ESTIMATE: 2020 INSPECTION DATES (90) DATE OF LAST REGULAR INSPECTION: 1/22/2020 (91) REGULAR INSPECTION FREQUENCY (MONTHS): 24 (93b) DATE OF LAST UNDERWATER INSP (MO/YR): N/A (92b) UNDERWATER INSP FREQUENCY (MONTHS): Ν (93c) DATE OF SPECIAL INSPECTION (MO/YR):

(92c) SPECIAL INSP FREQUENCY (MONTHS):

PRODUCED PURSUANT TO PUBLIC RECORDS REQUEST This document is covered by 23 USC §409 and its production pursuant to a public document records request does not waive the provisions of §409

N/A

Ν

PUBLICATION DATE 19-Mar-20

NATIONAL BRIDGE INVENTORY TENNESSEE INVENTORY AND APPRAISAL REPORT TN DEPARTMENT OF TRANSPORTATION		
BRIDGE ID NUMBER: 49SR0880073	COUNTY: LAUDERDALE	
BRIDGE OWNER: STATE OF TENNESSEE	ROUTE: SR181	
FIPS CODE: 00000	SPECIAL CASE: 0	
ROAD NAME: GREAT RIVER RD.	COUNTY SEQUENCE: 1	
CROSSING: SR 88 & OBION RIVER	LOG MILE: 0.35	
LOCATION: JUNCTION OF SR88 & SR181	SUFFICIENCY RATING: 89.5	
IDENTIFICATION	CLASSIFICATION	
(16a,b) LATITUDE: N 35.91892 DEGREES	(112) MEETS NBIS BRIDGE LENGTH: YES	
(17a,b) LONGITUDE: W 89.60819 DEGREES	(104) NATIONAL HIGHWAY SYSTEM: NOT A NHS ROUTE	
(98a) BORDER BRIDGE STATE CODE: N/A	(26) FUNCTIONAL CLASS: RURAL MAJOR COLLECTOR	
(98b) PERCENT SHARE: N/A	(101) PARALLEL BRIDGE: NO PARALLEL BRIDGE	
(99) BORDER BRIDGE NUMBER: NOT APPLICABLE	(102) TRAFFIC DIR: 2-WAY TRAFFIC	
BRIDGE TYPE AND MATERIAL	(103) TEMPORARY BRIDGE: NOT APPLICABLE (110) NATIONAL TRUCK ROUTE: NOT ON TRUCK NETWORK	
(43a) MAIN SPAN MATERIAL: STEEL CONTINUOUS	(110) NATIONAL TRUCK ROUTE: NOT ON TRUCK NETWORK (37) HISTORICAL CLASS: HISTORICAL SIGNIFICANCE HAS	
(44a) APPR SPAN MATERIAL: NOT APPLICABLE	(37) HISTORICAL CLASS. HISTORICAL SIGNIFICANCE HAS NOT BEEN DETERMINED	
(45) NUMBER OF MAIN SPANS: 9	(58) DECK: 7	
(46) NUMBER OF APPROACH SPANS: 0	(59) SUPERSTRUCTURE: 8	
(107) TYPE OF DECK: CONCRETE PRECAST PANELS (108) TYPE OF WEARING SURFACE AND DECK PROTECTION:	(60) SUBSTRUCTURE: 7	
A) TYPE OF SURFACE: MONOLITHIC CONCRETE	(61) STREAM CHANNEL AND CHANNEL PROTECTION: 6	
B) TYPE MEMBRANE: NONE	(62) CULVERT CONDITION (IF APPLICABLE):	
C) TYPE PROTECTION: EPOXY COATED REINFORCING	DESIGN LOAD AND WEIGHT POSTING	
	(31) DESIGN LOADING: HS-20-44	
AGE AND SERVICE	WEIGHT POSTING (2 AXLE VEHICLES): ALL LEGAL LOADS	
(27) YEAR THE BRIDGE WAS BUILT: 1995	WEIGHT POSTING (3 OR MORE AXLES): ALL LEGAL LOADS	
(106) YEAR THE BRIDGE WAS REHABILITATED: N/A	(70) BRIDGE POSTING CODE: 5	
(42a) SERVICE ON BRIDGE: HIGHWAY	(41) WT POSTING STATUS: OPEN	
(42b) UNDER BRIDGE: HIGHWAY-WATERWAY (28a) NUMBER OF LANES CARRIED BY BRIDGE: 2	APPRAISAL	
(28b) NUMBER OF LANES UNDER THE BRIDGE: 2	(67) STRUCTURAL EVALUATION: 7	
	(68) DECK GEOMETRY: 9	
	(69) UNDERCLEARANCE RATING: 6	
(48) MAXIMUM SPAN LENGTH: 111.9 FT (49) TOTAL BRIDGE LENGTH: 983.9 FT	(71) WATERWAY ADEQUACY: 8	
(50a) LEFT SIDEWALK WIDTH: 0.0 FT	(72) APPROACH ROADWAY ALIGNMENT: 6	
(50b) RIGHT SIDEWALK WIDTH: 0.0 FT	(36) TRAFFIC SAFETY FEATURES: 1000	
(51) BRIDGE CURB TO CURB WIDTH: 47.9 FT	(113) SCOUR CONDITION RATING: 8	
(52) BRIDGE OUT TO OUT WIDTH: 50.2 FT	RECOMMENDED IMPROVEMENTS	
(32) APPROACH ROADWAY (W/ SHLDS) WIDTH: 60.0 FT	(75) TYPE OF WORK: NOT APPLICABLE	
(33) BRIDGE MEDIAN: NO MEDIAN	(76) LENGTH OF BRIDGE IMPROVEMENT: N/A	
(34) BRIDGE SKEW: 20 DEGREES	(94) BRIDGE IMPROVEMENT COST:	
(35) BRIDGE FLARE: NO FLARE	(95) ROADWAY IMPROVEMENT COST:	
(520) MIN VERTICAL CLEARANCE OVER RD: NO RESTRICTION	(96) TOTAL PROJECT COST:	
(47) MIN HORIZONTAL CLEARANCE ON ROADWAY: 47.9 FT	(97) YEAR OF IMPROVEMENT COST ESTIMATE:	
(54a) VERT UNDERCLR: HIGHWAY BENEATH BRIDGE	INSPECTION DATES	
(54b) MIN VERTICAL UNDERCLEARANCE: 16.77 FT	(90) DATE OF LAST REGULAR INSPECTION: 2/25/2020	
(55a) HORZ UNDERCLR: HIGHWAY BENEATH BRIDGE	(91) REGULAR INSPECTION FREQUENCY (MONTHS): 24	
(55b) MIN HORZ UNDERCLR ON RIGHT: 9.84 FT	(93b) DATE OF LAST UNDERWATER INSP (MO/YR): 08/2019	
(56) MIN HORZ UNDERCLR ON LEFT: NOT APPLICABLE	(92b) UNDERWATER INSP FREQUENCY (MONTHS): Y60	
	(93c) DATE OF SPECIAL INSPECTION (MO/YR): N/A	
(38) NAV CONTROL: NO NAVIGATION CONTROL	(92c) SPECIAL INSP_FREQUENCY (MONTHS):	
(39) NAVIGATION VERTICAL CLEARANCE: N/A (116) LIFT BRIDGE VERT CLEARANCE: N/A	PRODUCED PURSUANT TO	
(40) NAVIGATION HORZ CLEARANCE: N/A	PUBLIC RECORDS REQUEST	
	This document is covered by 23 USC §409	
PUBLICATION DATE	and its production pursuant to a public	

PUBLICATION DATE 19-Mar-20

PUBLIC RECORDS REQUEST This document is covered by 23 USC §40 and its production pursuant to a public document records request does not waive the provisions of §409

NATIONAL BRIDGE INVENTOR TENNESSEE INVENTORY AND APPRAIS	TN	
BRIDGE ID NUMBER: 49580440001	COUNTY: LAUDERDALE	
BRIDGE OWNER: STATE OF TENNESSEE	ROUTE: SR208	
FIPS CODE: 63340	SPECIAL CASE: 0	
ROAD NAME: CLEVELAND ST.	COUNTY SEQUENCE: 1	
CROSSING: CANE CREEK	LOG MILE: 0.96	
LOCATION: 0.5 MI. S OF SR-3 JCT.	SUFFICIENCY RATING: 85.0	
(16a,b) LATITUDE: N 35.75869 DEGREES	(112) MEETS NBIS BRIDGE LENGTH: YES	
(17a,b) LONGITUDE: W 89.53847 DEGREES	(104) NATIONAL HIGHWAY SYSTEM: NOT A NHS ROUTE	
(98a) BORDER BRIDGE STATE CODE: N/A	(26) FUNCTIONAL CLASS: URBAN MINOR ARTERIAL	
(98b) PERCENT SHARE: N/A	(101) PARALLEL BRIDGE: NO PARALLEL BRIDGE	
(99) BORDER BRIDGE NUMBER: NOT APPLICABLE	(102) TRAFFIC DIR: 2-WAY TRAFFIC	
	(103) TEMPORARY BRIDGE: NOT APPLICABLE	
	(110) NATIONAL TRUCK ROUTE: NOT ON TRUCK NETWORK	
(43a) MAIN SPAN MATERIAL: CONCRETE CONTINUOUS (44a) APPR SPAN MATERIAL: NOT APPLICABLE	(37) HISTORICAL CLASS: HISTORICAL SIGNIFICANCE HAS NOT BEEN DETERMINED	
(45) NUMBER OF MAIN SPANS:3(46) NUMBER OF APPROACH SPANS:0	(58) DECK: N	
(107) TYPE OF DECK: NOT APPLICABLE	(59) SUPERSTRUCTURE: N	
(108) TYPE OF WEARING SURFACE AND DECK PROTECTION:	(60) SUBSTRUCTURE: N	
A) TYPE OF SURFACE: NOT APPLICABLE	(61) STREAM CHANNEL AND CHANNEL PROTECTION: 6	
B) TYPE MEMBRANE: NOT APPLICABLE	(62) CULVERT CONDITION (IF APPLICABLE): 5	
C) TYPE PROTECTION: NOT APPLICABLE	DESIGN LOAD AND WEIGHT POSTING	
,	(31) DESIGN LOADING: HS-20-44	
AGE AND SERVICE	WEIGHT POSTING (2 AXLE VEHICLES): ALL LEGAL LOADS	
(27) YEAR THE BRIDGE WAS BUILT: 1978	WEIGHT POSTING (2 OR MORE AXLES): ALL LEGAL LOADS	
(106) YEAR THE BRIDGE WAS REHABILITATED: N/A	(70) BRIDGE POSTING CODE: 5	
(42a) SERVICE ON BRIDGE: HIGHWAY	(41) WT POSTING STATUS: OPEN	
(42b) UNDER BRIDGE: WATERWAY	APPRAISAL	
(28a) NUMBER OF LANES CARRIED BY BRIDGE: 2	(67) STRUCTURAL EVALUATION: 5	
(28b) NUMBER OF LANES UNDER THE BRIDGE: 0	(67) STRUCTURAL EVALUATION. 5	
GEOMETRIC DATA	(69) UNDERCLEARANCE RATING:	
(48) MAXIMUM SPAN LENGTH: 15.1 FT	(71) WATERWAY ADEQUACY: 6	
(49) TOTAL BRIDGE LENGTH: 48.9 FT	(72) APPROACH ROADWAY ALIGNMENT: 8	
(50a) LEFT SIDEWALK WIDTH: 0.0 FT	(36) TRAFFIC SAFETY FEATURES: 1011	
(50b) RIGHT SIDEWALK WIDTH: 0.0 FT	(113) SCOUR CONDITION RATING: 8	
(51) BRIDGE CURB TO CURB WIDTH: UNDER FILL	RECOMMENDED IMPROVEMENTS	
(52) BRIDGE OUT TO OUT WIDTH: UNDER FILL	(75) TYPE OF WORK: NOT APPLICABLE	
(32) APPROACH ROADWAY (W/ SHLDS) WIDTH: 44.0 FT	(76) LENGTH OF BRIDGE IMPROVEMENT: N/A	
(33) BRIDGE MEDIAN: NO MEDIAN	(94) BRIDGE IMPROVEMENT COST:	
(34) BRIDGE SKEW: 0 DEGREES	(95) ROADWAY IMPROVEMENT COST:	
(35) BRIDGE FLARE: NO FLARE	(96) TOTAL PROJECT COST:	
(520) MIN VERTICAL CLEARANCE OVER RD: NO RESTRICTION	(96) YEAR OF IMPROVEMENT COST ESTIMATE:	
(47) MIN HORIZONTAL CLEARANCE ON ROADWAY: 44.0 FT		
(54a) VERT UNDERCLR: NOT A HIGHWAY OR RAILROAD		
(54b) MIN VERTICAL UNDERCLEARANCE: NOT APPLICABLE	(90) DATE OF LAST REGULAR INSPECTION: 1/8/2020	
(55a) HORZ UNDERCLR: NOT A HIGHWAY OR RAILROAD	(91) REGULAR INSPECTION FREQUENCY (MONTHS): 24	
(55b) MIN HORZ UNDERCLR ON RIGHT: NOT APPLICABLE	(93b) DATE OF LAST UNDERWATER INSP (MO/YR): N/A	
(56) MIN HORZ UNDERCLR ON LEFT: NOT APPLICABLE	(92b) UNDERWATER INSP FREQUENCY (MONTHS): N	
(38) NAV CONTROL: NO NAVIGATION CONTROL	(93c) DATE OF SPECIAL INSPECTION (MO/YR): N/A	
	(92c) SPECIAL INSP FREQUENCY (MONTHS): N	
(39) NAVIGATION VERTICAL CLEARANCE: N/A (116) LIFT BRIDGE VERT CLEARANCE: N/A	PRODUCED PURSUANT TO	
(110) LIFT BRIDGE VERT CLEARANCE:N/A(40) NAVIGATION HORZ CLEARANCE:N/A	PUBLIC RECORDS REQUEST	
	This document is covered by 23 USC §409	
PUBLICATION DATE	and its production pursuant to a public document records request does not	

NATIONAL BRIDGE INVENTORY **TENNESSEE INVENTORY AND APPRAISAL REPORT**





SPECIAL CASE: 0 COUNTY SEQUENCE: 1 LOG MILE: 1.70 SUFFICIENCY RATING: 89.9 - CLASSIFICATION -NOT A NHS ROUTE URBAN COLLECTOR **NO PARALLEL BRIDGE** 2-WAY TRAFFIC NOT APPLICABLE NOT ON TRUCK NETWORK HISTORICAL SIGNIFICANCE HAS

YES

CONDITION RATINGS		
(58) DECK:	Ν	
(59) SUPERSTRUCTURE:	Ν	
(60) SUBSTRUCTURE:	Ν	
(61) STREAM CHANNEL AND CHANNEL PROTECTION:	6	
(62) CULVERT CONDITION (IF APPLICABLE):	6	
DESIGN LOAD AND WEIGHT POSTING		
(31) DESIGN LOADING:	H-15-44	
WEIGHT POSTING (2 AXLE VEHICLES): ALL LEG	AL LOADS	
WEIGHT POSTING (3 OR MORE AXLES): ALL LEG	AL LOADS	
(70) BRIDGE POSTING CODE:	5	
(41) WT POSTING STATUS: OPEN		
APPRAISAL		
(67) STRUCTURAL EVALUATION:	6	
(68) DECK GEOMETRY:	Ν	
(69) UNDERCLEARANCE RATING:	Ν	
(71) WATERWAY ADEQUACY:	6	
(72) APPROACH ROADWAY ALIGNMENT:		
(36) TRAFFIC SAFETY FEATURES:	0000	
(113) SCOUR CONDITION RATING:	8	
RECOMMENDED IMPROVEMENTS		
(75) TYPE OF WORK: NOT APPLICABLE		
(76) LENGTH OF BRIDGE IMPROVEMENT:	N/A	
(94) BRIDGE IMPROVEMENT COST:		
(95) ROADWAY IMPROVEMENT COST:		
(96) TOTAL PROJECT COST:		
(97) YEAR OF IMPROVEMENT COST ESTIMATE:		
INSPECTION DATES		
(90) DATE OF LAST REGULAR INSPECTION:	1/7/2020	
(91) REGULAR INSPECTION FREQUENCY (MONTHS):	24	
(93b) DATE OF LAST UNDERWATER INSP (MO/YR):		
(92b) UNDERWATER INSP FREQUENCY (MONTHS):		
(93c) DATE OF SPECIAL INSPECTION (MO/YR):	N/A	

PRODUCED PURSUANT TO PUBLIC RECORDS REQUEST This document is covered by 23 USC §409 and its production pursuant to a public document records request does not waive the provisions of §409

Ν

PUBLICATION DATE 19-Mar-20

NATIONAL BRIDGE INVENTORY	
TENNESSEE INVENTORY AND APPRAISAL REPORT	

N/A

BRIDGE ID NUMBER: 49E00200003

FIPS CODE: 63340

(40) NAVIGATION HORZ CLEARANCE:

BRIDGE OWNER: STATE OF TENNESSEE

ROAD NAME: S. WASHINGTON ST.

LOCATION: 0.08 MI. S OF SR-19 JCT.

IDENTIFICATION

CROSSING: HYDE CREEK



COUNTY: LAUDERDALE ROUTE: SR209

SPECIAL CASE: 0

COUNTY SEQUENCE: 1

LOG MILE: 5.15

SUFFICIENCY RATING: 93.4

CLASSIFICATION -

IDENTIFICATION	CLASSIFICATION
(16a,b) LATITUDE: N 35.72403 DEGREES	(112) MEETS NBIS BRIDGE LENGTH: YES
(17a,b) LONGITUDE: W 89.54653 DEGREES	(104) NATIONAL HIGHWAY SYSTEM: NOT A NHS ROUTE
(98a) BORDER BRIDGE STATE CODE: N/A	(26) FUNCTIONAL CLASS: URBAN MINOR ARTERIAL
(98b) PERCENT SHARE: N/A	(101) PARALLEL BRIDGE: NO PARALLEL BRIDGE
(99) BORDER BRIDGE NUMBER: NOT APPLICABLE	(102) TRAFFIC DIR: 2-WAY TRAFFIC
BRIDGE TYPE AND MATERIAL	(103) TEMPORARY BRIDGE: NOT APPLICABLE
	(110) NATIONAL TRUCK ROUTE: NOT ON TRUCK NETWORK
(43a) MAIN SPAN MATERIAL: CONCRETE	(37) HISTORICAL CLASS: HISTORICAL SIGNIFICANCE HAS
(44a) APPR SPAN MATERIAL: NOT APPLICABLE	NOT BEEN DETERMINED
(45) NUMBER OF MAIN SPANS: 2	CONDITION RATINGS
(46) NUMBER OF APPROACH SPANS: 0	(58) DECK: 6
(107) TYPE OF DECK: CONCRETE CAST-IN-PLACE	(59) SUPERSTRUCTURE: 7
(108) TYPE OF WEARING SURFACE AND DECK PROTECTION:	(60) SUBSTRUCTURE: 6
A) TYPE OF SURFACE: ASPHALT	(61) STREAM CHANNEL AND CHANNEL PROTECTION: 6
B) TYPE MEMBRANE: NONE	(62) CULVERT CONDITION (IF APPLICABLE): N
C) TYPE PROTECTION: NONE	DESIGN LOAD AND WEIGHT POSTING
AGE AND SERVICE	(31) DESIGN LOADING: H-20-44
	WEIGHT POSTING (2 AXLE VEHICLES): ALL LEGAL LOADS
(27) YEAR THE BRIDGE WAS BUILT:1936(106) YEAR THE BRIDGE WAS REHABILITATED:N/A	WEIGHT POSTING (3 OR MORE AXLES): ALL LEGAL LOADS
(42a) SERVICE ON BRIDGE: HIGHWAY-PEDESTRIAN	(70) BRIDGE POSTING CODE: 5
(42b) UNDER BRIDGE: WATERWAY	(41) WT POSTING STATUS: OPEN
(28a) NUMBER OF LANES CARRIED BY BRIDGE: 2	APPRAISAL
(28b) NUMBER OF LANES UNDER THE BRIDGE: 0	(67) STRUCTURAL EVALUATION: 6
	(68) DECK GEOMETRY: 5
GEOMETRIC DATA	(69) UNDERCLEARANCE RATING: N
(48) MAXIMUM SPAN LENGTH: 28.9 FT	(71) WATERWAY ADEQUACY: 6
(49) TOTAL BRIDGE LENGTH: 57.1 FT	(72) APPROACH ROADWAY ALIGNMENT: 8
(50a) LEFT SIDEWALK WIDTH: 4.9 FT	(36) TRAFFIC SAFETY FEATURES: 0111
(50b) RIGHT SIDEWALK WIDTH: 4.9 FT	(113) SCOUR CONDITION RATING: 4
(51) BRIDGE CURB TO CURB WIDTH: 40 FT	RECOMMENDED IMPROVEMENTS
(52) BRIDGE OUT TO OUT WIDTH: 52.5 FT	(75) TYPE OF WORK: NOT APPLICABLE
(32) APPROACH ROADWAY (W/ SHLDS) WIDTH: 36.1 FT	(76) LENGTH OF BRIDGE IMPROVEMENT: N/A
(33) BRIDGE MEDIAN: NO MEDIAN	(94) BRIDGE IMPROVEMENT COST:
(34) BRIDGE SKEW: 0 DEGREES	(95) ROADWAY IMPROVEMENT COST:
(35) BRIDGE FLARE: NO FLARE	(96) TOTAL PROJECT COST:
(520) MIN VERTICAL CLEARANCE OVER RD: NO RESTRICTION	(97) YEAR OF IMPROVEMENT COST ESTIMATE:
(47) MIN HORIZONTAL CLEARANCE ON ROADWAY: 39.7 FT (54a) VERT UNDERCLR: NOT A HIGHWAY OR RAILROAD	INSPECTION DATES
(54b) MIN VERTICAL UNDERCLEARANCE: NOT APPLICABLE (55a) HORZ UNDERCLR: NOT A HIGHWAY OR RAILROAD	(90) DATE OF LAST REGULAR INSPECTION:1/8/2020(91) REGULAR INSPECTION FREQUENCY (MONTHS):24
(55b) MIN HORZ UNDERCLR. NOT A HIGHWAY OR RAILROAD	
(56) MIN HORZ UNDERCLR ON RIGHT. NOT APPLICABLE	(93b) DATE OF LAST UNDERWATER INSP (MO/YR): N/A (92b) UNDERWATER INSP FREQUENCY (MONTHS): N
	(93c) DATE OF SPECIAL INSPECTION (MO/YR): N/A
(38) NAV CONTROL: NO NAVIGATION CONTROL	(92c) SPECIAL INSP FREQUENCY (MONTHS):
(39) NAVIGATION VERTICAL CLEARANCE: N/A	
(116) LIFT BRIDGE VERT CLEARANCE: N/A	PRODUCED PURSUANT TO
. ,	PUBLIC RECORDS REOUEST

PUBLICATION DATE 19-Mar-20

PUBLIC RECORDS REQUEST This document is covered by 23 USC §409 and its production pursuant to a public document records request does not waive the provisions of §409

(17a,b) LONGITUDE: W 89.52258 DEGREES (17a,b) LONGITUDE: W 89.52258 DEGREES (98a) BORDER BRIDGE STATE CODE: N/A (98b) PERCENT SHARE: N/A (99b) BORDER BRIDGE NUMBER: NOT APPLICABLE (101) PARALLEL BRIDGE: NOT APPLICABLE (102) TRAFFIC DIR: 2-WAY TRAFFIC (103) TEMPORARY BRIDGE: NOT APPLICABLE (104) NATIONAL HIGHWAY SYSTEM: NOT A NHS ROUTE (104) NATIONAL CLASS: URBAN MINOR ARTERIAL (101) PARALLEL BRIDGE: NOT APPLICABLE (102) TRAFFIC DIR: 2-WAY TRAFFIC (103) TEMPORARY BRIDGE: NOT APPLICABLE (104) NATIONAL TRUCK ROUTE: NOT ON TRUCK NETWORK (37) HISTORICAL CLASS: HISTORICAL SIGNIFICANCE HAS NOT BEEN DETERMINED (46) NUMBER OF MAIN SPANS: 0 (46) NUMBER OF APPROACH SPANS: 0 (107) TYPE OF DECK: CONCRETE CAST-IN-PLACE (108) TYPE OF WEARING SURFACE AND DECK PROTECTION: 6 (109) TYPE OF SURFACE: ASPHALT B) TYPE MEMBRANE: PREFORMED FABRIC (27) YEAR THE BRIDGE WAS BUILT: 1924 (106) YEAR THE BRIDGE WAS BUILT: 1924 <th>NATIONAL BRIDGE INVENTOR TENNESSEE INVENTORY AND APPRAIS</th> <th>TNI</th>	NATIONAL BRIDGE INVENTOR TENNESSEE INVENTORY AND APPRAIS	TNI
FIPS CODE: 63340 SPECIAL CASE: 0 ROAD MAKE: N.MIN ST. CROSSING: CARE CREEK COUNTS SECUENCE: 1 LOCATION: 1.03 M. N OF SR-208 JCT. LOCATION: 1.03 M. N OF SR-208 JCT. IDENTIFICATION IDENTIFICATION IDENTIFICATION N S 75975 DEGREES (172) MEDITIFICATION VICANUEL SERVICE (180) DERGENT HARE: N A (190) PERCENT HARE: N A (100) PERCENT HARE: N A (101) PARALLE BRIDGE: NOT APPLICABLE (101) PARALLE BRIDGE: NOT APPLICABLE (103) MAIN SPAN MATERIAL: NOT APPLICABLE NOT APPLICABLE (103) TYPE OF MEARING SURFACE AND DECK FROMED FABRIC NOT APPLICABLE (103) TYPE OF MEARING SURFACE AND DECK FROMED FABRIC (103) TEMPORARY BRIDGE: NOT APPLICABLE (101) TYPE OF DECK: CONDITION RATINGS 6 (103) TYPE OF MEARING SURFACE AND DECK FROMED FABRIC (03) SURFACE AND CARANEL PROTECTION: 6 (104) NUMBER OF LANES DURFACE AND DECK FROMED FABRIC (03) SURFACE AND CARANEL PROTECTION: 6 (103) TYPE OF DECK: CONDITION IN FAPLICABLE: (104) STEAM CHANNEL AND CHANNEL PROTECTION: 6 (103) TYPE OF MERIDE: NO MERIDE: (104) STEAM CHANNEL AND CHANNEL PROTEC	BRIDGE ID NUMBER: 49E00210005	COUNTY: LAUDERDALE
CADD NAME: IN MAIN ST. COUNTY SEQUENCE: I CODDENT FLOATION SUPPOLENCY RATING: 83.9 IDENTIFICATION CLASSIFICATION (10b) LATTUDE: N 35.75975 DEGREES (10b) DEGR TYPE AND MATERIAL: NOT A PPLICABLE (10b) APPR SPAN MATERIAL: NOT APPLICABLE (10b) NATERIAL: NOT APPLICABLE (10b) NATERIAL: CONCRETE CAST-IN-PLACE (10b) TYPE OF WEARING SURFACE AND DECK PROTECTION: (10b) SURFACE AND DECK PROTECTION: (10b) YEAR THE BRIDGE WAS BULT: 123 (10b) YEAR THE BRIDGE WAS BULT: 124 (10b) YEAR THE BRIDGE WAS BULT: 123 (10b) YEAR THE BRIDGE WAS BULT: 123 (10b) YEAR THE BRIDGE WAS BULT: 124 (10b) YEAR THE BRIDGE WAS BULT: 129 (10b) YEAR THE BRIDGE WAS BULT: 129 (10b) YE	BRIDGE OWNER: STATE OF TENNESSEE	ROUTE: SR209
CROSING: CARE CREEK LOCATION: 1.03 ML N OF SR-209 JCT. IDENTIFICATION IDENTIFICA	FIPS CODE: 63340	SPECIAL CASE: 0
LOCATION: 1.03 MIL NO F SR-208 JCT. IDENTIFICATION	ROAD NAME: N. MAIN ST.	COUNTY SEQUENCE: 1
IDENTIFICATION CLASSIFICATION (16a,b) LATTUDE: N 35.75975 DEGREES (17a,b) LONGTUDE: W 85.5258 DEGREES N/A (19a) DATODE: W 85.5258 DEGREES N/A (19a) DATODE: W 85.5258 DEGREES N/A (19a) DATODE: NOT APPLICABLE NOT ANERNALLE BRIDGE NOT APPLICABLE (19a) MAINSPAN MATERIAL: CONCRETE NOT APPLICABLE NOT APPLICABLE (19a) MUMBER OF APPROACH SPANS: 0 OT APPLICABLE NOT APPLICABLE (19a) MUMBER OF APPROACH SPANS: 0 (19) TOTADE CONCRETE 0 (19) WIMER OF APPROACH SPANS: 0 (19) SUPERSTRUCTURE: 6 (19) WIMER OF APPROACH SPANS: 0 (19) SUPERSTRUCTURE: 6 (10) TYPE OF WEARING SURFACE AND DECK PROTECTION: ASPHAIT (19) APPLICABLE (10) AND APPLICABLE: N (10) TYPE OF VEARING: PREFORMED FABRIC (19) APPLICABLE (10) AND APPLICABLE (10) NOTA APP	CROSSING: CANE CREEK	LOG MILE: 8.09
(16ab.) LATTUDE: N 35.7975 DEGREES (112) METS NBIS BRIDGE LENGTH: YES (17ab.) LONGITUDE: W 89.52256 DEGREES (104) NATIONAL CLASS: UBBAN MINOR ARTERIAL (196b) PERCENT SHARE: NA (101) PARALLEL BRIDGE: NO PARALLEL BRIDGE WB AN MINOR ARTERIAL (190) DARDER BRIDGE LENGTH: NOT APPLICABLE (101) PARALLEL BRIDGE: NO PARALLEL BRIDGE NO TAPPLICABLE (43) MAN SPAN MATERIAL: CONCRETE CAST-IN-PLACE (103) TEMPORARY BRIDGE: NOT APPLICABLE (43) MAN SPAN MATERIAL: CONCRETE CAST-IN-PLACE (101) NATIONAL TRUCK ROUCK NETWORK (31) TEMPORARY BRIDGE: NOT APPLICABLE (44) NUMBER OF APPRACCE: CONCRETE CAST-IN-PLACE (50) DECK: (50) SUBSTRUCTURE: 6 (103) TYPE OF WEARING SURFACE AND DECK PROTECTION: ASPALT (50) SUBSTRUCTURE: 6 (104) YEAR THE BRIDGE WAS REHABILITED: 1924 (160) STRUCTURE: (160) STRUCTURE: (161) STRUCTURE: (162) CULVER TOODING (164 AND CHAINNEL AND	LOCATION: 1.03 MI. N OF SR-208 JCT.	SUFFICIENCY RATING: 89.9
(17ab) LONGITUDE: W 89.52258 DEGREES (101) INTIGNAL HIGHWAY SYSTEM: NOT A NHS ROUTE (98) BORDER BRIDGE STATE CODE: NA (25) FUNCTIONAL CLASS: URBAM MINOR ARTERIAL (98) DERGET TYPE AND MATERIAL: NOT APPLICABLE NOT APPLICABLE NOT APPLICABLE (43) MAIN SPAN MATERIAL: CONCRETE (101) PRAFLIEL BRIDGE: NOT APPLICABLE (443) MAIN SPAN MATERIAL: CONCRETE (101) INTION RATINGS (103) TEMPORARY BRIDGE: NOT APPLICABLE (46) NUMBER OF ARINS SURFACE: AD STREAM CLASS: (101) INTION RATINGS 6 (103) TYPE OF DEGK: CONCRETE CAST-IN-PLACE (60) SUBSTRUCTURE: 6 (103) TYPE OF MRIDGE: MERIOR 6 (103) TEMPORAL HIGHWAY SYSTEM: 6 (104) TYPE OF DEGK: CONCRETE CAST-IN-PLACE (60) SUBSTRUCTURE: 6 (105) TYPE OF MERIORE: PREFORMED FASH (60) SUBSTRUCTURE: 6 (104) DYPE OF MRIDGE: MERIORE: MERIORE: 141.EEGA LOADS (104) MAINUMBER OF LANES DARRED BY BRIDGE: 109 (103) TEMORAL HIGHWAY SYSTEM: 6 (105) TYPE OF DEGK: MERIORE: MERIORE: (104) THE OF STING G ANCE VEHICLES): ALL EEGA LOADS	IDENTIFICATION	CLASSIFICATION
(17ab) LONGITUDE: W 89.52258 DEGREES (101) INTIGNAL HIGHWAY SYSTEM: NOT A NHS ROUTE (98) BORDER BRIDGE STATE CODE: NA (25) FUNCTIONAL CLASS: URBAM MINOR ARTERIAL (98) DERGET TYPE AND MATERIAL: NOT APPLICABLE NOT APPLICABLE NOT APPLICABLE (43) MAIN SPAN MATERIAL: CONCRETE (101) PRAFLIEL BRIDGE: NOT APPLICABLE (443) MAIN SPAN MATERIAL: CONCRETE (101) INTION RATINGS (103) TEMPORARY BRIDGE: NOT APPLICABLE (46) NUMBER OF ARINS SURFACE: AD STREAM CLASS: (101) INTION RATINGS 6 (103) TYPE OF DEGK: CONCRETE CAST-IN-PLACE (60) SUBSTRUCTURE: 6 (103) TYPE OF MRIDGE: MERIOR 6 (103) TEMPORAL HIGHWAY SYSTEM: 6 (104) TYPE OF DEGK: CONCRETE CAST-IN-PLACE (60) SUBSTRUCTURE: 6 (105) TYPE OF MERIORE: PREFORMED FASH (60) SUBSTRUCTURE: 6 (104) DYPE OF MRIDGE: MERIORE: MERIORE: 141.EEGA LOADS (104) MAINUMBER OF LANES DARRED BY BRIDGE: 109 (103) TEMORAL HIGHWAY SYSTEM: 6 (105) TYPE OF DEGK: MERIORE: MERIORE: (104) THE OF STING G ANCE VEHICLES): ALL EEGA LOADS		
(a) (a) (b) PARALLEL BRIDGE: NO PARALLEL BRIDGE: (b) BRIDGE TYPE AND MATERIAL (c)		
(99) BORDER BRIDGE NUMBER: NOT APPLICABLE (102) TRAFFIC DIR: 2-WAY TRAFFIC (43) MUNE NAMTERIAL: CONCRETE (102) TRAFFIC DIR: 2-WAY TRAFFIC (43) MUNE NAMTERIAL: NOT APPLICABLE (102) TRAFFIC DIR: 2-WAY TRAFFIC (43) MUNE NOT APPLOADLE NOT APPLICABLE (103) TEMPORARY BRIDGE: NOT APPLICABLE (44) MUMBER OF MAIN SPANS: 0 0 (58) DECK: 6 (100) TYPE OF WEARING SURFACE AND DECK PROTECTION: ASPHALT (59) SUPERTRUCTURE: 6 (100) TYPE OF SURFACE: ASPHALT (102) CLVERT CONDITION (IF APPLICABLE): N (101) TYPE OF WEARING SURFACE AND DECK PROTECTION: AGE AND SERVICE (61) SUBSTRUCTURE: 6 (27) YEAR THE BRIDGE WAS REHABILITATED: 1938 (101) DESIGN (200R) HIGHWAY (27) YEAR THE BRIDGE WAS REHABILITATED: 1938 (101) DESIGN (200R) ALL LEGAL LOADS (28) UNDER OF LANES UNDER THE BRIDGE: 0 PESION LOAD AND WEIGHT (101) TYPE OF WAR ANDER THE BRIDGE: (102) TRUCTURAL EVALUATION: 6 (28) NUMBER OF LANES CARRIED BY BRIDGE: 20 DEGREE (2) APPROACH ROADWAY VIA MARTENIAL (3) DECK: (3) DECK: (3) DECK: (28) NUMBER OF LANES CA	(98a) BORDER BRIDGE STATE CODE: N/A	(26) FUNCTIONAL CLASS: URBAN MINOR ARTERIAL
BRIDGE TYPE AND MATERIAL (43) MAIN SPAN MATERIAL: CONCRETE (43) MATERIAL: CONCRETE (43) MATERIAL: NOT APPLICABLE (44) APPR SPAN MATERIAL: NOT APPLICABLE (13) TEMPORARY BRIDGE: NOT APPLICABLE (13) TOTAL CLASS: INSTRUCTURE: NOT APPLICABLE (13) TEMPORARY BRIDGE: SAREHABLITATED: SAREHABLIT (13) TYPE OF DECK: CONCRETE CAST-IN-PLACE (13) TYPE OF DECK: CONCRETE CAST-IN-PLACE (13) TYPE OF DECK: CONCRETE CAST-IN-PLACE (13) TYPE OF DECK: ASPRACT (13) TYPE OF DECK: ASPRACT (10) TYPE OF DECK: ASPRACT (10) TYPE OF DECK: CONCRETE CAST-IN-PLACE (11) TYPE OF DECK: CONCRETE CAST-IN-PLACE (12) TYPE OF WARK WORTH: 100-0FT (2) TYPE OF SUBGE WAS BUILT: 1924 (2) TYPE OF NOR CAST MARCE ASTING: NOT APPLICABLE (2) TYPE OF NOR CAST MARCE ASTING: NOT APPLICABLE <t< th=""><th>(98b) PERCENT SHARE: N/A</th><th>(101) PARALLEL BRIDGE: NO PARALLEL BRIDGE</th></t<>	(98b) PERCENT SHARE: N/A	(101) PARALLEL BRIDGE: NO PARALLEL BRIDGE
Instruct and the server of the server the server of the server of the server of the	(99) BORDER BRIDGE NUMBER: NOT APPLICABLE	(102) TRAFFIC DIR: 2-WAY TRAFFIC
(43) MAIN SPAN MATERIAL: CONCRETE (110) NATIONAL TRUCK ROUTE: NOT ON TRUCK NETWORK (44) APPR SPAN MATERIAL: NOT APPLICABLE (110) NATIONAL TRUCK ROUTE: NOT BEEN DETERMINED (45) NUMBER OF MAIN SPANS: 3 (100) TYPE OF DECK: CONDITION RATINGS (46) NUMBER OF APPROACH SPANS: 0 (58) DECK: 5 (103) TYPE OF DECK: CONORTET CASTIN-PLACE (69) SUBSTRUCTURE: 6 (103) TYPE OF BURFACE: ASPHALT (60) SUBSTRUCTURE: 6 (104) YAPE OF BURFACE: PREFORMED FABRIC (60) SUBSTRUCTURE: 6 (103) YAPE OF BURGE WAS BUILT: 1924 (100) YEAR THE BRIDGE WAS BUILT: 1924 (109) YEAR THE BRIDGE WAS REHABILITATED: 1924 (100) SUBSTRUCTURE: ALL LEGAL LOADS (100) YEAR THE BRIDGE: MIGHWAY WATERWAY (20) NUMBER OF LANES CARRIED BY BRIDGE: 0 (110) ESIGN LOADINC: ALL LEGAL LOADS (20) NUMBER OF LANES CARRIED BY BRIDGE: (100) TAU BRIDGE PULABLE (100) TRUCTURAL EVALUATION: 6 (100) TRUCTURAL EVALUATION: 6 (20) NUMBER OF LANES UNDER THE BRIDGE: (100) TAU BRIDGE PULABLE (100) TRUCTURAL EVALUATION: 6 (20) BIDGE FOTAL RESCARRIED BY BRIDGE: (10) TAU BRIDG		(103) TEMPORARY BRIDGE: NOT APPLICABLE
(44a) APPR SPAN MATERIAL: NOT APPLICABLE (37) HISTORICAL CLASS: HISTORICAL SIGNIFICANCE HAS NOT BEEN DETERMINED (45) NUMBER OF MAIN SPANS: 3 (46) NUMBER OF MAIN SPANS: 3 (47) TYPE OF DEPCK: CONDITION RATINGS (10) TYPE OF DEPCK: CONCRETE CAST-IN-PLACE (10) TYPE OF WEARING SURFACE AND DECK PROTECTION: 6 (10) TYPE OF WEARING SURFACE AND DECK PROTECTION: (61) STREAM CHANNEL AND CHANNEL AND CHANNEL PROTECTION: (11) TYPE PROTECTION: NOME (12) YEAR THE BRIDGE WAS BUILT: 1924 (120) VUDER BRIDGE: MORE (120) STRUCTURE SIGN LOAD AND WEIGHT POSTING (20 MCRE AXLES): ALL LEGAL LOADS (130) DESIGN LOAD AND WEIGHT POSTING (30 M RORE AXLES): ALL LEGAL LOADS (142) UNDER BRIDGE: MORE (143) STRUCE ON BRIDGE: WIEGHT POSTING (20 MCRE AXLES): ALL LEGAL LOADS (144) MAXIMUM SPAN LENGTH: 37.1 FT (17) WAT POSTING (20 MCRE AXLES): ALL LEGAL LOADS (149) TOTAL BRIDGE LENGTH: 10.0 FT (10) FT (10) FT (10) FT (10) FT (10) FT (140) MAXIMUM SPAN LENGTH: 10.0 FT (10) FT (10) FT (10) FT (10) FT (10) FT (10) FT (10		(110) NATIONAL TRUCK ROUTE: NOT ON TRUCK NETWORK
(46) NUMBER OF MAIN SPANS: 3 (46) NUMBER OF APPROACH SPANS: 0 (107) TYPE OF DECK: CONDETE CAST-IN-PLACE (108) TYPE OF WEARING SUFFACE AND DECK PROTECTION: 6 (108) TYPE OF SUFFACE: ASPHALT (107) TYPE OF DECK: CONDETION (108) TYPE OF DECK: (108) TYPE OF SUFFACE: ASPHALT (107) TYPE OF DECK: CONDETION (108) TYPE OF DECK: (107) TYPE OF OF COLCE: ASPHALT (107) TYPE OF OTEOTON: NOKE (107) TYPE OF OTEOTON: NOKE (107) TYPE OF DECK: ASPHALT (107) TYPE OF OTEOTON: NOKE (108) TYPE OF DECK: ASPHALT (107) TYPE OF DECK: ASPHALT (107) TYPE OF OTEOTON: NOKE (108) TYPE OF DECK: MEROPENEDFABRIC (109) TAL BRIDGE: NOKE (28) NUMBER OF LANES GARRIED BY BRIDGE: 0		
(43) NUMBER OF APPROACH SPANS: 3 (107) TYPE OF DECK: CONCRETE CASTIN-PLACE (138) TYPE OF BURFACE: ASPHALT (138) TYPE OF SURFACE SPINIT (139) TYPE OF SURFACE: ASPHALT (130) TYPE OF SURFACE: PREFORMED FARRIC (131) TYPE OF SURFACE: PREFORMED FARRIC (132) TYPE OF SURFACE: PREFORMED FARRIC (131) TYPE OF SURFACE: PREFORMED FARRIC (132) TYPE OF BOTECTION: NONE (131) DESIGN LOAD AND WEIGH POSTING (52) CULVERT CONDITION (IF APPLICABLE): N (132) TYPE OF BOTECTION: NONE (131) DESIGN LOAD AND WEIGH POSTING (52) CULVERT CONDITION (IF APPLICABLE): N (132) VERA THE BRIDGE WAS BUILT: 1924 (131) DESIGN LOAD AND WEIGHT POSTING (131) DESIGN LOAD AND WEIGHT POSTING (142) UNDER ARTHE BRIDGE: (142) UNDER ARTICE ON BRIDGE: (141) WT POSTING (2) ALL EVALUATION: (56) (142) UNDER ARTHE BRIDGE LENGTH: 110.3 (141) WT POSTING (2) ALL EVALUATION: (6) (143) BRIDGE CURB TO CURB WIDTH: 32.2 (141) WT POSTING (2) ALL EVALUATION: (6) (150) RIDGE CURB TO CURB WIDTH: 32.2 (17) TYPE OF WORK: NOT APPLICABLE (7) T		-
(10) TYPE OF DECK: CONCRETE CAST-IN-PLACE (69) SUPERSTRUCTURE: 6 (10) TYPE OF DECK: (69) SUPERSTRUCTURE: 6 (10) TYPE OF WEARING SURFACE AND DECK PROTECTION: 6 (10) TYPE OF WEARING SURFACE AND DECK PROTECTION: 6 (10) TYPE OF PROTECTION: NOME (10) TYPE PROTECTION: NOME (2) YEAR THE BRIDGE WAS BUILT: 1924 (10) EVEAR THE BRIDGE: (10) BRIGE POSTING (20ALE VENICES): ALL LEGAL LOADS (22) SERVICE ON BRIDGE: HIGHWAY (23) SERVICE NO BRIDGE: (11) WT POSTING (20ALE VENICES): ALL LEGAL LOADS (242) SERVICE ON BRIDGE: (21) WESTAL EVALUATION: 6 (28) NUMBER OF LANES ORRIED BY BRIDGE: (2) (41) WT POSTING CODE: (5) (28) NUMBER OF LANES ONDER THE BRIDGE: (2) (2) (3) BRIDGE POSTING CODE: (7) (28) NUMBER OF LANES ONDER THE BRIDGE: (0) FT (6) (6) (6) (20) MINE COLARS ONDE THE BRIDGE: (7) TYPE OF WORK:		
(10) THE OF UVERATING SURFACE AND DECK PROTECTION: (60) (10) TYPE MEMBRANE: PREFORMED FABRIC (2) TYPE MEMBRANE: PREFORMED FABRIC (27) YEAR THE BRIDGE WAS BUILT: 1924 (10) (10) YEAR THE BRIDGE WAS REHABILITATED: 1938 (42a) SERVICE ON BRIDGE: HIGHWAY (42b) NUMBER OF LANES CARRIED BY BRIDGE: 0 (28a) NUMBER OF LANES CARRIED BY BRIDGE: 0 (28a) NUMBER OF LANES CARRIED BY BRIDGE: 0 (28a) MUMBER OF LANES CARRIED BY BRIDGE: 0 (28a) NUMBER OF LANES CARRIED BY BRIDGE: 0 (30) BRIDGE LENGTH: 110.9 FT (41) TOTAL BRIDGE LENGTH: 10.0 FT (50) RELOCMMETRY: 6 (50) RELOCAR ROADWAY AUDALANCY: 6 (50) RELOCAR ROADWAY AUDALONCY: <		
(100) THE Conversion Count Note and Decomposition Count Note Andet And Decompositic Count Note Andet And Decomposition Count Note		
(a) TYPE WEMBRANE: PREFORMED FABRIC (b) TYPE PROTECTION: NONE (c) TYPE PROTECTION: AGE AND SERVICE (c) TYPE PROTECTION: HIGHWAY (d) SERVICE ON BRIDGE: WEIGHT POSTING (2 AXLE VEHICLES): ALL LEGAL LOADS (d2) SUBLE RRIDGE: WATERWAY ON MORE AXLES): ALL LEGAL LOADS (d2) NUMER OF LANES UNDER THE BRIDGE: 2 (f) STRUCTURAL EVALUATION: 6 (d3) MAUMER OF LANES UNDERTHE BRIDGE: 2 (f) WATERWAY ADEQUACY: 6 (d4) MAXIMUM SPAN LENGTH: 31.1 FT (f) WATERWAY ADEQUACY: 6 (f) STRUCTURAL EVALUATION: 0.0 FT (f) TAL BRIDGE LENGTH: 10.0 FT (f) STRUCTURAL EVALUATION: 0.0 FT (f) TAFFIC SAFETY FEATURES:		
AGE AND SERVICE (31) DESIGN LOADING: H15-44 (27) YEAR THE BRIDGE WAS BUILT: 1924 (106) YEAR THE BRIDGE WAS REHABILITATED: 1983 (42a) SERVICE ON BRIDGE: HIGHWAY (42b) UNDER BRIDGE: WATERWAY (28b) NUMBER OF LANES CARRIED BY BRIDGE: 2 (28b) NUMBER OF LANES CARRIED BY BRIDGE: 2 (48) MAXIMUM SPAN LENGTH: 37.1 FT (49) TOTAL BRIDGE LENGTH: 110.9 FT (49) TOTAL BRIDGE CURB TO CURB WIDTH: 32.2 FT (50b) RIGHT SIDEWALK WIDTH: 0.0 FT (51) BRIDGE CURB TO CURB WIDTH: 32.2 FT (52) BRIDGE CURB TO CURB WIDTH: 32.2 FT (53) BRIDGE CURB TO CURB WIDTH: 32.2 FT (54) VERT UNDERCLE. NO FLARE (33) BRIDGE KEW: 20 DEGREES (34) BRIDGE MEDIAN: NO FLARE (55) BINGE METICAL CLEARANCE ON ROADWAY: 31.8 FT (54a) VERT UNDERCLE. NO FLARE (54b) MIN HORZ/UNDERCLE: NOT APPLICABLE (54b) MIN HORZ UNDERCLE. NOT APPLICABLE (54b) MIN HORZ UNDERCLE. NOT APPLICABLE (54b) MIN HORZ UNDERCLE. NOT APPLICABLE (54		
AGG AND SERVICE Market AND SERVICE VERIAT THE BRIDGE WAS BUILT: 1924 (106) YEAR THE BRIDGE WAS REHABILITATED: 1983 (42a) SERVICE ON BRIDGE: HIGHWAY (42b) UNDER BRIDGE: WATERWAY (42b) UNDER BRIDGE: WATERWAY (42b) UNDER BRIDGE: WATERWAY (42b) NUMBER OF LANES CARRIED BY BRIDGE: 0 (48) MAXIMUM SPAN LENGTH: 37.1 FT (49) TOTAL BRIDGE LENGTH: 110.9 FT (50b) RIGHT SIDEWALK WIDTH: 0.0 FT (50b) RIGHT SIDEWALK WIDTH: 0.0 FT (51) BRIDGE CURB TO CURB WIDTH: 32.2 FT (52) AND VERTICAL CLEARANCE OVER RD: NO MEDIAN (33) BRIDGE FLARE: NO MEDIAN (34) BRIDGE MEDIAN: NO MEDIAN (35) BRIDGE FLARE: NOT A HIGHWAY OR RALROAD (52) MIN VERTICAL CLEARANCE ON ROADWAY: 31.8 FT (54) WIN HORZ UNDERCLR: NOT APPLICABLE (55) MIN HORZ UNDERCLR: NOT APPLICABLE (56) MIN HORZ UNDERCLR: <th>C) TYPE PROTECTION: NONE</th> <th></th>	C) TYPE PROTECTION: NONE	
(27) YEAR THE BRIDGE WAS BOLL: 1924 (16) YEAR THE BRIDGE: 1933 (42a) SERVICE ON BRIDGE: HIGHWAY (42b) UNDER BRIDGE: WATERWAY (42b) UNDER OF LANES CARRIED BY BRIDGE: 2 (42b) NUMBER OF LANES CARRIED BY BRIDGE: 2 (43) MAXIMUM SPAN LENGTH: 37.1 FT (49) TOTAL BRIDGE LENGTH: 10.9 FT (49) TOTAL BRIDGE LENGTH: 10.9 FT (50a) LEFT SIDEWALK WIDTH: 0.0 FT (50a) LEFT SIDEWALK WIDTH: 0.0 FT (52) BRIDGE CURB TO CURB WIDTH: 32.2 FT (52) BRIDGE FLARE: NO FLARE (32) APPROACH ROADWAY (W/ SHLDS) WIDTH: 29.9 FT (53) BRIDGE MEDIAN: NO REDIAN (34) BRIDGE FLARE: NO FLARE (55) BRIDGE FLARE: NOT APPLICABLE (54) WIN VERTICAL CLEARANCE ON ROADWAY: 31.8 FT (54) MIN VERTICAL CLEARANCE: NOT APPLICABLE (55) MIN GEF LINPECURE ON RIGHT: NOT APPLICABLE (54) MIN VERTICAL UNDERCLER: NOT APPLICABLE (54) MIN VERTICAL UNDERCLER ON RIGHT: NOT APPLICABLE (55) MIN HORZ UNDERCLER ON RIGHT: NOT APPLICABLE (54) MIN HORZ	AGE AND SERVICE	
(100) TEAK THE BRIDGE WAS REPARDED AND REPARTING THE BRIDGE WAS REPARDED AND R	(27) YEAR THE BRIDGE WAS BUILT: 1924	
(422) SERVICE ON BRIDGE: Indrivary (422) UNDER BRIDGE: WATERWAY (423) NUMBER OF LANES CARRIED BY BRIDGE: 2 (28b) NUMBER OF LANES CARRIED BY BRIDGE: 2 (28b) NUMBER OF LANES CARRIED BY BRIDGE: 0 (41) WT POSTING STATUS: OPEN (42) UNDER OF LANES CARRIED BY BRIDGE: 0 (48) MAXIMUM SPAN LENGTH: 37.1 FT (49) TOTAL BRIDGE LENSTH: 110.9 FT (50a) LEFT SIDEWALK WIDTH: 0.0 FT (50b) RIGHT SIDEWALK WIDTH: 0.0 FT (52) BRIDGE OUT TO OUT WIDTH: 32.2 FT (52) BRIDGE OUT TO OUT WIDTH: 32.1 FT (33) BRIDGE MEDIAN: NO MEDIAN (41) WT POSTING STATUS: OPEN (75) TYPE OF WORK: (34) BRIDGE SKEW: 20 DEGRES (35) BRIDGE FLARE: NO MEDIAN (41) MI HORIZONTAL CLEARANCE OVER RD: NOT APPLICABLE (54b) MIN VERTICAL CLEARANCE ON ROADWAY: 31.8 FT (55b) MIN HORZ UNDERCLR: NOT A HIGHWAY OR RAILROAD (54b) MIN HORZ UNDERCLR: NOT A HIGHWAY OR RAILROAD (54b) MIN HORZ UNDERCLR: NOT A HIGHWAY OR RAILROAD (54b) MIN HORZ UNDERCLR: NOT A HIGHWAY OR RAILROAD	(106) YEAR THE BRIDGE WAS REHABILITATED: 1983	
(42b) UNDER BRIDGE: WATERWAY (42b) NUMBER OF LANES CARRIED BY BRIDGE: 0 (28a) NUMBER OF LANES CARRIED BY BRIDGE: 0 (28b) NUMBER OF LANES UNDER THE BRIDGE: 0 (48) MAXIMUM SPAN LENGTH: 37.1 FT (49) TOTAL BRIDGE LENGTH: 110.9 FT (50a) LEFT SIDEWALK WIDTH: 0.0 FT (50b) RIGHT SIDEWALK WIDTH: 0.0 FT (51) BRIDGE CURB TO CURB WIDTH: 32.2 FT (33) BRIDGE MEDIAN: 00 MEDIAN (33) BRIDGE MEDIAN: 00 MEDIAN (34) BRIDGE SKEW: 20 DEGREES (35) BRIDGE FLARE: NO MEDIAN (36) DRICE CLEARANCE OVER RD: NO RESTRICTION (34) BRIDGE MEDIAN: NO MEDIAN (520) MIN VERTICAL LUARANCE OVER RD: NO RESTRICTION (34) BRIDGE VUNDERCLE: NOT A HIGHWAY OR RAILROAD (54b) MIN VERTICAL UNDERCLER ON RIGHT: NOT APPLICABLE (55b) MIN HORZ UNDERCLR ON RIGHT: NOT APPLICABLE (56) MIN HORZ UNDERCLR ON RIGHT: NOT APPLICABLE (55b) MIN HORZ UNDERCLR ON RIGHT: NOT APPLICABLE (38) NAV CONTROL: NOT APPLICABLE (39) NAVIGATION VERTICAL CLEARANCE: NA <t< th=""><th></th><th></th></t<>		
(288) NUMBER OF LANES CARRIED BY BRIDGE: 2 (280) NUMBER OF LANES UNDER THE BRIDGE: 0 (280) NUMBER OF LANES UNDER THE BRIDGE: 0 (48) MAXIMUM SPAN LENGTH: 37.1 FT (49) TOTAL BRIDGE LENGTH: 110.9 FT (50b) RIGHT SIDEWALK WIDTH: 0.0 FT (50b) RIGHT SIDEWALK WIDTH: 0.0 FT (51) BRIDGE CURB TO CURB WIDTH: 32.2 FT (52) BRIDGE OUT TO OUT WIDTH: 32.4 FT (32) APPROACH ROADWAY (W/ SHLDS) WIDTH: 29.9 FT (33) BRIDGE MEDIAN: NO MEDIAN (34) BRIDGE FLARE: NO FLARE (55) DIMIN VERTICAL CLEARANCE ONE RD: NO RESTRICTION (47) MIN HORIZONTAL CLEARANCE ON ROADWAY: 31.8 FT (54) VERT UNDERCLR: NOT A HIGHWAY OR RAILROAD (555) MIN VERTICAL UNDERCLERANCE: NOT APPLICABLE (56) MIN VERTICAL CLEARANCE: NOT APPLICABLE (38) NAV CONTROL: NOT APPLICABLE (39) NAVIGATION VERTICAL CLEARANCE: NOT APPLICABLE (39) NAVIGATION NDATA NO APPLICABLE <th></th> <th></th>		
(ab) NOMELLOT DATA (68) DECK GEOMETRY: 4 (48) MAXIMUM SPAN LENGTH: 37.1 FT (49) TOTAL BRIDGE LENGTH: 110.9 FT (50a) LEFT SIDEWALK WIDTH: 0.0 FT (50b) RIGHT SIDEWALK WIDTH: 0.0 FT (51) BRIDGE CURB WIDTH: 32.2 FT (32) APPROACH ROADWAY (W/ SHLDS) WIDTH: 29.9 FT (33) BRIDGE MEDIAN: NO MEDIAN (34) BRIDGE SKEW: 20 DEGREES (550) MIN VERTICAL CLEARANCE ON ROADWAY: 31.8 FT (54b) MIN VERTICAL CLEARANCE ON ROADWAY: 31.8 FT (54b) MIN VERTICAL UNDERCLE: NOT A HIGHWAY OR RAILROAD (55b) MIN VERTICAL UNDERCLE: NOT A HIGHWAY OR RAILROAD (55b) MIN VERTICAL UNDERCLE: NOT A PHPLICABLE (56) MIN VERTICAL UNDERCLE: NOT APPLICABLE (56) MIN VERTICAL UNDERCLE: NOT APPLICABLE (56) MIN HORZ UNDERCLE: NOT APHPLICABLE (56) MIN HORZ UNDERCLE ON RIGHT: NOT APPLICABLE (57) MIN VERTICAL CLEARANCE: NOT APPLICABLE (58) MOR ONTROL NOT APHPLICABLE (38) NAV CONTROL: NOT APPLICABLE (39) NAVIGATION VAETICAL CLEARANCE: N/A (39) NAVIGATION VERTICAL CL		
(48) MAXIMUM SPAN LENGTH: 37.1 FT (49) TOTAL BRIDGE LENGTH: 110.9 FT (50a) LEFT SIDEWALK WIDTH: 0.0 FT (50b) RIGHT SIDEWALK WIDTH: 0.0 FT (50b) RIGHT SIDEWALK WIDTH: 0.0 FT (52) BRIDGE CURB TO CURB WIDTH: 32.2 FT (52) APPROACH ROADWAY (W/ SHLDS) WIDTH: 22.9 FT (33) BRIDGE MEDIAN: NO MEDIAN (34) BRIDGE SKEW: 20 DEGREES (35) BRIDGE FLARE: NO FLARE (54) VERT UNDERCLR: NO A PLICABLE (54) VERT UNDERCLR: NOT A HIGHWAY OR RAILROAD (544) VERT UNDERCLR: NOT A HIGHWAY OR RAILROAD (555) MIN HORZ UNDERCLR ON RIGHT: NOT APPLICABLE (56) MIN HORZ UNDERCLR: NOT APPLICABLE (555) MIN HORZ UNDERCLR ON RIGHT: NOT APPLICABLE (38) NAV CONTROL: NO AVIGATION DATA (39) NAVIGATION VERTICAL CLEARANCE: NYA (40) NAVIGATION HORZ		
(48) MAXIMUM SPAN LENGTH: 37.1 FT (49) TOTAL BRIDGE LENGTH: 110.9 FT (49) TOTAL BRIDGE LENGTH: 110.9 FT (50a) LEFT SIDEWALK WIDTH: 0.0 FT (50b) RIGHT SIDEWALK WIDTH: 0.0 FT (52) BRIDGE CURB TO CURB WIDTH: 32.2 FT (52) APPROACH ROADWAY (W) SHLDS) WIDTH: 32.9 FT (52) APPROACH ROADWAY (W) SHLDS) WIDTH: 29.9 FT (33) BRIDGE MEDIAN: NO MEDIAN (34) BRIDGE SKEW: 20 DEGREES (35) BRIDGE FLARE: NO FLARE (520) MIN VERTICAL CLEARANCE OVER RD: NO RESTRICTION (47) MIN HORIZONTAL CLEARANCE ON ROADWAY: 31.8 FT (54a) VERT UNDERCLE: NOT A HIGHWAY OR RAILROAD (54b) MIN VERTICAL UNDERCLEARANCE: NOT A APPLICABLE (55b) MIN HORZ UNDERCLR: NOT A PHOLABLE (38) NAV CONTROL: NOT A APPLICABLE (39) NAVIGATION VERTICAL CLEARANCE: NOT APPLICABLE (39) NAVIGATION VERTICAL CLEARANCE: NOT APPLICABLE (39) NAVIGATION VERTICAL CLEARANCE: NOT APPLICABLE (30) NAVIGATION VERTICAL CLEARANCE: NOT APPLICABLE (30) NAVIGATION VERTICAL CLEARANCE: NOT APPLICABLE (30) NAVI		
(49) TOTAL BRIDGE LENGTH: 110.9 FT (50a) LEFT SIDEWALK WIDTH: 0.0 FT (50b) RIGHT SIDEWALK WIDTH: 0.0 FT (51) BRIDGE CURB TO CURB WIDTH: 32.2 FT (52) BRIDGE OUT TO OUT WIDTH: 32.2 FT (32) APPROACH ROADWAY (W/SHLDS) WIDTH: 29.9 FT (33) BRIDGE MEDIAN: NO MEDIAN (34) BRIDGE SKEW: 20 DEGREES (35) BRIDGE FLARE: NO FLARE (520) MIN VERTICAL CLEARANCE OVER RD: NO RESTRICTION (47) MIN HORIZONTAL CLEARANCE ON ROADWAY: 31.8 FT (54a) VERT UNDERCLR: NOT A HIGHWAY OR RAILROAD (54b) MIN VERTICAL UNDERCLRANCE: NOT APPLICABLE (55b) MIN HORZ UNDERCLR ON RIGHT: NOT APPLICABLE (56) MIN HORZ UNDERCLR ON RIGHT: NOT APPLICABLE (38) NAV CONTROL: NO NAVIGATION CONTROL (39) NAVIGATION VERTICAL CLEARANCE: NOT APPLICABLE (39) NAVIGATION HORZ CLEARANCE: NOT APPLICABLE (30) NAVIGATION NERTICAL CLEARANCE: NOT APPLICABLE (30) NAVIGATION VERTICAL CLEARANCE: NOT APPLICABLE (30) NAVIGATION NERTICAL CLEARANCE: NOT APPLICABLE (30) NAVIGATION VERTICAL CLEARANCE: NOT APPLICABLE		
(508) EFT SIDEWALK WIDTH: 0.0 FT (50b) RIGHT SIDEWALK WIDTH: 0.0 FT (51) BRIDGE OUT TO OUT WIDTH: 32.2 FT (32) APPROACH ROADWAY (W/ SHLDS) WIDTH: 29.9 FT (33) BRIDGE MEDIAN: NO MEDIAN (34) BRIDGE SKEW: 20 DEGREES (35) BRIDGE FLARE: NO FLARE (520) MIN VERTICAL CLEARANCE OVER RD: NO A PELICABLE (542) VERT UNDERCLR: NOT A HIGHWAY OR RAILROAD (543) VERT UNDERCLR: NOT A HIGHWAY OR RAILROAD (544) VERT UNDERCLR: NOT A HIGHWAY OR RAILROAD (556) MIN HORZ UNDERCLR: NOT A HIGHWAY OR RAILROAD (556) MIN HORZ UNDERCLR: NOT A PHILCABLE (38) NAV CONTROL: NOT APPLICABLE (39) NAVIGATION VERTICAL CLEARANCE: NOT APPLICABLE (30) NAVIGATION VERTICAL CLEARANCE: N/A (30) NAVIGATION VERTICAL CLEARANCE: N/A (30) NAVIGATION VERTICAL CLEARANCE: N/A (30) NAVIGATION HORZ CLEARANCE: N/A (310) NAVIGATION		
(500) RIGHT SIDEWALK WIDTH: 0.0 FT (51) BRIDGE CURB TO CURB WIDTH: 32.2 FT (52) BRIDGE OUT TO OUT WIDTH: 34.1 FT (32) APPROACH ROADWAY (W/ SHLDS) WIDTH: 29.9 FT (33) BRIDGE MEDIAN: NO MEDIAN (34) BRIDGE FLARE: NO FLARE (520) MIN VERTICAL CLEARANCE OVER RD: NO RESTRICTION (47) MIN HORIZONTAL CLEARANCE OVER RD: NO RESTRICTION (540) VERT UNDERCLR: NOT A HIGHWAY OR RAILROAD (554) VERT UNDERCLR: NOT A HIGHWAY OR RAILROAD (554) MIN VERTICAL UNDERCLR: NOT APPLICABLE (556) MIN HORZ UNDERCLR ON RIGHT: NOT APPLICABLE (56) MIN HORZ UNDERCLR ON LEFT: NOT APPLICABLE (38) NAV CONTROL: NO NAVIGATION CONTROL (39) NAVIGATION VERTICAL CLEARANCE: N/A (39) NAVIGATION VERTICAL CLEARANCE: N/A (30) NAVIGATION VERTICAL CLEARANCE: N/A (31) BLICATION DATE NO NAVIGATION CONTROL (39) NAVIGATION VERTICAL CLEARANCE: N/A (40) NAVIGATION HORZ CLEARANCE: N/A (41) NAVIGATION HORZ CLEARANCE: N/A (40) NAVIGATION VERTICAL CLEARANCE: N/A (41) NAVIGATION HORZ CL		
(51) BRIDGE CURB TO CURB WIDTH: 32.2 FT (52) BRIDGE OUT TO OUT WIDTH: 34.1 FT (32) APPROACH ROADWAY (W/ SHLDS) WIDTH: 29.9 FT (33) BRIDGE MEDIAN: NO MEDIAN (34) BRIDGE SKEW: 20 DEGREES (520) MIN VERTICAL CLEARANCE OVER RD: NO RESTRICTION (47) MIN HORIZONTAL CLEARANCE ON ROADWAY: 31.8 FT (544) VERT UNDERCLR: NOT A HIGHWAY OR RAILROAD (555) MIN HORZ UNDERCLR: NOT A HIGHWAY OR RAILROAD (566) MIN HORZ UNDERCLR ON RIGHT: NOT APPLICABLE (566) MIN HORZ UNDERCLR ON LEFT: NOT APPLICABLE (58) RNAV CONTROL: NO NAVIGATION CONTROL: (38) NAV CONTROL: NO NAVIGATION CONTROL: (39) NAVIGATION VERTICAL CLEARANCE: N/A (30) NAVIGATION VERTICAL CLEARANCE: N/A (310) NAVIGATION VERTICAL CLEARANCE: N/A (320) DATE		
(32) APPROACH ROADWAY (W/ SHLDS) WIDTH: 29.9 FT (33) BRIDGE MEDIAN: NO MEDIAN (34) BRIDGE SKEW: 20 DEGREES (35) BRIDGE FLARE: NO FLARE (520) MIN VERTICAL CLEARANCE OVER RD: NO RESTRICTION (47) MIN HORIZONTAL CLEARANCE ON ROADWAY: 31.8 FT (544) VERT UNDERCLR: NOT A HIGHWAY OR RAILROAD (555a) HORZ UNDERCLR: NOT A HIGHWAY OR RAILROAD (556) MIN HORZ UNDERCLR ON RIGHT: NOT APPLICABLE (56) MIN HORZ UNDERCLR ON LEFT: NOT APPLICABLE (58) RINDGE VERT CONTROL: NOT APPLICABLE (59) NAVIGATION VERTICAL CLEARANCE: NOT APPLICABLE (59) MIN HORZ UNDERCLR ON RIGHT: NOT APPLICABLE (38) NAV CONTROL: NOT APPLICABLE (39) NAVIGATION VERTICAL CLEARANCE: N/A (116) LIFT BRIDGE VERT CLEARANCE: N/A (40) NAVIGATION HORZ CLEARANCE: N/A (40) NAVIGATION HORZ CLEARANCE: N/A (40) NAVIGATION HORZ CLEARANCE: N/A (40) NAVIGATION DATE N/A (40) NAVIGATION DATE N/A (40) NAVIGATION HORZ CLEARANCE: N/A (40) NAVIGATION HORZ CLEARANCE: N/A <th></th> <th></th>		
(32) APPROVATION NATION SINCES/ WIDTH. 23.9 FT (33) BRIDGE MEDIAN: NO MEDIAN (34) BRIDGE SKEW: 20 DEGREES (35) BRIDGE FLARE: NO FLARE (36) DRIDGE SKEW: 20 DEGREES (37) MIN VERTICAL CLEARANCE OVER RD: NO RESTRICTION (47) MIN HORIZONTAL CLEARANCE ON ROADWAY: 31.8 FT (54a) VERT UNDERCLR: NOT A HIGHWAY OR RAILROAD (55b) MIN VERTICAL UNDERCLRARANCE: NOT A PPLICABLE (55c) MIN HORZ UNDERCLR ON RIGHT: NOT APPLICABLE (56) MIN HORZ UNDERCLR ON RIGHT: NOT APPLICABLE (38) NAV CONTROL: NO NAVIGATION DATA (39) NAVIGATION VERTICAL CLEARANCE: NA (39) NAVIGATION VERTICAL CLEARANCE: NA (40) NAVIGATION HORZ CLEARANCE: NA (40) NAVIGATION HORZ CLEARANCE: NA (40) NAVIGATION HORZ CLEARANCE: NA (41) NAVIGATION HORZ CLEARANCE: NA (42) NAVIGATION DATE NA (43) NAVIGATION DATE NA (44) NAVIGATION DATE NA (45) NAVIGATION DATE NA (46) NAVIGATION HORZ CLEARANCE: NA (40) NAVIGATION HORZ CLEARANCE:		
(34) BRIDGE SKEW: 20 DEGREES (35) BRIDGE FLARE: NO FLARE (36) DIVIDUE MILDIAN. (94) BRIDGE IMPROVEMENT COST: (35) BRIDGE FLARE: NO FLARE (36) DIVIDUE MILDIAN. (94) BRIDGE IMPROVEMENT COST: (37) BRIDGE FLARE: NO FLARE (520) MIN VERTICAL CLEARANCE OVER RD: NO RESTRICTION (47) MIN HORIZONTAL CLEARANCE ON ROADWAY: 31.8 FT (54a) VERT UNDERCLR: NOT A HIGHWAY OR RAILROAD (55a) HORZ UNDERCLR: NOT A HIGHWAY OR RAILROAD (55b) MIN HORZ UNDERCLR ON RIGHT: NOT APPLICABLE (56) MIN HORZ UNDERCLR ON LEFT: NOT APPLICABLE (38) NAV CONTROL: NO NAVIGATION CONTROL (39) NAVIGATION VERTICAL CLEARANCE: N/A (39) NAVIGATION VERTICAL CLEARANCE: N/A (40) NAVIGATION HORZ CLEARANCE: N/A (416) LIFT BRIDGE VERT CLEARANCE: N/A (40) NAVIGATION HORZ CLEARANCE: N/A (416) NAVIGATION HORZ CLEARANCE: N/A (417) MILDIATION N/A (418) NAVIGATION HORZ CLEARANCE: N/A (419) NAVIGATION HORZ CLEARANCE: N/A (410) NAVIGATION HORZ CLEARANCE: N/A <th></th> <th></th>		
(34) BRIDGE SNEW. 20 DENREES (35) BRIDGE FLARE: NO FLARE (520) MIN VERTICAL CLEARANCE OVER RD: NO RESTRICTION (47) MIN HORIZONTAL CLEARANCE ON ROADWAY: 31.8 FT (54a) VERT UNDERCLR: NOT A HIGHWAY OR RAILROAD (54b) MIN VERTICAL UNDERCLR: NOT A HIGHWAY OR RAILROAD (55a) HORZ UNDERCLR: NOT A HIGHWAY OR RAILROAD (55b) MIN HORZ UNDERCLR: NOT A HIGHWAY OR RAILROAD (55c) MIN HORZ UNDERCLR: NOT A PHPLICABLE (56) MIN HORZ UNDERCLR ON RIGHT: NOT APPLICABLE (56) MIN HORZ UNDERCLR ON LEFT: NOT APPLICABLE (38) NAV CONTROL: NO NAVIGATION CONTROL (39) NAVIGATION VERTICAL CLEARANCE: N/A (39) NAVIGATION VERTICAL CLEARANCE: N/A (40) NAVIGATION HORZ CLEARANCE: N/A (40) NAVIGATION DATE N/A PUBLICATION DATE N/A PUBLICATION DATE N/A		
(35) DIRIDGE FLARE. NO PLAKE (520) MIN VERTICAL CLEARANCE OVER RD: NO RESTRICTION (47) MIN HORIZONTAL CLEARANCE ON ROADWAY: 31.8 FT (54a) VERT UNDERCLR: NOT A HIGHWAY OR RAILROAD (54b) MIN VERTICAL UNDERCLEARANCE: NOT APPLICABLE (55c) MORZ UNDERCLR: NOT A HIGHWAY OR RAILROAD (55b) MIN HORZ UNDERCLR: NOT A HIGHWAY OR RAILROAD (55c) MIN HORZ UNDERCLR ON RIGHT: NOT APPLICABLE (56) MIN HORZ UNDERCLR ON LEFT: NOT APPLICABLE (56) MIN HORZ UNDERCLR ON LEFT: NOT APPLICABLE (38) NAV CONTROL: NO NAVIGATION CONTROL (39) NAVIGATION VERTICAL CLEARANCE: N/A (39) NAVIGATION VERTICAL CLEARANCE: N/A (40) NAVIGATION HORZ CLEARANCE: N/A (40) NAVIGATION DATE N/A PUBLICATION DATE PRODUCED PURSUANT TO PUBLIC RECORDS REQUEST This document is covered by 23 USC \$409 and its production pursuant to a public document records request does not </th <th></th> <th></th>		
(47) MIN VERTICAL CLEARANCE OVERTIC. NO RESTRICTION (47) MIN HORIZONTAL CLEARANCE ON ROADWAY: 31.8 FT (54a) VERT UNDERCLR: NOT A HIGHWAY OR RAILROAD (54b) MIN VERTICAL UNDERCLEARANCE: NOT APPLICABLE (55a) HORZ UNDERCLR: NOT A HIGHWAY OR RAILROAD (55b) MIN HORZ UNDERCLR ON RIGHT: NOT APPLICABLE (56) MIN HORZ UNDERCLR ON LEFT: NOT APPLICABLE (38) NAV CONTROL: NO NAVIGATION CONTROL (39) NAVIGATION VERTICAL CLEARANCE: N/A (116) LIFT BRIDGE VERT CLEARANCE: N/A (40) NAVIGATION HORZ CLEARANCE: N/A PUBLICATION DATE N/A PUBLICATION DATE N/A		
(17) MIN HORZONTAL OLLARANCE ON ROADWALL ST.5 PT (54a) VERT UNDERCLR: NOT A HIGHWAY OR RAILROAD (54b) MIN VERTICAL UNDERCLEARANCE: NOT APPLICABLE (55a) HORZ UNDERCLR: NOT A HIGHWAY OR RAILROAD (55b) MIN HORZ UNDERCLR ON RIGHT: NOT APPLICABLE (56) MIN HORZ UNDERCLR ON LEFT: NOT APPLICABLE (56) MIN HORZ UNDERCLR ON LEFT: NOT APPLICABLE (38) NAV CONTROL: NO NAVIGATION CONTROL (39) NAVIGATION VERTICAL CLEARANCE: N/A (40) NAVIGATION HORZ CLEARANCE: N/A (40) NAVIGATION HORZ CLEARANCE: N/A PUBLICATION DATE N/A PUBLICATION DATE N/A		
(54b) MIN VERTICAL UNDERCLEARANCE: NOT APPLICABLE (55a) HORZ UNDERCLR: NOT A HIGHWAY OR RAILROAD (55b) MIN HORZ UNDERCLR ON RIGHT: NOT APPLICABLE (56) MIN HORZ UNDERCLR ON LEFT: NOT APPLICABLE (38) NAV CONTROL: NO NAVIGATION DATA (38) NAV CONTROL: NO NAVIGATION CONTROL (39) NAVIGATION VERTICAL CLEARANCE: N/A (116) LIFT BRIDGE VERT CLEARANCE: N/A (40) NAVIGATION HORZ CLEARANCE: N/A PUBLICATION DATE N/A		
(55a) HORZ UNDERCLR: NOT A HIGHWAY OR RAILROAD (91) REGULAR INSPECTION FREQUENCY (MONTHS): 24 (55b) MIN HORZ UNDERCLR ON RIGHT: NOT APPLICABLE (91) REGULAR INSPECTION FREQUENCY (MONTHS): 14 (55b) MIN HORZ UNDERCLR ON LEFT: NOT APPLICABLE (92b) UNDERWATER INSP FREQUENCY (MONTHS): N/A (38) NAV CONTROL: NO NAVIGATION CONTROL (92c) SPECIAL INSP FREQUENCY (MONTHS): N/A (39) NAVIGATION VERTICAL CLEARANCE: N/A (116) LIFT BRIDGE VERT CLEARANCE: N/A (40) NAVIGATION HORZ CLEARANCE: N/A PUBLICATION DATE PRODUCED PURSUANT TO PUBLICATION DATE N/A		
(55b) MIN HORZ UNDERCLR ON RIGHT: NOT APPLICABLE (93b) DATE OF LAST UNDERWATER INSP (MO/YR): N/A (56) MIN HORZ UNDERCLR ON LEFT: NOT APPLICABLE (93b) DATE OF LAST UNDERWATER INSP (MO/YR): N/A (38) NAV CONTROL: NO NAVIGATION CONTROL (93c) DATE OF SPECIAL INSP FREQUENCY (MONTHS): N/A (39) NAVIGATION VERTICAL CLEARANCE: N/A (116) LIFT BRIDGE VERT CLEARANCE: N/A (40) NAVIGATION HORZ CLEARANCE: N/A PUBLICATION DATE N/A		
(56) MIN HORZ UNDERCLR ON LEFT: NOT APPLICABLE (92b) UNDERWATER INSP FREQUENCY (MONTHS): N (38) NAV CONTROL: NO NAVIGATION CONTROL (93c) DATE OF SPECIAL INSPECTION (MO/YR): N/A (39) NAVIGATION VERTICAL CLEARANCE: N/A (116) LIFT BRIDGE VERT CLEARANCE: N/A (40) NAVIGATION HORZ CLEARANCE: N/A PUBLICATION DATE N/A		
NAVIGATION DATA (93c) DATE OF SPECIAL INSPECTION (MO/YR): N/A (38) NAV CONTROL: NO NAVIGATION CONTROL (93c) DATE OF SPECIAL INSPECTION (MO/YR): N/A (39) NAVIGATION VERTICAL CLEARANCE: N/A N/A N/A (116) LIFT BRIDGE VERT CLEARANCE: N/A N/A (40) NAVIGATION HORZ CLEARANCE: N/A PUBLIC RECORDS REQUEST This document is covered by 23 USC §409 and its production pursuant to a public document records request does not		
(38) NAV CONTROL: NO NAVIGATION CONTROL (92c) SPECIAL INSP FREQUENCY (MONTHS): N (39) NAVIGATION VERTICAL CLEARANCE: N/A (116) LIFT BRIDGE VERT CLEARANCE: N/A (40) NAVIGATION HORZ CLEARANCE: N/A PUBLICATION DATE N/A		
(39) NAVIGATION VERTICAL CLEARANCE: N/A (116) LIFT BRIDGE VERT CLEARANCE: N/A (40) NAVIGATION HORZ CLEARANCE: N/A PUBLICATION DATE N/A		
N/A PRODUCED PURSUANT TO (116) LIFT BRIDGE VERT CLEARANCE: N/A (40) NAVIGATION HORZ CLEARANCE: N/A PUBLICATION DATE This document is covered by 23 USC §409 and its production pursuant to a public document records request does not		
PUBLICATION HORZ CLEARANCE: N/A PUBLIC RECORDS REQUEST This document is covered by 23 USC §409 and its production pursuant to a public document records request does not document records request does not		
PUBLICATION DATE Inis document is covered by 25 USC \$409 and its production pursuant to a public document records request does not		
POBLICATION DATE		

NATIONAL BRIDGE INVENTOR TENNESSEE INVENTORY AND APPRAIS	TN
BRIDGE ID NUMBER: 49E00210007	COUNTY: LAUDERDALE
BRIDGE OWNER: STATE OF TENNESSEE	ROUTE: SR209
FIPS CODE: 00000	SPECIAL CASE: 0
ROAD NAME: STATE HWY. 209	COUNTY SEQUENCE: 1
CROSSING: NELSON CREEK	LOG MILE: 10.32
LOCATION: 1.5 MIN OF RIPLEY	SUFFICIENCY RATING: 86.3
IDENTIFICATION	
(16a,b) LATITUDE: N 35.78428 DEGREES	(112) MEETS NBIS BRIDGE LENGTH: YES
(17a,b) LONGITUDE: W 89.49939 DEGREES	(104) NATIONAL HIGHWAY SYSTEM: NOT A NHS ROUTE
(98a) BORDER BRIDGE STATE CODE: N/A	(26) FUNCTIONAL CLASS: RURAL MAJOR COLLECTOR
(98b) PERCENT SHARE: N/A	(101) PARALLEL BRIDGE: NO PARALLEL BRIDGE
(99) BORDER BRIDGE NUMBER: NOT APPLICABLE	(102) TRAFFIC DIR: 2-WAY TRAFFIC
	(102) TEMPORARY BRIDGE: NOT APPLICABLE
BRIDGE TYPE AND MATERIAL	(110) NATIONAL TRUCK ROUTE: NOT ON TRUCK NETWORK
(43a) MAIN SPAN MATERIAL: CONCRETE	(37) HISTORICAL CLASS: HISTORICAL SIGNIFICANCE HAS
(44a) APPR SPAN MATERIAL: NOT APPLICABLE	NOT BEEN DETERMINED
(45) NUMBER OF MAIN SPANS: 1	CONDITION RATINGS
(46) NUMBER OF APPROACH SPANS: 0	(58) DECK: 7
(107) TYPE OF DECK: CONCRETE CAST-IN-PLACE	(59) SUPERSTRUCTURE: 6
(108) TYPE OF WEARING SURFACE AND DECK PROTECTION:	(60) SUBSTRUCTURE: 6
A) TYPE OF SURFACE: ASPHALT	(61) STREAM CHANNEL AND CHANNEL PROTECTION: 6
B) TYPE MEMBRANE: PREFORMED FABRIC	(62) CULVERT CONDITION (IF APPLICABLE): N
C) TYPE PROTECTION: NONE	DESIGN LOAD AND WEIGHT POSTING
,	(31) DESIGN LOADING: H-20-44
	WEIGHT POSTING (2 AXLE VEHICLES): ALL LEGAL LOADS
(27) YEAR THE BRIDGE WAS BUILT: 1925	WEIGHT POSTING (3 OR MORE AXLES): ALL LEGAL LOADS
(106) YEAR THE BRIDGE WAS REHABILITATED: 1983	(70) BRIDGE POSTING CODE: 5
(42a) SERVICE ON BRIDGE:HIGHWAY(42b) UNDER BRIDGE:WATERWAY	(41) WT POSTING STATUS: OPEN
(28a) NUMBER OF LANES CARRIED BY BRIDGE: 2	APPRAISAL
(28b) NUMBER OF LANES UNDER THE BRIDGE: 0	(67) STRUCTURAL EVALUATION: 6
GEOMETRIC DATA	(68) DECK GEOMETRY: 4
	(69) UNDERCLEARANCE RATING: N
(48) MAXIMUM SPAN LENGTH: 35.1 FT	(71) WATERWAY ADEQUACY: 6
(49) TOTAL BRIDGE LENGTH: 35.1 FT	(72) APPROACH ROADWAY ALIGNMENT: 8
(50a) LEFT SIDEWALK WIDTH: 0.0 FT (50b) RIGHT SIDEWALK WIDTH: 0.0 FT	(36) TRAFFIC SAFETY FEATURES: 1011
(51) BRIDGE CURB TO CURB WIDTH: 32.2 FT	(113) SCOUR CONDITION RATING: 5
(52) BRIDGE OUT TO OUT WIDTH: 34.1 FT	RECOMMENDED IMPROVEMENTS
(32) APPROACH ROADWAY (W/ SHLDS) WIDTH: 34.1 FT	(75) TYPE OF WORK: NOT APPLICABLE
(33) BRIDGE MEDIAN: NO MEDIAN	(76) LENGTH OF BRIDGE IMPROVEMENT: N/A
(34) BRIDGE SKEW: 15 DEGREES	(94) BRIDGE IMPROVEMENT COST:
(35) BRIDGE FLARE: NO FLARE	(95) ROADWAY IMPROVEMENT COST:
(520) MIN VERTICAL CLEARANCE OVER RD: NO RESTRICTION	(96) TOTAL PROJECT COST:
(47) MIN HORIZONTAL CLEARANCE ON ROADWAY: 31.8 FT	(97) YEAR OF IMPROVEMENT COST ESTIMATE:
(54a) VERT UNDERCLR: NOT A HIGHWAY OR RAILROAD	INSPECTION DATES
(54b) MIN VERTICAL UNDERCLEARANCE: NOT APPLICABLE	(90) DATE OF LAST REGULAR INSPECTION: 1/7/2020
(55a) HORZ UNDERCLR: NOT A HIGHWAY OR RAILROAD	(91) REGULAR INSPECTION FREQUENCY (MONTHS): 24
(55b) MIN HORZ UNDERCLR ON RIGHT: NOT APPLICABLE	(93b) DATE OF LAST UNDERWATER INSP (MO/YR): N/A
(56) MIN HORZ UNDERCLR ON LEFT: NOT APPLICABLE	(92b) UNDERWATER INSP FREQUENCY (MONTHS): N
	(93c) DATE OF SPECIAL INSPECTION (MO/YR): N/A
(38) NAV CONTROL: NO NAVIGATION CONTROL	(92c) SPECIAL INSP_FREQUENCY (MONTHS):
(39) NAVIGATION VERTICAL CLEARANCE: N/A	PRODUCED PURSUANT TO
(116) LIFT BRIDGE VERT CLEARANCE: N/A	PUBLIC RECORDS REQUEST
(40) NAVIGATION HORZ CLEARANCE: N/A	This document is covered by 23 USC §409
PUBLICATION DATE	and its production pursuant to a public document records request does not

NATIONAL BRIDGE INVENTOR TENNESSEE INVENTORY AND APPRAIS	TN
BRIDGE ID NUMBER: 49E00210009	COUNTY: LAUDERDALE
BRIDGE OWNER: STATE OF TENNESSEE	ROUTE: SR209
FIPS CODE: 00000	SPECIAL CASE: 0
ROAD NAME: STATE HWY. 209	COUNTY SEQUENCE: 1
CROSSING: TISDALE CREEK	LOG MILE: 14.55
LOCATION: 2 MILES S.WEST OF GATES	SUFFICIENCY RATING: 66.0
IDENTIFICATION	
(16a,b) LATITUDE: N 35.81567 DEGREES	(112) MEETS NBIS BRIDGE LENGTH: YES
(17a,b) LONGITUDE: W 89.44353 DEGREES	(104) NATIONAL HIGHWAY SYSTEM: NOT A NHS ROUTE
(98a) BORDER BRIDGE STATE CODE: N/A	(26) FUNCTIONAL CLASS: RURAL MAJOR COLLECTOR
(98b) PERCENT SHARE: N/A	(101) PARALLEL BRIDGE: NO PARALLEL BRIDGE
(99) BORDER BRIDGE NUMBER: NOT APPLICABLE	(102) TRAFFIC DIR: 2-WAY TRAFFIC
BRIDGE TYPE AND MATERIAL	(103) TEMPORARY BRIDGE: NOT APPLICABLE
(43a) MAIN SPAN MATERIAL: CONCRETE CONTINUOUS	(110) NATIONAL TRUCK ROUTE: NOT ON TRUCK NETWORK
(44a) APPR SPAN MATERIAL: NOT APPLICABLE	(37) HISTORICAL CLASS: HISTORICAL SIGNIFICANCE HAS NOT BEEN DETERMINED
(45) NUMBER OF MAIN SPANS: 2 (46) NUMBER OF APPROACH SPANS: 0	(58) DECK: 7
(107) TYPE OF DECK: CONCRETE CAST-IN-PLACE	(59) SUPERSTRUCTURE: 7
(108) TYPE OF WEARING SURFACE AND DECK PROTECTION:	(60) SUBSTRUCTURE: 6
A) TYPE OF SURFACE: ASPHALT	(61) STREAM CHANNEL AND CHANNEL PROTECTION: 6
B) TYPE MEMBRANE: NONE	(62) CULVERT CONDITION (IF APPLICABLE): N
C) TYPE PROTECTION: NONE	DESIGN LOAD AND WEIGHT POSTING
AGE AND SERVICE	(31) DESIGN LOADING: H-15-44
(27) YEAR THE BRIDGE WAS BUILT: 1924	WEIGHT POSTING (2 AXLE VEHICLES): ALL LEGAL LOADS
(106) YEAR THE BRIDGE WAS BOILT.	WEIGHT POSTING (3 OR MORE AXLES): ALL LEGAL LOADS
(42a) SERVICE ON BRIDGE: HIGHWAY	(70) BRIDGE POSTING CODE: 5
(42b) UNDER BRIDGE: WATERWAY	(41) WT POSTING STATUS: OPEN
(28a) NUMBER OF LANES CARRIED BY BRIDGE: 2	APPRAISAL
(28b) NUMBER OF LANES UNDER THE BRIDGE: 0	(67) STRUCTURAL EVALUATION: 6
GEOMETRIC DATA	(68) DECK GEOMETRY: 2
(48) MAXIMUM SPAN LENGTH: 17.1 FT	(69) UNDERCLEARANCE RATING: N
(49) TOTAL BRIDGE LENGTH: 33.1 FT	(71) WATERWAY ADEQUACY: 6 (72) APPROACH ROADWAY ALIGNMENT: 8
(50a) LEFT SIDEWALK WIDTH: 0.0 FT	(72) APPROACH ROADWAY ALIGNMENT: 8 (36) TRAFFIC SAFETY FEATURES: 0001
(50b) RIGHT SIDEWALK WIDTH: 0.0 FT	(113) SCOUR CONDITION RATING: 3
(51) BRIDGE CURB TO CURB WIDTH: 20 FT	
(52) BRIDGE OUT TO OUT WIDTH: 23.3 FT	(75) TYPE OF WORK: BRIDGE WIDENING (NO DECK REPAIRS
(32) APPROACH ROADWAY (W/ SHLDS) WIDTH: 32.2 FT	NEEDED)
(33) BRIDGE MEDIAN: NO MEDIAN	(76) LENGTH OF BRIDGE IMPROVEMENT: 33.1 FT
(34) BRIDGE SKEW: 0 DEGREES	(94) BRIDGE IMPROVEMENT COST: \$149,000.00
(35) BRIDGE FLARE: NO FLARE	(95) ROADWAY IMPROVEMENT COST: \$15,000.00
(520) MIN VERTICAL CLEARANCE OVER RD: NO RESTRICTION	(96) TOTAL PROJECT COST: \$224,000.00
(47) MIN HORIZONTAL CLEARANCE ON ROADWAY: 19.7 FT	(97) YEAR OF IMPROVEMENT COST ESTIMATE: 2020
(54a) VERT UNDERCLR: NOT A HIGHWAY OR RAILROAD	
(54b) MIN VERTICAL UNDERCLEARANCE: NOT APPLICABLE	(90) DATE OF LAST REGULAR INSPECTION: 1/8/2020
(55a) HORZ UNDERCLR: NOT A HIGHWAY OR RAILROAD	(91) REGULAR INSPECTION FREQUENCY (MONTHS): 24
(55b) MIN HORZ UNDERCLR ON RIGHT:NOT APPLICABLE(56) MIN HORZ UNDERCLR ON LEFT:NOT APPLICABLE	(93b) DATE OF LAST UNDERWATER INSP (MO/YR): N/A
	(92b) UNDERWATER INSP FREQUENCY (MONTHS):N(93c) DATE OF SPECIAL INSPECTION (MO/YR):N/A
(38) NAV CONTROL: NO NAVIGATION CONTROL	(92c) SPECIAL INSP FREQUENCY (MONTHS):
(39) NAVIGATION VERTICAL CLEARANCE: N/A	
(116) LIFT BRIDGE VERT CLEARANCE: N/A	PRODUCED PURSUANT TO
(40) NAVIGATION HORZ CLEARANCE: N/A	PUBLIC RECORDS REQUEST This document is covered by 23 USC \$409
	and its production pursuant to a public

This document is covered by 23 USC §409 and its production pursuant to a public document records request does not waive the provisions of §409

NATIONAL BRIDGE INVENTOR TENNESSEE INVENTORY AND APPRAIS	TN
BRIDGE ID NUMBER: 49E00210011	COUNTY: LAUDERDALE
BRIDGE OWNER: STATE OF TENNESSEE	ROUTE: SR209
FIPS CODE: 00000	SPECIAL CASE: 0
ROAD NAME: STATE HWY. 209	COUNTY SEQUENCE: 1
CROSSING: BRANCH	LOG MILE: 15.19
LOCATION: 1.3 MILES SW OF GATES	SUFFICIENCY RATING: 72.6
IDENTIFICATION	CLASSIFICATION
(16a,b) LATITUDE: N 35.82219 DEGREES	(112) MEETS NBIS BRIDGE LENGTH: YES
(17a,b) LONGITUDE: W 89.43517 DEGREES	(104) NATIONAL HIGHWAY SYSTEM: NOT A NHS ROUTE
(98a) BORDER BRIDGE STATE CODE: N/A	(26) FUNCTIONAL CLASS: RURAL MAJOR COLLECTOR
(98b) PERCENT SHARE: N/A	(101) PARALLEL BRIDGE: NO PARALLEL BRIDGE
(99) BORDER BRIDGE NUMBER: NOT APPLICABLE	(102) TRAFFIC DIR: 2-WAY TRAFFIC
BRIDGE TYPE AND MATERIAL	(103) TEMPORARY BRIDGE: NOT APPLICABLE
(43a) MAIN SPAN MATERIAL: CONCRETE	(110) NATIONAL TRUCK ROUTE: NOT ON TRUCK NETWORK
(44a) APPR SPAN MATERIAL: NOT APPLICABLE	(37) HISTORICAL CLASS: HISTORICAL SIGNIFICANCE HAS NOT BEEN DETERMINED
(45) NUMBER OF MAIN SPANS: 1	CONDITION RATINGS
(46) NUMBER OF APPROACH SPANS: 0	(58) DECK: 6
(107) TYPE OF DECK: CONCRETE CAST-IN-PLACE	(59) SUPERSTRUCTURE: 6
(108) TYPE OF WEARING SURFACE AND DECK PROTECTION:	(60) SUBSTRUCTURE: 6
A) TYPE OF SURFACE: ASPHALT	(61) STREAM CHANNEL AND CHANNEL PROTECTION: 6
B) TYPE MEMBRANE: NONE	(62) CULVERT CONDITION (IF APPLICABLE): N
C) TYPE PROTECTION: NONE	DESIGN LOAD AND WEIGHT POSTING
AGE AND SERVICE	(31) DESIGN LOADING: H-20-44
(27) YEAR THE BRIDGE WAS BUILT: 1925	WEIGHT POSTING (2 AXLE VEHICLES): ALL LEGAL LOADS
(106) YEAR THE BRIDGE WAS REHABILITATED: N/A	WEIGHT POSTING (3 OR MORE AXLES): ALL LEGAL LOADS
(42a) SERVICE ON BRIDGE: HIGHWAY	(70) BRIDGE POSTING CODE: 5
(42b) UNDER BRIDGE: WATERWAY	(41) WT POSTING STATUS: OPEN
(28a) NUMBER OF LANES CARRIED BY BRIDGE: 2	
(28b) NUMBER OF LANES UNDER THE BRIDGE: 0	(67) STRUCTURAL EVALUATION: 6 (68) DECK GEOMETRY: 2
GEOMETRIC DATA	(69) UNDERCLEARANCE RATING:
(48) MAXIMUM SPAN LENGTH: 37.1 FT	(71) WATERWAY ADEQUACY: 6
(49) TOTAL BRIDGE LENGTH: 37.1 FT	(72) APPROACH ROADWAY ALIGNMENT: 8
(50a) LEFT SIDEWALK WIDTH: 0.0 FT	(36) TRAFFIC SAFETY FEATURES: 0001
(50b) RIGHT SIDEWALK WIDTH: 0.0 FT	(113) SCOUR CONDITION RATING: 5
(51) BRIDGE CURB TO CURB WIDTH: 20 FT (52) BRIDGE OUT TO OUT WIDTH: 23.3 FT	RECOMMENDED IMPROVEMENTS
(32) APPROACH ROADWAY (W/ SHLDS) WIDTH: 27.9 FT	(75) TYPE OF WORK: BRIDGE WIDENING (NO DECK REPAIRS NEEDED)
(33) BRIDGE MEDIAN: NO MEDIAN	(76) LENGTH OF BRIDGE IMPROVEMENT: 37.1 FT
(34) BRIDGE SKEW: 0 DEGREES	(94) BRIDGE IMPROVEMENT COST: \$172,000.00
(35) BRIDGE FLARE: NO FLARE	(95) ROADWAY IMPROVEMENT COST: \$18,000.00
(520) MIN VERTICAL CLEARANCE OVER RD: NO RESTRICTION	(96) TOTAL PROJECT COST: \$259,000.00
(47) MIN HORIZONTAL CLEARANCE ON ROADWAY: 19.7 FT	(97) YEAR OF IMPROVEMENT COST ESTIMATE: 2020
(54a) VERT UNDERCLR: NOT A HIGHWAY OR RAILROAD	INSPECTION DATES
(54b) MIN VERTICAL UNDERCLEARANCE: NOT APPLICABLE	(90) DATE OF LAST REGULAR INSPECTION: 1/8/2020
(55a) HORZ UNDERCLR: NOT A HIGHWAY OR RAILROAD	(91) REGULAR INSPECTION FREQUENCY (MONTHS): 24
(55b) MIN HORZ UNDERCLR ON RIGHT: NOT APPLICABLE	(93b) DATE OF LAST UNDERWATER INSP (MO/YR): N/A
(56) MIN HORZ UNDERCLR ON LEFT: NOT APPLICABLE	(92b) UNDERWATER INSP FREQUENCY (MONTHS): N (93c) DATE OF SPECIAL INSPECTION (MO/YR): N/A
(38) NAV CONTROL: NO NAVIGATION CONTROL	(93c) DATE OF SPECIAL INSPECTION (MOVYR): N/A (92c) SPECIAL INSP FREQUENCY (MONTHS): N
(39) NAVIGATION VERTICAL CLEARANCE: N/A	
(116) LIFT BRIDGE VERT CLEARANCE: N/A	PRODUCED PURSUANT TO
(40) NAVIGATION HORZ CLEARANCE: N/A	PUBLIC RECORDS REQUEST This document is governed by 23 USC \$400
PUBLICATION DATE	This document is covered by 23 USC §409 and its production pursuant to a public document records request does not

document records request does not waive the provisions of §409

NATIONAL BRIDGE INVENTOR TENNESSEE INVENTORY AND APPRAIS	
BRIDGE ID NUMBER: 49E00210015	COUNTY: LAUDERDALE
BRIDGE OWNER: STATE OF TENNESSEE	ROUTE: SR209
FIPS CODE: 28740	SPECIAL CASE: 0
ROAD NAME: 2ND ST.	COUNTY SEQUENCE: 1
CROSSING: TISDALE CREEK	LOG MILE: 17.07
LOCATION: 0.10 MI. S OF SR-180 JCT.	SUFFICIENCY RATING: 53.1
IDENTIFICATION	CLASSIFICATION
(16a,b) LATITUDE: N 35.83608 DEGREES	(112) MEETS NBIS BRIDGE LENGTH: YES
(17a,b) LONGITUDE: W 89.40808 DEGREES	(104) NATIONAL HIGHWAY SYSTEM: NOT A NHS ROUTE
(98a) BORDER BRIDGE STATE CODE: N/A	(26) FUNCTIONAL CLASS: RURAL MAJOR COLLECTOR
(98b) PERCENT SHARE: N/A	(101) PARALLEL BRIDGE: NO PARALLEL BRIDGE
(99) BORDER BRIDGE NUMBER: NOT APPLICABLE	(102) TRAFFIC DIR: 2-WAY TRAFFIC
BRIDGE TYPE AND MATERIAL	(103) TEMPORARY BRIDGE: NOT APPLICABLE
(43a) MAIN SPAN MATERIAL: CONCRETE	(110) NATIONAL TRUCK ROUTE: NOT ON TRUCK NETWORK (37) HISTORICAL CLASS: HISTORICAL SIGNIFICANCE HAS
(44a) APPR SPAN MATERIAL: NOT APPLICABLE	NOT BEEN DETERMINED
(45) NUMBER OF MAIN SPANS: 2	CONDITION RATINGS
(46) NUMBER OF APPROACH SPANS: 0	(58) DECK: 6
(107) TYPE OF DECK: CONCRETE CAST-IN-PLACE	(59) SUPERSTRUCTURE: 5
(108) TYPE OF WEARING SURFACE AND DECK PROTECTION:	(60) SUBSTRUCTURE: 6
A) TYPE OF SURFACE: ASPHALT	(61) STREAM CHANNEL AND CHANNEL PROTECTION: 6
B) TYPE MEMBRANE: NONE	(62) CULVERT CONDITION (IF APPLICABLE):
C) TYPE PROTECTION: NONE	DESIGN LOAD AND WEIGHT POSTING
AGE AND SERVICE	(31) DESIGN LOADING: H-15-44
(27) YEAR THE BRIDGE WAS BUILT: 1926	WEIGHT POSTING (2 AXLE VEHICLES): ALL LEGAL LOADS
(106) YEAR THE BRIDGE WAS REHABILITATED: N/A	WEIGHT POSTING (3 OR MORE AXLES): ALL LEGAL LOADS
(42a) SERVICE ON BRIDGE: HIGHWAY	(70) BRIDGE POSTING CODE: 5
(42b) UNDER BRIDGE: WATERWAY	
(28a) NUMBER OF LANES CARRIED BY BRIDGE: 2	
(28b) NUMBER OF LANES UNDER THE BRIDGE: 0	(67) STRUCTURAL EVALUATION: 5
GEOMETRIC DATA	(68) DECK GEOMETRY: 2 (69) UNDERCLEARANCE RATING: N
(48) MAXIMUM SPAN LENGTH: 28.9 FT	(71) WATERWAY ADEQUACY: 5
(49) TOTAL BRIDGE LENGTH: 57.1 FT	(72) APPROACH ROADWAY ALIGNMENT: 8
(50a) LEFT SIDEWALK WIDTH: 0.0 FT	(36) TRAFFIC SAFETY FEATURES: 0001
(50b) RIGHT SIDEWALK WIDTH: 0.0 FT	(113) SCOUR CONDITION RATING: 5
(51) BRIDGE CURB TO CURB WIDTH: 20 FT	RECOMMENDED IMPROVEMENTS
(52) BRIDGE OUT TO OUT WIDTH: 23.3 FT (32) APPROACH ROADWAY (W/ SHLDS) WIDTH: 27.9 FT	(75) TYPE OF WORK: BRIDGE WIDENING (NO DECK REPAIRS NEEDED)
(33) BRIDGE MEDIAN: NO MEDIAN	(76) LENGTH OF BRIDGE IMPROVEMENT: 57.1 FT
(33) BRIDGE MEDIAN: NO MEDIAN (34) BRIDGE SKEW: 30 DEGREES	(94) BRIDGE IMPROVEMENT COST: \$241,000.00
(35) BRIDGE FLARE: NO FLARE	(95) ROADWAY IMPROVEMENT COST: \$25,000.00
(520) MIN VERTICAL CLEARANCE OVER RD: NO RESTRICTION	(96) TOTAL PROJECT COST: \$362,000.00
(47) MIN HORIZONTAL CLEARANCE ON ROADWAY: 19.7 FT	(97) YEAR OF IMPROVEMENT COST ESTIMATE: 2018
(54a) VERT UNDERCLR: NOT A HIGHWAY OR RAILROAD	INSPECTION DATES
(54b) MIN VERTICAL UNDERCLEARANCE: NOT APPLICABLE	(90) DATE OF LAST REGULAR INSPECTION: 1/9/2020
(55a) HORZ UNDERCLR: NOT A HIGHWAY OR RAILROAD	(91) REGULAR INSPECTION FREQUENCY (MONTHS): 24
(55b) MIN HORZ UNDERCLR ON RIGHT: NOT APPLICABLE	(93b) DATE OF LAST UNDERWATER INSP (MO/YR): N/A
(56) MIN HORZ UNDERCLR ON LEFT: NOT APPLICABLE	(92b) UNDERWATER INSP FREQUENCY (MONTHS): N
NAVIGATION DATA	(93c) DATE OF SPECIAL INSPECTION (MO/YR): N/A
(38) NAV CONTROL: NO NAVIGATION CONTROL	(92c) SPECIAL INSP_FREQUENCY (MONTHS):
(39) NAVIGATION VERTICAL CLEARANCE: N/A	PRODUCED PURSUANT TO
(116) LIFT BRIDGE VERT CLEARANCE: N/A	PUBLIC RECORDS REQUEST
(40) NAVIGATION HORZ CLEARANCE: N/A	This document is covered by 23 USC §409
	and its production pursuant to a public

and its production pursuant to a public document records request does not waive the provisions of §409

NATIONAL BRIDGE INVENTOR TENNESSEE INVENTORY AND APPRAIS	TN
BRIDGE ID NUMBER: 49E00500025	COUNTY: LAUDERDALE
BRIDGE OWNER: STATE OF TENNESSEE	ROUTE: SR210
FIPS CODE: 31820	SPECIAL CASE: 0
ROAD NAME: N. CHURCH ST.	COUNTY SEQUENCE: 1
CROSSING: BRANCH	LOG MILE: 0.29
LOCATION: 0.29 MI. N OF SR-88 JCT.	SUFFICIENCY RATING: 75.6
(16a,b) LATITUDE: N 35.88150 DEGREES	(112) MEETS NBIS BRIDGE LENGTH: YES
(17a,b) LONGITUDE: W 89.39503 DEGREES	(104) NATIONAL HIGHWAY SYSTEM: NOT A NHS ROUTE
(98a) BORDER BRIDGE STATE CODE: N/A	(26) FUNCTIONAL CLASS: RURAL MAJOR COLLECTOR
(98b) PERCENT SHARE: N/A	(101) PARALLEL BRIDGE: NO PARALLEL BRIDGE
(99) BORDER BRIDGE NUMBER: NOT APPLICABLE	(102) TRAFFIC DIR: 2-WAY TRAFFIC
BRIDGE TYPE AND MATERIAL	(103) TEMPORARY BRIDGE: NOT APPLICABLE
(43a) MAIN SPAN MATERIAL: CONCRETE	(110) NATIONAL TRUCK ROUTE: NOT ON TRUCK NETWORK
(44a) APPR SPAN MATERIAL: CONCRETE (44a) APPR SPAN MATERIAL: NOT APPLICABLE	(37) HISTORICAL CLASS: HISTORICAL SIGNIFICANCE HAS
(44a) AFTROFARMATERIAL. NOT AFTERABLE	
(45) NUMBER OF MAIN SPANS: 1	(58) DECK: 6
(46) NUMBER OF APPROACH SPANS: 0	(58) DECK: 6 (59) SUPERSTRUCTURE: 5
(107) TYPE OF DECK: CONCRETE CAST-IN-PLACE	(60) SUBSTRUCTURE: 6
(108) TYPE OF WEARING SURFACE AND DECK PROTECTION:	(61) STREAM CHANNEL AND CHANNEL PROTECTION: 7
A) TYPE OF SURFACE: ASPHALT	(62) CULVERT CONDITION (IF APPLICABLE):
B) TYPE MEMBRANE: NONE C) TYPE PROTECTION: NONE	DESIGN LOAD AND WEIGHT POSTING
,	(31) DESIGN LOADING: H-15-44
AGE AND SERVICE	WEIGHT POSTING (2 AXLE VEHICLES): ALL LEGAL LOADS
(27) YEAR THE BRIDGE WAS BUILT: 1925	WEIGHT POSTING (3 OR MORE AXLES): ALL LEGAL LOADS
(106) YEAR THE BRIDGE WAS REHABILITATED: 1983	(70) BRIDGE POSTING CODE: 5
(42a) SERVICE ON BRIDGE: HIGHWAY	(41) WT POSTING STATUS: OPEN
(42b) UNDER BRIDGE: WATERWAY (28a) NUMBER OF LANES CARRIED BY BRIDGE: 2	APPRAISAL
(28a) NUMBER OF LANES CARRIED BY BRIDGE: 2 (28b) NUMBER OF LANES UNDER THE BRIDGE: 0	(67) STRUCTURAL EVALUATION: 5
	(68) DECK GEOMETRY: 9
(48) MAXIMUM SPAN LENGTH: 28.9 FT	(69) UNDERCLEARANCE RATING: N
(49) TOTAL BRIDGE LENGTH: 28.9 FT	(71) WATERWAY ADEQUACY: 6
(50a) LEFT SIDEWALK WIDTH: 3.9 FT	(72) APPROACH ROADWAY ALIGNMENT: 8
(50b) RIGHT SIDEWALK WIDTH: 3.9 FT	(36) TRAFFIC SAFETY FEATURES: 0000
(51) BRIDGE CURB TO CURB WIDTH: 47.9 FT	(113) SCOUR CONDITION RATING: 5
(52) BRIDGE OUT TO OUT WIDTH: 58.4 FT	RECOMMENDED IMPROVEMENTS
(32) APPROACH ROADWAY (W/ SHLDS) WIDTH: 47.9 FT	(75) TYPE OF WORK: BRIDGE REHABILITATION
(33) BRIDGE MEDIAN: NO MEDIAN	(76) LENGTH OF BRIDGE IMPROVEMENT: 28.9 FT
(34) BRIDGE SKEW: 30 DEGREES	(94) BRIDGE IMPROVEMENT COST: \$253,000.00
(35) BRIDGE FLARE: NO FLARE	(95) ROADWAY IMPROVEMENT COST: \$26,000.00
(520) MIN VERTICAL CLEARANCE OVER RD: NO RESTRICTION	(96) TOTAL PROJECT COST: \$380,000.00
(47) MIN HORIZONTAL CLEARANCE ON ROADWAY: 47.9 FT	(97) YEAR OF IMPROVEMENT COST ESTIMATE: 2020
(54a) VERT UNDERCLR: NOT A HIGHWAY OR RAILROAD	
(54b) MIN VERTICAL UNDERCLEARANCE: NOT APPLICABLE	(90) DATE OF LAST REGULAR INSPECTION: 1/9/2020
(55a) HORZ UNDERCLR: NOT A HIGHWAY OR RAILROAD	(91) REGULAR INSPECTION FREQUENCY (MONTHS): 24
(55b) MIN HORZ UNDERCLR ON RIGHT:NOT APPLICABLE(56) MIN HORZ UNDERCLR ON LEFT:NOT APPLICABLE	(93b) DATE OF LAST UNDERWATER INSP (MO/YR): N/A
	(92b) UNDERWATER INSP FREQUENCY (MONTHS): N (93c) DATE OF SPECIAL INSPECTION (MO/YR): N/A
(38) NAV CONTROL: NO NAVIGATION CONTROL	(92c) SPECIAL INSP FREQUENCY (MONTHS):
(39) NAVIGATION VERTICAL CLEARANCE: N/A	
(116) LIFT BRIDGE VERT CLEARANCE: N/A	PRODUCED PURSUANT TO
(40) NAVIGATION HORZ CLEARANCE: N/A	PUBLIC RECORDS REQUEST This document is governed by 23 USC \$400
	This document is covered by 23 USC §409 and its production pursuant to a public
PUBLICATION DATE	document records request does not

PUBLICATION DATE 19-Mar-20

NATIONAL BRIDGE INVENTOR TENNESSEE INVENTORY AND APPRAIS	TN
	COUNTY: LAUDERDALE
BRIDGE ID NUMBER: 49E00500027 BRIDGE OWNER: STATE OF TENNESSEE	ROUTE: SR210
FIPS CODE: 00000	SPECIAL CASE: 0
ROAD NAME: OLD 51 HWY.	
CROSSING: BRANCH	
LOCATION: 0.6 MI FROM DYER CO LN	SUFFICIENCY RATING: 92.8
(16a,b) LATITUDE: N 35.91693 DEGREES	(112) MEETS NBIS BRIDGE LENGTH: YES
(17a,b) LONGITUDE: W 89.39042 DEGREES	(104) NATIONAL HIGHWAY SYSTEM: NOT A NHS ROUTE
(98a) BORDER BRIDGE STATE CODE: N/A	(26) FUNCTIONAL CLASS: RURAL MAJOR COLLECTOR
(98b) PERCENT SHARE: N/A	(101) PARALLEL BRIDGE: NO PARALLEL BRIDGE
(99) BORDER BRIDGE NUMBER: NOT APPLICABLE	(102) TRAFFIC DIR: 2-WAY TRAFFIC
BRIDGE TYPE AND MATERIAL	(103) TEMPORARY BRIDGE: NOT APPLICABLE
(43a) MAIN SPAN MATERIAL: CONCRETE	(110) NATIONAL TRUCK ROUTE: NOT ON TRUCK NETWORK
(44a) APPR SPAN MATERIAL: NOT APPLICABLE	(37) HISTORICAL CLASS: HISTORICAL SIGNIFICANCE HAS NOT BEEN DETERMINED
(45) NUMBER OF MAIN SPANS: 2	CONDITION RATINGS
(45) NUMBER OF APPROACH SPANS: 0	(58) DECK: 6
(107) TYPE OF DECK: CONCRETE CAST-IN-PLACE	(59) SUPERSTRUCTURE: 6
	(60) SUBSTRUCTURE: 7
	(61) STREAM CHANNEL AND CHANNEL PROTECTION: 7
A) TYPE OF SURFACE: MONOLITHIC CONCRETE	(62) CULVERT CONDITION (IF APPLICABLE):
B) TYPE MEMBRANE: NONE	DESIGN LOAD AND WEIGHT POSTING
C) TYPE PROTECTION: EPOXY COATED REINFORCING	
AGE AND SERVICE	(31) DESIGN LOADING: H-15-44
(27) YEAR THE BRIDGE WAS BUILT: 1923	WEIGHT POSTING (2 AXLE VEHICLES): ALL LEGAL LOADS
(106) YEAR THE BRIDGE WAS REHABILITATED: 1990	WEIGHT POSTING (3 OR MORE AXLES): ALL LEGAL LOADS
(42a) SERVICE ON BRIDGE: HIGHWAY	(70) BRIDGE POSTING CODE: 5
(42b) UNDER BRIDGE: WATERWAY	(41) WT POSTING STATUS: OPEN
(28a) NUMBER OF LANES CARRIED BY BRIDGE: 2	APPRAISAL
(28b) NUMBER OF LANES UNDER THE BRIDGE: 0	(67) STRUCTURAL EVALUATION: 6
GEOMETRIC DATA	(68) DECK GEOMETRY: 7
(48) MAXIMUM SPAN LENGTH: 23.0 FT	(69) UNDERCLEARANCE RATING: N
(49) TOTAL BRIDGE LENGTH: 44.9 FT	(71) WATERWAY ADEQUACY: 6
(50a) LEFT SIDEWALK WIDTH: 0.0 FT	(72) APPROACH ROADWAY ALIGNMENT: 8
(50b) RIGHT SIDEWALK WIDTH: 0.0 FT	(36) TRAFFIC SAFETY FEATURES: 0001
(51) BRIDGE CURB TO CURB WIDTH: 40 FT	(113) SCOUR CONDITION RATING: 8
(52) BRIDGE OUT TO OUT WIDTH: 42 FT	RECOMMENDED IMPROVEMENTS
(32) APPROACH ROADWAY (W/ SHLDS) WIDTH: 38.1 FT	(75) TYPE OF WORK: NOT APPLICABLE
(33) BRIDGE MEDIAN: NO MEDIAN	(76) LENGTH OF BRIDGE IMPROVEMENT: N/A
(34) BRIDGE SKEW: 15 DEGREES	(94) BRIDGE IMPROVEMENT COST:
(35) BRIDGE FLARE: NO FLARE	(95) ROADWAY IMPROVEMENT COST:
(520) MIN VERTICAL CLEARANCE OVER RD: NO RESTRICTION	(96) TOTAL PROJECT COST:
(47) MIN HORIZONTAL CLEARANCE ON ROADWAY: 39.7 FT	(97) YEAR OF IMPROVEMENT COST ESTIMATE:
(54a) VERT UNDERCLR: NOT A HIGHWAY OR RAILROAD	INSPECTION DATES
(54b) MIN VERTICAL UNDERCLEARANCE: NOT APPLICABLE	(90) DATE OF LAST REGULAR INSPECTION: 3/3/2020
(55a) HORZ UNDERCLR: NOT A HIGHWAY OR RAILROAD	(91) REGULAR INSPECTION FREQUENCY (MONTHS): 24
(55b) MIN HORZ UNDERCLR ON RIGHT: NOT APPLICABLE	(93b) DATE OF LAST UNDERWATER INSP (MO/YR): N/A
(56) MIN HORZ UNDERCLR ON LEFT: NOT APPLICABLE	(92b) UNDERWATER INSP FREQUENCY (MONTHS):
NAVIGATION DATA	(93c) DATE OF SPECIAL INSPECTION (MO/YR): N/A
(38) NAV CONTROL: NO NAVIGATION CONTROL	(92c) SPECIAL INSP FREQUENCY (MONTHS):
(39) NAVIGATION VERTICAL CLEARANCE: N/A	
(116) LIFT BRIDGE VERT CLEARANCE: N/A	PRODUCED PURSUANT TO
(40) NAVIGATION HORZ CLEARANCE: N/A	PUBLIC RECORDS REQUEST This document is covered by 23 USC §409
	and its production pursuant to a public
PUBLICATION DATE	and its production pursuant to a public

PUBLICATION DATE 19-Mar-20 This document is covered by 23 USC §40 and its production pursuant to a public document records request does not waive the provisions of §409

NATIONAL BRIDGE INVENTORY **TENNESSEE INVENTORY AND APPRAISAL REPORT**

BRIDGE ID NUMBER: 49E00500029 BRIDGE OWNER: STATE OF TENNESSEE FIPS CODE: 00000 ROAD NAME: OLD 51 HWY. CROSSING: S FORK FORKED DEER RIVER LOCATION: AT DYER CO LN IDENTIFICATION (16a,b) LATITUDE: Ν 35.92592 DEGREES (17a,b) LONGITUDE: w 89.38997 DEGREES (98a) BORDER BRIDGE STATE CODE: (98b) PERCENT SHARE:

N/A (99) BORDER BRIDGE NUMBER: NOT APPLICABLE BRIDGE TYPE AND MATERIAL (43a) MAIN SPAN MATERIAL: PRESTRESSED CONCRETE CONTINUOUS (44a) APPR SPAN MATERIAL: NOT APPLICABLE (45) NUMBER OF MAIN SPANS: 21 (46) NUMBER OF APPROACH SPANS: 0 (107) TYPE OF DECK: CONCRETE PRECAST PANELS (108) TYPE OF WEARING SURFACE AND DECK PROTECTION: MONOLITHIC CONCRETE A) TYPE OF SURFACE: **B) TYPE MEMBRANE:** NONE **EPOXY COATED REINFORCING C) TYPE PROTECTION:** AGE AND SERVICE -(27) YEAR THE BRIDGE WAS BUILT: 1990 (106) YEAR THE BRIDGE WAS REHABILITATED: N/A (42a) SERVICE ON BRIDGE: HIGHWAY WATERWAY (42b) UNDER BRIDGE: (28a) NUMBER OF LANES CARRIED BY BRIDGE: 2 (28b) NUMBER OF LANES UNDER THE BRIDGE: 0 GEOMETRIC DATA -(48) MAXIMUM SPAN LENGTH: (49) TOTAL BRIDGE LENGTH: (50a) LEFT SIDEWALK WIDTH: (50b) RIGHT SIDEWALK WIDTH: (51) BRIDGE CURB TO CURB WIDTH: (52) BRIDGE OUT TO OUT WIDTH: (32) APPROACH ROADWAY (W/ SHLDS) WIDTH: (33) BRIDGE MEDIAN: (34) BRIDGE SKEW: (35) BRIDGE FLARE: (520) MIN VERTICAL CLEARANCE OVER RD: (47) MIN HORIZONTAL CLEARANCE ON ROADWAY: (54a) VERT UNDERCLR: NOT A HIGHWAY OR RAILROAD (54b) MIN VERTICAL UNDERCLEARANCE:

(6 108.9 FT (7 1566.9 FT (7 0.0 FT (3 0.0 FT (1 40 FT 42 FT (7 40.0 FT (7 **NO MEDIAN** (9 **19 DEGREES** (9 NO FLARE (9 NO RESTRICTION (9 40.0 FT NOT APPLICABLE (9 NOT A HIGHWAY OR RAILROAD (9 (55b) MIN HORZ UNDERCLR ON RIGHT: NOT APPLICABLE (9 (56) MIN HORZ UNDERCLR ON LEFT: NOT APPLICABLE (9 (9 NAVIGATION DATA

N/A

(38) NAV CONTROL: NO NAVIGATION CONTROL (39) NAVIGATION VERTICAL CLEARANCE: N/A (116) LIFT BRIDGE VERT CLEARANCE: N/A (40) NAVIGATION HORZ CLEARANCE: N/A



ROUTE: SR210

TDOT

- SPECIAL CASE: 0
- COUNTY SEQUENCE: 1
 - LOG MILE: 3.38
- SUFFICIENCY RATING: 96.0

CLASSIFICATION -

(26)FUNCTIONAL CLASS:RURAL MAJOR CO(101)PARALLEL BRIDGE:NO PARALLEL(102)TRAFFIC DIR:2-WA(103)TEMPORARY BRIDGE:NOT AP(110)NATIONAL TRUCK ROUTE:NOT ON TRUCK(37)HISTORICAL CLASS:HISTORICAL SIGNIFICANCE NOT BEEN DETERMINED	EL BRIDGE Y TRAFFIC PPLICABLE NETWORK
CONDITION RATINGS	
(58) DECK:	7
(59) SUPERSTRUCTURE:	7
(60) SUBSTRUCTURE:	7
(61) STREAM CHANNEL AND CHANNEL PROTECTION:	6
(62) CULVERT CONDITION (IF APPLICABLE):	N
DESIGN LOAD AND WEIGHT POSTING	
(31) DESIGN LOADING:	HS-20-44
	AL LOADS
	AL LOADS
(70) BRIDGE POSTING CODE:	5
(41) WT POSTING STATUS: OPEN	
APPRAISAL	
(67) STRUCTURAL EVALUATION:	7
(68) DECK GEOMETRY:	7
(69) UNDERCLEARANCE RATING:	Ν
(71) WATERWAY ADEQUACY:	7
(72) APPROACH ROADWAY ALIGNMENT:	8
(36) TRAFFIC SAFETY FEATURES:	0001
(113) SCOUR CONDITION RATING:	8
RECOMMENDED IMPROVEMENTS	
(75) TYPE OF WORK: NOT APPLICABLE	
(76) LENGTH OF BRIDGE IMPROVEMENT:	N/A
(94) BRIDGE IMPROVEMENT COST:	
(95) ROADWAY IMPROVEMENT COST:	
(96) TOTAL PROJECT COST:	
(97) YEAR OF IMPROVEMENT COST ESTIMATE:	
INSPECTION DATES	
(90) DATE OF LAST REGULAR INSPECTION:	1/22/2020
(91) REGULAR INSPECTION FREQUENCY (MONTHS):	24
(93b) DATE OF LAST UNDERWATER INSP (MO/YR):	1
(92b) UNDERWATER INSP FREQUENCY (MONTHS):	Ν
(93c) DATE OF SPECIAL INSPECTION (MO/YR):	N/A
(92c) SPECIAL INSP FREQUENCY (MONTHS):	Ν

PRODUCED PURSUANT TO PUBLIC RECORDS REQUEST This document is covered by 23 USC §409 and its production pursuant to a public document records request does not waive the provisions of §409

PUBLICATION DATE 19-Mar-20

(55a) HORZ UNDERCLR:

NATIONAL BRIDGE INVENTOR TENNESSEE INVENTORY AND APPRAIS	TN
BRIDGE ID NUMBER: 49SR0872001	COUNTY: LAUDERDALE
BRIDGE OWNER: STATE OF TENNESSEE	ROUTE: SR371
FIPS CODE: 00000	SPECIAL CASE: 0
ROAD NAME: SR-371	COUNTY SEQUENCE: 1
CROSSING: CANE CREEK	LOG MILE: 1.10
LOCATION: 6 MI W OF HENNING	SUFFICIENCY RATING: 94.9
(16a,b) LATITUDE: N 35.67481 DEGREES	(112) MEETS NBIS BRIDGE LENGTH: YES
(17a,b) LONGITUDE: W 89.68944 DEGREES	(104) NATIONAL HIGHWAY SYSTEM: NOT A NHS ROUTE
(98a) BORDER BRIDGE STATE CODE: N/A	(26) FUNCTIONAL CLASS: RURAL MAJOR COLLECTOR
(98b) PERCENT SHARE: N/A	(101) PARALLEL BRIDGE: NO PARALLEL BRIDGE
(99) BORDER BRIDGE NUMBER: NOT APPLICABLE	(102) TRAFFIC DIR: 2-WAY TRAFFIC
BRIDGE TYPE AND MATERIAL	(103) TEMPORARY BRIDGE: NOT APPLICABLE
(43a) MAIN SPAN MATERIAL: PRESTRESSED CONCRETE	(110) NATIONAL TRUCK ROUTE: NOT ON TRUCK NETWORK
(43a) MAIN SPAN MATERIAL: PRESTRESSED CONCRETE CONTINUOUS (44a) APPR SPAN MATERIAL: NOT APPLICABLE	(37) HISTORICAL CLASS: HISTORICAL SIGNIFICANCE HAS NOT BEEN DETERMINED
(45) NUMBER OF MAIN SPANS: 3	CONDITION RATINGS
(46) NUMBER OF APPROACH SPANS: 0	(58) DECK: 8
(107) TYPE OF DECK: CONCRETE PRECAST PANELS	(59) SUPERSTRUCTURE: 7
(108) TYPE OF WEARING SURFACE AND DECK PROTECTION:	(60) SUBSTRUCTURE: 7
A) TYPE OF SURFACE: ASPHALT	(61) STREAM CHANNEL AND CHANNEL PROTECTION: 6
B) TYPE MEMBRANE: PREFORMED FABRIC	(62) CULVERT CONDITION (IF APPLICABLE): N
C) TYPE PROTECTION: NONE	DESIGN LOAD AND WEIGHT POSTING
AGE AND SERVICE	(31) DESIGN LOADING: HS-20-44
(27) YEAR THE BRIDGE WAS BUILT: 1980	WEIGHT POSTING (2 AXLE VEHICLES): ALL LEGAL LOADS
(106) YEAR THE BRIDGE WAS REHABILITATED: N/A	WEIGHT POSTING (3 OR MORE AXLES): ALL LEGAL LOADS
(42a) SERVICE ON BRIDGE: HIGHWAY	(70) BRIDGE POSTING CODE: 5
(42b) UNDER BRIDGE: WATERWAY	(41) WT POSTING STATUS: OPEN
(28a) NUMBER OF LANES CARRIED BY BRIDGE: 2	APPRAISAL
(28b) NUMBER OF LANES UNDER THE BRIDGE: 0	(67) STRUCTURAL EVALUATION: 7
GEOMETRIC DATA	(68) DECK GEOMETRY: 6
(48) MAXIMUM SPAN LENGTH: 56.1 FT	(69) UNDERCLEARANCE RATING: N
(49) TOTAL BRIDGE LENGTH: 168.0 FT	(71) WATERWAY ADEQUACY: 8
(50a) LEFT SIDEWALK WIDTH: 0.0 FT	(72) APPROACH ROADWAY ALIGNMENT:8(36) TRAFFIC SAFETY FEATURES:1000
(50b) RIGHT SIDEWALK WIDTH: 0.0 FT	(113) SCOUR CONDITION RATING: 5
(51) BRIDGE CURB TO CURB WIDTH: 34.1 FT	
(52) BRIDGE OUT TO OUT WIDTH: 36.1 FT	
(32) APPROACH ROADWAY (W/ SHLDS) WIDTH: 32.2 FT	(75) TYPE OF WORK: NOT APPLICABLE (76) LENGTH OF BRIDGE IMPROVEMENT: N/A
(33) BRIDGE MEDIAN: NO MEDIAN	(94) BRIDGE IMPROVEMENT COST:
(34) BRIDGE SKEW: 0 DEGREES	(95) ROADWAY IMPROVEMENT COST:
(35) BRIDGE FLARE: NO FLARE (520) MIN VERTICAL CLEARANCE OVER RD: NO RESTRICTION	(96) TOTAL PROJECT COST:
(520) MIN VERTICAL CLEARANCE OVER RD:NO RESTRICTION(47) MIN HORIZONTAL CLEARANCE ON ROADWAY:33.8 FT	(97) YEAR OF IMPROVEMENT COST ESTIMATE:
(54a) VERT UNDERCLR: NOT A HIGHWAY OR RAILROAD	INSPECTION DATES
(54b) MIN VERTICAL UNDERCLEARANCE: NOT APPLICABLE	(90) DATE OF LAST REGULAR INSPECTION: 12/27/2019
(55a) HORZ UNDERCLR: NOT A HIGHWAY OR RAILROAD	(91) REGULAR INSPECTION FREQUENCY (MONTHS): 24
(55b) MIN HORZ UNDERCLR ON RIGHT: NOT APPLICABLE	(93b) DATE OF LAST UNDERWATER INSP (MO/YR): N/A
(56) MIN HORZ UNDERCLR ON LEFT: NOT APPLICABLE	(92b) UNDERWATER INSP FREQUENCY (MONTHS):
	(93c) DATE OF SPECIAL INSPECTION (MO/YR): N/A
(38) NAV CONTROL: NO NAVIGATION CONTROL	(92c) SPECIAL INSP FREQUENCY (MONTHS): N
(39) NAVIGATION VERTICAL CLEARANCE: N/A	PRODUCED PURSUANT TO
(116) LIFT BRIDGE VERT CLEARANCE: N/A	PUBLIC RECORDS REQUEST
(40) NAVIGATION HORZ CLEARANCE: N/A	This document is covered by 23 USC \$409
PUBLICATION DATE	and its production pursuant to a public
	document records request does not

NATIONAL BRIDGE INVENTOR TENNESSEE INVENTORY AND APPRAIS	TNI
BRIDGE ID NUMBER: 49SR0872003	COUNTY: LAUDERDALE
BRIDGE OWNER: STATE OF TENNESSEE	ROUTE: SR371
FIPS CODE: 00000	SPECIAL CASE: 0
ROAD NAME: SR-371	COUNTY SEQUENCE: 1
CROSSING: BRANCH	LOG MILE: 1.39
LOCATION: 6 MI W OF HENNING	SUFFICIENCY RATING: 69.8
(16a,b) LATITUDE: N 35.67483 DEGREES	(112) MEETS NBIS BRIDGE LENGTH: YES
(17a,b) LONGITUDE: W 89.68422 DEGREES	(104) NATIONAL HIGHWAY SYSTEM: NOT A NHS ROUTE
(98a) BORDER BRIDGE STATE CODE: N/A	(26) FUNCTIONAL CLASS: RURAL MAJOR COLLECTOR
(98b) PERCENT SHARE: N/A	(101) PARALLEL BRIDGE: NO PARALLEL BRIDGE
(99) BORDER BRIDGE NUMBER: NOT APPLICABLE	(102) TRAFFIC DIR: 2-WAY TRAFFIC
	(103) TEMPORARY BRIDGE: NOT APPLICABLE
BRIDGE TYPE AND MATERIAL	(110) NATIONAL TRUCK ROUTE: NOT ON TRUCK NETWORK
(43a) MAIN SPAN MATERIAL: CONCRETE (44a) APPR SPAN MATERIAL: NOT APPLICABLE	(37) HISTORICAL CLASS: HISTORICAL SIGNIFICANCE HAS NOT BEEN DETERMINED
(45) NUMBER OF MAIN SPANS: 2	
(46) NUMBER OF APPROACH SPANS: 0	(58) DECK: 6
(107) TYPE OF DECK: CONCRETE PRECAST PANELS	(59) SUPERSTRUCTURE: 5
(108) TYPE OF WEARING SURFACE AND DECK PROTECTION:	(60) SUBSTRUCTURE: 5 (61) STREAM CHANNEL AND CHANNEL PROTECTION: 6
A) TYPE OF SURFACE: ASPHALT	(61) STREAM CHANNEL AND CHANNEL PROTECTION: 6 (62) CULVERT CONDITION (IF APPLICABLE): N
B) TYPE MEMBRANE: NONE	
C) TYPE PROTECTION: NONE	DESIGN LOAD AND WEIGHT POSTING
AGE AND SERVICE	(31) DESIGN LOADING: H-15-44
(27) YEAR THE BRIDGE WAS BUILT: 1991	WEIGHT POSTING (2 AXLE VEHICLES): ALL LEGAL LOADS
(106) YEAR THE BRIDGE WAS REHABILITATED: N/A	WEIGHT POSTING (3 OR MORE AXLES):ALL LEGAL LOADS(70) BRIDGE POSTING CODE:5
(42a) SERVICE ON BRIDGE: HIGHWAY	(70) BRIDGE POSTING CODE: 5 (41) WT POSTING STATUS: WEIGHT POSTED 5
(42b) UNDER BRIDGE: WATERWAY	APPRAISAL
(28a) NUMBER OF LANES CARRIED BY BRIDGE: 2	
(28b) NUMBER OF LANES UNDER THE BRIDGE: 0	(67) STRUCTURAL EVALUATION: 5
GEOMETRIC DATA	(68) DECK GEOMETRY: 5 (69) UNDERCLEARANCE RATING: N
(48) MAXIMUM SPAN LENGTH: 28.9 FT	
(49) TOTAL BRIDGE LENGTH: 45.9 FT	(71) WATERWAY ADEQUACY: 6 (72) APPROACH ROADWAY ALIGNMENT: 8
(50a) LEFT SIDEWALK WIDTH: 0.0 FT	(36) TRAFFIC SAFETY FEATURES: 0001
(50b) RIGHT SIDEWALK WIDTH: 0.0 FT	(113) SCOUR CONDITION RATING: 7
(51) BRIDGE CURB TO CURB WIDTH: 28.2 FT	RECOMMENDED IMPROVEMENTS
(52) BRIDGE OUT TO OUT WIDTH: 29.2 FT	
(32) APPROACH ROADWAY (W/ SHLDS) WIDTH: 27.9 FT	(75) TYPE OF WORK: BRIDGE REPLACEMENT (76) LENGTH OF BRIDGE IMPROVEMENT: 67.9 FT
(33) BRIDGE MEDIAN: NO MEDIAN	(94) BRIDGE IMPROVEMENT COST: \$435,000.00
(34) BRIDGE SKEW: 0 DEGREES	(95) ROADWAY IMPROVEMENT COST: \$44,000.00
(35) BRIDGE FLARE: NO FLARE	(96) TOTAL PROJECT COST: \$653,000.00
(520) MIN VERTICAL CLEARANCE OVER RD:NO RESTRICTION(47) MIN HORIZONTAL CLEARANCE ON ROADWAY:27.9 FT	(97) YEAR OF IMPROVEMENT COST ESTIMATE: 2020
(47) MIN HORIZONTAL CLEARANCE ON ROADWAY: 27.9 FT (54a) VERT UNDERCLR: NOT A HIGHWAY OR RAILROAD	INSPECTION DATES
(54b) MIN VERTICAL UNDERCLEARANCE: NOT A HIGHWAT OR RAILROAD	(90) DATE OF LAST REGULAR INSPECTION: 12/27/2019
(55a) HORZ UNDERCLR: NOT A HIGHWAY OR RAILROAD	(91) REGULAR INSPECTION FREQUENCY (MONTHS): 24
(55b) MIN HORZ UNDERCLR ON RIGHT: NOT A HIGHWAT OK KALEKOAD	(93b) DATE OF LAST UNDERWATER INSP (MO/YR): N/A
(56) MIN HORZ UNDERCLR ON LEFT: NOT APPLICABLE	(92b) UNDERWATER INSP FREQUENCY (MONTHS):
	(93c) DATE OF SPECIAL INSPECTION (MO/YR): N/A
(38) NAV CONTROL: NO NAVIGATION CONTROL	(92c) SPECIAL INSP FREQUENCY (MONTHS):
(39) NAVIGATION VERTICAL CLEARANCE: N/A	
(116) LIFT BRIDGE VERT CLEARANCE: N/A	PRODUCED PURSUANT TO
(40) NAVIGATION HORZ CLEARANCE: N/A	PUBLIC RECORDS REQUEST This document is governed by 23 USC \$400
	This document is covered by 23 USC §409 and its production pursuant to a public
PUBLICATION DATE	and its production pursuant to a public

PUBLICATION DATE 19-Mar-20

NATIONAL BRIDGE INVENTOR TENNESSEE INVENTORY AND APPRAIS	TN
BRIDGE ID NUMBER: 49SR0872005 BRIDGE OWNER: STATE OF TENNESSEE FIPS CODE: 00000 ROAD NAME: SR-371 CROSSING: BRANCH LOCATION: 4 MI W OF HENNING	COUNTY: LAUDERDALE ROUTE: SR371 SPECIAL CASE: 0 COUNTY SEQUENCE: 1 LOG MILE: 3.46 SUFFICIENCY RATING: 96.2
IDENTIFICATION	
(16a,b) LATITUDE: N 35.67194 DEGREES (17a,b) LONGITUDE: W 89.64875 DEGREES (98a) BORDER BRIDGE STATE CODE: N/A (98b) PERCENT SHARE: N/A (99) BORDER BRIDGE NUMBER: NOT APPLICABLE BRIDGE TYPE AND MATERIAL (43a) MAIN SPAN MATERIAL: CONCRETE CONTINUOUS (44a) APPR SPAN MATERIAL: NOT APPLICABLE	(112) MEETS NBIS BRIDGE LENGTH:YES(104) NATIONAL HIGHWAY SYSTEM:NOT A NHS ROUTE(26) FUNCTIONAL CLASS:RURAL MAJOR COLLECTOR(101) PARALLEL BRIDGE:NO PARALLEL BRIDGE(102) TRAFFIC DIR:2-WAY TRAFFIC(103) TEMPORARY BRIDGE:NOT A PPLICABLE(110) NATIONAL TRUCK ROUTE:NOT ON TRUCK NETWORK(37) HISTORICAL CLASS:HISTORICAL SIGNIFICANCE HAS NOT BEEN DETERMINED
(45) NUMBER OF MAIN SPANS: 4	CONDITION RATINGS
(46) NUMBER OF APPROACH SPANS:0(107) TYPE OF DECK:NOT APPLICABLE(108) TYPE OF WEARING SURFACE AND DECK PROTECTION:A) TYPE OF SURFACE:NOT APPLICABLEB) TYPE MEMBRANE:NOT APPLICABLEC) TYPE DECTECTION:	(58) DECK:N(59) SUPERSTRUCTURE:N(60) SUBSTRUCTURE:N(61) STREAM CHANNEL AND CHANNEL PROTECTION:5(62) CULVERT CONDITION (IF APPLICABLE):6DESIGN LOAD AND WEIGHT POSTING
C) TYPE PROTECTION: NOT APPLICABLE	
AGE AND SERVICE	(31) DESIGN LOADING: HS-20-44 WEIGHT POSTING (2 AXLE VEHICLES): ALL LEGAL LOADS
(27) YEAR THE BRIDGE WAS BUILT:1980(106) YEAR THE BRIDGE WAS REHABILITATED:N/A(42a) SERVICE ON BRIDGE:HIGHWAY(42b) UNDER BRIDGE:WATERWAY	WEIGHT POSTING (2 AKLE VEHIOLEO). ALL LEGAL LOADS WEIGHT POSTING (3 OR MORE AXLES): ALL LEGAL LOADS (70) BRIDGE POSTING CODE: 5 (41) WT POSTING STATUS: OPEN APPRAISAL
(28a) NUMBER OF LANES CARRIED BY BRIDGE: 2 (28b) NUMBER OF LANES UNDER THE BRIDGE: 0	(67) STRUCTURAL EVALUATION: 6
(28b) NUMBER OF LANES UNDER THE BRIDGE: 0 GEOMETRIC DATA	(68) DECK GEOMETRY: N
	(69) UNDERCLEARANCE RATING: N
(48) MAXIMUM SPAN LENGTH: 17.1 FT (49) TOTAL BRIDGE LENGTH: 64.0 FT	(71) WATERWAY ADEQUACY: 8
(50a) LEFT SIDEWALK WIDTH: 0.0 FT	(72) APPROACH ROADWAY ALIGNMENT: 8
(50b) RIGHT SIDEWALK WIDTH: 0.0 FT	(36) TRAFFIC SAFETY FEATURES: 0000
(51) BRIDGE CURB TO CURB WIDTH: UNDER FILL	(113) SCOUR CONDITION RATING: 4 RECOMMENDED IMPROVEMENTS
(52) BRIDGE OUT TO OUT WIDTH: UNDER FILL	(75) TYPE OF WORK: NOT APPLICABLE
(32) APPROACH ROADWAY (W/ SHLDS) WIDTH: 42.0 FT (33) BRIDGE MEDIAN: NO MEDIAN	(76) LENGTH OF BRIDGE IMPROVEMENT: N/A
(34) BRIDGE SKEW: 30 DEGREES	(94) BRIDGE IMPROVEMENT COST:
(35) BRIDGE FLARE: NO FLARE	(95) ROADWAY IMPROVEMENT COST:
(520) MIN VERTICAL CLEARANCE OVER RD: NO RESTRICTION	(96) TOTAL PROJECT COST:
(47) MIN HORIZONTAL CLEARANCE ON ROADWAY: 36.4 FT	
(54a) VERT UNDERCLR: NOT A HIGHWAY OR RAILROAD	
(54b) MIN VERTICAL UNDERCLEARANCE: NOT APPLICABLE (55a) HORZ UNDERCLR: NOT A HIGHWAY OR RAILROAD	(90) DATE OF LAST REGULAR INSPECTION: 12/19/2019 (91) REGULAR INSPECTION FREQUENCY (MONTHS): 24
(55b) MIN HORZ UNDERCLR ON RIGHT: NOT APPLICABLE	(93b) DATE OF LAST UNDERWATER INSP (MO/YR): N/A
(56) MIN HORZ UNDERCLR ON LEFT: NOT APPLICABLE	(92b) UNDERWATER INSP FREQUENCY (MONTHS):
NAVIGATION DATA	(93c) DATE OF SPECIAL INSPECTION (MO/YR): N/A
(38) NAV CONTROL: NO NAVIGATION CONTROL	(92c) SPECIAL INSP_FREQUENCY (MONTHS): N
(39) NAVIGATION VERTICAL CLEARANCE: N/A	PRODUCED PURSUANT TO
(116) LIFT BRIDGE VERT CLEARANCE:N/A(40) NAVIGATION HORZ CLEARANCE:N/A	PUBLIC RECORDS REQUEST
	This document is covered by 23 USC §409 and its production pursuant to a public
PUBLICATION DATE 19-Mar-20	document records request does not waive the provisions of \$409

waive the provisions of §409